U.S. Census Bureau



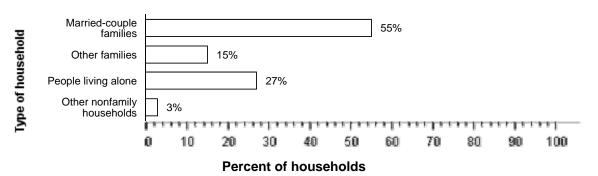
Princeville CDP, Hawaii Population and Housing Narrative Profile: 2005-2009 Data Set: 2005-2009 American Community Survey 5-Year Estimates Survey: American Community Survey

NOTE. Although the American Community Survey (ACS) produces population, demographic and housing unit estimates, it is the Census Bureau's Population Estimates Program that produces and disseminates the official estimates of the population for the nation, states, counties, cities and towns and estimates of housing units for states and counties.

For more information on confidentiality protection, sampling error, nonsampling error, and definitions, see Survey Methodology.

HOUSEHOLDS AND FAMILIES: In 2005-2009 there were 760 households in Princeville CDP. The average household size was 2.4 people.

Families made up 70 percent of the households in Princeville CDP. This figure includes both married-couple families (55 percent) and other families (15 percent). Nonfamily households made up 30 percent of all households in Princeville CDP. Most of the nonfamily households were people living alone, but some were composed of people living in households in which no one was related to the householder.



The Types of Households in Princeville CDP, Hawaii in 2005-2009

Source: American Community Survey, 2005-2009

NATIVITY AND LANGUAGE: Five percent of the people living in Princeville CDP in 2005-2009 were foreign born. Ninety-five percent was native, including 25 percent who were born in Hawaii.

Among people at least five years old living in Princeville CDP in 2005-2009, 13 percent spoke a language other than English at home. Of those speaking a language other than English at home, 27 percent spoke Spanish and 73 percent spoke some other language; 2 percent reported that they did not speak English "very well."


GEOGRAPHIC MOBILITY: In 2005-2009, 79 percent of the people at least one year old living in Princeville CDP were living in the same residence one year earlier; 10 percent had moved during the past year from another residence in the same county, less than 0.5 percent from another county in the same state, 9 percent from another state, and 1 percent from abroad.

Geographic Mobility of Residents of Princeville CDP, Hawaii in 2005-2009

Same residence

Different

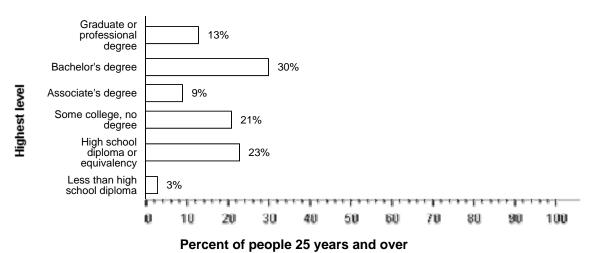
79%



Source: American Community Survey, 2005-2009

EDUCATION: In 2005-2009, 97 percent of people 25 years and over had at least graduated from high school and 43 percent had a bachelor's degree or higher. Three percent were dropouts; they were not enrolled in school and had not graduated from high school.

The total school enrollment in Princeville CDP was 400 in 2005-2009. Nursery school and kindergarten enrollment was 50 and elementary or high school enrollment was 290 children. College or graduate school enrollment was 60.



The Educational Attainment of People in Princeville CDP, Hawaii in 2005-2009

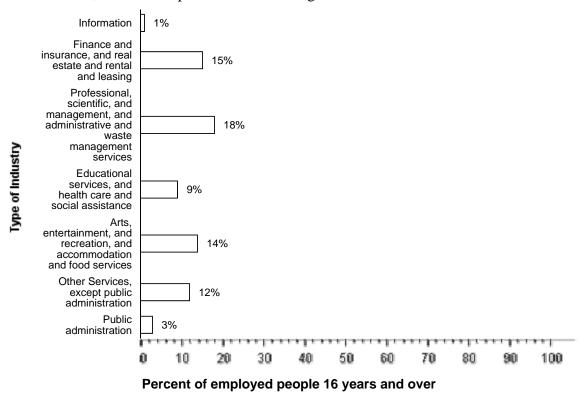
Source: American Community Survey, 2005-2009

DISABILITY: In Princeville CDP, among people at least five years old in 2005-2009, percent reported a disability. The likelihood of having a disability varied by age - from percent of people 5 to 15 years old, to percent of people 16 to 64 years old, and to percent of those 65 and older.

INDUSTRIES: In 2005-2009, for the employed population 16 years and older, the leading industries in Princeville CDP were Professional, scientific, and management, and administrative and waste management services, 18 percent, and Finance and insurance, and real estate and rental and leasing, 15 percent.

Employment by Industry in Princeville CDP, Hawaii in 2005-2009





Source: American Community Survey, 2005-2009

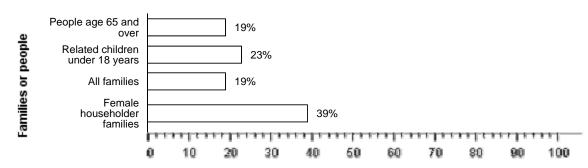
OCCUPATIONS AND TYPE OF EMPLOYER: Among the most common occupations were: Management, professional, and related occupations, 33 percent; Sales and office occupations, 33 percent; Service occupations, 22 percent; Construction, extraction, maintenance, and repair occupations, 9 percent; and Production, transportation, and material moving occupations, 3 percent. Seventy-five percent of the people employed were Private wage and salary workers; 6 percent was Federal, state, or local government workers; and 18 percent was Self-employed in own not incorporated business workers.

TRAVEL TO WORK: Seventy-four percent of Princeville CDP workers drove to work alone in 2005-2009, 5 percent carpooled, less than 0.5 percent took public transportation, and 6 percent used other means. The remaining 15 percent worked at home. Among those who commuted to work, it took them on average 15.8 minutes to get to work.

INCOME: The median income of households in Princeville CDP was \$52,700. Seventy-three percent of the households received earnings and 23 percent received retirement income other than Social Security. Thirty-three percent of the households received Social Security. The average income from Social Security was \$15,100. These income sources are not mutually exclusive; that is, some households received income from more than one source.

POVERTY AND PARTICIPATION IN GOVERNMENT PROGRAMS: In 2005-2009, 18 percent of people were in poverty. Twenty-three percent of related children under 18 were below the poverty level, compared with 19 percent of people 65 years old and over. Nineteen percent of all families and 39 percent of families with a female householder and no husband present had incomes below the poverty level.

Poverty Rates in Princeville CDP, Hawaii in 2005-2009



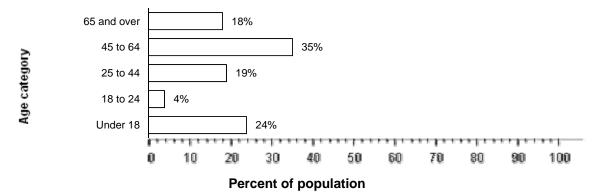
http://factfinder.census.gov/servlet/NPTable?_bm=y&-geo_id=16000US1565075&-qr_name=ACS_200... 12/27/2010

Percent below poverty level

Source: American Community Survey, 2005-2009

POPULATION OF Princeville CDP: In 2005-2009, Princeville CDP had a total population of 1,900 - 1000 (54 percent) females and 860 (46 percent) males. The median age was 47.5 years. Twenty-four percent of the population was under 18 years and 18 percent was 65 years and older.

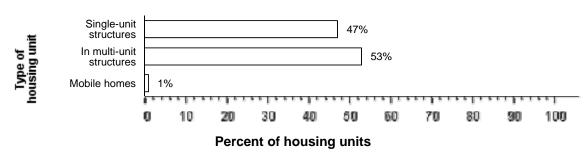
The Age Distribution of People in Princeville CDP, Hawaii in 2005-2009



Source: American Community Survey, 2005-2009

For people reporting one race alone, 85 percent was White; less than 0.5 percent was Black or African American; 1 percent was American Indian and Alaska Native; 3 percent was Asian; 2 percent was Native Hawaiian and Other Pacific Islander, and 1 percent was Some other race. Eight percent reported Two or more races. Seven percent of the people in Princeville CDP was Hispanic. Eighty-three percent of the people in Princeville CDP was White non-Hispanic. People of Hispanic origin may be of any race.

HOUSING CHARACTERISTICS: In 2005-2009, Princeville CDP had a total of 2,100 housing units, 64 percent of which were vacant. Of the total housing units, 47 percent was in single-unit structures, 53 percent was in multi-unit structures, and 1 percent was mobile homes. Twenty-six percent of the housing units were built since 1990.



The Types of Housing Units in Princeville CDP, Hawaii in 2005-2009

Source: American Community Survey, 2005-2009

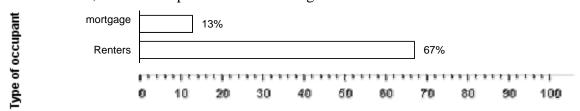
OCCUPIED HOUSING UNIT CHARACTERISTICS: In 2005-2009, Princeville CDP had 760 occupied housing units - 500 (66 percent) owner occupied and 260 (34 percent) renter occupied. One percent of the households did not have telephone service and 1 percent of the households did not have access to a car, truck, or van for private use. Multi Vehicle households were not rare. Forty-seven percent had two vehicles and another 11 percent had three or more.

HOUSING COSTS: The median monthly housing costs for mortgaged owners was \$2,382, nonmortgaged owners \$639, and renters \$1,903. Sixty-one percent of owners with mortgages, 13 percent of owners without mortgages, and 67 percent of renters in Princeville CDP spent 30 percent or more of household income on housing.

Occupants with a Housing Cost Burden in Princeville CDP, Hawaii in 2005-2009

Owners with mortgage Owners without 61%

Princeville CDP, Hawaii - Population and Housing Narrative Profile: 2005-2009



Percent paying 30 percent or more of income for housing

Source: American Community Survey, 2005-2009

Source: U.S. Census Bureau, 2005-2009 American Community Survey

The U.S. Census Bureau's Population Estimates Program produces the official population estimates for the nation, states, counties and places, and the official estimates of housing units for states and counties. The population and housing characteristics included above are derived from the American Community Survey.

Notes:

· Detail may not add to totals due to rounding.

· Percentages are based on unrounded numbers.