






www.Hawaii.gov








TT OF MARY

HAWAII, THE ALOHA STATE

Discovered by Polynesians between the 3rd and 7th centuries A.D. and later by British Captain James Cook in 1778.

Hawaii became the 50th state on August 21, 1959.

Honolulu, the State Capital is located on the Island of Oahu.



HAWAII'S EIGHT MAJOR ISLANDS

Described by Mark Twain as "the loveliest fleet of islands that lies anchored in any ocean", Hawaii is a string of 137 islands encompassing a land area of 6,422 square miles in the north central Pacific Ocean about 2,400 miles from the west coast of the continental United States.

Stretching from northwest to southeast, the major islands are: Niihau, Kauai,

Oahu, Molokai, Lanai, Kahoolawe, Maui, and Hawaii.

State Flower: Yellow hibiscus (pua ma'o hau hele; Hibiscus brackenridgei)

State Bird: Hawaiian goose (nene; Branta

sandvicensis)

State Tree: Candlenut (kukui; Aleurites moluc-

cana)

State Song: Hawaii Ponoʻi

State Seal and Motto: Ua mau ke ea o ka 'aina

i ka pono (The life of the land is perpetuated in righteousness)

Hawaii has four counties with each having its own mayor and council:

City & County of Honolulu (the Island of Oahu and the Northwest Hawaiian Islands excluding Midway) Hawaii County (Hawaii Island)

Maui County (Islands of Maui, Molokai, Lanai and Kahoolawe)

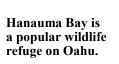
Kauai County (Islands of Kauai and Niihau)





Flower lei are a traditional gift of Aloha in Hawaii. The breadth and variety of lei are limited only by the imagination.

The Hawai'i Convention Center is a state-of-theart facility with 1.1 million square feet of combined meeting space, including a 200,000 sq. ft. exhibition hall and a 35,000 sq. ft. ballroom.











The Arizona Memorial at Pearl Harbor is among the most popular visitor destinations in Hawaii.



Canonized in 2009, Saint Damien of Molokai was a Roman Catholic priest from Belgium who was recognized for his ministry to people with Hansen's disease on Molokai.







HAWA	JI'S	PEO	PL	Æ:
------	------	-----	----	----

State resident population (2023)	1,435,138
City & County of Honolulu (2023)	989,408
Hawaii County (2023)	207,615
Maui County (2023)	164,264
Maui Island (2020)	154,100
Molokai Island (2020)	7,369
Lanai Island (2020)	3,367
Kauai County (2023)	73,851
Kauai Island (2020)	73,214
Niihau Island (2020)	84
State de facto population (2023) (Includes all persons physically present, e.g., military and visitors, but excludes residents temporarily absent)	1,594,742

By race group (2023): White race alone (25.2%); Native Hawaiian and Other Pacific Islander race alone (10.3%); Asian race alone (37.3%); Other race alone (2.6%); Two or more races (24.6%)

Number of households (2023): 572,063

Resident population density (2023): 223 persons per square mile



HAWAII'S GOVERNMENT

The two levels of government in Hawaii are state and county. Counties per-

form most services usually assigned to cities and towns (fire protection, police, refuse collection, construction and maintenance of streets and other public works). There is only one school district, which is administered by the State.

Governor: Josh Green, M.D. Lieutenant Governor: Sylvia Luke

Legislature: 51-member House and 25-member Senate

Congressional members:

U.S. Senators: Brian Schatz and Mazie Hirono U.S. Representatives: Ed Case (Dist.1) and Jill N. Tokuda (Dist. 2)



Josh Green, M.D.



EDUCATION

Hawaii is America's most multicultural state, located at the crossroads of East and West in a string of islands renowned for their natural beauty.

For more than two centuries, the islands of Hawaii have welcomed international visitors with the spirit of 'Aloha.' Some have come as students to take advantage of our outstanding education and training opportunities. Many who have studied in Hawaii have returned to be leaders back home - they have entered government service, became doctors, teachers, business people, and acted as positive change agents for their own countries.

The University of Hawaii system had 50,418 students enrolled in Fall 2024. In 2023, it awarded 4,281 bachelor's degrees, 1,032 Master's degrees, 3,006 Associate's degrees, 1,016 Certificates, and 410 doctoral and professional degrees.

During the 2024-25 school year, Hawaii's statewide public school system had enrollment of 165,340 students in grades Pre-K through 12. There were 136 private schools with 36,469 students enrolled as of the 2021-22 school year, the year the last data are available.

Institutions with an international focus are the East-West Center, the Asia-Pacific Center for Security Studies, the Japan-America Institute of Management Science, Hawaii Pacific University, Chaminade University, and the University of Hawaii.



The University of Hawaii Manoa campus.



Kauai County



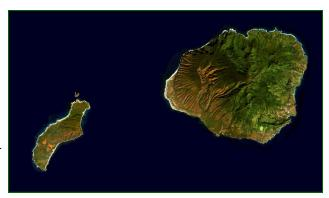
Kauai County includes the islands of Kauai, Niihau, Lehua, and Kaula and has a land area of 619.9 sq. miles.

Kauai is known as the "Garden Island" and has a land area of 552.4 square miles.

Niihau is privately owned and sometimes called the "Forbidden Island." Public access is allowed only with permission of the owners. Its land area is 67.6 square miles and includes the uninhabited Lehua (0.4 sq. miles) and Kaula (0.2 sq. miles).

Geologically, Kauai is the oldest of Hawaii's major islands and the site of the first Hawaii landing by Captain James Cook in 1778.

Average monthly temperatures at Lihue Airport ranged from 70.6° to 77.6° F. in 2023. The summit of Waialeale is among the wettest spots in the world with an average annual rainfall of 444 inches. Average annual rainfall at Poʻipu Beach is 34.6 inches in 2023.



Kauai's flower is a green berry known as mokihana. Niihau's flower is a small shell called pupu.

POPULATION

Resident population (2023): 73,851

By race group (2023): White race alone (32.5%); Native Hawaiian and Other Pacific Islander race alone (9.2%); Asian race alone (30.2%); Other race alone (1.2%); Two or more races (26.9%)

GOVERNMENT

Mayor: Derek Kawakami; seven-member county council







Hawaii County

Encompassing the island of Hawaii and the youngest island in the chain, the "Big Island" was formed by five volcanoes, two of which are still active (Mauna Loa and Kilauea).

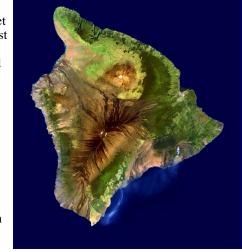
It is known as the "Big Island" and as the "Orchid Isle". With a land area of 4,028.4 square miles, it is almost twice the combined size of the other islands.

Ka Lae, also known as South Point, is the southernmost point in the United States.

Mauna Kea, which rises 13,796 feet above sea level, is the world's tallest mountain when measured from the ocean floor. It is often snowcapped in winter.

The island flower is a red blossom called pua lehua.

Average monthly temperatures in 2023 in Hilo ranged from 70.1° to 75.7° F. and in Kailua-Kona temperatures ranged from 71.2° to 78.1° F. Mauna Kea summit extreme tem-peratures ranged from 30.8° to 52.8° F.in 2023.



Average annual rainfall: 87.01 inches at Hilo Airport; 9.20 inches near Kona Village.

POPULATION

Resident population (2023): 207,615

By race group (2023): White race alone (34.7%); Native Hawaiian and Other Pacific Islander race alone (12.8%); Asian race alone (20.4%); Other race alone (1.5%); Two or more races (30.6%)

GOVERNMENT

Mayor: Kimo Alameda; nine-member county council

The University of Hawaii fosters research in all aspects of science and technology with international recognition in areas such as astronomy, ocean sciences, geology and biomedical research.

Notably, astronomy plays a key role in Hawaii's commitment to scientific research. The exceptionally clear skies at the summits of Hawaii Island's Maunakea and Maui Island's Haleakala offer optimum conditions for astronomical observations. There were eleven observatories on Maunakea and four observatories on Haleakala in operation in 2022.

The 'Imiloa Astronomy Center explores the connections between Hawaiian cultural traditions and the science of astronomy.







Honolulu County

For practical purposes, the City and County of Honolulu is the Island of Oahu. Known as the "Gathering Place", Oahu has a land area of 600.6 square miles.

It is the center of business and government for the State of Hawaii. Downtown Honolulu is Hawaii's financial center while Waikiki, the world famous tourist destination, is only a few miles away.

The smallest of the four counties in geographical size, it has 68.9% of the State's population.

Legally it includes most Northwestern Hawaiian Islands to Kure Atoll which is 1,367 miles from Honolulu.

Oahu's flower is the 'ilima which may have yellow or orange blossoms.



Average monthly temperatures in Honolulu ranged from 71.1° to 78.3° F. in 2023.

Annual rainfall in 2023 measured 16.96 inches in Waikiki and 68.76 inches in Kaneohe . Normal relative humidity ranged from 72% in the morning to 56% in the afternoon in 2022.

POPULATION

Resident population (2023): 989,408

By race group (2023): White race alone (21.1%); Native Hawaiian and Other Pacific Islander race alone (9.8%); Asian race alone (42.8%); Other race alone (3.1%); Two or more races (23.1%)

GOVERNMENT

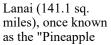
Mayor: Rick Blangiardi; nine-member city council

Maui County

The second largest county in the State, it includes four major islands with a land area of 1,173.5 square miles.

Maui Island (727.4 sq. miles), also known as the "Valley Isle", is the economic center and seat of county govern ment. Its flower is the pink cottage rose called loke lani.

Molokai (260.5 sq. miles) is known as the "Friendly Isle" and its flower is the white kukui blossom. Molokai Island includes Kalawao (12.0 sq. miles), a state-administered hospital settlement.





Isle", is now the home of two luxury resorts. Its flower is the kauna oa, a yellow and orange air plant.

Kahoolawe (44.6 sq. miles) is uninhabited. Formerly used as a bombing practice range by the U.S. Navy and Air Force, it is now being restored and replanted. Its flower is the beach heliotrope called hinahina.

Kahului average monthly temperatures ranged from 70.9° to 78.2° F. in 2023. Chilly Haleakala Summit had temperature extremes ranging from 40.7° to 64.5° F. in 2023.

POPULATION

Resident population (2023): 164,264

By race group (2023): White race alone (34.4%); Native Hawaiian and Other Pacific Islander race alone (10.4%); Asian race alone (28.9%); Other race alone (1.5%); Two or more races (24.9%)

GOVERNMENT

Mayor: Richard (Rick) Bissen; nine-member council