FileCopy

FINAL ENVIRONMENTAL IMPACT STATEMENT

FOR THE PROPOSED

PUNALUU SHORES PROJECT

Punaluu, Koolauloa District, Island of Oahu

APRIL 1981

DEPARTMENT OF LAND UTILIZATION

CITY AND COUNTY OF HONOLULU

650 SOUTH KING STREET HONOLULU, HAWAII 96813 6 (808) 523-4411

EILEEN R. ANDERSON



May 6, 1981

MICHAEL M. MCELROY

80/SMA-78(SM)

Mr. Donald Bremner, Chairman Environmental Quality Commission State of Hawaii 550 Halekauwila Street, Room 301 Honolulu, Hawaii 96813

Dear Mr. Bremner:

Revised Environmental Impact Statement (EIS)
Punaluu Shores Project
W & C Ltd. and Walter S.S. Zane

We are notifying you of our acceptance of the above as an adequate fulfillment of Ordinance No. 4529, as amended.

The following information and correction, regarding the description on drainage and the capacity of the injection wells, has been provided by the agent upon the request of the Department of Land Utilization:

1. The statements made on Pages 6 and 19 of the Final EIS relating to stormwater runoff being discharged into Punaluu Stream were incorrect. Stormwater runoff from the proposed site will be discharged into the drainage ditch. The drainage ditch is located on the Kaneohe side of the property and runs mauka-makai, discharging into an existing highway culvert. The drainage ditch is owned by Bishop Estate and the developer has received approval from the Estate to clear the ditch so that it will be more effective. Subsequently, the stormwater runoff will not be discharged into Punaluu Stream which lies on the Kaneohe side of the property at a distance of approximately 1200 feet.

Mr. Donald Bremner, Chairman Page 2

The sewage treatment plant consultant stated that the injection well will readily absorb 92 gallons of water per minute. In the testing, only 92 gallons of water per minute was available, thus, the 92 gallons per minute absorption is not necessarily the maximum. Given the size of the sewage treatment plant, 30,000 gallons per day, the injection well will have more than adequate capacity for the sewage effluent.

The landowner has been notified that the Chief Planning Officer of the City and County Department of General Planning will initiate a change in land use of the project site on the Detailed Land Use Map (DLUM) from hotel/residential use to residential use. This DLUM amendment will be brought to the Planning Commission for public hearing in late May, 1981. A rezoning of the H-l Hotel District lands will subsequently follow. We are transmitting a copy of this letter to the applicant.

Should you have any questions regarding this matter, please contact Sampson Mar of our staff at 523-4077.

Very truly yours,

MICHAEL M. MCELROY

Director of Land Utilization

MMM:sl

DEPARTMENT OF LAND UTILIZATION 80/SMA-78(SM)

May 6, 1981

ACCEPTANCE REPORT: ENVIRONMENTAL IMPACT STATEMENT (EIS)

PUNALUU SHORES PROJECT

W & C LTD. AND WALTER S.S. ZANE

A. Background

The EIS was prepared for W & C Ltd. and Walter S.S. Zane by Environmental Communications, Inc. This document describes the anticipated environmental impacts of the development of the Punaluu Shores Project on the Special Management Area including the construction of a 7-story, 2-wing hotel with a total of 102 units; 54 units will be lodging units (studiotype with no kitchen facilities) and 48 will be two-bedroom units (with kitchen facilities). Internal roadways and ground-level parking will be provided for 106 vehicles. Recreational and open spaces, swimming pool, landscaping and the necessary infrastructure, including a private sewage treatment plant will also be provided.

The proposed project lies entirely within the Special Management Area, as defined by Ordinance No. 4529, as amended. Accordingly, the project was assessed by the Department of Land Utilization (DLU), and an EIS was required of the applicant.

B. Procedures

- 1. The DLU issued an EIS Preparation Notice, which appeared in the "EQC (Environmental Quality Commission) Bulletin" of October 23, 1980 under the Register of Shoreline Protection Act Documents. This was distributed to all interested Federal, State, and City and County agencies, as well as public officials, community organizations, and private citizens.
- 2. Comments from consulted parties were received until February 2, 1981, allowing all parties the required 30-day minimum consultation period. Sixteen (16) parties submitted written comments during this period; thirteen (13) commenting letters required written responses, which were made by the applicant.
- 3. The Draft EIS was received and distributed by the DLU.on March 6, 1981. The deadline for the public review period was then set for April 6, 1981. A list of reviewers is attached.

4. The applicant made a point-by-point response to all substantive comments received, within the 14-day response period.

C. Content

The following information and correction, regarding the description on drainage and the capacity of the injection wells, has been provided by the agent upon the request of the Department of Land Utilization:

- 1. The statements made on Pages 6 and 19 of the Final EIS relating to stormwater runoff being discharged into Punaluu Stream were incorrect. Stormwater runoff from the proposed site will be discharged into the drainage ditch. The drainage ditch is located on the Kaneohe side of the property and runs mauka-makai, discharging into an existing highway culvert. The drainage ditch is owned by Bishop Estate and the developer has received approval from the Estate to clear the ditch so that it will be more effective. Subsequently, the stormwater runoff will not be discharged into Punaluu Stream which lies on the Kaneohe side of the property at a distance of approximately 1200 feet.
- 2. The sewage treatment plant consultant stated that the injection well will readily absorb 92 gallons of water per minute. In the testing, only 92 gallons of water per minute was available, thus, the 92 gallons per minute absorption is not necessarily the maximum. Given the size of the sewage treatment plant, 30,000 gallons per day, the injection well will have more than adequate capacity for the sewage effluent.

The revised EIS meets all of the procedural requirements of Ordinance No. 4529, as amended.

D. Response

The applicant made adequate point-by-point responses to all comments, and included them in the Revised EIS.

E. Determination

The Revised EIS is determined to be acceptable under the procedures established in Ordinance No. 4529, as amended. The applicant should be aware that the Chief Planning Officer of the City and County Department of General Planning will initiate a change in land use of this project site on the Detailed Land Use Map (DLUM) from hotel/residential use to residential use. This action will be before the Planning Commission in late May, 1981. A rezoning of the H-1 Hotel District lands will subsequently follow.

This determination in no way implies a favorable recommendation on the applicant's request for any subsequent permits required by this department for this project, where applicable.

APPROVED

MICHAEL M. MCELROY

Director of Land Utilization

MMM:sl

\$ - Sign

PUNALUU SHORES PROJECT AGENCIES RESPONDING TO THE DRAFT EIS

Agency	Date of Comment	Date of Response
Agencies Having No Comments		
Department of Agriculture U.S. Department of the Interior,	1/14/81	NPA ANN
Fish and Wildlife	3/17/81	WAR VARIE
Department of Defense	3/19/81	
Department of Housing & Community	7 /1 / /03	
Development, City & County of Honolulu Department of Transportation,	3/16/81	w
State of Hawaii	4/03/81	100 400
Building Department, City & County of	,, 03, 32	•
Honolulu	3/12/81	· · · · · · · · · · · · · · · · · · ·
Agencies With Comments		
Honolulu Police Department	3/13/81	4/01/81
Board of Water Supply	3/19/81	4/01/81
Department of Public Works	3/23/81	4/01/81
Fire Department	3/23/81	4/01/81
Hawaiian Electric Company, Inc. Department of Education.	3/23/81	4/01/81
State of Hawaii	3/24/81	4/08/81
Department of Health,	2/24/01	4/00/01
State of Hawaii	3/25/81	4/21/81
Department of General Planning	<i>y</i> , <i>y</i> ,	47 = 27 0 2
City & County of Honolulu	3/27/81	4/21/81
Water Resources Research Center,		•
University of Hawaii at Manoa	3/31/81	4/21/81
Environmental Center, University of		
Hawaii at Manoa	4/01/81	4/21/81
Department of Planning & Economic		
Development, State of Hawaii	4/01/81	4/21/81
Hawaiian Telephone Company	4/01/81	4/21/81
Office of Environmental Quality Control, State of Hawaii	4/02/81	6/01/01
Life of the Land	4/02/81 4/02/81	4/21/81 4/21/81
Punaluu Community Association	4/02/81	4/21/81
Department of Land Utilization,	4/02/01	4/21/01
City & County of Honolulu	4/06/81	4/21/81

DEPARTMENT OF LAND UTILIZATION

CITY AND COUNTY OF HONOLULU

650 SOUTH KING STREET HONOLULU, HAWAII 96813 4 (808) 523-4411

EILEEN R. ANDERSON



MICHAEL M. MCELROY DIRECTOR

80/SMA-78(SM)

May 6, 1981

Gentlemen:

Revised Environmental Impact Statement (EIS) Punaluu Shores Project

Enclosed is an errata sheet for the following pages in the Revised EIS for the above project:

- 1. Page 6, Subsection 2.6, Item (c)
- 2. Page 19, Subsection 5.5, Item (a), last paragraph in subsection
- 3. Page 22, Subsection 5.7., Item (b)

This data should be appended to the Final EIS for your information and use.

If there are any questions please, contact Sampson Mar of our staff at 523-4077.

Very truly yours,

MICHAEL M. MCELROY

Director of Land Utilization

MMM:sl

FINAL EIS FOR THE PROPOSED PUNALUU SHORES PROJECT

ERRATA SHEET

Page 6 Subsection 2.6, Item (c)

Reads: "This plan was previously approved and consists of discharging surface water (falling on the roofs and parking areas) near an existing culvert (next to Kamehameha Highway) so that the runoff will go into the culvert and be discharged in Punaluu Stream, 800 feet down from the Highway."

Should read: This plan was previously approved and consists of discharging surface water (falling on the roofs and parking areas) into an existing drainage ditch which drains into a highway culvert.

Page 19 Subsection 5.5, Item (a), last paragraph in subsection

Reads: "The storm runoff not absorbed into the ground will be discharged into Punaluu Stream, 800 feet from the shoreline."

Should read: The storm runoff will be discharged into an existing drainage ditch on the Kaneohe side of the property. The drainage ditch, which runs mauka-makai, is owned by the Bishop Estate; the developer has obtained permission to clear the ditch. The runoff in the ditch, and subsequently from the project, flows into an existing highway culvert.

Page 22 Subsection 5.7, Item (b)

Add: The sewage treatment plant have a capacity of 30,000 gallons per day. The injection well located adjacent to the Kaneohe side ingress/egress (on the property site) has been tested. Percolation tests indicate that water can be absorbed at a rate greater than 92 gallons per minute. This will be more than adequate for the sewer drainage generated by the sewer treatment plant.

TABLE OF CONTENTS

Sect	Section	
1.	SUMMARY	1
2.	PROJECT DESCRIPTION 2.1 Statement of Objectives 2.2 Technical Characteristics 2.3 Economic Characteristics 2.4 Social Characteristics 2.5 Environmental Characteristics 2.6 Public Utilities and Facilities 2.7 Timing of the Proposed Action	3 3 5 5 5 6 8
3.	THE AFFECTED ENVIRONMENT	9
4.	THE RELATIONSHIP OF THE PROPOSED ACTION TO LAND USE PLANS, POLICIES, AND CONTROLS FOR THE AFFECTED AREA	13
5.	THE PROBABLE IMPACT OF THE PROPOSED ACTION ON THE ENVIRONMENT 5.1 Physical Impacts 5.2 Economic Impacts 5.3 Social Characteristics 5.4 Land Use Impacts 5.5 Impact on Environmental Quality 5.6 Impact on Historical/Archaeological Sites 5.7 Impact on Infrastructure and Support Services	15 15 16 17 17 18 22 22
6.	ANY PROBABLE ADVERSE ENVIRONMENTAL EFFECTS WHICH CANNOT BE AVOIDED	25
7.	ALTERNATIVES TO THE PROPOSED ACTION	26
8.	THE RELATIONSHIP BETWEEN LOCAL SHORT-TERM USES OF MAN'S ENVIRONMENT AND THE MAINTENANCE AND ENHANCEMENT OF LONG-TERM PRODUCTIVITY AND ANY IRREVERSIBLE AND IRRETRIEVABLE COMMITMENTS OF RESOURCES	27
9.	MITIGATION MEASURES PROPOSED TO MINIMIZE ADVERSE IMPACTS	28
10.	AN INDICATION OF WHAT OTHER INTERESTS AND CONSIDERATIONS OF GOVERNMENTAL POLICIES ARE THOUGHT TO OFFSET THE ADVERSE ENVIRONMENTAL EFFECTS OF THE PROPOSED ACTION	29
11.	ORGANIZATIONS AND PERSONS CONSULTED DURING THE EIS PREPARATION PERIOD 11.1 The EIS Preparation Notice 11.2 Comments Received on the EIS Preparation Notice	30 30 30

$\frac{\texttt{TABLE OF CONTENTS}}{(\texttt{continued})}$

Sect	ion	<u>Page</u>
12.	REPRODUCTION OF COMMENTS AND RESPONSES MADE DURING THE CONSULTATION PROCESS	32
13.	REPRODUCTION OF COMMENTS AND RESPONSES MADE DURING THE DRAFT EIS REVIEW PERIOD	50
14.	SUMMARY OF UNRESOLVED ISSUES	97
15.	LIST OF NECESSARY APPROVALS	98
	REFERENCES	99

LIST OF EXHIBITS

Exhibit		Page
Exhibit 1	Description of the Sewage Treatment Plant	E-1
Exhibit 2	Letters Relating to Department of Health Appoval of Sewage Treatment Plant	E-4
Exhibit 3	Letters Relating to Conceptual Approval of Driveway from Kamehameha Highway	E-10
Exhibit 4	Letters Relating to Drainage Plan Approval	E-12
Exhibit 5	Letter of March 5, 1974 from Department of Land Utilization to Members of the City Council	E-14
Exhibit 6	Portions of Transcript of Planning Commission Meetings of December 19, 1973 and January 9, 1974 relating to Drainage and the STP	E-18
Exhibit 7	Information Relating to Cases in Downzoning	E-24

LIST OF APPENDICES

Appendix		Page
A	SOCIOECONOMIC PROFILE OF CENSUS TRACT 102 (Hauula, Punaluu, Kaaawa, Malaekahana, Laie), 1975 Census Update Survey	Á-1
В	ELEVATIONS OF THE PROPOSED PUNALUU SHORES BUILDING	B-1
С	DRAINAGE STUDY-PUNALUU APARTMENT-HOTEL (Prepared by R. M. Towill Corporation)	C-1
D	REVIEW OF CHAPTER 205-A OBJECTIVES AND POLICIES	D-1

LIST OF FIGURES

<u>Figure</u>		<u>Page</u>
Figure 1	USGS Map of the Punaluu and Kahana Area	10
Figure 2	Site Plan	Back Pocket

LIST OF TABLES

Table		Page
Table l	List of Existing Vegetation on Punaluu Shores Site	11
Table 2	Agencies Involved in the Consultation Period	31
Table 3	Distribution List for the Draft EIS	51
Table 4	Agencies Responding to the Draft EIS	53

1. SUMMARY

Project Name:

Punaluu Shores

Agency Action:

The project site lies within the Special Management area (Ordinance 4529, City and County of Honolulu). A Shoreline Management Permit Application must be submitted to the Department of Land Utilization, City and County of Honolulu; an accepted EIS document is required (as determined by the Department of Land Utilization) as part of the application submittal.

Accepting Authority:

Department of Land Utilization, City and County of Honolulu

Location:

In Punaluu, adjacent and mauka of Kamehameha Highway, Puuheemiki, Koolauloa District, Oahu

Project Size:

77,029 square feet (1.768 acres)

Site's Address:

53-382 Kamehameha Highway

Tax Map Key:

5-3-05:2 and 38

Zoning:

1.3± acres zoned H-1 Resort Hotel (identified as TMK 5-3-05:38) and 0.47± acres zoned R-6 Residential District (identified as TMK 5-3-05:2)

Applicant, Owner, and Developer:

W & C Ltd. Walter S.S. Zane

Architect:

James K. Tsugawa, AIA & Associates Kawaihao Plaza

Environmental Consultants:

Environmental Communications, Inc. P.O. Box 536

E +O + DOA DOO

Honolulu, Hawaii 96809 Telephone: 521-8391

Project Description:

The applicant proposes to construct a 7-story, 2-wing hotel having a total of 102 units. Of this total, 54 units will be lodging units (studio-type with no kitchen) and 48 will be two-bedroom units. All units will be sold as condominium units. It is anticipated that the two-bedroom units will be used primarily as a vacation home by their owners. One hundred six parking spaces will be provided. A sewage treatment plant, located within the R-6 zoned parcel will be constructed and will treat sewage from the project site. Recreational spaces, landscaping, and open space will be provided.

Probable Environmental Impacts:

 Impact on the physical environment is not anticipated to be significant or

- adverse. The physical environment includes geology, soils, climate, flora and fauna.
- (2) Economic impacts will include a significant increase in the income generation of the project site, taxes paid to the State and County via property taxes, sales and income taxes (of temporary construction workers and later, permanent employees). No governmental monies will be directly used for the development of of the proposed project. It is estimated that permanent jobs equivalent to ten (10) full-time employees will be created by this project. The value of the surrounding properties will likely increase because of the use of the project site for a hotel-condominium.
- (3) The project will increase the population of the Punaluu area by an estimated 306 persons. This represents an increase of less than 5 percent of the 1980 population now living between Hauula to Kaaawa. (For which official population statistics are available.) The Punaluu Community Association and the Koolauloa Neighborhood Board #28 have indicated (letter commenting on the EIS Preparation Notice) that they oppose resort development in Punaluu.
- (4) As indicated by the Department of General Planning (letter commenting on the EIS Preparation Notice for this project), the present Detailed Land Use Map (DLUM) allow a much greater intensity of urbanization that is prescribed by the current General Plan. The project is consistent with the State and County's land use designation and zoning. The proposed Development Plan does not coincide with the present DLUM and zoning of the project parcel.
- (5) Existing infrastructure, e.g. water, highway, electricity, and governmental services are available and can adequately accommodate the proposed project. A sewage treatment plant will be provided on-site by the developer.

2. PROJECT DESCRIPTION

The Punaluu Shores project was initiated in 1973. From 1973 through 1976, various approvals and permits were obtained for the proposed project (including a Conditional Use Permit, State Department of Health approval for the sewage treatment plant, Consolidation approval, Stockpiling Permit, Grading Permit, and Building Permit). In 1977, when the project site was cleared and some on-site work completed, poor market conditions were encountered and site work was discontinued. Because of the three year lapse, the applicant, wishing to build the same project, must now resubmit these plans to various agencies for their review and approval.

This Draft EIS has been prepared as an applicant action for Determination of Requirements under Ordinance 4529, City and County of Honolulu, relating to an Interim Shoreline Protection District for Oahu. The entire site lies within the Shoreline Management Area (SMA). The approving agency for this EIS is the Department of Land Utilizaton, City and County of Honolulu.

2.1 Statement of Objectives. The applicant proposes to build a 7-story hotel on the 1.768-acre site. A total of 102 units will be provided, 54 lodging units (i.e. hotel rooms) and 48, two-bedroom condominium units which will be sold to buyers for a vacation type residence. The primary objective of the project is to more fully utilize the present Detailed Land Use Map designation (Hotel) and zoning (H-1) of the site. The consolidation of the existing parcels by the applicant will achieve the "highest and best use" of the property under existing governmental land use regulations. Future residents and hotel users will be provided with benefits in form of housing, convenient access to the beach, scenic views, and living within a "quiet" rural setting. This type of hotel/condominium use is felt to satify the need for families and individuals who desire this secluded type of environment.

Benefits will accrue to the community in terms of additional sales to visitors. The addition of 306 visitors need not "destroy" the present rural setting. In many cases, the visitors will be sightseeing on other parts of the Island or may be resting in their hotel unit or along the beach. Subsequently, the activities of the visitors should not be conspicuous or deleterious to the existing community or environment.

2.2 Technical Characteristics.

- (a) The building plans call for a total floor area of 80,800 square feet. The maximum allowable under the Comprehensive Zoning Code is 80,844 square feet (based on the portion of the site zoned H-1 which is 57,746 square feet).
- (b) The 48, two-bedroom units, will be single loaded in wing A (shown on Figure 2, Site Plan); each unit will have 763 square feet of floor space. The 54 lodging units will be double loaded in Wing B of the proposed building. Each of these units will have 450 square feet of floor space. The lodging units will not have kitchens. The two-bedroom units will include kitchen facilities. No central or unit air-conditioning will be provided.

- (c) A sewage treatment plant (see Exhibit 1 for a description of the plant and type of treatment provided) will be constructed on-site. The design capacity is 30,000 gpd (gallons per day); this will adequately accommodate the sewage generated by this project. The location of the sewage treatment plant is shown on Figure 2, Site Plan. The plant will be approximately 200 to 300 feet from the nearest surrounding residential and commercial structures.
- (d) A total of 106 parking spaces will be provided. These parking spaces are all located at ground level. The total parking spaces will exceed the Comprehensive Zoning Code requirements.

 (The CZC requires 101 parking spaces.) A total of three loading zones will also be provided; this is consistent with the CZC.
- (e) The height of the hotel will be 60.5 feet. Although the building will be seven stories high, the first (or ground level) will consist of parking, the remaining six floors will consist of living units. In wing A, there will be eight, two-bedroom units per floor; in wing B, there will be nine lodging units per floor.
- (f) Recreational spaces and a swimming pool for residents and their guests will be provided. Landscaping will also be provided in and around the project site (as indicated in Figure 2). Landscaping material will include coconut palms, beach oriented plants, ornamental plants, flowering plants, as well as shrubs and grasses. The specific types of plants selected will depend on their suitability to the environment. The 15-foot strip of land between Kamehameha Highway and the project boundaries will also be landscaped with permission by the State Department of Transportation. This will enhance the frontage of the project site.
- (g) Two, 22-foot wide ingress/egress points to Kamehameha Highway are proposed. The parking area will consist of asphaltic pavement. Circulation within the parking area will be limited. The ingress/egress on the Kahuku-end of the property will serve about 35 percent of the parking spaces and the loading zone for the hotel. The second ingress/egress will provide access to the remaining parking spaces and the proposed sewage treatment plant (STP).
- (h) The proposed building will be set back 56 feet from the property line (which is not adjacent to the highway). The property line begins approximately 15 feet from the highway's pavement. The parking spaces (for the project) are located 25 feet from the property line.
- (i) At this time, no energy saving devices are planned to be incorporated. No air-conditioning units or central air will be included; the architectural consultant found that even in the double loaded Wing B, there is sufficient natural ventilation provided via open windows.
- (j) Presently, no food service area or restaurant is proposed;

depending on the demand a small food service area may be included for the residents and hotel guests.

- (k) No walls around the project site are included in the project plans.
- 2.3 Economic Characteristics. The estimated cost of the proposed project is \$5 million. This does not include land costs or the cost of the sewage treatment plant (estimated at \$900,000.00). The selling cost of the two-bedroom units and the rental cost of the lodging units has not yet been determined. It is anticipated that the costs will be commensurate with similar housing in the surrounding area (at the time the units are marketed).

During the Draft EIS review period, the question of time-sharing was addressed (Department of General Planning, March 27, 1981); also that some owners may choose to "pool" their units for hotel rental (Punaluu Community Association). In discussing these aspects with the developer, he noted that while the final marketing plan has not been determined, the units will be sold, and the use of that unit determined by the private owner(s). The private owner must comply with the applicable laws. Susbsequently, time-sharing and a hotel "pool" are possibilities; this would not be unlike a hotel operation in terms of visitors and occupancy. Further purchasers would most likely be local individuals who would use the unit for a vacation home.

Private monies will be used to construct the proposed projet; no governmental funds will be used.

2.4 <u>Social Characteristics</u>. Because of the hotel and condominium use of the proposed building, it is difficult to predict the people occupying the project at any one time. If occupancy averaged three persons per unit, the total population on the project site would be 306.

2.5 Environmental Characteristics.

- (a) The 1.7+-acre site is bounded on the north (makai) by Kamehameha Highway. The Kaneohe side is bordered by a drainage ditch and older commercial and residential structures. The area behind the subject site is former sugar cane and agricultural land which is no longer used for that purpose. Residences in the back (mauka) of the site are located several hundred feet from the project site. Residences exist on the Kahuku side of the project site. Beyond these immediate areas is open agricultural land.
- (b) The site is basically level and lies approximately 2 to 6 feet above mean sea level. Because the higher portion of the site is at the makai end, with the lower elevation (two feet above mean sea level) at the mauka end, the site lies totally within the tsunami inundation zone.
- (c) There are no streams or gullies within the site. Geologically, the area consists of a coastal plain approximately half a

mile wide. This coastal plain extends upward to an elevation of 20 feet. The subsurface materials in this plain are mostly thin alluvium and deep deposits of calcareous sand. The sand deposits extend down to a depth of about 25 feet. Beyond that depth, basalt and coral may be encountered.

- (d) Presently, the site is vacant and covered by various weeds and trees.
- (e) There is a 15-foot easement makai of the site for the future widening of Kamehameha Highway.
- 2.6 Public Utilities and Facilities.
- (a) Potable water is available to the project site. There is a water meter (approved and installed by the Board of Water Supply) for this proposed project. Account #664168454. The developer has ordered the reinstallment of a 3-inch compound meter for the project. According to the Board of Water Supply's present policy, because the owner has ordered on the meter, water is committed to the project.
- There is no public sewer system in this area, nor are there plans to provide a public sewer in the long-term future. The surrounding residential and commercial structures have individual cesspools. The project will have its own sewage treatment plant (providing an equivalent of secondary treatment) for sewage generated by the project. A detailed description of the plant is provided in Exhibit 1. The treated effluent will be disposed of via injection wells on the project site. When necessary, a private pumping firm will be retained to handle the sludge and dispose of it at a City and County facility designated for this purpose and/or in a manner by which it is presently being accepted by the City and County for systems in the area. Short- and long-term plans call for the private operation and maintenance of the proposed STP. Grading plans call for the elevating the site of the STP to prevent flooding. Additionally, the sewage treatment plant consultant has indicated to us that temporary inundation of the STP will not cause the STP to malfunction.

The STP will be a low-rise structure, not higher than a single-story home.

(c) There is no improved drainage system on the project site. A drainage plan for the site has been prepared and reviewed by the Drainage Section of the City's Department of Public Works. (See Appendix C.) This plan was previously approved and consists of discharging surface water (falling on the roofs and parking areas) near an existing culvert (next to Kamehameha Highway) so that the runoff will go into the culvert and be discharged in Punaluu Stream, 800 feet down from the Highway.

- (d) Electricity and telephone are available on overhead lines along Kamehameha Highway. No gas lines are located in the area.
- (e) Solid waste will be collected and disposed of by a private refuse company.
- (f) Public schools which presently serve the project area include Hauula Elementary School and Kahuku High and Elementary School. Kahuku High and Elementary School will serve students from grades 7 to 12. The distances to these schools are 3± and 6.7± miles, respectively. Little or no students are expected to be generated by this project because of vacation and second residency use.
- (g) Recreational facilities will be provided on-site. Off-site, the Punaluu Beach Park is the nearest public park. The Park is within walking distance (500± feet) and provides 2.84 acres of beach and water oriented activities. Because this property is not adjacent to the shoreline, no beach access or right-of-way is required.
- (h) Retail and commercial facilities are available along Kamehameha Highway. These are relatively small and scattered commercial facilities include grocery stores, restaurants, service stations, laundromat, and specialty (tourist-oriented) shops. The closest area where a shopping center and larger stores can be found is Hauula, approximately five miles away (a 10-minute drive).
- (i) Medical facilities are not found in the immediate area. The nearest emergency medical facility, the Kahuku Community Hospital, is located eight miles from the project site. Normal medical facilities (e.g. doctors' offices, clinics) are located in Honolulu (a one hour drive from the project site).
- (j) The nearest fire stations are located in Kaaawa and Hauula. A fire call would normally be answered within ten to fifteen minutes.
- (k) Police from the Kaneohe Police Substation normally patrol the area (going to and from Kaneohe to Kahuku) along Kamehameha Highway. Because of this system, emergency calls from the project site should be answered within thirty minutes.
- (1) The major highway serving the area is Kamehameha Highway. Kamehameha Highway is a 2-lane, 2-way thoroughfare (at this location) and provides an acceptable level of service for present travel demands. It is anticipated that travel demands over the next 15 years will be accommodated by this thoroughfare.
- (m) Mass transit, in form of TheBus, is available along Kamehameha Highway. Bus stops are found within one hundred feet of the project site. Buses going to Honolulu or Kahuku normally run one hour apart.

2.7 <u>Timing of the Proposed Action.</u> It is anticipated that the project will be implemented as soon as all approvals and permits are issued. This may occur by Fall, 1981. Construction of the project will be done in one phase. The construction time will be approximately one year.

3. THE AFFECTED ENVIRONMENT

The condition of the project site was primarily discussed under subsection 2.5 (pages 4 and 5). Additional information provided in this section includes microclimatic conditions, flora and fauna, and water quality conditions. The location on the site is shown on Figure 1.

The project site fronts shallow, Class AA coastal waters which precludes any point discharge. The Punaluu shoreline is a popular beach area. Water related recreational activities include swimming, snorkeling, boating, fishing, and camping. A coral reef is located approximately 3,000 feet off-shore and the majority of the area in between is at a water depth of approximately 2 feet, according to the U.S.G.S. quadrangle map (Kahana, Hawaii).

The climate of the project area is fairly uniform throughout the year, as is generally characteristic of the entire island of Oahu. The mean annual temperature in the area is 74°F with monthly average ranges from 69°F in January and February to 79°F in August and September. The area receives an average annual precipitation of approximately 65 inches. Winds are typically (80 percent of the time) from the north, northeast; these are locally called the tradewinds.

Reconnaissance soil studies indicated that the site is blanketed with a layer of loose to medium dense beach sand that ranges from three to six feet deep. This layer is underlain by a layer of moderately weak and compressible silty sand and gravel to depths of 17 to 30 feet. This layer, in turn, is underlain by medium stiff to stiff silts to about 25 feet. The ground water level was encountered about 4.5 feet below the ground surface. (It should be noted, however, that there is no source of potable water on or near the project site.)

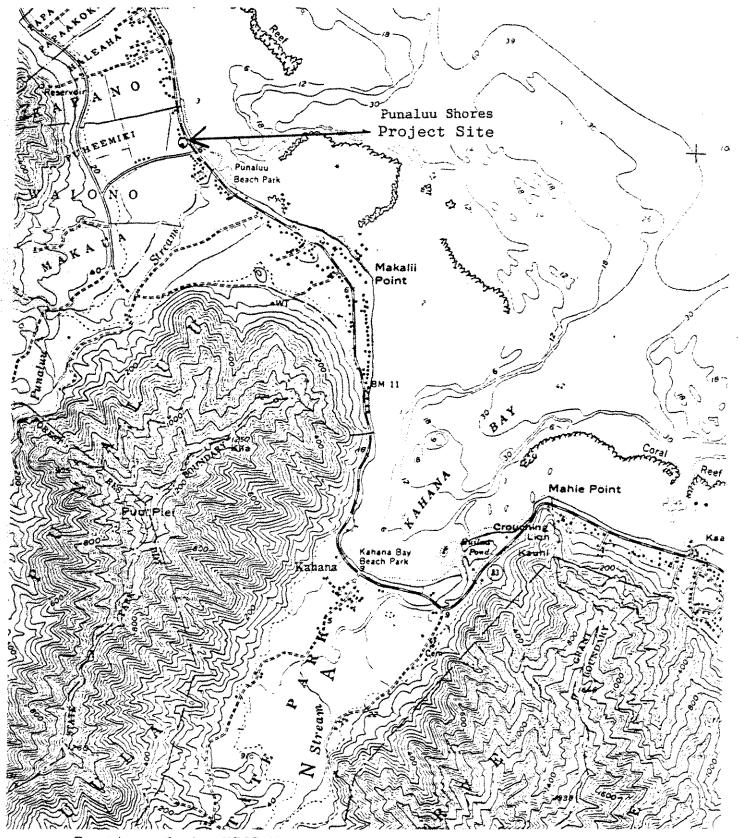
The present vegetation on the project site consists of noxious weeds, grasses, some coconut palms (at the borders), screwpine trees, koa haole, and caster bean plants. The weed and grass growth probably occurred after the 1976 clearing of the project site. (Table 1 provides additional plants observed on the site.) These plants are primarily exotic; there are no known rare or endangered species of plants on the project site.

Mammals on the project site are common and considered pests. These include the Polynesian rat (Rattus exulans), Roof rat (Rattus rattus), House mouse (Mus musculus), and Small Indian mongoose (Herpestes auropuctatus).

The avifauna (birds) on the site, include common, urban adapted species like the Cardinal, Barred Dove, Spotted Dove, Elepaio, I'iwi, Common Mynah, Pueo, Ricebird, House Sparrow, and the Japanese White-eye. These are birds found throughout Oahu. There are no known rare or endangered birds inhabiting the site or the surrounding area.

During the EIS Consultation Period, the U.S. Department of Interior, Fish and Wildlife Service (letter dated January 22, 1981), indicated concern about "nearby wetlands" that provide habitat for endemic and

Figure 1 USGS Map of the Punaluu and Kahana Area



N

Portion of the USGS Map of Kahana, Hawaii Scale 1 inch = 2,000 feet

TABLE 1

LIST OF EXISTING VEGETATION ON PUNALUU SHORES SITE*

Common Name	Hawaiian Name	Scientific Name
Screwpine	Hala, Pu-Hala	Pandanus odoratissimus
'Ilima	'Ilima-ku-kahakai	Sida fallax
Coconut Palm	Niu	Cocos nucifera
Milo	questro eniv	Thespesia populnea
Golden Crown-Beard	dia lake	<u>Verbesina</u> <u>encelioides</u>
Koa Haole	appendix max	Leucaena leucocephala syn. L. glauca
Sandbur	dia apa wa	Cenchrus echinatus L.
Beach wiregrass		Dactyloctenium aegyptium (L.)
Lovegrass	Hakonokono	Eragrostis tenella (L.) syn. E. amabilis (L.)
Cats Claw	Sites delay com-	Caesalpina sepiaria
Hairy Abutilon	we do no	Abutilon molle
Castor Bean	uno pao ma	Ricinus communis
Sensitive Plant	Hilahila	Mimosa pudica
Floras Paintbrush	Red Pualele	Emilio sonchifolia (L.)
Sugarcane	Kō	Saccharum officinarum

 $[\]star$ This only identifies the more predominant plants on the project site.

endangered waterbirds. Study of the wetlands in the surrounding area indicates that the closest wetland is located in Kahana Valley about 2.0 miles from the project site, over a ridge on the Kaneohe side of the project site. With this distance, and in consideration of the terrain between the site and the wetland, it is not anticipated that the project site would affect either the wetland or flyway patterns of the endangered avifauna.

4. THE RELATIONSHIP OF THE PROPOSED ACTION TO LAND USE PLANS, POLICIES, AND CONTROLS FOR THE AFFECTED AREA

The project site is designated Urban by the State Land Use Commission. The present Detailed Land Use Map for the area identifies the future use of the site as hotel/residential; the site is zoned R-6 (residential use a small portion) and H-1 (hotel). The proposed hotel/condominium is consistent with the State designation, present Detailed Land Use Map, and the zoning.

However, since the approval of the initial permits (1975), several laws have been enacted, and several proposed land use plans for the area are under consideration for approval. The requirement for the Shoreline Management Area (SMA) permit is now necessary. The new General Plan for the City and County of Honolulu ("Objectives and Policies," January 18, 1977) was passed by the City Council (Resolution No. 238). This area (Kahaluu to Kahuku) is identified as "rural" in the General Plan. The General Plan indicates that significant growth in this area is not desired. Because the overall objectives and policies of the General Plan are broad, the Council mandated the preparation of Development Plans for each major area. These Development Plans would provide, on a more detailed basis, the land use guidelines needed to implement the intent of the General Plan. At this time, the Development Plans are under review by the Council; drafts of the Development Plans are available, but are subject to final changes and approval by the City Council.

The draft Development Plan for this area is in conflict with the proposed use of this project site. That is, the present Detailed Land Use Map and zoning of the project site is in conflict with the draft Development Plan. The intent of the proposed Development Plan is to maintain the rural environment and its attractiveness. Also: "The intent is to minimize changes in existing communities in order to maintain the desired physical and social character and lifestyle." Relating the proposed project to these statements, it was found that the proposed action is inconsistent with the General Plan and the proposed Development Plan.

It was found that, at this time, the County's land use policies are in a state of change; while the project site has previously been approved and is in the process of getting new approvals under its present zoning, the proposed land use plans apparently contradict the use that is allowable under the existing zoning.

If the project is not allowed to proceed because of the contradiction, the loss of the "highest and best use" under the present zoning would be significant to the owner/developer. Several national and local cases of such a loss (e.g. downzoning) have resulted in a fair monetary compensation to the owner/developer. The immediate local case that would be similar is the property in Mokuleia where the Council provided about \$350,00 for the downzoning (to R-6) of the property. In the case of the Mokuleia parcel, the owners showed that they had "vested rights" in the apartment zoned property. It should be noted that for this project the developer has expended \$1 million for plans and studies to implement the hotel project since his purchase of the property. Other national cases of downzoning and compensation are referenced in Exhibit 7.

During the Draft EIS review, the Department of Land Utilization provided this comment on this issue of zoning versus <u>Development Plan</u> policies:

"The proposed Development Plan for the Koolauloa District designates the project site for residential use. We are reviewing the Detailed Land Use Map (DLUM) designation with the Department of General Planning and may ask them to consider an amendment of the DLUM to what may be a more appropriate designation. Should the DLUM be amended, we intend to move toward a rezoning to the new designation."

During the Draft EIS review period, one of the comments suggested that the Final EIS review the draft State Tourism Plan (Department of Planning and Economic Development, April 1, 1981). The draft Plan was reviewed. It was found that the Plan does not specifically address itself to this type of small "retreat-type" resort use. While it does address the impact of destination resorts and resort areas, it was found that many of the impacts of destination resorts would be substantially more significant than the proposed hotel at Punaluu. Also, the Plan did address the need for resident support in the establishment of a resort area/hotel; it was felt that resident support would provide a more amicable situation between visitors and residents. In this specific proposal, the community does not support the proposed project.

5. THE PROBABLE IMPACT OF THE PROPOSED ACTION ON THE ENVIRONMENT

It should be noted that, in general, people and their activities generate various magnitudes of environmental impact. Each individual produces and generates various forms of wastes and chemicals ranging from discarded food packaging to indirectly accounting for vehicular emissions and applications of fertilizers to supplement desired plant growth. Land modifications, building of structures, and infrastructures included in this and other similar projects also cause impact on the environment. Also, one must not forget that people's views, interactions, and economic inter-relationships affect the socioeconomic profile of a relatively small community such as Punaluu.

This review of the impacts of the proposed Punaluu Shores Project acknowledges that many forms and different magnitudes of environmental impacts will occur, simply as a result of the significant increase over the present residential density of the site. Through evaluation of various environmental components, and based on past experiences, the probable impacts were determined and are discussed in various sub-sections below.

Impacts of the proposed project were viewed in two categories. The first would be the site and construction work impacts. These are considered to be short-term, temporary effects. Although temporary, the activities include land modification which is likely to generate noise, fugitive dust and potential soil erosion (resulting in water pollution) under heavy rainfall conditions. The second category of impact can be termed "residential occupancy". This would be continual and would have long-term effects. It involves people's actions and their individual and collective resource requirements that results in modifications to their physical and socioeconomic environment.

5.1 Physical Impacts.

- (a) Grading will level the site sufficiently to build the proposed structures and pave the parking area. The site of the sewage treatment plant will be elevated so that flooding would be prevented. The building's dwelling units will be situated on or above the second floor, thus, flooding of the dwelling units will be avoided. Grading will conform with the Grading Ordinance, and the contractor must comply with all standards and regulations relating to site and construction work. Fugitive dust will be minimized through the wetting down of the work area. No unique topographical features are located on the site.
- (b) The microclimate will be slightly modified by the project. Heat from the asphalt surfaces may warm the project site. However, extensive landscaping and the eventual growth of shade trees will provide a ground-cooling effect. Ground winds will be modified with the construction of the building. This is normal in any case where a building is constructed.

During the Draft EIS review period, the comment that sunlight to the existing residences on the Kahuku side of the site would be blocked was made. The blockage of sunlight if it occurs at all should occur only during mid-morning hours for a short (less than one hour) period of time. Relating to the hotel obstructing wind patterns, it is noted that the area is affected by land and sea wind patterns, that is, during the day the cool breeze from the ocean blows inland, cooling the hotter land area. Subsequently, the residences on the Kahuku side of the project would not be affected because the proposed hotel would not block the predominant breeze from the sea.

- (c) Negligible impact on the flora and fauna of the site is anticipated. The vegetation within the site consists of common trees and noxious weeds. Likewise the fauna is exotic or common. It is likely that the clearing and construction activities will disturb the avifauna and may even cause them to leave the project site. However, in many cases throughout Oahu, these exotic and common species of birds often reestablish themselves after completion. The vegetation destroyed will be partially compensated with landscaping.
- 5.2 Economic Impacts. Economic impacts will include the increased real property tax paid on the project site. Also, the sales tax from purchase of the two-bedroom units, rental of the lodging units, and related real estate transactions. Future residents will slightly increase the volume of sales in the area (e.g. sales of groceries, fast foods, supplies). During construction, the project will provide jobs for the construction industry and to building, appliance, and furnishing suppliers.

Governmental expenditures in the form of additional man hours that may be needed for serving the project will be used. This includes monies for fire inspections, police personnel, road maintenance, sewage inspectors. These governmental expenditures would normally be expended for all types of projects. It is felt that these expenditures will be offset by the the increased tax revenues from the project. No governmental funds will be directly used for the development of this project.

Families purchasing the two-bedroom units will have financial security and jobs; no significant impact on employment patterns are foreseen. A few (5 to 10) jobs will be created by the hotel operation. It is likely that these jobs will be filled by people living in the Kaneohe to Kahuku area.

Indirectly, because of the higher value and use of the property, the surrounding residential and commercial properties may be affected, increasing their value. The increase in property taxes is predicated on the proportion of taxes itself (to the value of the property), and the increase in the property value. The increase in the property's value depends on the zoning, use, structures, capital improvements, inflation rate, value of similar property in the existing area, adjacent property uses, etc. In other words, the increase in property value is based on a variety of factors one of which includes adjacent property value. Subsequently, it is highly probable that the value of the adjacent properties and the taxes on these properties will increase with or without the implementation of the project.

5.3 Social Characteristics. Appendix A provides a more detailed discussion on the socioeconomic profile of the affected area. It is felt that the new residents will interact with the surrounding community; however, the extent of the interaction will be highly dependent on the individual residents of the proposed project. Interactions between the residents of the proposed project will also occur. It is felt that the new residents will have different lifestyles; however, because many of these people are seeking out a rural-type atmosphere, it is unlikely that they will encourage change or additional growth.

Social conflicts are difficult to predict, especially when a small (306 estimated) population is infused into the community. However, it would appear that the community is accustomed to a vacationing visitor (local and non-local), and that there are few instances of visitor/local conflict in this area. It should also be noted that Pat's of Punaluu, located 0.7 mile from the project site (in the Kahuku direction), has a similar hotel/condominium use, and that no social conflicts between visitors and locals appear to be occurring. At this time, the Punaluu Community Association and the Koolauloa Neighborhood Board #28 have taken a position against the project because it is inconsistent with the intent of the proposed Development Plan (see the discussion on the intent of the proposed Development Plan).

During the Draft EIS review period, the Punaluu Community Association provided the following opposing viewpoint on social impact. They letter stated:

"Projects which promote resort use cannot by their own nature blend into a rural-type atmosphere. Vacationers do not have a commitment to a community or to community needs. There is no time to develop 'interaction', only time enough to 'get the most out of their vacation dollars'. There appears to be no contribution that these visitors can make directly to the community, only to those to whom they pay their rental fees."

This viewpoint is included in the Final EIS since it represents an opposing opinion on the impact of the project on the community.

of the proposed project with the proposed <u>Development Plan</u> and the <u>General Plan</u>.) The project will not be consistent with the surrounding uses. The surrounding uses are in open space, agriculture, commercial, and residential. The condominium use of this property is considerable higher than these uses. This is desirable from the developer's standpoint because of the isolated and rural nature of this location. The future residents and visitors living within the site desire this type of setting.

As mentioned above, Pat's at Punaluu, is of a similar land use.

The project is consistent with the State and County's land use designation and zoning. The project is not consistent with the <u>General Plan</u> or the proposed <u>Development Plan</u>.

Appendix D provides a review of the project in respect to Chapter 205A, HRS, relating to uses within the coastal zone.

5.5 Impact on Environmental Quality.

(a) Minimal impact on water quality is expected. The sewage generated by the project site will be treated and discharged into injection wells. The effluent must comply with the criteria established in the Department of Health's Public Health Regulations, Chapter 38. An operation and maintenance manual for the plant must also be approved and filed with the Department of Health, in accordance with the Chapter 38. (See Exhibit 2.)

Regarding impact on groundwater, the Board of Water Supply (letter of March 19, 1981) during the Draft EIS review period, stated:

"The proposed sewage treatment and disposal system is not anticipated to affect existing potable groundwater resources if the effluent is discharged by gravity flow into an injection well that is less than 30-feet deep. The plans for any injection well deeper than 30-feet or proposal to pump the effluent into the injection well must be submitted to us for review and approval. Data on water quality and boring logs should be included with the submittal."

In addition, the sewage treatment pland consultant noted that:

"I would like to emphasize that the treated effluent from this proposed development will be of far higher quality than the <u>untreated</u> sewage flowing into the ground from a typical cesspool serving the single family residence. Therefore, concern should be focused on the existing cesspools in the area that pose a greater threat to the health and environment of the community."

Additional information on the coastal water quality to establish baseline information would prove to be extremely costly and time-consuming. Given the size of the project and the higher level of sewage treatment provided (in comparison to the adjacent cess-pools) such a study would appear to be impractical and unnecessary. Also, in 1976, Gordon Dugan, Ph.D., prepared a study of water quality impact on a proposed residential project in the Punaluu area. In regards to the affect of effluent on the receiving water, Dugan stated:

"The affect that the effluent from private sewage disposal systems will have on the receiving water, after passing through the soil zone, is nearly impossible to ascertain with a high degree of confidence, inasmuch as the following factors are not accurately known: the length and direction of the subsurface flow path; the type of substratum the effluent is flowing through and what effect it has on the constituent contained in the effluent; the dilution factor, both in the subsurface and the fronting ocean; and the dispersion patterns of coastal waters."

The Drainage Study prepared by R. M. Towill Corp. is included in Appendix C. Breifly, the Study states:

"The lot will be filled to elevation 9.5 feet for both the sewage treatment plant and the apartment area. The hotel building will have a first floor elevation of 10.0 feet. The site grading was designed to drain as much of the onsite storm runoff to the existing ditch along the southern boundary to reduce flooding that exists in the low-lying area to the west of the property. The existing ditch (south boundary) will be cleared and should aid in relieving the existing flooding in the low-lying area."

"The onsite drainage improvements being proposed are a grass swale to drain the western area of the site and concrete channel section to drain the northeast part of the site."

"The proposed grading and drainage plan shown in Figure 3 is necessary to keep the apartment—hotel complex and sludge treatment plant from being inundated during large storms. By directing the storm water falling on the project property to the highway culvert and cleaning the existing ditch leading to the culvert, a beneficial, rather than detrimental, effect is anticipated for the surrounding low—lying area."

The study has been reviewed and accepted by the Department of Public Works. Further information on the drainage, flooding, and sewage treatment plant are provided in Exhibits 5 and 6.

The storm runoff not absorbed into the ground will be discharged into Punaluu Stream, 800 feet from the shoreline. Based on the drainage plan, the total storm runoff will not be significantly greater than the existing storm runoff. The chemical content of the stormwater discharge will be similar to the urban stormwater runoff characteristic of the surrounding commercial/residential areas.

(b) Flood damage to the structural improvements on the project site will be minimized by elevating the site of the sewage treatment plant, and placing the living units on or above the second story of the building avoe the flood hazard level. The proposed project site is located within a tsunami inundation area where the tsunami elevation ranges from 8 to 10 feet above Mean Sea Level (Zone A4). Although a portion of the site is located within the Coastal High Hazard Area, a portion of the site is not situated within any designated flood plain, but rather is situated in an area of minimal flooding (Zone C).

During the Draft EIS review, the Department of Public Works noted that: "The proposed project is located in a Federal Insurance Administration Flood Hazard Area and must comply with the applicable ordinances." At this time there does not appear to be flood insurance requirements; however, should a requirement become known, the developer will comply with all applicable ordinances and insurances.

(c) Impact on air quality is expected to be minimal. During construction, fugitive dust will be mitigated by wetting down the work area. Indirect air quality impact in form of vehicular air emissions is insignificant in comparison to the over 15,000 ADT (average daily traffic) which passes along Kamehameha Highway. Based on an average of six trips per day per parking space-6 trips x 106 parking spaces = 636; this number would represent 4 percent of the ADT. In addition, it is likely that these trips would be taken during off-peak traffic hours (because of the visitor/vacation nature of this project); thus, the project would not likely increase any peak-hour congestion. The Department of Transportation has given preliminary concept approval to the proposed ingress/egress (see Exhibit 3).

Although no representative air quality data exists for the area, it is expected that the air quality meets the present State ambient air quality standards (Chapter 42) because of the rural/agricultural nature of the area.

During the Draft EIS review, comments on a potential odor problem from the STP and sludge beds were made. In regards to a possible odor problem from the STP or sludge bed, this matter was taken up by the Planning Commission, December 19, 1973. A portion of the transcript of the meeting is quoted below, the speaker responding to the odor question was Dr. Nathan Burbank, of R. M. Towill, Corporation.

"The STP for this particular installation is a design on the extended aeration plant; that is, the sewage is held in the tank for 24 hours in the presence of oxygen and activated sludge bacteria. The liquid portion is settled. The solids that remain are returned for re-aeration in the activated sludge plant.

As sewage is fed to such a plant, there always comes about an accumulation of biological organisms. This is part of the process. As they grow, they die and they must be removed from the process. They are removed in the aerobic digester. You notice in every case I mention this is aerobic, all in the presence of air and oxygen. The whole intention of this process is that it be as odor free as possible. In a true aerobic process, the odor certainly is not objectionable and often not noticeable.

The bacteria freed for this process is held in this aeration tank for aerated digestion for a period of about five days. It is during this period that much of the organic matter, and I won't say every bit of it, is converted to forms that are considered to be odorless..."

(d) Noise during the site preparation and construction of structures is expected. This noise is subject to the State Department of Health's Public Health Regulations, Chapter 44B, relating to Community Noise. Some construction noise, however, is inevitable and it is possible

that it may cause some distraction or annoy adjacent residents. If noise complaints occur, the contractor can take the following steps:

- (1) instruct workers to avoid any unnecessarily gunning of equipment,
- (2) install mufflers on all mechanical-moving construction equipment, and (3) construct a berm to act as a noise barrier.

The existence of this new project will create some noise from home and recreational activities. This is normal and should not generate significant or annoying noises. If noise becomes excessive, the management and/or police will usually intervene under the State's and County's noise standards and codes.

(e) Few view planes will be obstructed because of the 7-story hotel. The residents situated several hundred feet in the back (mauka) of the site along the low coastal plain can, for the most part, view only the surrounding vegetation. There are no residences directly behind the project site. The 7-story building will be visible from the adjacent areas (side and mauka) and from the ocean (toward land); other than that, the landscaping will shield the building and parking areas from the eye-level sight of pedestrians and motorists along Kamehameha Highway.

Based on comments received during the Draft EIS review period it was clear that several agencies and community organizations found that the 7-story hotel would be incompatible with the present rural environment and existing single-family structures. The view plane from single-family homes mauka of the site would include the 7-story hotel. Additionally, the view along the coastline would be affected by this proposed hotel. Also, the privacy of the single-family residences would be "invaded". While these may be valid concerns, it was noted that the zoning of the property (1966) allows hotel use. The property was zoned prior to the construction of many of the adjacent homes. Subsequently, the potential of having a high-rise hotel on the site was known to some residents. While the building and use is not consistent with the heights of the surrounding structures, it is highly subjective to consider the proposed height a "substantial degradation". For example, Pat's at Punaluu, a 7-story structure, does not appear to be overly obtrusive in its present setting. Finally, while the visitors and residents of the proposed building will have a view of adjacent homes in the surrounding area, this is not unlike other urban and rural areas on Oahu where, because of elevated structures or natural elevation (e.g. hill or mountain top) surrounding homes can be viewed by neighbors.

As for the exterior design of the building and the building's shape and size, the architect has indicated that the building's design is one which he found to be economical and efficient and that the exterior will be aesthetically pleasing and not just a "wall".

(f) The proposed hotel building is set back over 65 feet from the present Kamehameha Highway; subsequently, the driver's visibility along the Highway should not be affected.

- (g) The lights in the parking area and around the building will be placed so that only the immediate area below it is lighted. Further illumination would not only be costly but a waste of energy.
- 5.6 Impact on Historical/Archaeological Sites. There are no historical and/or archaeological sites on the subject site. (Reference: Sites of Oahu, compiled by Elsperth P. Sterling and Catherine C. Summers, Department of Anthropology, Department of Education, Bernice P. Bishop Museum, 1978.) Historically the site was planted in sugarcane; later, it was occupied by a single-family home. More recently, prior to 1976, the site was used for commercial luaus.
- 5.7 Impact on Infrastructure and Support Services.
- (a) Potable water is available to the project site. It is estimated that less than 30,000 gpd of potable water will be utilized.
- (b) An onsite package sewage treatment plant will be constructed.

 Approval from the Department of Public Works (Exhibit 4) and Department of Health (Exhibit 2) have been received. The sewage treatment plant consultant will submit the appropriate materials to the Department of Health to fulfill the applicable requirements.
- (c) Connections to existing overhead telephone and electrical lines on Kamehameha Highway will be made. Electrical energy for the proposed project is estimated to be 70,000 kwh per month.

During the Draft EIS review period, the Hawaiian Electric Company, Inc. (March 23, 1981) provided the following information on the project's impact on their electrical facilities: "At the present time, we can see no impact on HECO's transmission/distribution and substation facilities that will be caused by the project."

During the Draft EIS review period, the Hawaiian Telephone Company provided the following comments relating to telephone facilities:

"We have reviewed the subject Draft EIS and have no objections to its contents nor to the proposed project. However, we would like to call your attention to Section 2, paragraph 2.6 (d) on page 4 of the EIS regarding telephone facilities. Although telephone overhead lines exist along Kamehameha Highway, they are of insufficient capacity to service the proposed project. Consequently, a new overhead cable will be constructed on existing poles along Kamehameha Highway from our Laie Switching Center to the project site, a distance of approximately five miles. This new cable will be of sufficient capacity to meet all telephone requirements of the project as well as projected future requirements along the cable route for the next seven years."

- (d) Solid waste collection and disposal will be provided by a private refuse company.
- (e) Little or no school children will be generated by this project. Public schools are available to those children who may be attending public schools.

The Department of Education, during the Draft EIS review period, commented (March 24, 1981): "Our review of the draft EIS for the subject project indicates that it will have a negligible impact on enrollment at Hauula Elementary School and Kahuku High-Intermediate School."

- (f) Commercial and retail stores are within a fifteen minute drive from the project site.
- (g) Emergency fire, police, and medical services are available, but due to the rural nature of the area, these emergencies will not be answered as quickly as an urban area.

During the Draft EIS review period, the Fire Department (March 23, 1981) provided the following comments on the proposed project:

"We have no objections to the Punaluu Shores project. The Hauula Fire Station is approximately two miles and four minutes away from the proposed project. Supportive service will be provided by the Kaawa Station which is five miles and eight minutes away. Our chief concern is that the developer observes all fire prevention regulations while the project is being constructed."

The building plans incorporate fire protection devices as required by present fire codes. No specialized high-rise fire equipment is available at these fire stations.

(h) On-site recreational areas are available. The shoreline and Punaluu Beach Park is within a short walking distance. Other recreational sites, private and public, are found in Laie, Hauula, and Kahuku, all within ten miles of the project site.

At this time, the developer plans to satify the Park Dedication Ordinance by using the recreational areas within the site toward the requirements and by monetary contribution. Details will be coordinated with the Department of Parks and Recreation.

The site is not adjacent to the shoreline area; no public easement or right-of-way to the beach is necessary.

(i) The transportation system is adequate and can accommodate the traffic generated by the project site. Presently, the highest peak-hour volumes along Kamehameha Highway in this area occurs on Sunday afternoon. Recently (March, 1981) highest one-hour counts recorded was about 800 cars (both directions). Based on traffic analysis, there is justification to expect that Kamehameha Highway

under present conditions of a two-way, two-lane highway has a capacity of 900 vehicles per hour in one direction and 1,350 for both directions of travel at level of Service C. This leaves a surplus capacity of about 450 vehicles during the peak-hour condition. The addition of this project would be well within the capacity of the present highway.

Mass transit is available; however, it is likely that residents and visitors will have their own automobile because it provides individual mobility and convenience.

(j) During the Draft EIS review, the Police Department (letter of March 13, 1981) discussed the need for a crosswalk in the vicinity of the hotel so that guests could reach the beaches and the Kahuku-bound buses. In response to this comment, it was noted that in rural areas such as these, the pedestrians use their discretion in crossing the highway. However, the location of a crosswalk will be discussed the the Department of Transportation.

6. ANY PROBABLE ADVERSE ENVIRONMENTAL EFFECTS WHICH CANNOT BE AVOIDED

The following adverse environmental effects (both short- and long-term) cannot be avoided.

- (1) The site-clearing and construction work will result in temporary fugitive dust, some disruption to traffic, noise, and elimination of vegetation and displacement of fauna and avifauna.
- (2) Traffic will slightly increase. Kamehameha Highway presently has an average daily traffic of 15,000 vehicles, the proposed project will generate (at maximum) 636 vehicular trips per day. This amount represents about 4% of the total ADT. It should also be noted that the very little vehicular trips are expected during the peak hour period because of the visitor/vacation characteristic of the occupants.
- (3) The need for public services for fire and police protection, schools, and public recreational facilities will increase slightly.
- (4) The view plane will be obscured from several residential areas adjacent to the project and from the ocean to land view.
- (5) The project will not be consistent with the County's General Plan and the proposed Development Plan.
- (6) The project is opposed by the community organization and the area's neighborhood board.

7. ALTERNATIVES TO THE PROPOSED ACTION

At this time the applicant has not considered other alternatives. The proposed project, as described earlier, was approved and designed prior to 1976. It is possible that other designs and uses may be considered if approval is denied for this project. Until such action (disapproval) is taken, the developer has not indicated whether other alternative designs or uses will be considered. The developer present plans are to pursue this project. At this time, the developer notes that over \$1 million has been spent on plans and studies on developing the proposed plan. He has informed the Department of Land Utilization that the expenditure of these monies establishes his "vested rights" in the zoning of the subject site.

A no-action alternative will result in the land remaining undeveloped in its present state. Considering the value of the land under the current zoning, it is expected that the land will not remain unused for a long period of time, and that other alternative plan to develop the site will be eventually resubmitted. A no-action alternative would support the existing County General Plan as would a residential use of the site.

8. THE RELATIONSHIP BETWEEN LOCAL SHORT-TERM USES OF MAN'S ENVIRONMENT
AND THE MAINTENANCE AND ENHANCEMENT OF LONG-TERM PRODUCTIVITY AND
ANY IRREVERSIBLE AND IRRETRIEVABLE COMMITMENTS OF RESOURCES

The proposed action will result in a significant change from the site's present land use (from open space to a seven-story building).

The proposed action will use or commit the following resources:

(1) Land. The 1.768-acre site will be a long-term commitment to urban use. Once this use and density has been achieved, it is likely that this investment will be viable over a 30+ years. It is rare that once a site has been developed, the use of the site is downgraded. The use of this site forecloses the other future use options of the land.

The Punaluu Community Association provided this additional comment on this matter:

"A seven-story building for resort use will have a longterm commitment to urban use and a long term affect on the use of the surrounding lands. Agriculture uses are usually lost to pressures created by urban uses. These uses (resort vs. agriculture) are incompatible."

(2) Labor and Construction Materials. Labor will be the primary human resource used. Labor in the form of planning, designing, engineering, and constructon will be utilized during a short-term period. In the long-term period, labor related to building maintenance and security, management, real estate sales, and services will be used. Although labor will be used, this resource is renewable and will be compensated.

Construction materials such as wood, concrete, asphalt, steel, will be used. Landscaping materials (i.e. plants) and household appliances will also be utilized. Once construction and other materials are used it is likely that these materials will be used again.

- (3) Consumption of energy, water, and use of public facilitie and services.

 The project will place additional demands on energy, potable water, sewer system, police services, and public recreational areas.
- (4) Open space value of the project site. The open space value of the project site a resource. The proposed project will result in the loss of this open space along with impact on the ocean to shore view of the coastal area.

9. MITIGATION MEASURES PROPOSED TO MINIMIZE ADVERSE IMPACTS

The following mitigation measures will reduce adverse short-term and long-term environmental impacts.

(1) Mitigation of unwanted noise.

- (a) The contractor must have adequate mufflers on his construction equipment and through proper management avoid the "gunning" of machinery.
- (b) Noise from vehicles will be mitigated as automobile manufacturers comply with Feceral mandates for a "quieter" running automobile.
- (2) Mitigation of fugitive dust. Compliance with the grading permit and the wetting down of work areas will effectively reduce fugitive dust.
- (3) Air pollution from vehicles. Carbon monoxide from motor vehicles will be decreasing over the next several years due to Federal laws which will require automobile manufacturers to reduce air emissions from new automobiles. As the vehicular fleet replaces the cars on the road, the newer automobiles will contribute less to the air pollution.
- (4) Lessen impact on public recreational facilities. By incorporating a recreational area into development plans, it is anticipated that the residents will be more inclined to use on site recreational facilities.

Other mitigation measures are inherently provided by adhering to all City and State laws, regulations, and standards applicable to the project.

No mitigation measures are proposed to decrease local opposition or to select an alternative action that complies with the <u>General Plan</u>. These are conditions which are disadvantages to the project.

AN INDICATION OF WHAT OTHER INTERESTS AND CONSIDERATIONS OF GOVERNMENTAL POLICIES ARE THOUGHT TO OFFSET THE ADVERSE ENVIRONMENTAL EFFECTS OF THE PROPOSED ACTION

The height, setbacks, and use of the proposed building have been determined largely by the zoning restrictions. The determination of parking spaces and loading zones was based on the <u>Comprehensive Zoning Code</u> (CZC). The sewage treatment plant, sludge disposal, and effluent quality must comply with the Public Health Regulations, Chapter 38. Other regulatory requirements (e.g. fire protection devices, building structure, drainage facilities, access to the highway) must also be incorporated in the development plan. To this extent, it is felt that the compliance and mitigation measures within governmental policies are inherent in the initial project design.

The Special Management Permit (SMP) application, when filed, will identify and compare the project with the objectives and policies of the coastal management area. In this regard, this governmental review acts to determine if the proposed project is within the guidelines established to protect the shoreline areas.

11. ORGANIZATIONS AND PERSONS CONSULTED DURING THE EIS PREPARATION PERIOD

- 11.1 The EIS Preparation Notice. The EIS Preparation Notice was prepared by the Department of Land Utilization, City and County of Honolulu, based on the information obtained from the Environmental Assessment submitted by the applicant. The EIS Preparation Notice is dated October 6, 1980. In accordance with the "Environmental Impact Statement Regulations," the Notice was provided to the State Environmental Quality Commission (EQC). The Commission for informational purposes only and at the request of the Department of Land Utilization, published the preparation notice under the Register of Shoreline Protection Act Documents in the EQC Bulletin of October 23, 1980. The Regulations call for the Notice to appear in the EQC Bulletin; interested parties may then request a copy of the EIS Preparation Notice. If a request is received to review the Notice, the reviewer is given 30 days (from the date of the request) to provide comments. In addition to reviewers requesting a copy of the Notice, the applicant or his representative is expected to circulate to various governmental and civic agencies, and other interested parties a copy of the Notice. conforming with the latter process, the environmental consultants, Environmental Communications, Inc. (ECI) distributed copies of the EIS Preparation Notice to various agencies identified in Table 2. The Notice was mailed out on December 23, 1980 and requested comments before January 21, 1981.
- 11.2 Comments Received on the EIS Preparation Notice. A total of fifteen (15) letters were received in response to the EIS Preparation Notice. Of these written responses, three (3) agencies had no comments to provide at this time. In most cases the comments identified specific concerns that should be addressed in the EIS. These concerns included: the traffic congestion problem, water quality impact, detailed discussion on the sewage treatment plant, and socioeconomic impact. Table 2 identifies the agencies to whom copies of the EIS Preparation Notice were sent, the date of the comment, and the date of the response to the comment (if necessary). It should be noted that the Punaluu Community Association was not sent an EIS Preparation Notice until January 2, 1981, when a reviewing organization requested that the Association be included in the EIS Consultation Period.

Reduced, half-size copies of the letters received and ECI's responses to comments are provided in the following Section.

TABLE 2

PUNALUU SHORES PROJECT
AGENCIES INVOLVED IN THE CONSULTATION PERIOD

Agency	Date Notice Mailed	Date of Comment	Date of Response
City and County of Honolulu			
Honolulu Fire Department Department of General Planning Department of Parks and	12/12/80 12/23/80	1/09/31 1/21/81	* 2/02/81
Recreation Board of Water Supply Honolulu Police Department Department of Public Works Department of Transportation	12/23/80 12/23/80 12/23/80 12/23/80	2/26/81 1/08/81 1/20/81	1/30/81 2/02/81 1/30/81
Services	12/23/80	1/23/81	1/28/81
State			
Department of Agriculture Department of Transportation Department of Planning and	12/23/80 12/23/80	1/16/81 1/13/81	*
Economic Development Department of Land and Natural	12/23/80	1/22/81	1/28/81
Resources Department of Health Office of Environmental Quality	12/23/80 12/23/80	1/17/81	2/02/81
Control Environmental Center, University	12/23/80	1/19/81	1/30/81
of Hawaii Water Resources Research Center,	12/23/80	*Min-Hills	
University of Hawaii	12/23/80	NUM FAUN	
Federal			
Department of the Army, Corps of Engineers U.S. Department of the Interior,	12/23/80	1/16/81	1/28/81
Fish and Wildlife	12/23/80	1/26/81	2/02/81
Other			
Kunani O Hauula Life of the Land American Lung Association of	12/23/80 12/23/80	1/23/81	1/28/81
Hawaii Koolauloa Neighborhood Board	12/23/80	- Cape-Option	
No. 28 Outdoor Circle Punaluu Community Association	12/23/80 12/23/80 1/02/81	1/23/81 1/23/81	1/28/81 1/28/81

An asterisk (*) indicates that the agency had no comments to offer.

12. REPRODUCTION OF COMMENTS AND RESPONSES MADE DURING THE CONSULTATION PROCESS

Pages 33 to 49 contain reduced size copies of the comments and responses to the comments during the EIS Consultation Period. Where a substantial comment was received, the written response immediately follows the letter. The comments/responses are provided in the following order:

Agency/Organization	Date Comment Received	Date of Response	Copy of Comment on Page
City and County of Honolulu			**************************************
Police Department	1/08/81	2/02/81	33
Fire Department	1/09/81	waterway .	34
Board of Water Supply	2/26/81	1/30/81	35
Department of Public Works	1/20/81	1/30/81	38
Department of General Planning	1/21/81	2/02/81	42
Department of Transportation Services	1/23/81	1/28/81	45
State			
Department of Transportation	1/13/81	***	34
Department of Agriculture	1/16/81	- Albertage	37
Office of Environmental Quality Control	1/19/81	1/30/81	39
Department of Planning and Economic Development	1/22/81	1/28/81	41
Department of Health	1/17/81	2/02/81	47
Federal			
Corps of Engineers, Department of the Army	1/16/81	1/28/81	36
Fish and Wildlife Service, U.S. Department of the Interior	1/26/81	2/02/81	46
Private Organizations			
Punaluu Community Association	1/23/81	1/30/81	49
Life of the Land	1/23/81	1/28/81	48
Kunani O Hauula	10/15/80*	Allign adolps	49

^{*} Request received to be placed on the list of consulting parties.

POLICE DEPARTMENT

COUNTY OF HONOLULU CITY AND

Transment MS-MJP

January 6, 1981

Mr. F. J. Rodriguer Environmental Communications, Inc.

P. O. Box 536

Honolulu, Hawaii 96809

Dear Mr. Rodriguer:

Consultation Process Prior to Filing the EIS for the Proposed Punaluu Shores Project Subject:

We have two primary concerns regarding the proposed project.

Pirst, the addition of 102 units would mean an increase of approximately 306 residents, which should slightly increase the demands for police services in District IV. However, this increase could be minimized by attention to the principles of environmental security in the design of the planned project. Second, the project might add about 200 vehicles to the area. Since only 106 parking spaces are planned, there could be a parking problem. Also, the additional traffic will put considerable strain on Kamehameha Highway, which is already quite congested with traffic during rush hours.

We hope that this information will be of assistance to you.

Sincerely,

Chief of , Police FRANCIS KEALA

Administrative Bureau RARL THOMPSON Assistant Chief *†*:

Department of Land Utilization : U

ENVIRONMENTAL CONTRONS INC.

F J BODBIGUEZ.

February 2, 1981

Police Department, City and County Mr. Francis Keals, Chief of Police

of Monolulu

1455 South Beretania Street 96814 Honolulu, Hawait Attention: Mr. Earl Thompson, Administrative Bureau

Dear Chief Keala:

Subject: ElS Preparation Notice for the Proposed

Punaluu Shores Project

Thank you for your letter of January 6, 1981, commenting on the above-mentioned project. We have reviewed your concerns and provide the following dispositions:

- Security. The building will be secured and management personnel will be on duty at principal locations (lobby area). This should discourage thief or malicious behavior. _
- Traffic. It is anticipated that the parking spaces will be sufficient for residents and their guests. The project will add (at the wost) 15 cars to the peak hour traffic periods. This is not expected to create a significant or adverse lapact on traffic. ~

We appreclate your comments.

Pery truly yours.

Environmental Quality Countasion Land Utilization Mr. Walter S. S. Zane Department of Land Ut CC.

FJR:CKT:p1

A 1931 Z Z

9 1981 Z

FIRE DEPARTMENT

5

COUNTY OF HONOLULU CITY AND

ともない ないなどにんとう おりをボルン とののち かびかっちのぶのようだいし とうまださい かかをかり

en Anderson

M. N. Nonaka



January 6, 1981

Nr. Fred J. Rodriguez Environmental Communications, Inc. P.O. Box 516 Honolulu, Hawaii 96808

Dear Mr. Rodriguez:

Subject: Consultation Process Prior to Filing the EIS for the Proposed Punaluu Shores Project We reviewed the EIS Preparation Notice for the above project and have no comments to make at this time.

Should your staff need further information or assistance, please have them call Assistant Chief Lawrence Suganuma at 955-8304.

Sincerely

MELVIN N. NONAKA

Fire Chief

MKN: L3: eye

Dept. of Land Utilization ដូ P.S. Reference: Your January 6th letter with enclosed amendments: We are not changing above reply.

DEPARTMENT OF TRANSPORTATION STATE OF HAWAII

January 9, 1981

8,6953

STP

Mr. F. J. Rodriguez Environmental Communications, Inc. P. O. Box 536

Honolulu, Hawaii : 6809

Dear Mr. Rodriguez:

Proposed Punaluu Shores EIS Preparation Notice

Thank you for notifying us that an EIS is being prepared for the proposed Punsluu Shores.

Because the access to the development is from our highway, we recommend that the EIS discuss the traffic impact anticipated by the development and the setback provisions.

Ryckichi Higashiduha Director of Transportation Robert 14x Very truly yours

ENVIRONMENTAL COMMUNICATIONS INC.

February 2, 1981

Mr. Eyokichi Higashionus, Director Dapartment of Transportation State of Manuali

869 Funchbowl Street Ronolulu, Bavali STP 8,6953 Mafarence to Letter:

Dear Mr. Migashionner

Subject: MIS Freparation Notice for Proposed

EIS Preparation Notice. Your concerns on the traffic tapact and the setback provisions will be addressed in the Draft EIS. A summary of for your letter of January 9, 1981, on the abovementioned this information is provided below: Thank you

- figure of seven (7) trips per day par parking space (106 total parking spaces), 742 trips will be generated per day. Baing a 10 percent portion of the ADT provides a peak hour figure of about 75 cars. Because the weekend peak would be this project was added to the weekend peak hours as well as the smaller, weekday peak hours. Based on the reletively small amount of automobiles added to the peak hour, little Using a high (or worst-case condition) of greater importance, the additional autos generated by or no adverse impact on traffic to enticipated. Project traffic: =
- Sathack from the Kamehameha Highway: The proposed building will be setback 56 feet from the property line (which is not adjacent to the highway). The property line begins approximately 15 feet from the highway's pevenent. The parking spaces (for the project) are located 25 feet from the property line. ~

We appreciate your comments.

ery truly yours.

Environmental Quality Commission Department of Land Utilitation

F.M.: CKT:pt

BOARD OF WATER BUPPLY

EILEEN ANDERSON, Mayor

DAT GUON PANG, VICE CREMEN RYDKICHE HIGASHIONNA DONNA M. HOWBY'S FOSHIE H FUSHAKA Charman

Michael J. Chun HOBERT A SOUZA CLAUDE T YAMAMOTO

KAZU MAYASHIDA Manager and Chial Engineer

CHY AND CHIMIY OF HOMOLULU

630 SOUTH REPETANIA

HONOLULU, HAWAH 96843

January 12, 1981

Mr. F. J. Rodriguez Environmental Communications, Inc.

P. C. Box 536

Honolulu, Hawaii 96809

Dear Mr. Rodriguer:

5 Your Letter of December 23, 1980, the EIS Preparation Notice for Proposed Punaluu Shores Project Subject:

We do not have any objections to the proposed project. However, the EIS should indicate we are not making any water commitments in advance because of our tight water situation. Mater commitment determinations for new developments are being made only when construction drawings or building permits are submitted to us for review and approval. Developments that require action by the City's Department of Land Utilization must receive approval from that department before we will take any action.

When we review your project, we cannot guaranter that water can be made available. The issuance of a water commitment will depend upon the adequacy of our system's reserve pumping capacity to serve your project. The EIS should also discuss the potential impacts that sewage effluent disposal may have on water resources in the immediate and surrounding areas. If you have questions or require additional information, please call Lawrence Whang at 548-5221.

Very truly yours

Manager and Chief Engineer KAZU HAYASHIDA

Dept. of Land Utilization

January 30, 1981

630 South Beretania Street Ranager and Chief Engineer Nonolulu, Hawait 96813 Board of Water Supply Mr. Kezu Haysehide

Dear Mr. Sayashids:

Subject: EIS Preparation Motice for Proposed

Thank you for your letter of January 17, 1951 on the abovementioned project.

afte was cleared and some aits work was completed. At that point the developer chose to discontinue the aits work. Presently, the developer wishes to continue the asse project and now must resubmit the plans to We note that this project was initiated in 1973. By 1977, the project war four agencies for their review and approval. The developer informs us that a water seter for the proposed project was approved and installed in 1977 (Account No. 664168454). Therefore, potable water is already evallable to the proposed devalopment.

At this time, the developer is planning to install a sewage treatment based on the quality of the trastment, no problems or adverse impact on water resources due to the effluent disposal in the immediate or plant which will provide for an equivalent of mecondary treatment. surrounding area is anticipated.

Fery truly yours,

FJR:CKT:pi

Mr. Walter E. B. Zane Environmental Quality Commission Department of Land Utilization ::22

DEPARTMENT OF THE ARMY

U. S. ARMY ENGINEER DISTRICT, HONOLULU 手下 化化水下医剂 化水物水红 非由新拉勒

PODED-PV

13 January 1981

Environmental Communications, Inc. 1152 Bishop Building, Suite 508 Hr. F. J. Rodriguez

Honolulu, HI 96809 PO Box 526

Dear Mr. Rodriguez:

Per your letter requests dated 23 December 1980 and 6 January 1981, we have reviewed the City and County of Honolulu, Department of Land Utilization Environmental Impact Statement (EIS) Preparation Notice dated 6 October 1980 for the Punaluu Shores Project, Oshu and its amendment dated 5 November 1980. We have prepared the following comments. a. There are no US Army Corps of Engineers' projects that would be affected by the proposed project, and there are no Corps regulatory requirements that are applicable.

b. The proposed project efte is located within a teumani inundation area where the teumani elevation ranges from 6 to 10 feet above Mean Sam Level (Zone A4). Although a portion of the project site is within the cosstal flood plain, it is not situated within the Cosstal High Marard Area as stated in the RIS Preparation Notice (Item C-2, see inclosure 1). A portion of the project site is not situated within any designated flood plain, but rather is located in an area of minimal flooding (Zone C).

Thank you for the opportunity to raview the XIS Preparation Notice for this project.

Sincerely,

Chief, Engineering Division

As stated

1 Incl

ENVIRONMENTAL. COMMUNICATIONS

MIGGE 3

January 28, 1981

U.S. Army Engineer District, Bonolulu Fort Shafter, Hawail 96558 Mr. Kisuk Chaung Chief, Engineering Division Department of the Army

Dear Mr. Cheung:

EIS Preparation Notice for Proposed Ponalus Shores Project Subject:

Thank you for your comments of January 13, 1981, regarding the abovementioned subject. The information provided in your letter indicating that the Corps has no regulatory requirements for this project, and the site's A4 Flood Mazard Zone will be incorporated into the Draft EIS. This additional information is appreciated.

27

Wery truly yours,

PLJ:CKT:p1

cc: Mr. Walter S. S. Zana Department of Land Utilization Environmental Quality Commission

GOVERNOR



CHAMMAN BOARD OF ADRICULTUME DEPUTY TO THE CHAIRMAN TURIO RITAGAWA JOHN PARIABLE

BEPARTMENT OF AGRICULTURE
1428 SO KING STREET
HONOLULU, HANAH 88814

January 14, 1981

Mr. Fred J. Rodriguez

Environmental Communications Inc. 1152 Bishop Building, Suite 508 P.O. Box 536

Monolulu, Mawaii 96809

Dear Mr. Rodriguez:

Consultation Process Prior to Filing the EIS for the Proposed Punaluu Shores Project IMX: 5-3-05:2, 38 - Walter S.S. Zame, M&C Ltd. 7e:

The Department of Agriculture has reviewed the subject notice and does not have any comments to offer at this time. We do appreciate the opportunity to comment.

Sincerely,

JOHN FARIAS, JR. Chairman, Board of Agriculture

cc: Department of Land Utilization

DEPARTMENT OF PUBLIC WORKS

CITY AND COUNTY OF HONOLULU

HOROLULU HAWAH #6413 AND MOUTH MING STREET



SHEETARL J. CHILM SHEET FOR AND CHIEF EMBLER

1 J MODPIGULT

ENV 81-14

January 15, 1981

Mr. Fred J. Rodrigues Environmental Communications, Inc.

P. O. Box 536 Honolulu, Hawali 96809

Dear Mr. Rodriguez:

EIS Preparation Notice for the Proposed Punaluu Shores Project Z.

de have reviewed the subject notice and have the following comments.

- The report on the proposed drainage system for the development is acceptable.
- That portion of Kamehameha Highway fronting the project is owned by the State of Hawaii.
- The proposed private sewage treatment plant is located outside the service area of the proposed Hauula-Punaluu disposal system under the 208 plan. Therefore, the proposed facility should be constructed as a permanent installation without possibility of being abandoned and connected with the future municipal
- Sludge handling facility and effluent disposal plans for the sewage treatment plant should be included and discussed in the EIS. ÷
- To be in conformance with the City's 208 Plan, a certified operator will have to be retained to operate the facility. Also, the proposed financial scheme to support the proper operation of the facility should be included as a matter of information. *

Very truly yours,

Director and Chief Engineer MICHAEL J. CHUN

Engineering

270 ž

ĕ

JAN 20 1981

ENVIRONMENTAL COMMUNICATIONS INC.

January 30, 1981

Director and Chief Engineer City and County of Honolulu Department of Public Works 650 South King Street Mr. Michael J. Chun, Honolulu, Mawail

Dear Mr. Chung

EIS Preparation Notice for Proposed Punaluu Shores Project Subjects

Thank you for your latter of January 15, 1981 on the abovementioned preparation notice. In response to your comments (Items 3, 4, and 5), we note that the information you requested on the sewage treatment plant will be in the Draft EIS. We appraciate your comments.

Wary truly yours,

Mr. Walter S. S. Zana Environmental Quality Commission Department of Land Utilization

1185 BIRHOP BURGINNG, BUITE SOB . F G BOX 136 . FRONDLING HAWAII MINO . TRUBPHONE (MINISTER)

38



HARRY Y. AKAGI TELEPHONE NO

OFFICE OF ENVIRONMENTAL QUALITY CONTROL DEPARTMENT OF HEALTH STATE OF HAWAII MONCALATE HANNING BEGET PS HAL SKALINGE BY MOON 30

January 16, 1981

Mr. F. J. Rodriguez Environmental Communications, Inc. P.O. Box 536 Honolulu, Hawaii 96809

Dear Mr. Rodriguet:

Subject: ElS Preparation Notice for the Proposed Punaluu Shores Project

Ne have reviewed the subject EIS preparation notice and

offer the following comments:

We note that the EIS is being prepared under Ordinance 4529 as amended. As such, the Department of Land Utilization will distribute the statements for agency and public review.

We note that the draft development plan for this windward area is for residential use and not for hotel-condominium use as being proposed by the applicant. Is the alternative of residential development under consideration? The exi ting view planes will be altered considerably by the proposed seven-story, two-wing building. Drawings or photos depicting the proposed changes in views should be shown in the EIS.

The socio-economic impacts of the project, especially on the surrounding residents should be discussed.

Measures that would reduce the flood and tsunami hazard to the site should be discussed.

Mr. F. J. Rodriguez January 16, 1981 Page 2

Thank you for permitting us to review and make comments on this notice. Sincerely,

Acting Director

ENVIRONMENTAL COMMUNICATIONS INC.

January 30, 1981

Mr. Marry Y. Akagi, Acting Director Office of Environmental Quality Control Department of Health 550 Malekauvila Street, Room 301 Honolulu, Rawail 96813

Dear Hr. Akagi:

Subject: #18 Preparation Notice for Proposed Funding Shores Project

Thank you for your letter of January 16, 1981, commenting on the abovamentioned EIS Feparation Notice. Below, are our responses to your comments and concerns. "Is the alternative of residential development under considera-

The developer is not considering single-family residential use of the property. It should also be noted that 48 units (of a total 102 units) will be sold as residential condominium units.

(2) "brawings or photos depicting the proposed changes in views should be shown in the EIS."

We have requested that any visual aids now available he provided to us for inclusion in the EIS. If these are not available, we will provide a detailed description on the building's impact on the viewplane.

(3) "The socio-economic impects of the project, especially on the surrounding residents should be discussed."

The socio-economic impact on the community will be included in the Draft ElS.

(4) "Measures that would reduce the flood and tennami hazard to the site abould be discussed."

The U.S. Cotps of Engineers' letter, dated January 13, 1981, states:

The proposed project site is located within a causant invendention area where the taunaal elevaton ranges from 8 to 10 feet above Mean Sea Level (Zone A4). Although a portion of the project site is within the coastal flood plain, it is not situated within the Coastal Mazard Area as stated in the EIS Preparation Notice

THE BESINGS BUTCHING BUTTE SEE . P. G. BOR SEE . HOMOLULU HAWAIT SEEDS . TELEPHONE (ROS) 421-4361

Mr. Barry T. Akagi, Acting Director February 2, 1981 Page 2

(Item C-2, see inclosure 1). A portion of the project exte is not situated within any designated flood plain, but rather is located in an area of minimal flooding (Zone C)."

This information on flooding any mitigation measures (if any) will be provided in the Draft 215.

fary truly yours,

Mr. Walter S. S. Zane Department of Land Utilization Environmental Quality Commission

Ç

PJR:CKT:p1

GFORGE R ARREPSHI

HACH TO KONO

FRANE SKRIVANER

F J RODMOUEZ.

January 19, 1981

Ref. No. 2611

Mr. Fred J. Rodriguez Environmental Communications, Inc. Horolulu, Hewali 96809 P.O. BOX 536

Dear Mr. Rodriguez:

ž. 1

Paralua Shores Condominium, Environmental Impact Statement Preparation Notice SUBJECT:

Thank you for giving us the opportunity to review the subject EIS Preparation Notice. We find that the document has adequately identified potential environmental, social and economic impacts which can be anticipated as a result of the proposed project. We have no further specific remarks to offer at this time, but would like the privilege of commenting further when the draft EIS is svailable for review.

Hide to Kono Sincerely,

Office of Environmental Quality Control
Department of Land Utilization, City and County of Honolulu כני

ENVIRONMENTAL COMMUNICATIONS INC.

January 28, 1981

State of Hawaii, Kamamalu Building P. O. Box 2359 Department of Planning and Mr. Hideto Kono, Director Economic Development Honolulu, Rawall

Dear Mr. Kono:

BIS Preparation Notice for Proposed Punaluu Shores Project Subjact:

Thank you for your comments of January 19, 1961. As indicated in the Notice, we will be discussing in greater detail the potential environmental, social, and economic impacts of the proposed projec. Upon completion, we will submit copies of the Draft EIS to the Environ-mental Quality Commission for processing. A copy of the Draft EIS will be sent to your agency for review at that time.

A. J. Control

PJR:CKT:p1

Environmental Quality Commission Land Utilization Mr. Walter S. B. Zane Department of Land Ut. : 33

DEPARTMENT OF GENERAL PLANNING

CITY AND COUNTY OF HONOLULU

#80 \$0UTH KING \$TREET HONOLULU HARANI SEELS



DGP12/80-3528 (GO)

January 20, 1981

Environmental Communications, Inc.

Honolulu, Mawaii P. O. Box 536

Gentlemen:

Environmental Impact Statement Preparation Notice for Punaluu Shores Condominium, Punaluu, Koolauloa, Oahu Comments Requested December 23, 1980 assessment by the Department of Land Utilization generally outlines the areas of concern. in our review of the impact statement, we will be particularly interested in the following area of concern:

Relationship of the project to the General Plan and the proposed Development Plans (DP's)

Although the Development Plan for Koolauloa is just a proposed plan at this time (with probable adoption in the near future), the goals and objectives embodied in this document must be considered when evaluating the merits of future developments for the following reasons:

- government/citizen interaction—a process that included an intensive citizen participation effort through the Neighborhood Boards and the Development Area Organizations. As such, the Development Plan is a statement of concerns of both the City and County and the residents of the Koolaulos community. The Development Plan was developed as part of a process of
- intensity of urbanization than is prescribed by the current General Plan of the City and County of Honolulu. The proposed DP for the area recognizes this fact and specifies a land use pattern which implements the intent of the General Plan. Detailed Land Use Maps allow a much greater ď

Environmental Communications, Inc.

The intent of the proposed Development Plan is ". . . to protect and enhance the rural attractiveness of the area." To achieve this. ". . . views of the lateral Koolau ridge and deep inland valleys of southern Koolauloa should be maintained. Panoramic and continuous views of the coast and sea . . . should also be protected. The proposed Development Plan also states that: "Residents should be offered the opportunity to develop social patterns and lifestyles within a rural setting as expressed by neighborhoods or small housing clusters which are defined by open space boundaries, and which blend into the surrounding landscape with as little disruption as possible to the scenic quality of the area."

Further: "The intent is to minimize changes in existing communities in order to maintain the desired physical and social character and lifestyle."

Also, the proposed Development Plan for Koolauloa shows the entire project site in residential use. The intent of the DP is to maintain the entire area as a rural, low profile residential environment with a 25-foot height limit.

The impact statement should include discussions addressing the following questions:

- How does the project relate to the goals and objectives of the City and County of Honolulu for the Roclaulos area, especially in light of the above statements as excerpted from the proposed
- What are the community's attitudes toward building heights and future developments in the area?

affecting the present physical and social nature of these areas shall be made only when community needs or public interests can The proposed DP for the area further states that "Changes be demonstrated." Can the project be justified in light of this? Can community needs or general public interests be shown? What are Koolaulos Neighborhood Board No. 28's comments to these questions? Thank you for affording us the opportunity to review the preparation

Sincerely

CHOM WILLARD

Chief Planning Officer

WTC: fmt

ENVIRONMENTAL COMMUNICATIONS INC.

Pabruary 2, 1981

Mr. Milard T. Chow, Chief Planaing Officer Department of General Planning City and County of Monolulu 650 South King Street

Dear Mr. Chows

Honolulu, Mewail 96813

Subject: RIS Preparation Notice for Proposed Punelou Shores Project

Thank yow for your latter of January 20, 1981, regarding the abovemental Ergarding the project's relationship to the City's concerns and comments regarding the project's relationship to the City's General Flan and the Proposed Development Plan and the "community's attitudes toward building heights and future developments in the area." As indicated in your discussion, the proposed project is not consistent with the goals and objectives set by the Ceneral Plan or the proposed Development Plan. However, the development for this project. Unfortunately, the project vas not developed because of marketing constraints. It should also be noted that the roans for the building area is designated R-1, Resort Hotel. We resite that there is a movement to greaters and profect the rural communities on Oshu. The shillty of the designated Soning sod an investment in the property that reflects the designated soning sod an investment in the property the reflects which the courts are still determining the extent to which the property over must be compensated for downcoing a property the equivation of downconing. We will include a discussion on the project's consistent with the present consistent with the property vite the Ceneral Plan and the property vite the Ceneral Plan and the property vite the Ceneral Plan and the propesed Development vith the present config.

During the EIS Consultation Pariod, the Puseluu Coumunity Association and Rooisulos Neighborhood Board No. 26, indicated that the proposed building is incompatible with the surrounding neighborhood. Their position will be included in the Draft EIS, as well as a copy of their letter.

Mr. Willard T. Chow February 2, 1981 Page 2 A copy of the Draft MiS will be sent to your organization for review this anoth.

J. Rodrigues

P.JR.CKT:p1

cc: Mr. Walter S. S. Zane Department of Land Utilisation Environmental Quality Commission

A S S C C I A T I C N Hauula, Hawaii 96717 **>**4 € ≀ . ن ن F. C. A. Z. U. U. P. C. 30x 239

January 20, 1981

Er. F. J. Rodriguez Environmental Communications, Inc. Fost Office Box 536 Honolulu, Hawail

Re: Punaluu Shores EISP Notice

Dear Sire

Impact Statement Freparation Notice issued by the Department of Land Utilization relating to the proposed Punaluu Shores Project. Please be informed that the Punaluu Community Association and the Koolauloa Neighborhood Board #28 have taken a The Punaluu Community Association has reviewed the Environmental firm position against any further resort development in Punaluu and this is reflected in the proposed Development Plan. The Association is in general agreement with the adverse impacts (III-k) listed by the Department of Land Utilization and we feel that it is imperative that they be thoroughly addressed. Although we accept that there would be impacts on our highway, scenic and visual environment, need for increased support services, roll property value, etc., we would like to comment in cetail shout some of our for concerns.

- in a particularly sensity.

 Clooding and tsunami inundation, situated in both the fresh water flooding and tsunami inundation genes. The site is in very close proximity to residential lots which may possibly be affected by odor, noise, and seepage. The effect of effluent seepage into the shoreline is of extreme concern as there is no reliable centrol of viral contamination. This in turn would pose a threat to marine life and restrict swiming and fishing in the ocean fronting the development which is designated class AA Coastal
- 2. <u>Population increaser</u> The projected population increase shoreline fronting the project on the recreational use of the shoreline fronting the project. This beach is popular with fishermen as well as families and small picnic groups. Communities in Koolauloa are considered stable residential areas. The influx of the projected 306 transfert persons will have a major impact on the community and its support services.
 - 3. Physical Structure: View plane will be obscured by the seven story structure which is not compatible with the scenic. rural, agricultural environment.

Sincerely.

Community Assoc. cler, Inc. Creight U. Mattoon, President

ENVIRONMENTAL COMMUNICATIONS INC.

January 30, 1981

Mr. Creighton U. Matoon, Fresident Funeluu Community Association, In. P. O. Box 239 96717 Haunia, Havail

Dear Mr. Mattoon;

Subject: EIS Preparation Notice for Proposed Punaluu Shores Project

Thank you for your letter of January 20, 1981 on the abovementioned preparation notice. We will address your concern relating to the flood hazard zone, the sewage treatment plant, and the effect of sewage effluent on the shore-line. In regards to population increase, we note that 306 people is not a significant increase for the community. Although some impacts on the community and support services are expected, these impacts are not considered to be asjor or doverse. This subject will be elaborated upon in the Draft EIS. Finally, impact on the view plane will be discussed in the Draft EIS. We would concur that this proposed development will pertially obsecure view planes looking from makel to mauka.

We are at present praparing a Draft ZIS and anticipate that a copy will be sent to your organization for review and comments.

F. J. Rodriguez

P.JR:CKT:p1

Environmental Quality Commission Department of Land Utilization Mr. Walter S. S. Zane :33

DEPARTMENT OF TRANSPORTATION SERVICES

CITY AND COUNTY OF HONOLULU

HONDEULU MUNICIPAL BUILDING \$50 SOUTH KING STREET HONOLULU MANATI BESTS

ACT & SNDERSON



Environmental Communications, Inc. P. O. Cox 536 Honolulu, Hawaii 96809

Gentlemen:

Subject: Your Letter dated December 23, 1980 Regarding Consultation Process Prior to Filling the EIS for the Proposed Punaluu Shores Project TMK: 5-3-05: 2, 38 He have reviewed your submittal and recommend that the access roads from the project site to Kamehameha Highway be coordinated with the State Department of Transportation since Kamehameha Highway is under their jurisdiction. In addition, the access roads should include sidewalk areas to accommodate pedestrian traffic,

/. c

Very truly yours.

RAP: dy

ENVIRONMENTAL

F J RODRIGUE?

ROY A PARKER TE12/80-3546

January 28, 1981

Department of Transportation Services City and County of Honolulu Mr. Roy A. Parker, Director 96813 650 South King Street Honolulu, Mavail

Dear Mr. Parker:

Subject: EIS Preparation Motice for Proposed Punaluu Shores Project

Thank you for your letter of January 21, 1981. We note that the ingress/egrass to the project site from Kamehamsha Highway has been coordinated with and previously been approved by the State Department of Transportation.

We also note that there is no "access road" per se. The ingress/egrees will lead directly to a parking area for the project.

Wery truly yours,

P. J. Rodriguez

FJR: CKT: p1

Environmental Quality Commission Department of Land Utilization cc: Mr. Walter S. S. Zane



United States Department of the Interior

FISH AND WILDLIFE SERVICE

BOO ALA MOAMA BOULK KAME P O ROX SOLAT

Rooms 6307

F J HOOMIGUEZ

January 22, 1981

Environmental Communications, Inc. Monolulu, Mavail 96809 Mr. Fred J. Rodriguez P.O. Box 536

ElS - Praparation Notice Punaluu Shores Project Punaluu, Ochu, Havaii 2

Dear Mr. Rodriques:

preparation notice concerning the proposed development of a seven-story, We have raviewed the subject Environmental Impact Statement (EIS) two-wing condominium building at Punaluu, Oshu, Rawaii.

project site, nearby werlands may provide habitat for endenic and endangared waterbirds, and the project afte may be transitted by these birds. The EIS must address all potential direct or indirect impacts on these species Although we agree that endangered apecies probably do not inhabit the including their flyways.

the shallow reef flat immediately offshore from the project site. Extension the cutfail to deeper ocean waters at the reef's edge would be costly and also would create adverse impacts on fishery resources. These impacts a discharge into any freshwater stream or wetland, as well as onto We are most concerned with the potential impacts a point discharge of treated sewage effluent will have on aquatic biota, and would oppose wast be addressed in the EIS. auch

In view of these potential impacts, we recommend also that the National Marine Fisheries Service be consulted regarding the preparation of this

We appraclate this opportunity to consent.

Leen Tet of lug Deputy Project Leader for Navin D. Holmberg Sincerely yours,

Environmental Services cc: Department of Land Utilization

Martional Martine Flaheries Service service service services services

Save Energy and You Serve America!

JAN 26 1981

ENVIRONMENTAL COMMUNICATIONS INC.

February 2, 1981

U.S. Department of the Interior Environmental Services Deputy Project Leader for Fish and Wildlife Service 96850 dr. Mevin D. Holmberg Honolulu, Havaii P. O. Box 50167

Dear Mr. Holmberg:

Subject: EIS Preparation Notice for Proposed Punaluu Shores Project thank you for responding to the EIS Preparation Notice for the above-mentioned project. We have reviewed your concerns and provide the following reaponses:

- Bowever, reviewing the various publications on weilands on Oshu, the nearest "wetland" is located in Rahana Valley (reference: "An Ornithological Survey of Rewallan Watlands, Volume Two," prepared by Ahukaanu Productions for U.S. Army, Engineer District, Honolulu, December, 1977). This is located over 2.0 miles from the project site, over a ridge (on the Kancohe mide on the project mide). With The "nearby wetlands" are not identified in your latter. this distance, we feel that review of flyways would be unnecessary.
- would have much lesser impact than the present cesspools used The sevage effluent would receive secondary treatment and be disposed of via injection wells on the project site. This by the surrounding homes.
- The period for the EIS consultation is completed; the National Marku. Fisheries Service will be sent a copy of the Draft ElS for review. Ę

We appraclate your concerns in this matter.

Wery truly yours

Environmental Quality Coumission Department of Land Utilization Mr. Walter S. S. Zane

cc1

FJR:CKT:p1

el de autorogénes bugh de meman

DEPARTMENT OF HEALTH STATE OF HAWAR

January 23, 1981

HONOLOGY WAS SENSON # S 804 3376

in restr. states rater to

PARTY DISCOUNT ASSESSMENT

BECHARA A L VINEN PROCTOR OF HEALTH

A MARINE THE STATE OF THE STATE

Dear Mr. Nodriguez:

Horolulu, Hawaii 96809

P. O. BOX 536

Environmental Communications, Inc.

Mr. F. J. Modriguez

Subject: Request for Comments on Proposed Environmental Impact Statement (E1S) for Punaluu Shorem Project

Thank you for allowing um to review and comment on the subject proposed We have reviewed our files and submit the following information: EIS.

- The project was formally called Punaluu Hotel or Punaluu Shores and was reviewed for the use of a private STP starting back in December of 1972. ...
- On July 31, 1974 the Department approved plans for the utilization of a "Mobilpack-E" STP subject to performance testing. ~
- plan. The ravised plan proposed a 37,684 gpd STP by Hanna Enterprises. Plans called for 48 two-bedroom and 54 studio units. Plans approval was based on Chapter 38 regulations effective August 5, 1973. On Movember 28, 1975 the Department approved a revised treatment plant
- On June 13, 1980 Mr. James Taugawa requested a status determination from us requiding the STP plan approval of November 28, 1975.

÷

- Movember 25, 1975 STP approval was valid provided there were no changes must meet the new permit to operate application filling requirements. We requested the name and address of the owner such that an application to the project. In addition we informed Mr. Taugawa that the owners On July 1, 1980 we responded to Mr. Tsugawa that the Department's for a permit to operate could be sent. 'n
- As of this date, we have not received a response from Mr. Teugaus or the owners regarding the permit to operate application. ģ

Mr. F. J. Rodriguer

January 23, 1981

÷

Conclusion:

We have not received any revised plans to verify that the current project is identical to the project approved on Movember 25, 1975.

current Chapter 38 to this date, we believe that the project has violated Section 3.9 of Chapter 38. Therefore, the project's treatment works must mest all of the applicable requirements of the current Chapter 38. Since more than 12 months have elapsed from the effective date of the

If you should have any questions, please feel free to contact Harold Yee at telephone 548-6410.

Sincerely,

Deputy Director for W MELVIN K. KOIZUMI

Environmental Health

JAN 27 1981

GROUP FOR ENVIRONMENTAL RESEARCH AND ACTION

250 S. Hetel St., Fra. 211 Hundlely, i.e. 33, 94813 UFE OF THE LAND

Th: 521-1330

ENVIRONMENTAL CONNICATIONS INC.

Fabruary 2, 1981

State of Savall, Department Mr. Melvin K. Kolzumi Environmental Health Deputy Director for of Health P. O. 8x 3378

Dear Mr. Kolzumit

Scaolulu, Havell

EIS Preparation Notice for the Proposed Punaluu Shores Project Subjects

Thank you for your response to the abovementioned EIS Freparation Notice. We have reviewed your concerns and provide the following information:

The information provided in your letter (items | through 6) is correct.

- tion, the developer or his agent will be responding to your Regarding items 5 and 6, on the permit to operate applicaletter and will be requesting such an application.
- approved on November 25, 1981. This will be verified at The plans of the current project are identical to those a later date by the architectural or engineering consultant. =
- (which relates to the non-issuance or ravoking of the building parmit after the approval of the treatment system), the developer intends to resubmit the plans for the treatment plant for the Department of Health' review and approval. If the project hem violated Section 3.9 of Chapter 38 7

×

Your comments are appreclated,

ary truly yours,

r. J. Rodriguez

Mr. Walter 5. 5. Zana CCS

Department of Land Utilization Environmental Quality Commission

(see page E-9) the applicant is not in violation of Section 3.9 from the Department of Health Based on past correspondence of Chapter 38, *

Mr. F. J. Rodriguez Environmental Communications, Inc. Post Office Box 536 Honolulu, Hawaii 96809

Punaluu Shores EISP Notice

Dear Sir:

in the social, growth and wastewater treatment aspect of this project and hope they will be adequately addressed. We wish to remain a consulted party and look forward to reviewing the draft EIS. LOL is expecially interested Life of The Land is extremely concerned about possible adverse impacts of the proposed project on the Punaluu shoreline and community.

Sincerely

Executive Director Dorothy D. Letts

cc: DLU

DDL: co'n

FJR:CKT:pl

#16.UE.P

~

C/o Joseph Kalilli Post Office Box 71 Manula, HI 96717 KUNANI O HAUULA

October 15, 1980

MR. FREDERICK K. F. IEE, AICP 53 Country Club Road Honolulu, Hawail 96817

5-3-051 Punaluu Shores Project 53-3A2 Kam Highway Tax Map Key No. 5-3-0 Ommer: Walter Zane Subjecti

03

÷ 8

Dear Mr. Lees

According to records of the Department of Land Utilitation, City and County of Honolulu, you are the Authorized Agent for the above named project, By letter dated October 6, 1980, the Department of Land Utilization advised Mr. Fred J. Rodriguez, of Environmental Communications. Inc., that under provisions of Ordinance No. 4529, an Environmental Impact Statement (FIS) is required for the subject project. Mr. Rodriguez prepared an Environmental Assessment for the project.

We note in the communication to Mr. Rodriguez, under item IV., "Suggested Agencies to be Consulted in Preparation of Els." a list of Community Organizations. We would be pleased if you would include our organization for consultation.

Our organization is vitally interested in being informed of projects such Funaluu Shores and would welcome the opportunity to share in the knowledge to be gained from informal and open discussions. I may be reached at 293-8782 or, you may call our organization Secretary, Mrs. James (1po) Zane, at 293-1713.

We will appreciate hearing form you at your earliest convenience.

Yours very truly,

KUNANI O HAUULA

Josephe Kalili, Treasurer

Department of Land Utilization Walter Zane

ENVIRONMENTAL COMMUNICATIONS

Jamuery 28, 1981

250 South Botel Street, Roum 211 Bonolulu, Hewatt 96813 Ms. Dorothy D. Latta Executive Director Life of the Land

Dear No. Letter

EIS Preparation Notice for Proposed Punalsu Shores Project Subject:

We received your letter on the abovementioned project on January 23, 1981. The Draft Environmental Impact Statement now being prepared will provide additional information relating to socioeconomic and westewater treatment impacts. A copy of the Draft RIS will be sent to your organisation for review in the month of February.

We appreciate your comments.

4. / Korhing

PJR:CKT:p1

Environmental Quality Commission Department of Land Utilization cc: Mr. Walter S. S. Zane

13. REPRODUCTION OF COMMENTS AND RESPONSES MADE DURING THE DRAFT EIS REVIEW PERIOD

The Draft EIS was distributed on March 6, 1981, by the Department of Land Utilization to the agencies indicated on Table 3. A total of twenty two (22) letters responding to the Draft EIS were received. Of this total six (6) agencies had no comments to offer. Table 4 provides a list of agencies responding, and identifies the page on which a half-sized copy of the letter begins. A half-size reduction of the written response to letters with comments immediately follows.

It is noted that several agencies had substantial comments to offer. In responding to their comments, additional information was obtained and is included in this Final EIS. The reviewer should especially consider reviewing the comments and responses to the Board of Water Supply, Department of General Planning, Water Resources Research Center, Environmental Center, Office of Environmental Quality Control, Life of the Land, Punaluu Community Association, and the Department of Land Utilization. These agencies provided various comments which in some instances offer a opposing view of the impacts discussed in the Draft EIS document.

TABLE 3

PUNALUU SHORES PROJECT DISTRIBUTION LIST FOR THE DRAFT EIS

AGENCY NAME

City and County of Honolulu

Department of Land Utilization
Department of General Planning
Department of Transportation Services
Department of Parks and Recreation
Department of Public Works
Board of Water Supply
Department of Housing & Community
Development
Mass Transit Division
Building Department
Honolulu Fire Station
Honolulu Police Station

State of Hawaii

Office of Environmental Quality Control Department of Agriculture Department of Land and Natural Resources Department of Health Department of Planning and Economic Development Department of Defense Department of Accounting and General Department of Social Services and Housing Department of Transportation Department of Education Historic Sites Division, Department of Land and Natural Resources State Energy Office Environmental Center, University of Hawaii at Manoa Water Resources Research Center, University of Hawaii at Manoa

Federal

Department of the Army, Corps of Engineers U.S. Department of Interior, Fish and Wildlife Table 3
Punaluu Shores Project
Distribution List for the Draft EIS

AGENCY NAME

Utilities

Hawaiian Electric Company Hawaiian Telephone Company

Other Organizations

American Lung Association of Hawaii Life of the Land Kunani O Hauula Outdoor Circle Koolauloa Neighborhod Board No. 28 Punaluu Community Association

Distributed by Department of Land Utilization on March 6, 1981.

TABLE 4

PUNALUU SHORES PROJECT
AGENCIES RESPONDING TO THE DRAFT EIS

Agency	Date of Comment	Date of Response	Page No.
Agencies Having No Comments			
Department of Agriculture	1/14/81	maps deline	54
U.S. Department of the Interior,			
Fish and Wildlife	3/17/81		54
Department of Defense	3/19/31	***	55
Department of Housing and Community		~	
Development, City & County of Honolulu	3/16/81	****	55
Department of Transportation,			
State of Hawaii	4/03/81		56
Building Department, City & County			
of Honolulu	3/12/81	***	56
Agencies With Comments			
Honolulu Police Department	3/13/81	4/01/81	57
Board of Water Supply	3/19/81	4/01/81	59
Department of Public Works	3/23/81	4/01/81	60
Fire Department	3/23/81	4/01/81	61
Hawaiian Electric Company, Inc.	3/23/81	4/01/81	62
Department of Education,	-,,	,,,	
State of Hawaii	3/24/81	4/08/81	63
Department of Health,	-,,	1,00,02	
State of Hawaii	3/25/81	4/21/81	64
Department of General Planning,	0, -0,	1, =2, 32	
City & County of Honolulu	3/27/81	4/21/81	65
Water Resources Research Center,	·, , · -	,,,	
University of Hawaii at Manoa	3/31/81	4/21/81	67
Environmental Center, University of	., ,	,, ==,, ==	
Hawaii at Manoa	4/01/81	4/21/81	70
Department of Planning and Economic	,, , , , , , , ,	()	
Development, State of Hawaii	4/01/81	4/21/81	74
Hawaiian Telephone Company	4/01/81	4/21/81	75
Office of Environmental Quality	,, , , , , , , , , , , , , , , , , , , ,	.,,	
Control, State of Hawaii	4/02/81	4/21/81	76
Life of the Land	4/02/81	4/21/81	79
Punaluu Community Association	4/02/81	4/21/81	83
Department of Land Utilization,	.,,		•
City & County of Honolulu	4/06/81	4/21/81	94
and the state of t	.,,	.,,	

GOVERGOR

DEPARTMENT OF AGRICULTURE HONOLULU, HAWAII 16654 TARME BUING BENEFIT STATE OF MANAU

MSMMERANCE AND SOME CONTRACTOR OF THE PROPERTY OF THE PROPERTY

YUKID KITADAWA DEPUTY TO PHE CHAIRIGAN

10 HEFTS OCCUPATED 101 Room 6307

January 14, 1991

Hr. Fred J. Rodriguez Environmental Communications Inc. 1152 Bishop Building, Suite 508 P.O. Cox 536 Homelulu, Hawail 96809

Dear fir. Rodriquez:

Consultation Process Prior to Filing the EIS for the Proposed Punaluu Shores Project TMK: 5-3-05:2, 30 - Halter S.S. Zane, WAC Ltd. Re:

The Department of Agriculture has reviewed the subject notice and does not have any comments to offer at this time. He do appreciate the opportunity to comment.

Sincerely,

Chalmian, Board of Auriculture JOHN FARIAS, JR.

cc: Department of Land Utilization

No Response Required



United States Department of the Interior

FISH AND WILDLIFE SERVICE SOO ALA MOANA BOULEVARD P. O. BOX SO167 HONOLULU. HAWAH 96850

March 17, 1981

City and County of Honolulu ATIN: Environmental Affairs Branch 650 South King Street, 7th Floor Honolulu, Hawaii 96813 Department of Land Utilization

Re: DEIS - Punaluu Shores Project Punaluu, Oshu, Hawaii

Gentlemen:

We have reviewed the referenced material and find that due to its nature, the proposed project will have no significant deleterious impact on fish and wildlife resources. Please do not hesitate to call on us if we may be of further assistance.

We appreciate the opportunity to comment.

Sincerely yours,

Allen B. Lennan II Acting Deputy Project Leader for Environmental Services

No Response Required

APR - 7 1981

Gentlemen:

GEORGE N ARIYOSHI

OFFICE OF THE ADJUTANT GENERAL 3549 DIAMOND HEAD BOAD, HONORING, HANKED SEBIR DEPARTMENT OF DEFENSE STATE OF HAWAR

VALENTINE A, BIEFERMANN MAKON SENEMA ADJUTANT DENEMAL

PANTE N. C. 181 E.E.N. DEPGIT ADMINITURE kangarag. G. 1956 pangarinan danan pangarinan danan Delian - andininan danan Delian - andininan

ીઝી છાં છે.

HIENG

KICKEN AL ANDERSON

CITY AND COUNTY OF HONOLULU 650 SOUTH KING STREET HONOLULU, MAWAH 96813 PHOME A23-4181

FREE ANTINE OF HOUSING AND COMMONEY DEVELOPMENT



March 16, 1981

Department of Land Utilization City and County of Honolulu Honolulu, Hawaii

Attention Environmental Affairs Branch

Gentlemen:

Subject: Punaluu Shores Project Draft Environmental Impact Statement

We have reviewed the subject draft environmental impact statement and have no comment.

Thank you for forwarding the EIS for our perusal.

Very truly yours,

No Response Required

No Response Required

55

Thank you for providing us the opportunity to review your proposed project, Punaluu Shores Environmental Impact Statement.

Punaluu Shores

Department of Land Utilization City & County of Honolulu ATTENTION: Environmental Affairs Branch 650 South King Street, 7th Floor Honolulu, Hawail 96813

We have completed our review and have no comments to offer at this time

Yours truly,

Contr & Engr Officer

JAKKY H. HATSUDA

APR - 7 1981

CITY AND COUNTY OF HONOLULU

HONOLULE MINICIPAL BUILDING 850 SOUTH NING STREET HONOLULU, HAMAN 96818

FILEFN H ANDERSON

STP 8.7184

STATE OF HAWAR DEFARMENTS OF TRANSFURINGED BY

Sh : 1 1/d 9 531 18.

954 (S) 17 H = 17 H = 17 H = 17 H =

DECEMEN

April 3, 1981

CACESTORIA

PB 81-202

SOY HE BANK BURNER SANGRENDS

March 12, 1981

TO: MR. MICHAEL M. MCELROY, DIRECTOR DEPARTMENT OF LAND UTILIZATION

FROM: ROY H. TANJI DIRECTOR AND BUILDING SUPERINTENDENT SUBJECT: DRAFT ENVIRONMENTAL IMPACT STATEMENT FOR PROPOSED PUNALUU SHORES PROJECT

We have no comments to offer on the subject draft

EIS.

CSCOTT HICKORY ROY H. TANJI

ROY H. TANJI Director and Building Superintendent

> AF:jo cc: J. Harada

Mr. Michael M. McElroy
Director
Department of Land Utilization
City and County of Honolulu
650 South King Street
Honolulu, Hawaii 96813

Draft Environmental Impact Statement Punaluu Shores Project Thank you for the opportunity to comment on the subject

We have no substantive comments to offer which could improve the document.

Very truly yours,

Robink Wigashionna

Hyokichi Higashionna

Director of Transportation

No Response Required

No Response Required

Dear Mr. McElroy:

JILL AND COUNTY OF HONOLULU

1489 GOLYN BERETANIA STREET Honolulu, Harais Beste - Area Goor (8081 888-811)

3#

.. ANDENSON

ECES

UN REFERENCE

March 13, 1981

Mr. Michael M. MeBiroy Director of Land Utifization Department of Land Utilization Gity and County of Honolulu 650 South King Street, 7th Floor Honolulu, Hawaii 96813 ATTENTION: Environmental Affairs Branch

Dear Mr. McElroy:

Draft EIS for Punaline Shores Project

The Honolulu Police Department's primary concerns about this project still rest with traffic safety. While traffic congestion due to increased numbers has been minimized by the consultants and may not appear to be a significant problem, the fact that traffic is required to make a left turn (coming from Kancolic) from a road that is single lane in each direction, may very often create a traffic obstruction. This can even be a dangerous situation during hours of darkness or inclement weather. At a minimum, if is recommended that the entrance(s) to the hotel be well lighted and signed.

NOTE: The text of the draft EIS states that a single 22' wide ingress/cgress to Kamelameha Highway is proposed (Page 4, Paragraph g.). The site plan accompanying the EIS is contradictory, indicating two (2), 22' wide ingress/cgress locations.

A second potential hazard exists in the "convenient access to the brach" (Page 3, Paragraph 2.1). If not presently existing, a crosswalk may need to be considered in the innerdiate vicinity of the hotel because of the need for guests to cross the highway to reach the brach or to reach the Kahuku-bound buses.

Mr. Michael M. McLircy

FRANCIS KRALA CHIRF

e,i

March 13, 1981

The emphasis of the hotel on transient visitors and part-time residents, who are not familiar with the area and its traffic flow, and other traffic problems, creates a situation much different from that of the average residential condominium.

Sincordy,

PRANCIS KEALA

ENVIRONMENTAL COMMUNICATIONS INC.

April 1, 1981

F # RODRIGUEZ.

Mr. Francis Keala Chief of Police Police Department City and County of Honolulu 1455 South Berelania Street Honolulu, Hawali 96814

Dear Mr. Keala,

Subject: Draft Environmental Impact Statement for the Proposed Punaluu Shores Project

Thank you for your letter of March 13, 1981, regarding the abovementioned Draft EIS.

In response to your comments, we note the following:

- The text of the Draft EIS was incorrect on the ingress/ egress for the proposed project; the Final EIS will be corrected to indicate that two, 22-foot wide entrances to Kamehameha Highway are planned. This will make the text consistent with the Site Plan, _
- The Punaluu area being rural in nature does not have many crosswalks. It is expected that the pedestrians will use their discretion in crossing the highway with care. However, this matter will be discussed with Department of Transportation. ?

We appreciate your concern and comments in this matter,

Very truly yours

F. J. Rodriguez

James K. Tsugawa, AlA & Associates Environmental Quality Commission Department of Land Utilization Mr. Walter S. S. Zane CCI

FJR: CKT:pl

D BITH BARRER (N. PRINCE PROPERTY V.

D SOUTH RELIGIOUS

DNOLLING, HAWARI BISHAT

March 19, 1981

manuscratter inter YOSHE H FUMAKA, Chairman Dat Ouon Pang, Vice Chairman RYORICHI HIGASHIONNA Donna M. Howard Michael J. Chun ROBERTA SOUZA CLAUDE T. YAMAMOTO

F J RODRIGUEZ.

KAZU HAYASHIDA Manager and Chref Engineer

YOUR LETTER OF MARCH 6, 1981, ON THE DRAFT ENVIRONMENTAL IMPACT STATEMENT FOR THE PROPOSED BOARD OF WATER SUPPLY KAZU HAYASHIDA

PUNALUU SHORES PROJECT

SUBJECT:

FROM

DEPARTMENT OF LAND UTILIZATION

MR. MICHAEL M. MCELROY

++

J.

DIRECTOR

We have the following comments on the environmental impact statement:

- existing 5/8-inch water meter (Account #664168454) is inadequate to serve the proposed development. A 3-inch compound meter was installed for the proposed project in 1975 and However, the present policy, water is committed to the project if the owner orders the meter to be On page 5, we concur that potable water is was later "ordered off." According to our 'ordered on' before February 28, 1984. available to the project site.
- Data on water quality injection well that is less than 30-feet deep. The plans for any injection well deeper than 30-feet or proposal to pump the effluent into potable groundwater resources if the effluent is discharged by gravity flow into an system is not anticipated to affect existing for review and approval. Data on water qualand boring logs should be included with the the injection well must be submitted to us The proposed sewage treatment and disposal submittal. ď,

If you have questions or require additional information, please call Lawrence Whang at 548-5221.

Manager and Chief Engineer Jan Supara KAZU HAYASHIDA

ENVIRONMENTAL COMMUNICATIONS INC.

April 1, 1981

City and County of Honolulu 630 South Beretania Street Manager and Chief Engineer Board of Water Supply Honolulu, Hawaii 96843 Mr. Kazu Hayashida

Dear Mr. Hayashida,

Subject: Draft Environmental Impact Statement for the Proposed Punaluu Shores Project

Thank you for your comments of March 19, 1981, relating to the abovementioned Draft EIS.

In response to your comments, we would like to provide the following information:

- The owner has requested that the 3-inch compound meter be reinstalled. A letter to the Board of Water Supply by the Developer is attached. <u>_</u>
- for review and approval by the Developer's sewage treatment plant consultant. The plans for the injection well will be submitted to you (2
- Your letter of February 24, 1981 was reviewed by the Developer's sewage treatment plant consultant. His response is attached for your information. 3

We appreciate your comments on this matter.

Very truly yours,

F. J. Rodriguer

James K. Tsugawa, AIA & Associates Environmental Quality Commission Department of Land Utilization Mr. Walter S. S. Zane Bill's Crane Service, Inc. : 22

FJR:CKT:pi

Market Hand grant of year Handson

CITY AND COUNTY OF HONOLULU

650 SOUTH KING STREET HONOLULU, HAWAN 96813



KILTER M ANDERSON

March 23, 1981

MICHERL J CHUN STASCTOR AND CHARF ENGINEER

ENV 81-121

F J RODRIGUEZ. PRÉSIDENT

ENVIRONMENTAL COMMUNICATIONS INC.

April 1, 1981

City and County of Honolulu 650 South King Street Director and Chief Engineer Department of Public Works Mr. Michael J. Chun Honolulu, Hawaii

Dear Mr. Chun,

Draft Environmental Impact Statement for the Proposed Punaluu Shores Project Subjects

Thank you for your comments of March 23, 1981 on the abovementloned Draft EIS.

In reponse to your comments, we note that:

- the project will comply with the applicable Flood Hazard 7
- the information on page E-6 will be incorporated in the Final EIS as requested. ?

The proposed project is located in a Federal Insurance Administration Flood Hazard Area and must comply

with the applicable ordinances.

٠,

We have reviewed the subject EIS and have the following comments.

MICHAEL J. CHUN, DIRECTOR AND CHIEF ENGINEER EIS FOR THE PROPOSED PUNALUU SHORES PROJECT

SUBJECT:

60

FROM:

MR. MICHAEL M. MCELROY, DIRECTOR DEPARTMENT OF LAND UTILIZATION

MEMORANDUM

Ţ0:

The sludge handling procedures outlined in the letter on page E-6 should be incorporated in the BIS.

Director and Chief Engineer

G. MICHAEL J. CHUN

Your concern on these matters is appreciated,

Very truly yours

James K. Tsugawa, AIA & Associates Environmental Quality Commission Department of Land Utilization Mr. Walter S. S. Zane 133

FJRICKTipl

1152 BISHOP BUILDING, SUITE 508 × P. O. BOX 538 × KONQLILLU MARASI 96809 × TELEPHONE (908) 521-4391

CITY AND COUNTY OF HONOLULU

1455 S. BERETANIA STREET, ROOM 305 HONOLGET, HAWAIE 95814

ELLEGN N. AMDERSON MAYOR



March 23, 1981

MR. MICHAEL M. MESLACY, DIRECTOR DEPARTMENT OF LAND UTILIZATION

ë

ENVIRONMENTAL AFFAIRS BRANCH MELVIN M. NONAKA, FIRE CHIEF ATTENTION: FROM:

ENVIRABENTAL IMPACT STATEMENT FOR THE PROPOSED PRIVALIAL SHORES PROJECT SUBTECT:

We have no objections to the Punaluu Shores project. The Haunia Fire Station is approximately two miles and four minutes away from the proposed project. Supportive service will be provided by the Kaaawa Station which is five miles and eight minutes away. Our chief concern is that the developer observes all fire prevention regulations while the project is being constructed.

Should you have any questions, please call Assistant Chief Lawrence Suganum at 955-8304.

MELVIN M. NCNAKA, Fire Chief

MN:IS:clt

ENVIRONMENTAL COMMUNICATIONS INC.

April 1, 1981

F J RODRIGUEZ. PRESIDENT

K M MONAKA

Mr. merv... Fire Department City and County of Honolulu 1455 South Beretania Street, Room 305 Hawaii 96814 Mr. Melvin M. Nonaka, Fire Chief

Dear Mr. Nonaka,

Subject: Draft Environmental Impact Statement for the Proposed Punaluu Shores Project

Thank you for your response of March 23, 1981 on the abovementioned Draft EIS.

The information provided in your letter on the location and response time of the nearest fire station will be included in the Final EIS.

We would also like to assure you, that the project plans will meet the applicable fire codes and fire prevention regulations.

We appreciate your connents on this matter,

ery truly yours

F. J. Rodriguez

James K. Tsugawa, AlA & Associates Environmental Quality Commission Department of Land Utilization Mr. Walter S. S. Zane CC:

FJR: CKT: pl

1152 BISHOF BURDING, SUITE BOB " P ID BOX 326 " MONOLULU MAMAIR BESOR " TELEPHONE (808) 52140

HAWAIIAN ELECTRIC COMPANY, INC.

Box 2750 Honolulu, Hawaii 96840 (/

March 23, 1981

REJEARDE OFFENNESEE PE MANAGER ENTHERMENTAL PEPARTMENT

ENV 2-1 NV/G

F J RODRIGUEZ PRESIDENT

ENVIRONMENTAL COMMUNICATIONS' INC.

April 1, 1981

Mr. Richard L. O'Connell

Manager, Environmental Department Hawaiian Electric Company, Inc.

Honolulu, Hawaii 96840 P. O. Box 2750

Dear Mr. O'Connell,

Subject: Draft Environmental Impact Statement for the Proposed Punaluu Shores Project

Thank you for your letter of March 23, 1981, commenting on the above-mentioned Draft EIS.

We will incorporate your comments into the Draft EIS document and indicate that HECO does not anticipate that this project will have detrimental impact on electrical services and facilities.

We appreciate your comments on this matter.

Very truly yours

F. J. Rodriguez

Environmental Quality Commission Department of Land Utilization Mr. Walter S. S. Zane CCI

Richard L. O'Connell Manager, Environmental Department

JFB:cal

James K. Tsugawa, AIA & Associates

FJR:CKT:pi

1152 BISHOP BUILDING, BUITE DDB + P.O. BOX 538 + HONOLULU, HAMAR 96809 + TELEPHONE (808) 521-6391

Thank you for the opportunity to review the proposed project. At the present time, we can see no impact on HECO's transmission/distribution and substation facilities that will be caused by the project.

Sincerely

Oraft Environmental Impact Statement for the Proposed Punaluu Shores Project

Subject:

Department of Land Utilization City & County of Honolulu Attention: Environmental Affairs Branch 650 South King Street, 7th Floor Honolulu, Hawaii 96813

STATE OF HAWAII DEPARTMENT OF EDUCATION 7 0 801 385

March 24, 1981

MONORES O. HAMASS BRECH

the set for the hydronians and the set

Mr. Michael M. McElroy, Director Department of Land Utilization City and County of Honolulu 650 S. King Street Honolulu, Hawaii 96813

Dear Mr. McElroy:

SUBJECT: Draft Environmental Impact Statement Punaluu Shores Project

13

Our review of the draft EIS for the subject project indicates that it will have a negligible impact on enrollment at Hauula Elementary School and Kahuku High-Intermediate School.

Should there be any questions, please contact Mr. Howard Lau at 737-5231.

Sincerely,

Changes 4 Cank Changes G. Clank Superintendent

CGC:HL: jl

cc: Windward District

ENVIRONMENTAL COMMUNICATIONS INC.

April 8, 1981

F J. RODRIGUEZ. PRESIDENT Mr. Charles G. Clark
Superintendent
Department of Education
State of Hawall
P. O. Box 2360
Honolulu, Rawall 96804

Dear Mr. Clark,

Subject: Draft Environmental Impact Statement for Proposed Punaluu Shores Project

Thank you for your comments of March 24, 1981, on the proposed Draft EIS for Punaluu Shores Project. We will include your comments in the appropriate section of the Final EIS for the Punaluu Shores Project.

We appreciate your connents on this natter.

Very truly yours,

ナイン・イン

cc: Environmental Quality Commission Department of Land Utilization James K. Tsugawa, AIA & Associates Mr. Walter S. S. Zane

R:CKT:p1

AN EQUAL OPPORTUNITY EMPLOYER

APR - 8 1981

1152 BISHOP BUILDING, SUITE 407. P. O. BOX 536 · HONORULL, HAWAIT 96809 · TRLEPHONE HOSE 521-8381



VERSH C WAREE, M.D. DE MENTH GRORGE A 1 PREN DOMETION OF HEMCOM

F J RODRIGUEZ PRESIDENT

CANTER SENTAGENT, PULS. B.S. HENRY N. THRISKSON, 44 A. DITUTY BHECKON OF HERETH

DEPARTMENT OF HEALTH STATE OF HAWAII

P O BOX 2318 HOMOS GILV HAWAS 96801 March 25, 1981

PROMOTER BURGLES OF HEALTH

h repty, please celt to:

MEMORANDUM

Ţ0;

Mr. Michael M. McElroy, Director of Land Utilization City 6 County of Honolulu

Deputy Director for Environmental Health

From:

Environmental Impact Statement (EIS) for Proposed Punaluu Shores Project, Punaluu, Koolauloa District, Island of Oahu Subject:

Thank you for allowing us to review and comment on the subject EIS.

As of this date the owner and/or his engineer has not submitted plans of the treatment works such that we can compare the latest plans with those that we previously approved in 1975.

We strongly recommend that the owners consider complying with the amended provisions of Public Health Regulations, Chapter 38, Private Wastewater Treatment Works & Individual Wastewater Systems which include:

- 1. Clearer lines of responsibility for the project owner and engineer;
- 2. Increased disposal capacity requirement; and
- 3. More specific operation and maintenance manual.

If you should have any questions, please feel free to contact Harold Yee of the Pollution Technical Review Branch at 548-6410,

CC: 0E0C

ENVIRONMENTAL COMMUNICATIONS INC.

Apr 11 21, 1981

Mr. Melvin K. Kolzumi, Director Department of Health 10896 Honolulu, Hawaii State of Hawaii P. O. Box 3378

Dear Mr. Kolzumi:

Draft Environmental Impact Statement for Proposed Punaluu Shores Project Subject:

Thank you for your response of March 25, 1981 regarding the abovementioned Draft EIS. We have discussed with the developer the compliance of the sewage treatment plant with Chapter 38. He has indicated that the sewage treatment plant consultant will submit the appropriate plans to your department and shall work out the requirements as necessary.

Thank you for your concern on this matter.

Very truly yours

James K. Tsugawa, AIA & Associates Mr. Walter S. S. Zane Environmental Quality Commission Department of Land Utilization :22

FJR:CKT:pl

APR - 8 1981

1152 BISHUP BURUNG SUITE 407. P.O. BOX 336 . HONOKIKU, AWARI 86808 . TELEPHONE 1808J 521 8381

END SOUPH KING STREET HONDERLY HANDER



ELEFEM R. ANDERSON MARCH

WILLARD & CHOW

DGP3/81-739 (RK)

F J HODANGUEZ, PRESIDENT

ENVIRONMENTAL COMMUNICATIONS INC.

April 21, 1981

MENORANDUM

TO:

March 27, 1981

Mr. Michael M. McElroy, Director Department of Land Utilization

Draft Environmental Impact Statement for the Proposed Punaluu Shores Project SUBJECT:

will eventually represent an irreversible long-term incompatible commutement (in use and height) of a fairly large site and a potential for substantial degradation of the area's environmental the proposed development plan for the area. Future land use proposals view preservation of the rural setting. Existing uses of the surrounding areas are typically low-rise developments of predominantly single-family residences, open space and agriculture. The addition of a 7-story, 102-unit resort/condominium at a highly visible Kamehamcha Highway location Regarding the subject draft EIS, we can only reiterate our earlier comments of the project, i.e., its conflict with the objectives and policies of the adopted General Plan and quality. Additionally, the question of time sharing of the individual units as an alternative arrangement has not been discussed. All units are expected to be sold as condominium units with the two-bedroom units used primarily as a vacation home. What safeguards will be made to prevent a time sharing operation from entering the Punaluu community?

Kalph & Ausmite

WILLARD T. CHOW

APPROVED:

APR - 8 1981

1152 BISHOP BUHDING, SUITE 407, P. Q. BDX 538 . HONDLULU, HAWAH 86608 . TELEPHONE (808) 521-4381

65

Subject: Draft Environmental Impact Statement for the Proposed Punaluu Shores Project

Department of General Planning City and County of Honolulu 650 South King Street

Ronolulu, Bawati Dear Mr. Kawamoto:

Mr. Ralph Kawamoto

Staff Planner

Thank you for your response of March 27, 1981, regarding the abovementioned Draft EIS.

Our responses to your comments are as follows:

Comment: Regarding the subject draft EIS, we can only reiterate our earlier comments of the project, i.e., its conflict with the objectives and policies of the adopted General Plan and the proposed development plan for the area.

Response:

The confiltet with the proposed Development Plan was noted on pages 2, 11, 14, 17, and 34.

rise developments of predominantly single-family residences, open space and agriculture. The addition of a 7-story, 102-unit resort/ eventually represent an irreversible long-term incompatible commitment (in use and height) of a fairly large site and a potential for setting. Existing uses of the surrounding areas are typically low-Comment: Future land use proposals view preservation of the rural condomintum at a highly visible Kamehameha Highway location will substantial degradation of the area's environmental quality.

Mr. Kalph Kawamoto April 21, 1981 Page 2

Response:

We concur that a 7-story hotel structure would be inconsistent with the surrounding building heights (primarily residential). However, we note that the zoning of the property allows this usage and building height. The property was zoned in 1966, prior to the construction of many of the adjacent houses. Subsequently, the potential of having a high-rise hotel on the afte was known to some residents. While the building and use is not consistent with the surrounding area, it is noted that it is highly subjective to consider the proposed height a noted that it is highly subjective to consider the proposed height a "substantial degradation". For example, Pst's at Punaluu, a 7-story structure, does not appear to be overly obtrusive in its present setting.

Comment: Additionally, the question of time sharing of the individual units as an alternative arrangement has not been discussed. All units are expected to be sold as condominium units with the two-bedroom units used primarily as a vacation. What safeguards will be made to prevent a time sharing operation from entering the Punsiuu community?

Response:

We have discussed, with the developer, this aspect of time-sharing units. While the final marketing plan has not been determined, the developer has indicated that the units will be sold, and the use of that unit by the private owner(s) must comply with the applicable laws. Subsequently, time-sharing is a possibility; this would not be unlike a hotel operation in terms of visitors and occupancy. Further purchasers would most likely be local individuals who would use the unit for a vacation home.

We appreciate your concerns on this matter,

Very truly yours,

J. Rodriguez

cc: Environmental Quality Commission
Department of Land Utilization
James K. Taugawa, AlA & Associates
Mr. Walter S. S. Zane

FJR: CKT:p1

University of Hawaii at Manoa

Holmes Hall 201 • 2540 Dale Street Water Resources Research Center Honelulu, Nawaji 96822 31 March 1981

ATTENTION: Environmental Affairs Branch 650 South King Street, 7th Floor City & County of Honolulu Dept. of Land Utilization Honolulu, Hawaii 96813

Gent lemen:

Subject: Draft EIS for the Proposed Punaluu Shores Project, Punaluu, Koolauloa District, Oahu, March 1981 We have reviewed the subject DEIS and offer the following comments:

- It is disconcerting to read generalized, undocumented and unverified statements such as the following:
- This is a generalized judgmental statement which should perhaps be left for the accepting agency to determine. The implication, whether the text supports it or not, is to lead the reader to so conclude even before reading the report, A summary of documented facts, developed further in the text, would be appro-P.1 "Probable Environmental Impacts: 1) Impacts on the physical environment is not anticipated to be significant or adverse". priate. (3)
- below the surface. No water quality data on the existing ground-water is presented; therefore, it would be difficult to determine water quality impacts will be minimal. Nutrients, for example, P.14, sec 5.5(a) "Minimal impact on water quality is expected". Because the sewage effluent meets the criteria of the Health Department's Chapter 38 does not necessarily mean that the will be left in the water and the water table is only 4.5 ft if there will or will not be significant impacts. (P)
- pavement. In other words, virtually all precipitation will runoff from those areas to contribute to total ranoff. Such being the case, where is the data to justify stating that "...total Ibid "Based on the drainage plan, the total storm runoff will not be significantly greater than the existing storm runoff". First, based on the site plan, approximately 2/3 of the site's ground-surface will be rendered impermeable by buildings and storm runoff will not be significatnly greater ... "? 3

Dept. of Utilization 31 March 1981 Page 2 Second, peak runoff frequently increases in developed areas because man-made drainage systems are designed to remove water quickly and efficiently to minimize water damage. The higher peak can cause problems downstream if the volume is increased beyond the channel's capacity.

- surrounding commercial/residential areas". The area surrounding this site is predominantly open and undeveloped, not commercial Ibid "The chemical content of the stormwater discharge will be similar to the urban stormwater runoff characteristics of the residential. Developed areas occur as a narrow strip along Kamehameha Highway. (P)
- Will the sewage treatment plant be adequately protected from possible tsunami inundation? 5

This material has been reviewed by WRBC and affillate personnel. Thank you for the opportunity to comment.

). Mustayanh Edwin T. Murabayashi EIS Coordinator Edwin Sincerely,

ETM: jm

Y.S. Fok II. Gee cc: C. Liu

Environmental Center

ENVIRONMENTAL COMM(INICATIONS INC.

F J RODRIGUEZ. PRESIDENT

April 21, 1981

Mr. Edwin T. Murabayashi, EIS Coordinator Water Resources Reseach Center Honolulu, Hawait 96822 2540 Dole Street Holmes Hall 283

Dear Mr. Murabayashi,

Draft Environmental Impact Statement for the Proposed Punaluu Shores Project SUBJECT:

mentioned Draft EIS. Below, we have taken each of your comments and responded to each on an Item by Item basis. Thank you for your letter of March 31, 1981 commenting on the above-

Comment:

P.I "Probable Environmental Impacts: 1) Impacts on judgmental statement which should perhaps be left for the accepting agency to determine. The implication, reader to so conclude even before the reading report, whether the text supports it or not, is to lead the A summary of documented facts, developed further in the physical environment is not anticipated to be significant or adverse". This is a generalized the text, would be appropriate. I, (a)

a succinct fashion, the findings of the text; subsequently This statement was contained in the Summary and is felt to be substantiated in the text of the Draft ElS The purpose of the Summary is to provide, in this statement is felt to be appropriate.

Comment:

quality data on the existing groundwater is presented; therefore, it would be difficult to determine if there will expected". Because the sewage effluent meets the criteria of the Health Department's Chapter 38 does not necessarily mean that the water quality impacts will be minimal. Nutrients, for example, will be left in the water and the water table is only 4.5 ft below the surface. No water P.14, sec 5.5(a) "Minimal impact on water quality is or will not be significant impacts. 1, (b)

Water Resources Research Center April 21, 1981 Response: Enclosed are letters from the Board of Water Supply (dated March 19, 1981) and Bill's Crane Service, Inc. (the consultant for the sewage treatment plant). The letter from the Board of Water Supply (BWS), states:

well must be submitted to us for review and approval. Bata on water quality and boring logs should be included with the submittal." is less than 30-feet deep. The plans for any injection well deeper effluent is discharged by gravity flow into an injection well that than 30-feet or proposal to pump the effluent into the injection "The proposed sewage treatment and disposal system is not antipated to affect existing potable groundwater resources if the

The letter from Bill's Grane Service, Inc. states:

"I would like to emphasize that the treated effluent from this proposed development will be of far higher quality than the untreated sewage flowing into the ground from a typical cesspool serving a single family residence. Therefore, concern should be focused on the existing cesspools in the area that pose a greater threat to the health and environment of the community.

baseline information would prove to be extremely costly and time-consuming. Given the size of the project and the higher level of sewage treatment provided (in comparison to the adjacent ecespools) such a study would appear to be impractical and unnecessary. Also, in 1976, Gordon Dugan, Ph.D., prepared a study of water quality impact on a proposed residential project Additional information on the coastal water quality to establish in the Punaluu area. In regards to the affect of effluent on the receiving water, Dugan stated: "The affect that the effluent from private sewage disposal systems will have on the receiving water, after passing through the soil confidence, inasmuch as the following factors are not accurately the type of substratum the effluent is flowing through and what effect it has on the constituent contained in the effluent; the dilution factor, both in the subsurface and the fronting ocean; and the dispersion patterns of coastal waters." known: the length and direction of the subsurface flow path; zone, is nearly impossible to ascertain with a high degree of

Comment:

ibid "Based on the drainage plan, the total storm runoff will not be significantly greater than the existing storm runoff". First, based on the site plan, approximately 2/3 of the site's ground-surface will be rendered impermeable by buildings and pavement. In other words, virtually all 1. (c)

Water Resources Research Center April 21, 1981 Page 3 precipitation will runoff from those areas to contribute to total runoff. Such being the case, where is the data to justiff stating that "...total storm runoff will not be significantly greater..."?

Second, peak runoff frequently increases in developed areas because man-made drainage systems are designed to remove water quickly and efficiently to minimize vater damage. The higher peak can cause problems downstream if the volume is increased beyond the channel's capacity.

Response: The Drainage Study prepared by R. M. Tovilli Corp. will be included in the appendices of the Final RIS. This Study will provide the detailed information requested. Briefly, the Study states:

The lot will be filled to elevation 9.5 feet for both the sewage treatment plant and the spartment area. The hotel building will have a first floor elevation of 10.0 feet. The site grading was designed to drait as much of the onsite storm runoff to the existing ditch along the southern boundary to reduce flooding that exists in the low-lying area to the west of the property. The existing ditch (south boundary) will be cleared and should aid in relieving the existing flooding in the low-lying area."

"The onsite frainge improvements being proposed are a grass swale to drain the sestern area of the site and concrete channel section to drain the accideast part of the site."

"The propose: grading and drainage plan shown in Figure 3 is necessary to deep the apartment-hotel complex and sludge treatment plant form being inundated during large storms. By directing the storm water falling on the project property to the highway culvent and cleaning the existing ditch leading to the pated for the surrounding low-lying area."

The final receiving waters for stormwater runoff will be the coastal area along Funduo Beach.

Comment:

1.(d) The chemical content of the stormwater discharge will be stallar to the urban stormwater runoff characteristics of the surrounding commercial/residential areas.

The area surrounding this site is predominantly open and universloped, not commercial/residential. Peveloped areas occur as a narrow strip along Kamehameha Highway.

Water Resources Research Center April 21, 1981 Pace 4 Response: The surrounding commercial/residential areas referred to was the strip development along Kamehameha Highway.

Comment:

 Will the sewage treatment plant be adequately protected from possible tsunami inundation?

Response: The grading plan calls for the elevation of the STP above the flood hazard level.

Thank you for your comments and concern regarding the Draft EIS.

A Rote Land

nclosures

cc: Department of Land Utilitation Environmental Quality Commission James K. Tsugava, AIA & Associates Mr. Walter S.S. Zane



University of Hawaii at Manoa

Crawford 317 . 2550 Campus Road Honolulu, Hawaii 96822 Telephone (Bun) 948-7361 Environmental Center

April I, 1981

Office of the Director

Attention: Environmental Affairs Branch 650 South King Street, 7th Floor Department of Land Utilization City and County of Honolulu Honolulu, Hawaii 96813 Mr. Michael M. McElroy

Dear Mr. McElory:

Draft Environmental Impact Statement Punaluu, Koolauloa District, Oahu Proposed Punaluu Shores Project Review of

The Environmental Center review of the above Draft E1S has been conducted by Jacquelin N. Miller and Alexis Cheong Linder.

Section 3. The Affected Environment

The reconnaissance soil studies indicate that the ground water level was encountered term meaningful evaluation of the effects of the injection well discharges on these waters. effluent disposal this could lead to contamination of ground water and possibly subsequent of the revised EIS. Baseline information on the water quality of the ground water and coastal wasters should be gathered and included in the revised EIS. This will permit long seepage into coastal waters. In turn, the excess load of effluent constituents in coastal about 4.5 feet below the surface (p. ?). If injection wells are to be utilized for sewage What is the proposed design of the injection wells? A comprehensive evaluation of the effects on ground water levels or coastal waters is difficult without more information on the proposed injection wells. Such pertinent information should be included as part waters could contribute to eventual violation of class AA water quality parameters.

Section 5.2. Economic Impacts

(p. 13). This could have long term effects on the resident population in the forms of increased rents and property taxes. Thus, implementation of the project could have long-term economic effects on the population. This impact coupled with the inconsistency of the If the proposed project is implemented, due to the higher value and use of the property, surrounding residential and commercial property values will also be indirectly increased

Mr. Michael M. McElroy

~

April 1, 1981

proposed project with surrounding use, non-conformance with the forthcoming development plans (p. 14, 31, 34) as well as community opposition should result in a more careful assessment of the social-economic impacts on the community,

Section 5.5. Impact on Environmental Quality

Due to the extensive paving of the project site we would expect the total storm runoff to be greater than the existing storm runoff in contrast to the statement on page 14. (1)

We note that surface runoff will be channeled by an existing culvert into Punaluu Stream (p. 5). Will the existing culvert be adequate to handle the expected increase in runoff due to paying? What effect will this added runoff have on the water quality of Punaluu Stream and the coastal water quality?

Flood insurance. Will the proposed project conform to national flood insurance requirements for construction in a coastal flood plain? 3

Section 5.7. Impact on Infrastructure and Support Services

The letter from the Board of Water Supply of January 12, 1981 does not guarantee that water can be made available until the City's Department of Land Utilization requirements are met and construction drawings or building permits are obtained. Supply. Such statements should be altered in the revised EIS to reflect the uncertainty of the water supply in accordance with the statements from the Statements in Section 5.7 (a) on page 13 and Section 2.6 (a) on page 5 give the impression that potable water needs will be met by the Board of Water Board of Water Supply of January 12, 1981. **(e)**

Following are several areas we feel are inadequate and must be discussed in the forthcoming revision:

- standards will be maintained nor that public health water quality parameters will be complied with; a comprehensive assessment governed by the application There is no comprehensive discussion of the proposed injection wells as to design, operation, maintenance or projected impacts on coastal or ground water quality. It is not sufficient to merely state that coastal water quality and provision of appropriate data should be included as part of the E1S.
- How will studge disposal be handled? Will it be accomplished by the city or the developer? Who will be responsible for the operation and maintenance of the sewage treatment plant in short run terms? in long-run terms? Does the developer plan to eventually turn over operation and maintenance of the STP to the city? ď

APR - 8 1981

AN EQUAL OPPORTUNITY EMPLOYER

Mr. Michael M. McElroy

April 1, 1981

F J RODRIGUEZ. PRESIDENT

afternative building designs such as staggering building heights or cluster development? Such designs would be more compatible with the rural environment The imaginary view of the building from the makai perspective appears to be a seven-storied wall which would prohibit an aesthetically pleasing view of the Koolau Mountain range. Additionally if development should occur mauka of this proposal makai views would be obstructed. Has the developer considered and enhance viewplanes as well. What provisions have been made for alternate energy devices to meet building and resident needs? Are provisions made in the building design to promote fire safety?

Thank you for the opportunity to review this DEIS. We look forward to your response.

Yours truly,

Diane C. Drigot, Ph.D.

Actng Director

× 71

OEOC CE

Environmental Communications Alexis Cheong Linder Jacquelin Miller

ENVIRONMENTAL COMMUNICATIONS INC.

April 21, 1981

Environmental Center, University of Hawaii Dr. Diane C. Drigot, Acting Director

Crawford 317, 2550 Campus Road Honolulu, Hawaii 96822

Dear Dr. Drigot,

SUBJECT: Draft Environmental Impact Statement for the Proposed Punaluu Shores Project On April 8, 1981, we received your letter of April 1, 1981, on the above-mentioned project. We have carefully reviewed your concerns with both the project's developer and the architectural consultant. Below, responses to each of your concerns are provided.

Section 3. The Affected Environment

waters should be gathered and included in the revised EIS. This will permit long term meaningful evaluation of the effects of the injection violation of class AA water quality parameters. What is the proposed design of the injection wells? A comprehensive evaluation of the effects on ground water levels or coastal waters is difficult without this could lead to contamination of ground water and possibly subse-quent seepage into coastal waters. In turn, the excess load of more information on the proposed injection wells. Such pertinent information should be included as part of the revised EIS. Baseline water level was encountered about 4.5 feet below the surface (p. 7). effluent constituents in coastal waters could contribute to eventual The reconnaissance soil studies indicate that the ground If injection wells are to be utilized for sewage effluent disposal information on the water quality of the ground water and coastal well discharges on these waters.

Response: Enclosed are letters from the Board of Water Supply (dated March 19, 1981) and Bill's Crane Service, Inc. (the consultant for the sewage treatment plant). The letter from the Board of Water Supply (BWS), states:

anticipated to affect existing potable groundwater resources if the effluent is discharged by gravity flow into an injection well that is less than 30-feet deep. The plans for any injection well deeper than 30-feet or proposal to pump the for review and approval. Data on water quality and boring logs should be included with the submittal." "The proposed sewage treatment and disposal system is not effluent into the injection well must be submitted to

1152 BISHOP BUILDING, SUITE 407 P Q BOX 536 · HONOLUKU HAWAII 86809 · TELEPHONE (808) 521-8381

Environmental Center April 21, 1981 Page 2 The letter from Bill's Crane Service, Inc. states:

"I would like to emphasize that the treated effluent from this proposed development will be of far higher quality than the unireated sewage flowing into the ground from a typical cesspool serving a single family residence. Therefore, concern should be focused on the existing cesspools in the area that pose a greater threat to the health and environment of the community."

The final design of the injection wells will be determined based on the results of soil borings. Additional information on the coastal water quality to establish baseline information on the prove to be extremely costly and time-consuming. Given the size of the project and the higher level of sewage treatment provided (in comparison to the adjacent cesspools) such a study would appear to be impractical and unnecessary. Also, in 1976, Gordon Dugan, Ph.D., project in the Funalus area, in regards to the affect of effluent on the receiving water, Dugan stated:

"The affect that the effluent from private sewage disposal systems will have on the receiving water, after passing through the soil zone, is nearly imposable to ascertain with a high degree of confidence, Inasmuch as the following factors are not accurately known: the length and direction of the subsurface flow path; the type of substratum the effluent is flowing through and what effect it has on the constituent contained in the effluent; the dilution factor, both in the subsurface and the fronting ocean; and the dispersion patterns of coastal waters."

(Source: "Household Sewage Treatment and Diaposal Considerations for the Punaluu Beach Cluster Development, Punaluu, Koolauloa, Oahu, Hawaii," prepared by Gordon L. Dugan, Ph.D., Harch 8, 1976.)

Section 5.2. Economic Impacts

Comment: If the proposed project is implemented, due to the higher value and use of the property, surrounding residential and connercial property values will also be indirectly increased (p. 13). This could have long term effects on the resident population in the forms of increased rents and property taxes. Thus, implementation of the project could have long-term economic effects on the population. This impact coupled with the inconsistency of the proposed project with surrounding use, non-conformance with the forthcoming development plans (p. 14, 31, 38, as well as community opposition should result in a more careful assessment of the social-economic impacts on the community.

Response: We do not concur with your statement that the proposed project may have long-term effects on the residents' population in

Environmental Center April 21, 1981 form of increased rents. Whatever effect this will contribute to rent increases has already been established by Hanohano Hale and Pat's of Punsium. There is already a statement in the Draft EIS which states that the proposed project may increase property taxes. The Draft EIS also states that there is formal community opposition. It would appear that a community survey would result in the same conclusion. Subsequently, further assessment for socioeconomic impact would serve no additional purpose than to confirm community opposition.

Section 5.5. Impact on Environmental Quality

Comment:

(a) Due to the extensive paving of the project site we would expect the total storm runoff to be greater than the existing storm runoff in contrast to the statement on page 14.

We note that surface runoff will be channeled by an existing culvert into Punaluu Stream (p. 5). Will the existing culvert be adequate to handle the expected increase in runoff due to paving? What effect will this added runoff have on the water quality of Punaluu Stream and the coastal water quality?

(b) Flood insurance. Will the proposed project conform to national flood insurance requirements for construction in a coastal flood plain?

Response:

(a) The Drainage Study prepared for the proposed project will be included in the Final EIS (copy enclosed) substantiating the statement that impact on the drainage will be minimal. The existing culvert will be cleared and is expected to adequately handle the expected runoif. The water quality in Punsiuu Stream and the coastal receiving waters is not expected to significantly change. The project will not contribute a significant amount of additional runoif to the Stream and subsequently the coastal receiving waters would not be adversely affected.

(b) The architectural consultant indicates that no flood insurance is required. However, it is noted that the first floor of the hotel will be above the flood level (the ground level under the hotel will be used for parking). Further, the developer will comply with any flood insurance requirements that he is not aware of at this time.

Environmental Center April 21, 1981 Page 4

Section 5.7. Impact on Infrastructure and Support Services

Comment:

does not guarantee that water can be made available until the City's Department of Land Utilization requirements are met and construction drawings or building permits are obtained. Statements in Section 5.7 (a) on page 15 and Section 2.6 (a) on page 5 give the impression that potable water needs will be met by the Board of Water Supply. Such statements should be altered in the revised EIS to reflect the uncertainty of the water supply in accordance with the statements from the Board of Water Supply of January 12, 1981.

Response: The BWS letter of March 19, 1981 (enclosed), indicates that potable water is indeed available to the site and that:
"According to our present policy, water is committed to the project if the owner orders the meter to be "ordered on" before February, 1984." Walter Zane, the developer, has requested that the Jainch compound meter be reinstalled (see enclosed letter dated March 3, 1981). Subsequently, potable water is available and committed to the project alte.

Comment:

There is no comprehensive discussion of the proposed injection wells as to design, operation, maintenance or projected impacts on coastal or ground water quality. It is not sufficient to merely state that coastal water quality standards will be maintained on that public health water quality parameters will be complied with; a comprehensive assessment governed by the application and provision of appropriate data should be included as part of the EIS.

Response: See first response to Section 3. The Affected Environment

Comment:

the city or the developer? Who will be responsible for the operation and maintenance of the sewage treatment plant in short run terms? In long-run terms? Does the developer plant to eventually turn over operation and maintenance of the STP to the clty?

Response: The sludge would be trucked away (by the STP operators) and disposed of at an appropriate laudfill or other approved sites. The developer has retained Bill's Crane Services, Inc. to construct and maintain the STP. Short- and long-term plans call for the private operation and maintenance of the STP.

Environmental Center April 21, 1981 Page 5

^

Comment:

appear to be a seven-storled well which would prohibit an seatherically pleasing view of the Koolau Mountain range. Additionally if development should occur mauka of this proposal (sic) makal views would be obstructed. Has the development sidered alternative building designs such as staggering building heights or cluster development? Such designs would be more compatible with the rural environment and enhance viewplanes as well. What provisions have been made for alternate energy devices to meet building and resident needs? Are provisions made in the building design to promote fire safety?

Response: The view from the makai to mauka direction will be partially obscured by the project. This is noted in the Draft EIS. The architect has indicated that the building's design is one in which he found economical and efficient and that the building's exterior will be aesthetically pleasing and not just "a wall". At this time no energy saving devices are included in the plans. The building plans incorporate fire protection devices as required by the present fire codes.

We appreciate this opportunity to respond to your comments.

Very truly yours,

4.1.00

Enclosures

cc: Environmental Quality Commission
Department of Land Utilization
Mr. Walter S. S. Zane
James K. Tsugawa, AlA & Associates
Bill & Crane Service, Inc.

FJR: CKT:p1



OF CHURCH AS ASSESSED.

HIDETO KONO

RECEIVE DIAM SKRIVANER Kamanahi Building 250 South King St. Henoldik Hawai - Mading Address. P.O. Box 2359. Henoldik Hawai 96894 DEPARTMENT OF PLANNING AND ECONOMIC DEVELOPMENT

<u>څ</u> April 1, 1981 Ref. UFILLY AND

CACHOROLINED

Mr. Michael M. McElroy, Director Bepartment of Land Utilization City and County of Honolulu 650 South King Street Honolulu, Hawaii 96813

ATTEMBOR: Environmental Affairs Branch

NEElroy Dear Mr.

Draft Environmental Impact Statement for the Proposed Punaluu Shores Project, Punaluu, Oahu SJIBJECT:

We have reviewed the above document and wish to offer the following comments for your consideration. As identified in the draft EIS, the applicant proposes to construct a seven story building on the 1.768 acre site. A total of 102 units will be provided, 54 of which are considered "lodging" units (i.e., hotel rooms) without kitchen facilities, while the remaining 48 units will be two bedroom condominiums which are proposed to be sold to potential buyers for a vacation type residence (see Statement of Objectives, page 3).

project is consistent with the State and County land use designation and existing zoning, it is not consistent with the General Plan for the City and County of Monolulu, nor the proposed Development Plan for the Koolauloa area. In this regard, the draft EIS identifies that while the proposed

The primary purpose of the State Tourism Plan is to provide State policy and direction to guide the growth and development of the visitor industry. Several policies in the draft Tourism Plan refer to the need for adequate visitor-As the proposed project includes a substantial number of what could be considered vacation units, we believe the applicant should also review the objectives, policies and recommendations of the draft State Tourism Plan. oriented services which would be relevant to this project.

Thank you for the opportunity to review and comment on this matter.

fideto Kono Sincerely

cc: Office of Environmental Quality Control

ENVIRONMENTAL COMMUNICATIONS INC.

F J. RODRIGUEZ. PRESIDENT

H: 1 Ed 9

April 21, 198

State of Hawali, Kamamalu Building Department of Planning and Economic Development 96804 Mr. Hideto Kono, Director Honolulu, Bawaii P. O. Box 2359

Dear Mr. Kono:

Draft Environmental Impact Statement for the Proposed Punaluu Shores Project Subject:

We have received and reviewed your response of April 1, 1981, on the abovementioned Draft EIS.

Plan to determine the proposed project's consistency with the Draft Plan. Attached please find a portion of the Final EIS narrative which As suggested in your letter, we will review the proposed State Tourism provides this comparative discussion.

Thank you for your concern on this matter.

Attachment

James K. Tsugawa, AIA & Associates Environmental Quality Commission Department of Land Utilization Mr. Walter S. S. Zane :33

FJR: CKT: p1

1182 BISHOP BUILDING, SUITE 407 * P O BOX 536 * HONOLINU HAWAIT BEADS * TELEPINONE (BORJ 521-459)

E

April 1, 1981

F J RODRIGUEZ. PHEBIDENT

> olulu 7th Floor

City and County of Honolulu 650 South King Street, 7th Floor Honolulu, Hawaii 96813

Department of Land Utilization

Attention: Environental Affairs Branch

Gentlemen:

Subject: Draft Environental Impact Statement (EIS) for the Proposed Punaluu Shores Project. Punaluu, Koolauloa District, Oahu

We have reviewed the subject Draft EIS and have no objections to its contents nor to the proposed project. However, we would like to call your attention to Section 2, paragraph 2.6 (d) on page 4 of the EIS regarding telephone facilities. Although telephone overhead lines exist along Kamchameha Highway, they are of insufficient capacity to service the proposed project. Consequently, a new overhead cable will be constructed on existing poles along Kamchameha proximately from our Lais Switching Center to the project site, a distance of approximately five miles. This new cable will be of sufficient capacity to meet all telephone requirements of the project as well as projected future requirements along the cable route for the next seven years.

75

Thank you for allowing us to comment on this Draft EIS. Should you have any questions regarding our comments, please call me at phone 546-3650.

Sincerely Yours,

2 . P. c. ... Richard Mau Engineering & Construction Staff Manager

ENVIRONMENTAL COMMUNICATIONS INC.

Apr 1 21, 1981

Mr. Richard Mau
Engineering & Construction
Staff Hanager
Hawalian Telephone Company
P. 0. Box 2200
Honolulu, Hawaii 96841

Dear Mr. Mau:

Subject: Draft Environmental Impact Statement for the Proposed Punaluu Shores Project

Thank you for your response of April 1, 1981, regarding the above-mentioned Draft EIS.

We will include the information provided to us in the narrative of the Final EIS.

We appreciate this additional information and your concern on this matter.

ery truly yours,

F. J. Rodriguez

cc: Environmental Quality Commission
Department of Land Utilization
James K. Tsugawa, AlA & Associates
Mr. Walter S. S. Zane

FRJ:CKT:p1

APR - 9 1981

CHESTA 2500 + FRODULFIFT HAY OF GRAST - THEFFIRM (RING 537 711) + CAREF TETHAMAI

HISS BISHOP BUILDING, BUILE $407.\,$ P C. BOX 536 $\, in$ Hongluld hawaii 86808 $\, in$ Telephone Isospischassa

GEORGE R. ARIYOSHI



ACTING DIRECTOR HARRY Y. AKAGI TELEPHONE NO.

DEFICE OF ENVIRONMENTAL QUALITY CONTROL STATE OF HAWAII

HONOLULE, HANKAG BERES \$50 HALEKALIMILA \$T. PCOM 303

April 2, 1981

Department of Land Utilization City and County of Honolulu 650 South King Street Honolulu, Hawaii 96813 Mr. Michael M. McElroy Director

Dear Mr. McElroy:

Environmental Impact Statement for the Proposed Punaluu Shores Project Subject:

We have reviewed the subject statement and offer the following comments:

- Page 5. How close will the sewage treatment plant be to the surrounding existing residential and commercial structures?
- dedication ordinance. Users of the hotel may cross Kamehameha Highway to the beach and create a pedestrian hazard. Will a crosswalk be incorporated in the plans? No mention is made of satisfying the park Page 6.
- 3) Page 11. Chapter 343, Hawaii Revised Statutes was enacted in 1974 and in this case, does not directly apply to this proposed project.
- A) Page 14. There should be a detailed discussion on how this project relates to the objectives and policies of Chapter 205A, HRS. The statement, "the future residents and visitors living within the site desire this type of We note that the quoted setting," is speculative at best.

Mr. Michael M. McElroy April 2, 1981 Page 2 1975 Socio-economic update (page A-1) states, "As such, most of the visitors advocate retaining the rural atmosphere and find further urbanization is undesirable." (emphasis added) It is clearly stated in the EIS that the proposed project is not consistent with the General Plan or the proposed Development Plan for this rural area. The applicant should be made aware that Section 2054-26 (2), HRS clearly states, "No development shall be approved unless the authority has first found . . (c) that the development is consistent with the county general plan, zoning and subdivision codes and other applicable ordinances."

- 5) Page 18. The no action alternative would also support the existing county general plan, as would residential use of the site.
- are concerned with open space values and scenic resources. The value of open space and scenic resources within the special management areas is an expressed concern of legislators and a broad spectrum of the public and is reflected in the Coastal Zone Management Act.
- 7) Page 20. What mitigation measures are proposed to decrease the local opposition to the project and its nonconformance with the General Plan? These are cited under adverse environmental impacts.
- 8) Page 21. As stated in comment #4, the relationship of this project to the objectives and policies of the coastal zone management area should be thoroughly discussed in this
- 9) Page 22. The EIS was not filled with the Environmental Quality Commission in accordance with the EIS Regulations. The Commission, for informational purposes only and at the request of the Department of Land Utilization, published the preparation notice under the Register of Shoreline Protection Act Documents.
- 10) Page 42. How can it be stated that there are no unresolved issues? There should be a discussion on local

Mr. Michael M. McElroy April 2, 1981 Page 3

opposition to the project, the non-conformance with the general plan and on any overriding reasons why the project should proceed without resolving these problems.

Thank you for allowing us to review this statement.

Sincerely,

Acting Director Akagi

ENVIRONMENTAL COMMUNICATIONS INC.

F J RODRIGUEZ. PRESIDENT

April 21, 1981

Mr. Harry Y. Akagi, Acting Director Office of Environmental Quality Control 550 Halekauwila Street, Room 301 Honolulu, Bawaii 96813

Dear Mr. Akagi,

SUBJECT: Draft Environmental Impact Statement for the Proposed

Punaluu Shores Project

Below. We have received and reviewed your letter of April 2, 1981, on an item by item basis, your comments have been addressed.

Comment:

1) Page 5. How close will the sewage treatment plant be to the surrounding existing residential and commercial structures?

Response: Approximately 200 to 300 feet.

Comment:

2) Page 6. No mention is made of satisfying the park dedication ordinance. Users of the hotel may cross Kamehameha Highway to the beach and create a pedestrian hazard. Will a crosswalk be incorporated in the plans?

Response: The developer informs us that the Park Dedication Ordinance will be satisfied by using the recreational areas within the site and by monetary contribution.

Comment:

3) Page 11. Chapter 343, Hawaii Revised Statutes was enacted in 1974 and in this case, does not directly apply to this proposed project.

Response: This is correct; reference to the preparation of the document for Chapter 343 will be deleted.

Comment:

4) Page 14. There should be a detailed discussion on how this project relates to the objectives and policies of Chapter 205A, HRS. The statement, "the future residents and visitors living

1132 BISHOP BURDING, SUITE 407 , P.O. BOX 538 + HONDLELU HAWAH 96809 + TELEPHONE (808) 521-8391

V. cc: Environmental Communications, Inc.

Office of Environmental Quality Control April 21, 1981 Page 2

within the site desire this type of settling," is speculative at best. We note that the quoted 1975 Socio-economic update (page A-1) states, "As such, most of the visitors advocate retaining the rural atmosphere and find further utbanization is undesirable." (emphasis added)

Response: Chapter 205A will be reviewed and discussion on how this project is consistent or inconsistent Chapter 205A objectives or policies will be provided in the Final EIS.

Comment:

5) Page 18. The no action alternative would also support the existing county general plan, as would residential use of the site,

This is correct and will be noted in the Final EIS. Response:

Comment:

b) Page 19. The statement implies that only a few people are concerned with open space values and acentc resources. The value of open space and scenic resources within the special management areas is an expressed concern of legislators and a broad spectrum of the public and is reflected in the Coastal Zone Management Act.

Response: The statement will be modified so that open space and scenic values are identified as resources.

Comment:

7) Page 20. What millgation measures are proposed to decrease the local opposition to the project and its non-conformance with the General Plan? These are cited under adverse environmental impacts.

Response: No miligation measures are proposed to decrease local opposition or make the project comply with the General Plan. These are matters which are not easily resolved; subsequently, the development must be judged on the basis of these liabilities.

Comment:

8) Page 21. As stated in comment #4, the relationship of this project to the objectives and policies of the coastal zone management area should be thoroughly discussed in this

Response: This will be incorporated into the Final EIS

Office of Environmental Quality Control April 21, 1981

Commission, for informational purposes only and at the request of the Department of Land Utilization, published the preparation notice under the Register of Shoreline Protection Act Documents. Page 22. The EIS was not filled with the Environmental Quality Commission in accordance with the EIS Regulations. The

Response: This is correct and will be noted in the Final RIS

Comment:

general plan and on any overriding reasons why the project 10) Page 42. How can it be stated that there are no un-resolved issues? There should be a discussion on local opposition to the project, the non-conformance with the should proceed without resolving these problems.

Subsequently, lies in the City's decision to place the zoning in line with This is not an unresolved issue because the project is consistent with the zoning of the parcel. The unresolved issue Response: The inconsistency with the General Plan is noted. it is not a "problem" which can be resolved by the proposed acknowledged condition. This is not an unresolved problem, the General Plan, This is a matter which would apply to project. Also, the local opposition to the project is a other properties as well as this project site.

We appreciate your concerns on these matters.

James K. Tsugawa, AlA & Associates Environmental Quality Commission Department of Land Utilization Mr. Walter S.S. Zane cc

The EIS does not adequately address drainage.

Drainage:

Environmental Communications, Inc. P.O. Box 536 Honolulu, Hawaii 96809 Mr. Fred Rodriguez

Subject: Braft EIS for the proposed Punalum Shores Project

Dear Mr. Rodriguez:

specifically addresses the preservation of view planes from Kam Highway the EIS admits that the project will disrupt the view planes. The Development Plan also allows for future resort development in the Kuilima area only, this project is in conflict with that policy. The project is also in conflict with the proposed State Tourism Functional Plan. We have reveiwed your EIS and have the following comments to offer. As stated in the draft EIS the project does not conform with the City and County General Plan nor with the proposed Bevelopment Plan for the Koolauloa area. The Development Plan

The following are our comments in specific areas.

Traffic: The traffic analysis we feel is inadequate as it does not address cumulative impacts.

Sewage: There is no information regarding the impact of the injection wells for the proposed sewer treatment plant on the coastal ecosystem. Specifically where does the effluent end up in the ground water, the stream of the coastal ecosystem and what is its effect on any or all of these ecosystems. Section 5.5 (b) discusses elevating the sewer treatment plant. If you elevate the sewer treatment plant site what is the effect in increased runoff and flooding to the surrounding properties? Is the treatment plant within the tsunami zone and if so what flood and tsunami zones and if so how does this effect their viability?

In conclusion we feel that the current proposal is inappropriate for the area and may adversely effect the shoreline area. We also find inadequate data in the EIS on which to draw final 5.5 (a) does not deal with the amount of storm runoff generated nor does it deal with the streams ability to handle this runoff in peak periods. The surrounding area is rural and outside of Pat's we do not know of an area where 2/3 of the surface area is paved therefore we would like to see further analysis of the composition, amount and method of handling drainage. Sincerely,

conclusions.

Executive Director hallactely Dee Dee Letts

> 6 1981 APR

ENVIRONMENTAL. COMMUNICATIONS INC.

RODRIGUEZ.

April 21, 1981

Ms. Dee Dee Letts, Executive Director Life of the Land 404 Plikol Street Honolulu, Hawall 96814

Dear Ms. Letts,

SUBJECT: Draft Environmental Impact Statement for the Proposed Punaluu Shores Project We have received and reviewed your letter of April 2, 1981, on the abovementioned Draft EIS. To address your concerns we have responded to each of your comments, on an Item by Item basis, below.

Comment:

Traffic: The traffic analysis we feel is inadequate as it does not address cumulative impacts.

Response: The project's 636 vehicular trips are expected to occurduring non-peak hours. The traffic at this point on Kamehameha Highway reflects a higher weekend usage with little noticeable would be expected that their vehicular trips would be limited to off-peak hour periods except for weekends. The present volume along Kamehameha Highway will be included in the Final EIS.

Comment:

Sewge: There is no information regarding the impact of the injection wells for the proposed sewer treatment plant on the coastal ecosystem. Specifically where does the effluent end up in the ground water, the stream of the coastal ecosystem and what is its effect on any or all of these ecosystems. Section 5.5 (b) discusses elevating the sewer treatment plant. If you elevate the sewer treatment plant site what is the effect in increased runoff and flooding to the surrounding properties? Is the treatment plant within the taunami zone and if so what precautions are being taken? Are the injection wells within the flood and tsunami zones and if so how does this effect their viability?

Response: Enclosed are letters from the Board of Water Supply (dated March 19, 1981) and Bill's Crane Service, Inc. (the consultant for the sewage treatment plant). The letter from the Board of Water Supply (BWS), states:

Life of the Land April 21, 1981 Page 2 "The proposed sewage treatment and disposal system is not anticlpated to affect existing potable groundwater resources if the efficient is discharged by gravity flow into an injection well that is less than 30-feet deep. The plans for any injection well deeper than 30-feet or proposal to pump the effluent into the injection well must be submitted to us for review and approval. Bata on water quality and boring logs should be included with the submittal."

The letter from Bill's Crane Service, Inc. states:

"I would like to emphasize that the treated effluent from this proposed development will be of far higher quality than the untreated aewage flowing into the ground from a typical cesspool serving a single family residence. Therefore, concern should be focused on the existing cesspools in the area that pose a greater threat to the health and environment of the community."

The final design of the injection wells will be determined based on the results of soil borings. Additional information on the cossist water quality to establish baseline information would prove to be extremely costly and time-consuming. Given the size of the project and the higher level of sewage treatment provided (in comparison to the adjacent cesspools) such a study would appear to be impractical and unnecessary. Also, in 1976, Gordon Bugan, Ph.D., prepared a study of water quality impact on a proposed residential project in the Punaluu area. In regards to the affect of effluent on the receiving water, Bugan stated:

"The affect that the effluent from private sewage disposal systems will have on the receiving water, after passing through the soil zone, is nearly impossible to ascertain with a high degree of confidence, inasmuch as the following factors are not accurately know: the length and direction of the subsurface flow path; the type of substratum the effluent is flowing through and what effect it has on the constituent contained in the effluent; the dilution factor, both in the subsurface and the fronting ocean; and the dispersion patterns of coastal waters."

(Source: "Household Sewage Treatment and Disposal Considerations for the Punaluu Beach Cluster Development, Punaluu, Koolauloa, Oshu, Hawaii," prepared by Gordon L. Dugan, Ph.D., March 8, 1976.)

The Department of Land Utilization, letter of March 5, 1974 to George M. Koga and member of the then City Council, provided the following statement relating to the elevation of the STP. "The Department of Public Works' approval letter dated

Life of the Land April 21,1981 Page 3 November 5, 1973 states: 'The drainage study by R. M. Tovill Corporation has been reviewed and is acceptable. We concur with the report conclusion that filling of the proposed site will not measurably or adversely affect surrounding properties in the flood plain. The increase of flood elevation of less that 1/4 inch is considered to be insignificant..."

Regarding your questions of the effect on the STP in the tsunami zone and the viability of the injection wells within the flood and tsunami zones, it is noted that the grading plan calls for the elevation of the STP and injection wells above the flood hazard zone. The sewage treatment plant consultant indicates that should there be temporary inundation of the because of the design of the STP.

Comment:

Drainage: The EIS does not adequately address drainage. Section 5.5 (a) does not deal with the amount of storm runoff generated nor does it deal with the etreams ability to handle this runoff in peak periods. The surrounding area is rural and outside of Pat's we do not know of an area where 2/3 of the surface area is paved therefore we would like to see further analysis of the composition, amount and method of handling drainage.

Response: The Drainage Study prepared by R. M. Towill and approved by the Department of Public Works, City and County of Honolulu, will be incorporated into the Final EIS. Also, portions of the Planning Commission Meeting's transcript (December 19, 1973) will be included to show the significant amount of discussion that occurred on the drainage plans.

Thank you for your comments, we appreciate your interest in this proposed project.

7. / Cost

Enclosures

cc: Environmental Quality Commission Department of Land Utilization Mr. Walter S. S. Zane James K. Tsugawa, AlA & Associates Bill's Crane Service, Inc.

FJR:CKT:p1

March 3, 1981

Board of Mater Supply 630 S. Beretania Street Honolulu, Hawaii 96843

Attention: Mr. Gilbert Oki, Engineer

Dear Mr. Oki:

Please reinstall 3" compound meter service \$664-16895 on site 53-382 Kamehameha Highway, Punaluu, Hawaii,

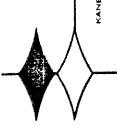
Please bill service charges to:

PUNALUU DEVELOPMENT COMPANY c/o Walter Zane Realty, Inc. 1000 Bishop Street, Suite 806 Honolulu, Hawaii 96813 Honolulu, Hawaii Enclosed is reinstallation fee of \$200.00.

Sincerely yours

Walter Zane Realty, Inc.

WSS2:jh cc: Environmental Communications, Inc.



Bills Chame Service, Inc.

KANECHE, HAWAII 96744 P. O. BOX 837

PHONE 261-19 262-97

18 March 1981

Environmental Communications, Inc. F. J. Rodriguez

Honolulu, HI 96809 P. O. Box 536

RE: Punaluu Shores

Dear Freds

In response to item 2 of the Board of Mater Supply letter dated 24 February 19 We Answert

Our proposed sewage treatment plant must meet the applicable effluent requirements of Chapter 36 of the Public Health Regulations. Non-compliance will result in revocation of the permit to operate said plant.

Table II outlined in section 7.2A of the regulations allows the installation of an injection well 50, from any stream, pond, lake or the ocean.

development will be of far higher quality than the untreated sewage flowing into the ground from a typical cesspool serving a single family residence. Therefore, concern should be focused on the existing cesspools in the area that pose a greater threat to the health and environment of I would like to emphasize that the treated effluent from this proposed the community.

Sincerely,
BILL'S CRANE SERVICE, INC.

Robert L. Achi, Sales Manager

RLA/slm

S S O C I A T I O N Hauula, Hawaii 96717 ASSOCIA ¥ COMMUNI PUNALUU C (Post Office Box 239

April 2, 1981

Department of Land Utilization City & County of Honolulu AFTENTION: Environmental Affairs Branch 650 South King Street, 7th Floor Honolulu, Hawaii 96813

RE: Punaluu Shores Draft EIS

Gentlemen:

Impact Statement for the proposed Punaluu Shores Project. In of critical details, presents certain conclusions and assump-We welcome the opportunity to review the Draft Environmental we do not feel the statement adequately addresses the impact that the statement is lacking in a number data are cited they are often misleading. In other words, tions without appropriate supportive data, and if on the Punaluu area. general, we feel

Enclosed are detailed comments on the Draft Environmental Impact Statement,

Sincerely,

PUNALUU COMBUNITY ASSOCIATION, INC.

Creshlan

Creighíon U. Mattoon President J. Rodriguez, Environmental Communications, Inc.

Dept. of Land Utilization Environmental Affairs Branch

Funaluu Community Association, Inc. FROM:

2 DATE: April

ENVIRONMENTAL IMPACT STATEMENT (Draft) FOR THE PROPOSED PUNALUU SHORES PROJECT

that this is primarily a hotel rental project. Owners of these types of units use them personally only a few weeks out of each year. Owners seek central management of condos which are purchased for investment purposes. (Kullima Estates - see Waikiki Realty Corp.; Pats at Punaluu - see Pats Enterprises).

(3) Population: Neighborhood Board #28 figures set population of Punaluu (Kahana Bay to Sacred Falls Rd.) at under 1200 persons. The increase of 306 transient persons is 25% of the population, a major impact.

PAGE 3
2. FROJECT DESCRIPTION
paragraph 2 - The SWA Boundary Line includes the entire project (TWK 5 3 05; 2, 38).

2.1 Statement of Objectives. Benefit is shown for future occupants of site but no benefits are shown to existing community. A project of this type "seeking a quiet rural setting" is an obviously self defeating venture. This type of development will destroy the "quiet rural setting" it purports to seek.

2.2 Technical Characteristics. It is noted that more than half of the units will not have kitchens. Original plans included area for food service/restaurant. It appears food requirements should be acknowledged and addressed here. Original plans proposed 8 to 10 foot high walls around mauka and northern boundaries. More information is required to properly judge the impact these walls may have on the adjoining properties.

2.4 Social Characteristics. The social differences between resident of this rural community and transient hotel users are as dissimilar and impacting as the proposed towering urban use structure is to the agricultural/rural setting. It is incredulous that it would be difficult to predict.

2.5 Environmental Characteristics.
(a) The area behind subject site includes former sugar cane lands as well as agriculture lots that have residences on them. Additionally, there are homes on residential land directly back of the site.

PAGE 5

2.6 Fublic Utilities & Facilities
(b) Sewer treatment plant. It should be noted that no public waste water treatment plant has been projected for this area. It should be noted that comments received from the Civil Defense Dept. recommended the waste water facility be placed 1,800 feet mauka of the proposed site (Report to DLU 1973).

(a) Drainage. The EIS has not properly addressed the problem of surface runoff. Past records will show grave flooding of Funaluu Valley Road, the project site and the surrounding area (DLNR MAP, FP-20 Flood Hazard Info., 11/73). Detailed plans should be available regarding direction of runoff flow. A clarification of the plan as stated on page 5 of your report is requested. How is it proposed that the waters directed to the culvert will discharge into Punaluu Stream? The culvert, when open discharges onto Punaluu Beach.

(1)Highway. The project is on a curve in the highway with poor visibility. Accidents recorded at this area are numerous and a double no-pass line exists the full length of the site.

A summary of DLU agency reports and public information meeting records should be included here. Such responses as follow should be noted: SOIL CONSERVATION DEPP:: "The water table underlies the property at near sea level (approximately 3 to 6 ft.). It appears that there could be seepage of felluent to the beach when the system is in continous use, because of rapid permeability and proximity to the beach." BOARD OF WATER SUPPLY: "There positive guarantee. We are not sure whether the treatment and underground passage of effluent filters out all viruses." This can pose a threat to marine life and restrict public use of swimming and fishing at this most popular beach fronting

5.1 Physical Impacts.

(a) More detailed information is required to assess the impact of the sewage treatment plant. It is proposed to be within 200 ft. of residences. Will elevation of site require retaining walls? Will sludge bed be offensive to nearby residences?

(b) It is expected that the residences on the Kahuku side and mauka of the proposed project will experience loss of sunlight on their properties as well as blockage of tradewinds from the proposed project.

19/2/h - nnn page 3

5.2 Economic Impacts.
Of great concern is the projection of higher taxes that will affect the surrounding residential and agriculture properties, some whose owners are on fixed incomes. Increased "value" is addressed within the context of dollars. Present residents consider "value" in terms of life style which would be decreased by urbar intrusions. 5.3 <u>Social Characteristics</u>. Projects which promote resort use cannot by their own nature blend into a rural-type atmosphere. Vacationers do not have a commitment to a community or to community needs. There is no time to develop "interaction", only time enough to "get the most out of their vacation dollars". There appears to be no contribution that these visitors can make directly to the community, only to those to whom they pay their rental fees.

Social Conflicts do exist but are presently at a minimum. It is important that this report should show the increase in police calls and actual numbers and types of crimes committed in the vicinity of the Pats Condo and the Hanohano Condo in Punaluu. Unless these figures are noted, in comparison to the surrounding community, the true picture of social impact on a rural community cannot be properly measured.

Should this project be allowed it will discourage future agriculture use of the surrounding lands. Where urban development occurs, such uses as pig farming, chicken raising, cattle grazing become a nuisance. Historically, urban use prevails. (Kuilima Condos are in constant conflict with farmers using organic fertilizers which attract flys.).

Apparation in More does effluent settle? (see comments to DLU from Soil Conservation Dept.) Question: How effective are injection wells in areas where the water table is so close to the surface? Original plans for this project defended the use of soakage pits to assure best control of effluent discharge. (see R.M. Towill Corp. revised design report, 1973) Apparently injection wells have a history of failure (research Pats and Hanohano for numbers of failures which include flooding of parking areas with effluent). This issue must be thoroughly addressed to assure CZM requirements are met. Is this the same STP originally the proposed? They do not appear the same (Exhibit 2) as those in the 1973 drawings.

A more detailed presentation of the drainage plan should be presented. It does not appear possible that the culvert under Kamehameha Hwy. can carry the storm runoff to Punaluu Stream.

- available so judgement can be made regarding impact it will have on the surrounding area. If the site is to be raised by 10 feet, how much higher will the facility structure stand? A rendering of the STP site and facility should be made
- (c) Passing automobiles cannot be compared to automobiles starting up and moving within the confines of a single parking lot. Adjoining property owners can look forward to 636 starts and stops daily with accompanying exhaust and noises. This is considered a maximum impact to them. Odors from the STP have not been addressed as impacting on the air quality. (Ref. to Engineer's comments, Public Inf. Ntg., Zane Proj. 1974) Will the sludge drying bed cause offensive odors? "It depends on who smells it. Some may not find it offensive." The site proposed for the STP is in close proximity to residences north,
- (d) The "normal" home and recreational noises in a rural/agriculture setting cannot be compared to the "normal" noises from a neighbor who has 636 cars starting and stopping in a day and 306 or more persons creating home and recreational noises. The impact of noise from this site will be of significant proportions.

Of significant annoyance to the existing life style will be that of artificial lights. The adjoining residential and nearby lots will have no relief from the lighting of the proposed project. Additional annoyance is the fact that privacy will be given up by the adjoining residences because of the open view the Condowill have over the lower buildings and private yards.

- (e) Residents who now live mauka (low coastal plain) of the proposed site object to the blocking of their view by the proposed condo. This report does not accurately describe residences directly mauka of the site. Additionally, those residents located above Cane Haul Road object to their view planes being threatened by the proposed project. The site is in the center of a curve of Punaluu Bay and will interrupt the visual planes from the highway at Punaluu Beach Park and from the opposite end at Haleaha Road. From almost any point mauka to makai or makai to mauka the visual plane will be interrupted by this project.
 - 5.7 Impact on Infrastructure & Support Services.
 (b) It appears imperative that all permits for construction of sewage treatment plant and site drainage plans must be reviewed by responsible agencies to satisfy CZM requirements.
- (g) Does the local fire department have proper equipment control highrise fires?

4/5/BI page 5 חוית

PAGE 17

- Any Probable Adverse Environmental Effects Which Cannot Be Avoided
- (2) Increased traffic hazard created by slow-down and turning of 636 vehicular trips on a curve of poor visibility. The highway fronting the project is marked with double no-pass lines
- (4) The view plane will be obstructed from mountain to shore, from shore to mountain, and from coastline to coastline.
- (6) The project has been proposed by the community since (see public hearings, 1972 to present). Community wishes preserve low line, rural/agriculture setting.
 - (7) Constant bombardment of urban noises at all hours as is normal for resorts but abnormal for a rural community.
- (8). Loss of privacy by adjacent property owners to viewers from upper levels of the condo. (8) Loss of
- Odors from concentration) Odors and noises from the STP. autos and other motored vehicles. 6)
- (10) Constant subjection to artificial lights from condos and recreation, parking areas at night.
- Blockage of tradewinds to adjoining property owners.
- Blockage of sunlight to adjoining property owners. (12)
- Decrease in "value" of property as seen by residents who prefer the present life style.
- seen as a threat to (14) Increase in property taxes which is sethose who are on fixed incomes in the area.

PAGE 18

7. Alternatives to the Proposed Action

In 1977 the Developer's permits were revoked. In 1978 the City Council rescinded its resolution regarding approval of this development. At that time the Developer, Mr. Walter Zane appeared before the Punaluu Community Association to share his thoughts on the project. He requested that the community think about supporting the purchase of his property for public use as he would not be considering the construction of another highrise. Ideas offered at that meeting included possible well planned, low rise cluster homes to meet needs for affordable housing in the area.

DLU - 4/2/81 page 6

PAGE 19

8. (1) Land. A seven-story building for resort use will have a long-term commitment to urban use and a long term affect on the use of the surrounding lands. Agriculture uses are usually lost to pressures created by urban uses. These uses (resort vs. agriculture) are incompatible.

(4) Open Space value of the project site. Visual plane will be interrupted from all view points.

ENVIRONMENTAL COMMUNICATIONS INC.

April 21, 1981

F J ROBRIGUEZ, PRESIDENT

Mr. Creighton U. Mattoon, President Punaluu Community Association

P.O. Box 239

Hauula, Hawail 96717

Dear Mr. Mattoon,

Draft Environmental Impact Statement for the Proposed Punaluu Shores Project SUBJECT:

We have received and reviewed your letter dated April 2, 1981, on the abovementioned Draft EIS. Below, on an item by item basis, we have responded to each of your comment.

Comment:

Page 1

1. SUMMARY. Project Description: It should be emphasized that this is primarily a hotel rental project. Owners of each types of units use them personally only a few weeks out of each year. Owners seek central management of condos which are purchased for investment purposes. (Kuilina Estates - see Waikiki Realty Corp.; Pats at Punaluu - see Pats Enterprises).

Response: In response to this, the developer has indicated that the purchasers must comply with the present laws relating to their unit. There is little doubt that some owners will choose to "pool" their units for a hotel rental project. This is a legitimate use and will be noted in the Final EIS.

Comment:

Page 2 (3) Population: Neighborhood Board #28 figures set population of Punaluu (Kahana Bay to Sacred Falls Rd.) at under 1200 persons. The increase of 306 transfent persons is 25% of the population, a major impact. Response: Does this include the de facto population of visitors at Pat's at Punaluu and Hanohano rental units? The increase of 306 individuals, when the de facto population is used is likely to be much less that 25 percent of the de facto population of Punaluu. In the case of the Draft EIS, the North Shore population was utilized because of the availability of official data from the U.S. Census Bureau.

1152 BISHOP BUILDING. SUITE 407. P. O. BOX 538 \star HONDLULU HAWAII 96809 \star YELEPHONE 1808J 521-6391

Punaluu Community Association Apr 11 21, 1981

Comment:

- The SMA Boundary Line includes the entire project 2. PROJECT DESCRIPTION
paragraph 2 - The SMA Bo
(TMX 5 3 05; 2, 38). Response: A check with the Department of Land Utilization's maps showing the SMA indicates that the site is entirely in the SMA. This information will be corrected in the Final RIS.

Comment:

2.1 Statement of Objectives. Benefit is shown for future occupants of site but no benefits are shown to existing community. A project of this type "seeking a quiet rural setting" is an obviously self defeating venture. This type of development will destroy the "quiet rural setting" it purports to seek.

need not "destroy" the present rural setting. In many cases, the visitors will be sightseeing on other parts of the island or may be resting in their hotel unit or along the beach. Response: Benefits will accrue to the community in terms of additional sales to visitors. The addition of 306 visitors be conspicuous or deleterious to the existing community or Subsequently, the activities of the visitors should not

Comment:

the units will not have kitchens. Original plans included area for food service/restaurant. It appears food requirements should be acknowledged and addressed here. Original plans proposed 8 to 10 foot high walls around mauka and northern boundaries. More information is required to properly judge the impact these walls may have It is noted that more than half of 2.2 Technical Characteristics. on the adjoining properties.

Response: At this time no food service area or restaurant is proposed; depending on the demand a small food service area may be included for the residents and hotel guests. No walls are included in the present plans. Should walls be constructed, their height will be consistent with the Comprehensive Zoning Code

Comment:

residents of this rural community and transfent hotel users are The social differences between Social Characteristics, Page 4

Punaluu Community Association April 21, 1981

structure is to the agricultural/rural setting. It is incredulous as dissimilar and impacting as the proposed towering urban use that it would be difficult to predict.

social interaction between visitors and residents cannot be predicted. vidual to create social confilct, and the action of one individual is not predictable. This is the reason why it was stated that Response: Dissimilarity does not necessarily result in social conflicts. Social actions are based on how individuals and/or groups react to each other. Thus, it would take only one indi-

Comment:

2.5 Environmental Characteristics.

(a) The area behind subject site includes former sugar cane lands as well as agriculture lots that have residences on them. Addi-tionally, there are homes on residential land directly back of the Response: Based on information from the developer and a site visit, no homes were found "directly back of the site". There are homes several hundred feet mauka of the site; however, these appear to be obscured by the dense vegetation between the site and the homes.

Comment:

Page 5

2.6 Public Utilities & Facilities
(b) Sever treatment plant. It should be noted that no public waste water treatment plant has been projected for this area. It should be noted that comments received from the Civil Defense Dept. recommended the waste water facility be placed 1,800 feet mauks of the proposed site (Report to DLU 1973).

for elevating the site of the proposed STP to prevent flooding.
Additionally, the sewage treatment plant consultant has indicated to us that temporary fuundation of the STP caused by tsunami or stormwater will not cause the STP to malfunction which was the concern of Civil Defense. Response: The developer was aware that no immediate plans for a public wastewater treatment plant for the area existed. This, in fact, was one of the reasons why he is proposing the private STP. The Final BIS will note that no public wastewater treatment plant is proposed for the area. The Civil Defense Department recommendation was based on the impact of flooding on the proposed STP. Grading plans call

Punaluu Community Association April 21, 1981 Page 4

mment;

(c) Drainage. The EIS has not properly addressed the problem of surface runoff. Past records will show grave flooding of Punaluu Valley Road, the project site and the surrounding area (DLNK MAP, FP-20 Flood Hazard Info., 11/73). Detailed plans should be available regarding direction of runoff flow. A clarification of the plan se stated on page 5 of your report is requested. How is it proposed that the waters directed to the culvert will discharge into Punaluu Stream? The culvert, when open discharges onto Punaluu Beach.

Response: The Drainage Study prepared by R. M. Towill Corp. will be included in the appendices of the Final EIS. This Study will provide the detailed information requested. Britely, the Study states:

"The lot will be filled to elevation 9.5 feet for both the sewage treatment plant and the apartment area. The hotel building will have a first floor elevation of 10.0 feet. The site grading was designed to drain as much of the ounsite storm runoff to the existing ditch along the southern boundary to reduce flooding that exists in the low-lying area to the west of the property. The existing ditch (south boundary) will be cleared and should aid in relieving the existing flooding in the low-lying area."

"The onsite drainage improvements being proposed are a grass swale to drain the western area of the site and a concrete channel section to drain the northeast part of the site."

"The proposed grading and drainage plan shown in Figure 3 is necessary to keep the apartment-hotel complex and sludge treatment plant from being innudated during large storms. By directing the storm water failing on the project property to the highway culvert and cleaning the existing ditch leading to the culvert, a beneficial, rather than detrimental, effect is anticipated for the surrounding low-lying area."

The final receiving waters for atorawater runoff will be the coastal area along Punaluu Beach.

Comment:

age 6

(I) Highway. The project is on a curve in the highway with poor visibility. Accidents recorded at this area are numerous and a double no-pass line exists the full length of the site.

Response: The proposed hotel building is set back over 65 feet from the present highway; subsequently, the driver's visibility along the highway should not be affected. Accidents found in

Punaluu Community Association April 21, 1981

Page 5

this area are within the average found along the North Shore area. A double no-pass line should increase driver precaution and decrease accidents in this area.

Comment:

Page 7

A summary of DLU agency reports and public information meeting records should be included here. Such responses as follow should be noted: SOIL CONSERVATION DEPT.: "The water table underlies the property at near sea level (approximately 3 to 6 ft.). It appears that there could be seepage of effluent to the beach when the system is in continuous use, because of rapid permeability and proximity to the beach." BOARD OF WATER SUPPLY: "There are maps that show where the water should run but cannot give a positive guarantee. We are not sure whether the treatment and underground passage of effluent filters out all viruses." This can pose a threat to marine life and restrict public use of swimming and fishing at this most popular beach fronting the proposed project.

Response: Enclosed are letters from the Board of Water Supply (dated March 19, 1981) and Bill's Crane Service, Inc. (the consultant for the sewage treatment plant). The letter from the Board of Water Supply (BMS) states:

"The proposed sewage treatment and disposal system is not anticipated to affect existing potable groundwater resources if the effluent is discharged by gravity flow into an injection well that is less than 30-feet deep. The plans for any injection well deeper than 30-feet or proposal to pump the effluent into the injection well must be submitted to us for review and approval. Date on water quality and boring logs should be included with the submittal."

The letter from Bill's Crane Service, Inc. states:

"I would like to emphasize that the treated effluent from this proposed development will be of far higher quality than the untreated sewage flowing into the ground from a typical cesspool serving a single family residence. Therefore, concern should be focused on the existing cesspools in the area that pose a greater threat to the health and environment of the community."

The effluent from the proposed STP must be monitored and tested so that it attains the water quality established by Chapter 38, public Realth Regulations. If the effluent is tested and does not meet the standards set

Punaluu Community Association April 21, 1981 by Chapter 38, the Department of Health will not issue a certificate to operate the STP.

pools) such a study would appear to be impractical and unnecessary. Also, in 1976, Cordon Bugan, Ph.D., prepared a study of water quality impact on a proposed residential project in the Punaluu area. In regards to the affect of effluent on the re-Information on the coastal water quality to establish baseline sevage treatment provided (in comparison to the adjacent cesssuming. Given the size of the project and the higher level of information would prove to be extremely costly and time-concelving water, Dugan stated:

the soil zone, is nearly impossible to ascertain with a high degree of confidence, insanuch as the following factors are not accurately known: the length and direction of the subsurface flow path; the type of substratum the effluent is flowing through and what effect it has on the constituent contained in the effluent; the dilution factor, both in the subsurface and the fronting ocean; "The affect that the effluent from private sewage disposal sysand the dispersion patterns of coastal waters.

for the Punsluu Beach Cluster Development, Punsluu, Koolauloa, Oahu, Hawaii," prepared by Gordon L. Dugan, Ph.D., March 8, 1976.) Mousehold Sewage Treatment and Disposal Considerations

Page 12

the sewage treatment plant. It is proposed to be within 200 ft. of residences. Will elevation of site require retaining walls? Will Physical Impacts. More detailed information is required to assess the impact of sludge bed be offensive to nearby residences? Response: There are no plans nor an anticipated need for retaining valis for the STP. In regards to a possible odor problem from the STP or aludge bed, this matter was taken up by the Planning Commission, December 19, 1973. A portion of the transcript of the seeting is is quoted below, the speaker responding to the odor question is Dr. Nathan Burbank, of R. M. Towill Corporation:

extended aeration plant; that is, the sewage is held in the tank bacteria. The liquid portion is settled. The solids that re-main are returned for re-aeration in the activated sludge plant. "The STP for this particular installation is a design on the for 24 hours in the presence of oxygen and activated sludge

Punaluu Community Association April 21, 1981 Page 7

accumulation of biological organisms. This is part of the process. As they grow, they die and they must be removed from the process. They are removed in the aerobic digester. You notice in every case I mention this is aerobic, all in the presence of air and As sewage is fed to such a plant, there always comes about an oxygen. The whole intention of this process is that it be as odor free as possible. In a true aerobic process, the odor certainly is not objectionable and often not noticeable.

tank for aerated digestion for a period of about five days. It won't say every bit of it, is converted to forms that are considered to be odorless..." is during this period that much of the organic matter, and I The bacteria freed for this process is held in this aeration

(b) It is expected that the residences on the Kahuku side and mauka of the proposed project will experience loss of sunlight on their properties as well as blockage of tradewinds from the proposed project.

Response: The blockage of sunlight if it occurs at all, should occur only during mid-morning hours for a short period of time. The area is affected by land and sea circulation, that is, during the day the cool breeze from the ocean blows inland, cooling the land areas. Subsequently, the residences on the Kahnku side of the project would not be affected because the proposed building would not block the predominant breeze from the sea. Although some localized ground wind pattern may after around the proposed building, no alguificant or adverse wind conditions are expected to be altered.

Comment:

Page 13

the context of dollars. Present residents consider "value" in terms owners are on fixed incomes. Increased "value" is addressed within 5.2 Economic Impacts. Of great concern is the projection of higher taxes that will affect the surrounding residential and agriculture properties, some whose of life style which would be decreased by urban intrusions. Response: The increase in property taxes is predicated on proportion of taxes itself (to the value of the property), and the increase in the property value. The increase in the property's value depends on . the zoning, use, structures, capital improvements, inflation rate, value of similar property in the existing area, adjacent property uses, the adjacent properties and the taxes on these properties will increase with or without the implementation of the proposed project. on a variety of factors one of which includes adjacent property use and value. Subsequently, it is highly probable that the value of etc. In other words, the increase in property value is based

Punaluu Community Association April 21, 1981 Page 8

Comment:

by their own nature blend into a rural-type atmosphere. Vacationers do not have a committent to a community or to community needs. There is no time to develop "Interaction", only time enough to "get the most out of their vacation dollars". There appears to be no contribution that these visitors can make directly to the community, only to those to whom they pay their rental fees.

Response: This is an opinion which will be acknowledged in the

Comment:

Social Conflicts do exist but are presently at a minhum. It is important that this report should show the increase in police calls and actual numbers and types of crimes committed in the vicinity of the Pat's Condo and the Manohano Condo in Punaluu. Unless these figures are noted, in comparison to the surrounding community, the true picture of social impact on a rural community cannot be properly

Response: We have requested this information from the Police Department. If this information is made available to us, it will be included in the Final EIS.

Comment:

Page 14

5.4 Land Use impacts
Should this project be allowed it will discourage future agriculture use of the surrounding lands. Where urban development occurs such uses as pig farading, chicken raising, cattle grazing become a nuisance. Historically, urban use prevails. (Kuilina Condos are in constant conflict with farmers using organic fertilizers which attract flys.).

Response: While there has been conflicts and nuisances caused by urban/residential and agricultural uses, if the zoning allows such uses, there must be reasonable acceptance to various nuisances caused by these different activities. Urban use normally prevails because of the population density created by urbanization.

Comment:

5.5 Impact on Environmental Quality.
(a) Question: Where does effluent settle? (see comments to DLU from Soil Conservation Dept.) Question: Now effective are injection wells in areas where the water table is so close to the surface?

Punaluu Community Association April 21, 1981 Page 9 Original plans for this project defended the use of soakage pits to assure best control of effluent discharge. (see R. M. Towill Corprevised design report, 1973) Apparently injection wells have a history of failure (research Pat's and Hanohano for numbers of failures which include flooding of parking areas with effluent). This issue must be thoroughly addressed to assure CZM requirements are met. Is this the same STP originally proposed? They do not appear the same (Exhibit 2) as those in the 1973 drawings.

A more detailed presentation of the drainage plan should be presented. It does not appear possible that the culvert under Kamehameha Hwy, can carry the storm runoff to Punaluu Stream.

Response: The questions raised on effluent injection wells, etc., were responded to earlier in this letter. The STP is the same as was proposed and approved in 1976. The Drainage Study will be appended to the Final EIS document. Information on drainage was previously provided. The Drainage Study and plans have been accepted and approved by the Department of Public Works, City and County of Honolulu.

Comment:

(b) A rendering of the STP site and facility should be made available so judgement can be made regarding impact it will have on the surrounding area. If the site is to be raised by 10 feet, how much higher will the facility structure stand?

Response: The STF will be a low-rise structure and should not be higher than one-story. This will be equivalent to the height of a single-family, single-story residential structure.

ment:

(c) Passing automobiles cannot be compared to automobiles starting up and moving within the confines of a single parking lots. Adjoining property owners can look forward to 636 starts and stops daily with accompanying exhaust and noises. This is considered a maximum impact to them. Odors from the STP have not been addressed as Impacting on the air quality. (Ref. to Engineer's comments, Public Inf. Mrg., Zame Proj. 1974) Will the studge drying bed cause offensive odors? "It depends on who smells it. Some may not find it offensive." The site proposed for the STP is in close proximity to residences north, west and south.

Response: The noise should be distributed throughout the day and should not result in a significant impact to nearby residences. Hany adjacent residents would likely be at work when these automobiles leave and return to the hotel. Exhaust from these auto-

Punaluu Community Association April 21, 1981 mobiles will be diluted in the air and should not create odors unless the exhaust system in the vehicles are malfunctioning. Odor from the SIP and the gludge beds were addressed earlier.

(d) The "normal" home and recreational noises in a rural/sgriculture setting caunot be compared to the "normal" noises from a neighbor who has 636 cars starting and stopping in a day and 306 or more persons creating home and recreational noises. The impact of noise from this site will be of significant proportions.

This is addressed above. Response:

Comment:

have no relief from the lighting of the proposed project. Additional annoyance is the fact that privacy will be given up by the adjoining Of significant annoyance to the existing life style will be that of artificial lights. The adjoining residential and nearby lots will residences because of the open view the Condo will have over the lower buildings and private yards.

Further illumination would not only be costly but a waste of energy. Response: The lights in the parking area and around the building will be placed so that only the immediate area below it is lighted. other areas (urban and agricultural) on the taland where because The residents and visitors in the hotel will have a view of the yards and homes of the adjacent residences. This is not unlike of structural or natural elevation there is a view of other

Comment:

(e) Residents who now live manks (low coastal plain) of the proposed site object to the blocking of their view by the proposed condo. This report does not accurately describe residences directly manks of the site. Additionally, those residents located shove Cane Haul Road object to their view planes being threatened by the proposed project. The site is in the center of a curve of Punaluu Bay and will interrupt the visual planes from the highway at Punaluu Beach Park and from the opposite end at Haleaha Road. From almost any point mauka to makal or makai to mauka the visual plane will be interrupted by this project.

Response: It is felt that the EIS accurately indicates the location and present views of residences manks of the building. The EIS also states that the makal to manks view will be altered. The Final EIS

Punaluu Community Association April 21, 1981

will further state that the present makai views from residents living mauks of the site will include, after the building is constructed, Subsequently, there was available information which indicated the zoning for this land was established in 1966, prior to the construction of many of the single-family homes manks of the site. a portion of the building. It should be noted that the hotel potential of having a high-rise hotel on the site.

Comment:

- 5.7 Impact on Infrastructure & Support Services.

 (b) It appears imperative that all permits for construction of sewage treatment plant and site drainage plans must be reviewed by responsible agencies to satsify CZM requirements.

Response: This is a standard procedure not only for the SMA requirements but to satisfy the regulatory requirements for each agency.

Comment:

the local fire department have proper equipment to control highrise fires? (g) Does

Response: No. National concern over high-rise fires have initiated action to strengthen fire codes and safety practices in high-rise buildings. However, this is still in the study stage.

Comment:

Page 17

- Any Probable Adverse Environmental Effects Which Cannot Be Avoided
- (2) Increased traffic hazard created by slow-down and turning of 636 vehicular trips on a curve of poor visibility. The highway fronting the project is marked with double no-pass lines.

Response: These concerns were previously stated and responded to in this letter.

Comment:

(4) The view plane will be obstructed from mountain to shore, from shore to mountain, and from coastline to coastline.

Response: The extent to which the view plane is affected is stated in the Draft EIS.

Punaluu Community Association April 21, 1981 Page 12

Comment:

(6) The project has been proposed by the community since 1972 (see public hearings, 1972 to present). Community wishes to preserve low line, rural/agriculture setting.

Response: Opposition to the project from the community is noted in the Draft EIS.

Comment:

(7) Constant bombardment of urban noises at all hours as is normal for resorts but abnormal for a rural community.

Response: The noise from the hotel should not be "constant".
Noise exceeding the Comprehensive Zoning Code and the State's noise regulations (Community Noise Control for Oshu, Chapter 44-B) is illegal. Thus, should there be loud or continuous noise exceeding these set standards, the appropriate agencies (Department of Health or the Police Department) should be contacted to cite violators.

Comment:

(8) Loss of privacy by adjacent property owners to viewers from upper levels of the condo.

Response: This has been responded to earlier in this letter.

Omnent:

(9) Odors and noises from the STP. Odors from concentration of sutos and other motored vehicles.

Response: This was responded to earlier in this letter,

Comment:

(10) Constant subjection to artificial lights from condos and recrestion, parking areas at night.

Response: This was addressed earlier.

Comment:

(11) Blockage of tradewinds to adjoining property owners.

Response: This was addressed earlier.

Punaluu Community Association April 21, 1981 Page 13

Comment:

(12) Blockage of sunlight to adjoining property owners.

Response: This was addressed earlier.

ment:

(13) Decrease in "value" of property as seen by residents who prefer the present life style.

Response: This was addressed earlier.

Comment:

(14) Increase in property taxes which is seen as a threat to those who are fixed incomes in the area, Response: The matter of increases in property taxes was addreased previously in this letter.

Comment:

Page 18

7. Alternatives to the Proposed Action

In 1977 the Developer's permits were revoked. In 1978 the City Council rescinded its resolution regarding approval of this development. At that time the Boveloper, Mr. Waiter Zane appeared before the Punaluu Community Association to share his thoughts on the project. He requested that the community think about supporting the purchase of his property for public use as he not be considering the consistruction of another highrise. Ideas offered at that meeting included possible well planned, low rise cluster homes to meet needs for affordable housing in the area.

Response: The developer present plans are to pursue this project. At this time, the developer notes that over \$1 million has been spent on plans and studies on developing the proposed plan. Having spent this sum, he finds that he has "vested rights" in the property.

Comment:

Page 19

8. (1) Land. A seven-story building for resort use will have a long-term commitment to urban use and a long term affect on the use of the surrounding lands. Agriculture uses are usually lost to pressures created by urban uses. These uses (resort vs. agriculture) are incompatible.

Punaluu Community Association April 21, 1981 Page 14 Response: This opinion will be noted in the Final EIS.

Comment:

(4) Open Space value of the project site. Visual plane will be interrupted from all view points.

Response: The impact on the view plane has been addressed in the EIS.

Thank you for providing a thorough review and analysis of the Braft EIS document. We hope that our responses as well as the additional information to be included in the Pinal EIS will provide your organization with the material needed to more fully evaluate the potential impacts of this project.

Very truly yours.

Enclosures

cc: Department of Land Utilization
Environmental Quality Commission
James K. Tsugawa, AIA & Associates
Mr. Walter S. S. Zane

FJR: CKT: p1

CITY AND COUNTY OF HONOLULU

630 SOUTH KING STREET HOHOLULU: HAMAH 38813 9 18091 \$33:4411

MILKEN & ANDRESON



80/SMA-78(SM)

Apr11 6, 1981

Mr. Fred J. Rodriguez Environmental Communications, Inc. P.O. Box 536 Honolulu, Hawaii 96809

Dear Mr. Rodriguez:

Oraft Environmental Impact Statement (EIS)
Punaluu Shores Project
Punaluu, Koblauloa, Oahu, Hawaii
Tax Map Keys: 5-3-05: 2, 38

We have reviewed the above and have the following comments to offer:

Reference: Page 1.

Comment: The project description of "a 7-story, 2-wing building having 102 units," is misleading. What is being proposed is a hotel structure and should be so stated.

2. Reference: Page 3.

Comment: What was the total floor area of 80,844 square feet based on? The maximum floor area ratio for a zoning lot over 30,000 square feet is 1.4.

3. Reference: Section 2.2(b) Technical Characteristics, Page 3.

Comment: The Draft EIS mentions that the 54 lodging units in Wing B will be double-loaded. We assume that if these units are double-loaded, they will be air-conditioned. If this assumption is correct, has any consideration been given to single-loaded corridors which would enhance the use of the prevailing tradewinds? If not, then has the use of a waste heat recovery system (1.e., industrial heat pump) been considered to recover wasted heat from the central air conditioning system and applied to heat water?

Mr. fred J. Rodriguez Page 2 4. Reference: Page 4.

Comment: How was the requirement of 97 parking spaces derived? According to Section 21-7.7 of the Comprehensive Zoning code, at least 1.25 parking spaces per unit are required for hotel uses and dwelling units; and at least 0.75 space per unit are required for lodging units. The total required parking for this hotel would then be 101 rather than

Reference: Page 4.

'n

Comment: A "single 22-foot wide ingress/egress to Kamehameha Highway" is discussed; however, two ingress/ egress points are shown on Figure 2. Site Plan. Also, the one-site circulation is unclear and should be shown. Can a vehicle travel from one ingress/egress point to the other ingress/egress point on-site?

6. Reference: Page 4.

Comment: It is stated that the selling cost of the units would be commensurate with similar housing in the area. What is the selling cost of commensurate housing?

7. Reference: Page 11.

Comment: The proposed Development Plan for the Koolauloa District designates the project site for residential use. We are reviewing the Detailed Land Use Map (DLUM) designation with the Department of General Planning and may ask them to consider an amendment of the DLUM to what may be a more appropriate designation. Should the DLUM be amended, we intend to move toward a rezoning to the new designation.

8. Reference: Page 11.

Commment: The statement "Several national and local cases of such a Toss (e.g., down zoning) have resulted in fair monetary compensation to the owner/developer" should be supported with specific case citations, as well as a brief describition of the circumstances regarding the particular case. The project is not subject to Chapter 343, HRS, provisions. The EIS is a requirement of Ordinance No. 4529, as amended.

9. Reference: Page 14.

Comment: Why will storm runoff be discharged into Punaluu Stream, some 1,200 feet to the Kahana side of the project site, when there is a drainage swale (which is in much need of dredging and improvement) adjacent to the project site?

APR 6 1981

Mr. Fred J. Rodriguez Page 3

Page 15 and Appendix B. Reference: 10.

Comment: It is felt that a view-plane study from the Kahuku side and the Kahana side of the project site along Kamehamaha Highway, superimposed on photographs of those views is appropriate. Elevations of the building by itself do not show the visual environment in which it is proposed.

Also, the visual mass of the building is of concern, in relationship to its compatibility with its rural setting. Have other building alternatives been considered, e.g., breaking up the building into separate buildings? If so, these should be presented as alternatives to the proposed configuration, with justification as to why the current proposal was selected Reference: Appendix B, Elevations of the Proposed Punaluu Shores Building, Page A-7. Ξ

Comment: The elevation drawing labelled "East Elevation" shows the predominant material of the building's east face to be glass. As such, this will significantly add to use of overhangs can cut this heat gain by as much as 90%. interior room temperatures during the morning hours, and thus add to the air conditioning load for those units.

Page 20. Reference: 12.

Comment: Mave the recreational facilities been reviewed and coordinated with the Department of Parks and Recreation? Will what is being proposed meet Park Dedication requirements?

We hope these comments are useful in the compilation of the final EIS. If there are any questions, please contact Sampson Mar of our staff at 523-4077.

2 meur very truly yours,

しまれ

Director of Land Utilization MICHAEL M. MCELROY

XXXX S.

cc: DGP

ENVIRONMENTAL COMMUNICATIONS INC.

April 21, 1981

Mr. Michael M. McElroy, Director Department of Land Utilization, City and County of Honolulu Honolulu, Hawail 96813 650 South King Street

Dear Mr. McElroy,

SUBJECT: Draft Environmental Impact Statement for the Proposed Punalum Shores Project

We have received and reviewed your letter of April 6, 1981, on the above-mentioned Draft EIS. In response to your comments, we provided the following item by item discussion.

Item 1.

The "building" will be referred to as a "hotel," in the Final EIS.

Item 2.

The total floor area of 80,844 square feet is based on the H-1 zoned property of 57,746 square feet.

Item 3.

The double-loaded Wing B will not be air-conditioned. Adequate ventila-tion is expected from both the tradewinds and the land-sea breezes.

Item 4.

The information on page 4 was incorrect; a total of 101 parking spaces are required; 106 parking spaces will be provided. This information will be corrected in the Finsl EIS and included in the Site Plan.

tem 5.

there would not be circulation between the two ingress/egress points. There are two ingress/egress points. This will be corrected in the Final EIS. The configuration of the parking area is based on each ingress/egress serving about half the parking area. Subsequently,

Department of Land Utilization Abril 21, 1981 Page 2

Item 6.

Discussions with the developer indicate that at this time a price has not been set for the units. The developer's sales price will be determined after all the expenses are added, and will depend on the cost of comparable units on the market at the time of completion.

Item 7.

This information on the possibility of rezoning will be included in the Final RIS.

Item 8.

The immediate case that would be similar is the property in Mokuleia where the Council provided about \$350,000 for the downconing of the property. Other cases (on a national level) will also be cited. In the case of the Mokuleia lands, the owners showed that they had "vested rights" in the apartment zoned property. It should be noted that the developer has expended \$1 million for plans and studies to implement the hotel project since his purchase of the property.

Item 9.

The project plane call for the use of a grass swale (to be improved by the developer) as well as the discharge of runoff into Punaluu Stream. This will be clarified in the Final EIS.

Item 10.

A study of the view plane based on photographs was discussed with the architectural consultant. The reasons for not including this visual sid include the expense and time involved and the belief that the visual would not differ from the impact as <u>stated</u> in the EIS; that is, the mauka-makai views will be altered due to the hotel's height and

The architectural consultant has indicated that the proposed building was designed to be economical (in construction and maintenance), efficient, and the exterior design will be assthetically plessing.

C# #7.0

The architect has indicated that the east elevation drawing may be misleading. Based on his experience as an architect, no unusual amounts of glass will be used for the proposed building.

Department of Land Utilization April 21, 1981 Page 3

Item 12.

At this time the developer intends to meet the Park Dedication requirements by providing some on-site recreational spaces and by contributing monies toward this requirement. Further details and agreements will be worked out with the Department of Parks and Recreation.

For your convenience we have included a copy of the letters indicating where corrections to the Final EIS were made based on the consents received. Thank you for your review and comments.

Crow) t

Enclosures

cc: Environmental Quality Commission James K. Tsugawa, AIA & Associates Walter S. S. Zane

14. SUMMARY OF UNRESOLVED ISSUES

At this time, there are no known unresolved issues.

The inconsistency with the <u>General Plan</u> is noted in the text. This is not an unresolved issue because the project is consistent with the zoning of the parcel. The unresolved issue lies in the City's decision to place the zoning in line with the <u>General Plan</u>. This is a matter which would apply to other properties as well as this project site. Subsequently, it is not a "problem" which can be resolved by the proposed project.

Also, the local opposition to the project is an acknowledged condition. This is not an unresolved problem.

15. LIST OF NECESSARY APPROVALS

The following approvals and permits are required for the proposed project:

Approval/Permit	Approving Agency	Status
Environmental Impact Statement (Acceptance)	Department of Land Utilization	· In Process
Special Management Area Permit (Ordinance 4529)	City Council	To be filed after EIS Acceptance
Conditional Use Permit (CUP)	Department of Land Utilization	To be filed SMA Permit
Grading Permit	Department of Public Works	To be filed after CUP
Filing of Sewage Treatment Plant Manual (Chapter 38)	Department of Health	To be filed after CUP
Building Permits	Building Department	To be filed after CUP

REFERENCES

- 1. Aotani and Hartwell Associates, Inc., Honolulu, Hawaii, State

 <u>Comprehensive Outdoor Recreation Plan Technical Report</u>, December,

 1975.
- 2. Board of Water Supply, City and County of Honolulu, 2020 Plan, February, 1971.
- 3. Clark, John R. K., The Beaches of O'ahu, 1977.
- 4. Department of Anthropology, Department of Education, Bernice P. Bishop Museum, compiled by Elspeth P. Sterling and Catherine C. Summers, Sites of Oahu, 1978.
- 5. Department of Geolography, University of Hawaii, Atlas of Hawaii, 1973.
- 6. Department of Land Utilization, City and County of Honolulu, "Report on Request for a Conditional Use Permit for Off-Street Parking Uses in Adjoining District in Punaluu, Tax Map Key 5-3-05:2 and 38 by W & C, Ltd.," dated February 26, 1975.
- 7. Department of Parks and Recreation, City and County of Honolulu, Index of Oahu's Parks and Facilities, 1975.
- 8. Dugan, Gordon L., Household Sewage Treatment and Disposal Considerations for Punaluu Beach Cluster Development, March, 1976.
- 9. Environmental Communications, Inc., Environmental Assessment for the Punaluu Beach Cluster Development, Punaluu, Koolauloa District, Oahu, April, 1976.
- 10. Geolabs-Hawaii, Geologic Reconnaissance Proposed Residential Development Punaluu, Koolauloa, Oahu, Hawaii, January 30, 1976.
- 11. Harding-Lawson Associates, Foundation Investigation Punaluu Shores
 Hotel Apartment Building, Punaluu, Oahu, Hawaii H-LA Job No.
 5646,001.06, July 25, 1975.
- 12. Haselwood, E. L. and Motter, G. G., editors, <u>Handbook of Hawaiian</u> Weeds, June, 1976.
- 13. Merlin, Mark David, <u>Hawaiian Coastal Plants and Scenic Shorelines</u>, 1977.
- 14. Neal, Marie C., In Gardens of Hawaii, 1965.
- 15. Water Resources Research Center, University of Hawaii, Honolulu, Hawaii, Estuarine Pollution in the State of Hawaii, Volume 1: Statewide Study, March, 1970.
- 16. Personal Communication, Department of Transportation, relating to traffic at Punaluu, July, 1980.

LIST OF EXHIBITS

<u>Exhibit</u>		Page
Exhibit l	Description of the Sewage Treatment Plant	E-1
Exhibit 2	Letters Relating to Department of Health Approval of Sewage Treatment Plant	E-4
Exhibit 3	Letters Relating to Conceptual Approval of Driveway from Kamehameha Highway	E-10
Exhibit 4	Letters Relating to Drainage Plan Approval	E-12
Exhibit 5	Letter of March 5, 1974 from Department of Land Utilization to Members of the City Council	E-14
Exhibit 6	Portions of Transcript of Planning Commission Meetings of December 19, 1973 and January 9, 1974 relating to Drainage and the STP	E-18

DESCRIPTION OF THE SEWAGE TREATMENT PLANT PUNALUU SHORES PROJECT

The sewage treatment system for the Punaluu Shores Project is based on the extended aeration method of sewage treatment. This type of process, the decomposition of sewage by bacteria and other microorganisms in the presence of oxygen or air, is one of the most efficient types of sewage treatment.

The extended aeration system makes use of biological processes to remove the organic matter from sewage. The process consists of intimately mixing influent with the activated sludge previously developed in the process, and aerating this mixture for 24 hours. This maintains bacteria and protozoa in contact with the organic matter in the waste in an aerobic environment.

The extended aeration system differs from other aerobic systems, that is, the operation periods are much greater (24 hours versus 8 hours or less). When the mass of activated sludge is mixed with the influent, most of the BOD, is adsorbed by the sludge and stored until it can be synthesized into additional biological forms. The adsorption time is quite short, 20 minutes to an hour. However, the synthesis of the adsorbed material into living organisms requires several hours and can only be carried out in the presence of a sufficient supply of dissolved oxygen. The rate of biological growth remains high until the organisms exhaust their food supply. With a decrease in food supply, the microorganisms enter the declining growth phase and the rate of growth is in proportion to the available food supply. Because of the extended detention, sufficient food is soon unavailable and the microorganisms pass from the declining growth phase to the endogenous growth phase and the bacteria must then draw upon their own food reserve to survive. Some self-destruction of organisms then takes place, resulting in a negative growth phase and therefore a minimum of sludge production.

The process design of the sewage treatment system encompasses the following: screening, sewage pumping, preliminary settling, extended aeration treatment, chlorination and disposal.

The sewage enters the lift station through an 8-inch pipe and falls through a bar screen basket which traps large undigestible solids. The sewage then flows through a bar screen gate which is a back-up system for the basket.

The sewage is then pumped by two submersible pumps to a trash and grease tank at an elevation that assures gravity flow through the remainder of the system. This tank provides a quiet zone with low velocities and adequate detention to allow settling of coarse and heavy solids. Also, grease and other floatable materials will be trapped at the tank surface. This process detains these materials until they break down into finer particles and again enter suspension or are removed from the tank during periodic maintenance.

The sewage then enters the aeration chamber and, near its point of entry, mixes with activated sludge. This aeration chamber is a horizontal, circular tank with air diffusion assemblies spaced evenly along the length of the tank near the bottom.

Each diffuser assembly injects air under pressure and at high velocities, in the form of millions of tiny bubbles, into the sewage. This accomplishes two things: it creates a spiral rolling action along the length of the tank which keeps solid material in suspension, and the large number of air bubbles allows maximum oxygen transfer, enabling microorganisms to survive and reproduce.

The organic materials present in the incoming sewage are broken down by the microorganisms, through digestion, and the obtained nutrients are used as their food supply. The food concentration decreases along the tank length, with the lowest concentration at the outlet end of the tank. This results in a minimum of excess sludge production by treatment facilities using the extended aeration system.

Following aeration, the aerated mixture flows into the clarifier which provides a quiescent zone with extremely low velocities so the activated sludge may separate from the aerated mixture. The sludge settles to the bottom of the clarifier, taking with it the organic matter and suspended solids present. Relatively clear and practically, though not completely, pure water flows over a vertical metal plate (weir) and out of the clarifier to the next stage of treatment.

The settled sludge or bacteria is then returned to the aeration tank by the air lift sludge return system to decompose more incoming sewage. This air lift system consists of a large diameter pipe extending from above the settling tank down to the cone-shaped bottom of the tank. An air lift type skimmer operated on the same principle (air is injected near the bottom of this pipe and as it rises sludge is drawn into the pipe and lifted to the top and into a horizontal pipe back to the beginning of the aeration tank) is installed in the clarifier so that floating solids can be removed and discharged back into the aeration tank.

The treated liquid (effluent) discharged from the clarifier then passes through chlorination facilities. This is done to kill the disease carrying (pathogenic) bacteria which might be in the effluent. The treated effluent passes into the chlorine contact tank where chlorine solution, pumped by the chlorinator pump from a solution tank, is allowed to mix with the effluent for a minimum of 15 minutes and then pass out of the tank to the disposal system which injects, by gravity, the effluent into a subterranean drainage layer.

Sludge aeration facilities are also provided. This consists of modification of the sludge return system to allow a portion of the activated sludge to be diverted to a sludge aeration tank. These facilities are used when the amount of sludge in the plant becomes so great that it cannot be efficiently settled out and returned to the aeration tank.

The treatment works must be operated and maintained in accordance with the requirements of an operation and maintenance manual approved by the Department of Health. For the permit to remain in effect, certain subsurface disposal and effluent quality requirements must be met. Failure to meet these requirements can lead to the denial, suspension or revocation of the permit to operate.

The regulations clearly place the burden of operation and maintaining the system on the owner. The system has a standby power source, measures to control access and a certification by the owner that it shall be operated and maintained in accordance with all provisions of the maintenance manual. Soon a law will be enacted to require the certification of all operators of treatment plants. Thus the problems caused by lack of proper maintenance will become a thing of the past.

About the only other major cause for concern would be the failure of the discharge wells. There are two wells on the project and either one of them should handle the effluent disposal for a sufficient time to recover percolation in the clogged well and/or install a new one. Discharge of solids to the injection (discharge) wells should be negligible because of protection by weirs built into the system.

EXHIBIT 2

LETTERS RELATING TO DEPARTMENT OF HEALTH APPROVAL OF SEWAGE TREATMENT PLANT - PUNALUU SHORES PROJECT

June 13, 1980

Mr. Harold Yee, Env. Engineer STATE OF HAWAII Department of Health Pollution Technical Review Branch 645 Halekauwila Street, 3rd Floor Honolulu, Hawaii 96813

Subject: "PUNALUU SHORES"

Wastewater Treatment Plant Approval

T.M.K.: 5-3-5: 38 & 2

Dear Mr. Yee:

This is an inquiry into the status of the subject project's wastewater treatment plant approval, which was given by your department in 1975. The developer of the project has advised us that he is finalizing all requirements and is ready to proceed. He is in the process of seeking a Special Management Area Permit as required by the Shoreline Protection Ordinance No. 4529.

There are: a) no changes in design flow, b) no changes in treatment unit size/models, c) no changes in treatment works locations, d) no changes in disposal methods or locations, e) no changes in building locations, f) no changes in the types of flow generation from the building, and g) no changes in engineer or owner of the development.

Are we correct in understanding that the prior approvals given still remain in effect? Please advise.

Sincerely,

JAMES K. TSUGAWA AIA & ASSOCIATES

James K. Tsugawa

JKT:so

GEORGE R. ARIYOSHI



STATE OF HAWAII

P. O. BOX 3378 HONOLULU, HAWAII 96801

July 1, 1980

GEORGE A. L. YUEN DIRECTOR OF HEALTH

JOHN F. CHALMERS, M.D. DEPLITY DIRECTOR OF HEALTH

JAMES S. KUMAGAI, PH.D., P.E. DEPUTY DIRECTOR OF HEALTH

HENRY N. THOMPSON, M.A. DEPUTY DIRECTOR OF HEALTH

TADAO BEPPU

in reply, please refer to: File: EPHSD-PTR

James K. Tsugawa AIA and Associates Kawaihao Plaza, PH 609 567 S. King Street Honolulu, HI 96813

Dear Mr. Tsugawa:

Mr. James Tsugawa

Subject:

Punaluu Shores

Private Wastewater Treatment Works

TMK: 5-3-5: 38 and 2

We have received your letter of June 13, 1980. A review of our files indicates that on November 28, 1975 the Department approved STP plans for the subject development in accordance with Section 3.B. of Chapter 38 in effect at that time. Your statement is correct that our previous plans approval is valid providing among other things that no changes have been made to the treatment works, the building it serves or owners and developers of the project.

On August 6, 1979, amendments to Chapter 38 became effective. One of the provisions of the amended regulations was that all treatment works must have a permit to operate. Because the project is considered an existing treatment works, a completed application for a permit to operate was to be submitted to the Department no later than February 6, 1980. Our records indicate that we have not received such an application. Therefore, please provide this office with the current address of the owner(s)/developer(s) such that an application form can be mailed to them.

Due to the time between the current date and approval of plans for the STP and the fact that our regulations have been significantly amended, we recommend that the owner/developer consider complying with the amended provision of Chapter 38.

Should you have any questions, please feel free to contact Harold Yee of the Pollution Technical Review Branch at telephone 548-6410.

Sincerely


SHINJI SONEDA, CHIEF

Environmental Protection and Health Services Division

HKY/mt

cc: Ms. Lori Chee, DLU
Supervisor, NPDES Permit Section

E-5



Billi Crane Service, Inc.

P. O. BOX 837 KANEOHE, HAWAII 96744

PHONE 261-1938 262-9744

23 February 1981

Mr. Fred J. Rodriguez Environmental Communications, Inc. P. C. Box 536 Honolulu, HI 96809

RE: Environmental Impact Statement Punaluu Shores

Dear Mr. Rodriguez:

We will address each item separately as denoted below:

- A. City and County of Honolulu letter dated 15 January 1981
 - 1. We concur.
 - 2. We concur.
 - System proposed is a permanent facility.
 - 4. When necessary, a private pumping firm will be hired to handle the sludge and dispose of it at a City and County facility designated for this purpose and/or in a manner by which it is presently being accepted by the City and County for systems in the area.
 - A certified operator will be employed to operate the facility.
- B. Your letter to Walter S. S. Zane dated 28 January 1981 (1) Sludge handling facility and effluent disposal plans see #4 above. Our system, if operated and maintained properly, will produce effluent to meet the Department of Health requirements.
- C. State of Hawaii letter dated 23 January 1981 Conclusion - paragraph 2 - This does not apply to this project. See copy of letter from Dr. James S. Kumagai dated 8 August 1979.

Sincerely, BILL'S CRANE SERVICE, INC.

Bob Resi

B. N. Hanna, President

BNH/slm

ZANE

February 12, 1981

State of Hawaii Department of Health P.O. Box 3378 Honolulu, Hawaii 96801

Attention: Mr. Melvin K. Koizumi

Deputy Director for Environmental Health

Subject: Treatment plant for Punaluu

Shores project: (Communication

of January 23, 1981)

Dear Gentlemen:

Plans were forwarded to your department with an explanation that there were no changes to the approved building and development plans wherein a building permit was granted for said project on November 26, 1975.

Regarding the 12 months lapse factor (attached please note communication from Dr. James Kumagai, ph.D.)

Regarding permit operation application: the address and name of the owner is: Walter S. S. Zane, dba (W & C, Ltd.), address: 1000 Bishop Street, Suite 806, Honolulu, Hawaii 96813.

Sludge handling facility and effluent disposal plans.

A private pumping firm will be contracted to desludge the system plus the disposal of said sludge.

Financial scheme to support the operation of the facility. This will be accomplished through the maintenance funds allocated by the Association of Apartment owners. (This project will be sold as a condominium).

State of Hawaii Department of Health Page -2-February 12, 1981

I appreciate the opportunity to answer your concerns on said sewer plant.

Sincerely yours,

S. S. Zane Walter Owner

WSSZ:jh Enclosures

GEOMGE R ARIYOSHI



STATE OF HAWAII DEPARTMENT OF HEALTH

P.O. BOX 3378 HONOLULU, HAWAII 96801

NJ3 8

GEORGE A. L. YUEN

VERNE C. WALTE, M.O. DEPUTY DIRECTOR OF HEALTH

HENRY N. THOMPSON, M.A. DEPUTY DIRECTOR OF HEALTH

JAMES S. KUMAGAI, PH.O., P.E.

TADAO BEPPU DEPUTY DIRECTOR OF HEALTH

in reply, please refer to:

Mr. Bill Hanna Bill's Crane Services, Inc. P.O. Box 837 Kaneohe, HI 96744

Dear Mr. Hanna:

Subject: Chapter 38, Section 3.9

In response to your letter of July 27, 1979, it is our determination that Section 3.9 of the amended regulations will only be applicable to treatment works which are approved under the provisions to the amended regulations.

Treatment works plans and specifications that have been approved by the Department pursuant to Section 3.B. of the existing Chapter 38 will continue to be honored even though twelve (12) or more months elapse between the date of the plans and specifications and issuance of a county building permit. However, a specific development needing Department approved plans and specifications for will be subjected to the amended provisions of Chapter 38. Changes to approved plans and specifications that needs Department approval include but are not limited to (a) changes in design flow, (b) changes in treatment unit size/models, (c) changes in treatment works locations, (d) changes in disposal methods or locations, (e) changes in building locations, (f) changes in the types of flow generation from the building and (g) changes in engineers and owners of the development.

In addition to the above, please be informed that prior to operation of a treatment works, the owner must obtain a permit to operate pursuant to Section 7 of the amended regulations.

Should you have any questions, please call the Pollution Technical Review Branch.

Sincerely,

JAMES S. KUMAGAI, PH.D Deputy Director for

Environmental Health

Receive [

5 1979

HKY/mt

cc: Mr. Laurence Lau, DAG

RELATING TO HIGHWAY SYSTEM

HOOMER AP 400H



STATE OF HAWAII

DEPARTMENT OF TRANSPORTATION

869 PUNCHBOWL STREET HONOLULU HAWAII 96813

February 26, 1980

RYOKICHI HIGASHIONNA PHIS SINESION

DEPUTY DIRECTORE

JAMES R CARRAS
JAMES B McCORMICK
DOUGLAS S SAKAMOTO
JACK K SUWA

IN REPLY REFER TO

HWY-CM 2.55749

Mr. James K. Tsugawa
James K. Tsugawa AIA & Associates
Kawaiahao Plaza
567 South King Street, Suite 310
Honolulu, Hawaii 96813

Dear Mr. Tsugawa:

Punaluu Shores, TMK 5-3-05:38 & 2, Kamehameha Highway, ID No. 0-80-6

We are enclosing the plans received with your letter of February 5, 1980. The following are our comments and recommendation:

- 1. Insert the "Notes for Construction Within State Right-of-Way" on the plans;
- 2. Revise the driveway layouts and details as shown in red;
- 3. The approximate location of existing utility lines (shown in red) should be indicated on the plans;
- 4. The plans should include the information contained in Item IV of the enclosed "Procedure for Securing Approval of Permit Construction Plans" dated April 1, 1979;
 - 5. Submit utility plans; and
 - 6. Incorporate a traffic control plan within the plans.

Please submit two copies of the revised plans for our review and approval.

Very truly yours,

/T. HARANO

Highways Division

Enclosures

GEÖRGE R ARIYOSHI



STATE OF HAWAII DEPARTMENT OF TRANSPORTATION

869 PUNCHBOWL STREET HONOLULU, HAWAII 96813

April 23, 1980

RYOKICHI HIGASHIONNA, PH.D. DIRECTOR

DEPUTY DIRECTORS

JAMES R. CARRAS

JAMES B. McCORMICK

JACK K. SUWA JONATHAN K. SHIMADA, PM.D.

IN REPLY REFER TO

HWY-CM 2.56730

Mr. James K. Tsugawa James K. Tsugawa AIA & Associates Kawaiahao Plaza 567 South King Street, Suite 310 Honolulu, Hawaii 96813

Dear Mr. Tsugawa:

Punaluu Shores, TMK 5-3-05:38 & 2, Kamehameha Highway, ID No. 0-80-6

We are enclosing the plans received with your letter of April 10, 1980.

The only comment we have is that the existing 4'x6' box culvert (shown in red) should be indicated on the plans.

Please submit two copies of the detailed construction plans, including the grading plans, for our review and approval, when they become available.

Very truly yours,

T. HARANO

Highways Division

Enclosure

CITY AND COUNTY OF HONOLULU "

RECEIVED

RELATING TO DRAINAGE PLAN APPROYAL

TRANK F. FASI Mator

1973 110V 7 PM 12 38

PAUL DEVENS Sanasing Director

TO THE DEPT OF LAND UTILIZATION

C&CHONOLULU



HONOLULU, HAWAII 98613

ROWAND Y. HIMAYA DIRECTOR AND CHIEF ENGINEES

RATU HAVASHIDA
DEPUTY DIRECTOR AND
DEPUTY CHIEF ENGINEES
EC 73-1507

November 5, 1973

TO

MR. GEORGE MORIGUCHI, DIRECTOR DEPARTMENT OF LAND UTILIZATION

FROM

EDWARD Y. HIRATA, DIRECTOR AND CHIEF ENGINEER

DEPARTMENT OF PUBLIC WORKS

SUBJECT:

CONDITIONAL USE PERMIT (72/CUP-21)

TAX MAP KEY: 5-3-05: 38 APPLICANT: W & C LTD.

This supplements our earlier comments of July 23, 1973 (EC 73-1022) on this CUP.

The drainage study by R. M. Towill Corporation has been reviewed and is acceptable.

We concur with the report conclusion that filling of the proposed site will not measurably or adversely affect surrounding properties in the flood plain. The increase of flood elevation of less than 1/4 inch is considered to be insignificant.

Minor surface drainage problems resulting from the construction of the retaining wall along the Kahuku boundary can be evaluated and resolved with the final grading plan.

C EDWARD Y. HIRATA Director and Chief Engineer

garanta katalan katala

CITY AND COUNTY OF HONOLULU

650 SOUTH KING STREET HONOLULU, HAWAII 96813





WALLACE MIVAHIRA DIRECTOR AND CHIEF ENGINCES 001-14-0154

February 27, 1980

Mr. James K. Tsugawa James K. Tsugawa AIA & Associates Suite 310 567 South King Street Honolulu, Hawaii 96813 REGEIMEN

JAMES K. TSUGAWA, ALA L.

Dear Mr. Tsugawa:

Subject: Your Transmittal of February 5,

1980 Relating to Punaluu Shores

TMK: 5-3-05: 2 & 38

We have the following comments concerning the above proposed development located in a Special Management Area.

Drainage:

The proposed development is located in a Federal Insurance Administration Tsunami Hazard Area. Although we have no specific requirements, we recommend that you contact the FIA and the Building Department for any requirements they may have.

Refuse Collection:

Since private refuse collection will probably be used for this hotel development, we have no comment regarding refuse collection.

Sanitary:

Municipal sewers are not available.

Very truly yours,

WALLACE MIYAHIRA

Director and Chief Engineer

629 POHINKAINA STREET. HONOLULU, HAWAII VAAIS

RANK F. FASI Mayor

PAUL DEVENS MANAGING DIRECTOR



March 5, 1974

WILLIAM NANKET DEPUT CONDLUCTOR NANKET OFFUT CONDLUCTO

Honorable George M. Koga, Chairman and Members of the City Council City and County of Honolulu Honolulu, Hawaii

Gentlemen:

Punaluu Conditional Use Permit (D-79) Applicant: W & C, Ltd. Tax Map Key: 5-3-05: 38

This is in response to your letter of February 20, 1974, containing eight questions on the subject application for a Conditional Use Permit to construct and operate a private sewage treatment plant in Punaluu.

Question 1:

"Present in written form the Department of Health approval indicating the seepage pit as the primary and the injection well as the standby for the sewage treatment plant."

Answer:

Attached is a copy of the Department of Health's letter of June 25, 1973 granting approval in principle of proposed system as described in the applicant's revised design report dated June 1, 1973. Also attached are excerpts from that design report specifying the injection wells as back-up to the soakage trenches. This proposal was accepted by the Department of Health. Other proposals might also be accepted if proposed.

Question 2:

"Determine the ownership of the drainage ditch and the responsibility for its maintenance."

Dept.	Com.		249
Referred	to_P	Z (rept)	
Rept	Re	5	Bill

Honorable George M. Koga, Chairman and Members of the City Council Page two March 5, 1974

Answer:

Bishop Estate is the owner of the drainage ditch running along the southern boundary of the site. The ditch runs into the box culvert under Kamehameha Highway on the makai side of the site. This culvert is owned by the State and is under the jurisdiction of the Highways Division.

The drainage report submitted by W & C, Ltd. and approved by the City Department of Public Works states: "The existing ditch (south boundary) will be cleared and should aid in relieving the existing flooding in the low lying area." The applicant has indicated that he will clear the ditch and that Bishop Estate will not object.

Question 3:

"If the developer has the responsibility of maintenance of the ditch as noted in the report submitted, under what form of agreement will that be enforced?"

Answer:

This requirement will be covered as a condition of the Conditional Use Permit Resolution. Should the developer fail to keep his agreement to maintain the ditch he would be in violation of the Conditional Use Permit and the Council could then revoke his permit.

Question 4:

"Where does the drainage ditch begin and where does it end?"

Answer:

To the best of our knowledge, the ditch begins at Kamehameha Highway and runs mauka adjacent to the site along Green Valley Road. Just mauka of the site it levels out and blends in with Green Valley Road. On the southern-makai Kamehameha Highway corner of the site, the ditch runs into the box culvert going under Kamehameha Highway.

Attached is a map showing the approximate locations of the ditch, culvert, and swales.

Honorable George M. Koga, Chairman and Members of the City Council Page three March 5, 1974

Question 5:

"As compared to the sewage treatment plant for Mokuleia, what is the difference in terms of efficiency and cost?"

Answer:

Both types of proposed plants have been certified by the State Department of Health as meeting their design and performance requirements. The applicant has been requested to provide comparative cost figures.

We are not qualified to comment on the relative efficiencies of the treatment plant proposals.

Question 6:

"At the time of the zoning application for the particular use in question, was the problem of drainage considered?"

Answer:

The Department of Public Works reviewed the proposed zone change from Highway Protective to Resort Hotel District on December 13, 1965. They did not comment on drainage problems at that time. At the Planning Commission's public hearing on January 13, 1966, the question of drainage was not discussed. The zone change ordinance was approved by Ordinance No. 2766 dated February 24, 1966.

Question 7:

"Does the site location of the sewage treatment plant and the runoff thereof have anything to do with the end result of the drainage system?"

Answer:

Apparently not. The Department of Public Works' approval letter dated November 5, 1973 states: "The drainage study by R. M. Towill Corporation has been reviewed and is acceptable. We concur with the report conclusion that filling of the proposed site will not measurably or adversely affect surrounding properties in the flood plain. The increase of flood elevation of less than 1/4 inch is considered to be insignificant." A copy of this letter is attached.

Honorable George M. Koga, Chairman and Members of the City Council Page four March 5, 1974

Question 8:

"Is the proposed site within the temporary flood hazard district? If so, has the proper authority, Civil Defense Agency, been consulted with reference to the desirability of having this on site, or should it be somewhat mauka of the proposed site?"

Answer:

The maps of the Federal Insurance Administrator of the Department of Housing and Urban Development delineating the temporary flood hazard district clearly place this site within the flood hazard district (copy attached). The Oahu Civil Defense Agency does monitor this program. In answer to the above question, they "It would be more desirable to have the sewage treatment plant located off-site and out of the flood hazard district." This would mean moving the sewage treatment plant somewhere further than 1,800 feet mauka. The Oahu Civil Defense Agency does not now have the authority to require such a move.

The City's obligation at this time calls for building permit review for drainage and flood control measures by the Department of Public Works. This has been completed and the applicant's proposals approved.

Respectfully,

S. MORIGUCHI Director of Land Utilization

GEORGE

FORWARDED:

PAUL DEVENS

Managing Director

FRANK F. FASI, Mayor

City and County of Honolulu

GSM: fm Attach. RECEIVED

TANK F. PASI MAYOR

1973 110V 7 PM 12 38

PAUL DEVENS SIASING DIRECTOR

EDWARD, Y. HIMATA

BEFFTY CHIEF ENGINEER EC 73-1507

DEPT OF LAND UTILIZATION C & C HONOLULU

November 5, 1973

TO

MR. GEORGE MORIGUCHI, DIRECTOR

DEPARTMENT OF LAND UTILIZATION

FROM

EDWARD Y. HIRATA, DIRECTOR AND CHIEF ENGINEER

DEPARTMENT OF PUBLIC WORKS

SUBJECT:

CONDITIONAL USE PERMIT (72/CUP-21)

TAX MAP KEY: 5-3-05: 38 APPLICANT: W & C LTD.

This supplements our earlier comments of July 23, 1973 (EC 73-1022) on this CUP.

The drainage study by R. M. Towill Corporation has been reviewed and is acceptable.

We concur with the report conclusion that filling of the proposed site will not measurably or adversely affect surrounding properties in the flood plain. The increase of flood elevation of less than 1/4 inch is considered to be insignificant.

Minor surface drainage problems resulting from the construction of the retaining wall along the Kahuku boundary can be evaluated and resolved with the final grading plan.

EDWARD Y. HIRATA

Director and Chief Engineer

Honorable George M. Roga, Chairman and Members of the City Council Page two

Mnsweri

Bishop Estate is the owner of the drainage ditch running along the southern boundary of the site. The ditch runs into the box culvert under Kamehameha Highway on the makai side of the site. This culvert is owned by the State and is under the jurisdiction of the Highways Division.

The drainage report submitted by W & C, Ltd. and approved by the City Department of Public Works states: "The existing ditch (south boundary) will be cleared and should aid in relieving the existing flooding in the low lying area." The applicant has indicated that he will clear the ditch and that Bishop Estate will not object.

Question 3:

"If the developer has the responsibility of maintenance of the ditch as noted in the report submitted, under what form of agreement will that be onforced?"

Answer:

This requirement will be covered as a condition of the Conditional Use Permit Resolution. Should the developer fail to keep his agreement to maintain the ditch, he would be in violation of the Conditional Use Permit and the Council could then revoke his permit.

Question 4:

"Where does the drainage ditch begin and where does it end?"

Answer:

To the best of our knowledge, the ditch begins at Kamehameha Highway and runs mauka adjacent to the site along Green Valley Road. Just mauka of the site it levels out and blends in with Green Valley Road. On the southern-makai Kamehameha Highway corner of the site, the ditch runs into the box culvert going under Kamehameha Highway.

Attached is a map showing the approximate locations of the ditch, culvert, and swales.

Honorable George N. Koga, Chairman and Members of the City Council Page three

Question 5:

"As compared to the sewage treatment plant for Mokuleia, what is the difference in terms of efficiency and cost?"

Answer:

Both types of proposed plants have been certified by the State Department of Health as meeting their design and performance requirements. The applicant has been requested to provide comparative cost figures.

We are not qualified to comment on the relative efficiencies of the treatment plant proposals.

Question 6:

"At the time of the zoning application for the particular use in question, was the problem of drainage considered?"

Answer:

The Department of Public Works reviewed the proposed zone change from Highway Protective to Resort Hotel District on December 13, 1965. They did not comment on drainage problems at that time. At the Planning Commission's public hearing on January 13, 1966, the question of drainage was not discussed. The zone change ordinance was approved by Ordinance No. 2766 dated February 24, 1966.

Question 7:

"Does the site location of the sewage treatment plant and the runoff thereof have anything to do with the end result of the drainage system?"

Answert

Apparently not. The Department of Public Works' approval letter dated November 5, 1973 states: "The drainage study by R. M. Towill Corporation has been reviewed and is acceptable. We concur with the report conclusion that filling of the proposed site will not measurably or adversely affect surrounding properties in the flood plain. The increase of flood elevation of less than 1/4 inch is considered to be insignificant." A copy of this letter is attached.

Honorable George M. Koga, Chairman and Members of the City Council Page four

Question 8:

"Is the proposed site within the temporary flood hazard district? If so, has the proper authority, Civil Defense Agency, been consulted with reference to the desirability of having this on site, or should it be somewhat mauka of the proposed site?"

Answer:

The maps of the Federal Insurance Administrator of the Department of Housing and Urban Development delineating the temporary flood hazard district clearly place this site within the flood hazard district (copy attached). The Oahu Civil Defense Agency does monitor this program. In answer to the above question, they stated: "It would be more desirable to have the sewage treatment plant located off-site and out of the flood hazard district." This would mean moving the sewage treatment plant somewhere further than 1,800 feet mauka. The Oahu Civil Defense Agency does not now have the authority to require such a move.

The City's obligation at this time calls for building permit review for drainage and flood control measures by the Department of Public Works. This has been completed and the applicant's proposals approved.

Respectfully,

GEORGE S. MERIGUCHI

Director of Land Utilization

FORWARDED.

PAUL DEVENS

Managing Director

FRANK F. PASI, Hayor

City and County of Honolulu

GSM: fm Attach.

E-21

Excerpts from Planning Commission Meeting - December 19, 1973
W & C, Ltd - 72/CUP-21 - Conditional Use Permit
Private STP for Proposed Hotel in Punaluu

Testimony of Mr. Allen Young, representing
R. M. Towill Corporation, Sanitary and
Civil Engineers for applicant.

2. Mr. Allen Young, representing R. M. Towill Corporation, Sanitary and Civil Engineers for applicant (No written testimony submitted)

YOUNG: Maybe I can clear a few things up.

Number 1, concerning drainage, we are not here to solve the drainage problem. There is a flooding area there of about 130 acres. There is no question, we can't solve that. We are proving that we will in no way worsen the condition. We are filling the property to protect all of our development. We're filling it one foot from the front portion of the lot, and the back roughly about five feet. So, it's not like we're filling it up $9\frac{1}{2}$ feet. Our finished elevation is $9\frac{1}{2}$ feet.

What we are doing, we're discharging whatever surface water falls on the roofs and parking, near the culvert so that when the culvert is cleaned and maintained, that will go out that way the quickest. But, the total drainage pattern is towards the back. It does not go towards the highway. It goes to a bridge about 800 feet down the highway. This is all brought about because of flooding from Punaluu Stream. We're not damaging anyone there. We're not solving the drainage problem, but we are protecting ourselves on this property.

Sewage requirements, we've gone over and over. The way it stands right now, we have one of the best fail-safe private systems anywhere planned right now. The treatment plant itself is designed to work in a dual system where if any equipment breaks down, you can go in and repair the other half without stopping all operations.

We also work it where we come into an incoming tank which stabilizes the system so that we cannot overload the treatment plant. We found that in some of the other developments like in Ewa, large surges would come in and the plant would upset and couldn't handle it. We have a system of stabilizing so that a flow will

continually go through the treatment plant at a steady pace. It will never overload, rise or lower.

We have almost tertiary equipment. We go into a filter, chlorinating the effluent so that we won't harm anyone around here. We're initiating our own tertiary equipment to make sure that those soakage pits don't clog up as we've noticed in other private developments. Those soakage pits were recommended by the Sewers Division and Health people. They wanted it fail-safe. We've gone along with this extra cost and come up with trenches of 200 to 250 feet long, plus two additional injection wells for standby in case the trenches don't work.

The sand beds were also recommendation of the sewage people because they felt that something definite had to be done with the sludge. They don't want to be in the position where some tank truck can't come along and pick up the sludge and take it away and everyone will complain in the area. No one else in any private plant is required to put one of these in.

I must say that Mr. Zane has really gone out of his way to try to satisfy everyone of these people. He's expending an extremely large amount of money to try to make sure that this development is well done. It's a hotel, not just a condominium where someone comes in and buys up all the units and he's out of it.

Questions were raised by the Commission.

DUKE: Approximately what is the cost of this system?

YOUNG: About \$200,000. If we did the type that some other private developments have done, we would only be in the range of about less than half of that.

The amount of sewage coming out of this plant is very, very small.

WAY: The requirement for the sludge-drying bed, where did that originate?

YOUNG: From both the Division of Sewers and the Health people.

WAY: How do you propose to dispose of the drying sludge?

ZANE: We would truck it away. We have a property of about 20,000 square feet and an acre which is about a mile away. It's all low land. As far as the sludge is concerned, I have been informed by the engineer that there's no stench.

We have to realize that our application is for a CUP. If we adhered to that, we will be less confused with all the testimony brought out by the objectors.

war: In connection with the disposal of the sludge, are you aware of any requirements by public agency covering the method of such disposal?

YOUNG: Yes, we've gone through Chapter 38 of the Health requirements. We've gone through every single item with the Health Department.

WAY: Possibly another one which you may or may not have had an opportunity to consider, but should be, and that is that having to do with either the grading ordinance or depending upon the locale, a CUP for the disposal of sludge on the other site. I would suggest strongly that you look into that aspect.

The other aspect has to do with odor. Are you prepared to explore that issue for us a bit? What's the problem? Is there a problem? Is it a problem having to do with the beds themselves? Is it another source? What, if any, measures are there incorporated in the design that attempt to alleviate that problem?

(At this point, Dr. Nathan Burbank, Director of Environmental Research for R. M. Towill Corporation, was called upon to respond to Mr. Way's questions.)

BURBANK: As Director of Research, I have reviewed three separate plans for this particular installation. Each one was time, and would have met the requirements. Each was reviewed by the State Health Department and the Department of Public Works. There were comments to us each time strengthening the design of the plant, in short, to make it as fine a plant that could be designed for this particular purpose.

The STP for this particular installation is a design on the extended aeration plant; that is, the sewage is held in the tank for 24 hours in the presence of oxygen and activated sludge bacteria. The liquid portion is settled. The solids that remain are returned for re-aeration in the activated sludge plant.

As sewage is fed to such a plant, there always comes about an accumulation of biological organisms. This is part of the process. As they grow, they die and they must be removed from the process. They are removed in the settling basin and conveyed in every case I mention this is aerobic digester. You notice air and oxygen. The whole intention of this process is that it certainly is not objectionable and often not noticeable.

The bacteria freed from this process is held in this aeration tank for aerated digestion for a period of about five days. It won't say every bit of it, is converted to forms that are considered to be odorless. It is this material from the aerated aerobic digestion chamber—that is requested to be removed to

Testimony of Mr. Hiroshi Miyake, Department of Public Works

Planning Commission Meeting January 9, 1974
W & C, Ltd - 72/CUP-21 Conditional Use Permit
Private STP for Proposed Hotel in Punaluu

UNFINISHED BUSINESS CONDITIONAL USE PERMIT (PRIVATE STP) PUNALUU W & C, LTD. (FILE #7-2/CUP-21) The public hearing held December 19, 19/3 was closed and action deferred for representatives from the State Department of Health and the City and County Department of Public Works to comment on the effect of drainage and flooding upon the proposed sewage treatment plant.

Mr. Hiroshi Miyake from the Drainage Section of the Department of Publ Works was questioned by the Commission.

CHAIRMAN: Did you have an opportunity to review the letter of Kathleen Mattoon, dated December 19th?

AAKE: Yes.

CHAIRMAN: Several questions were raised in there regarding drainage some of the flood problems. Do you have any comments for the mmission on that?

MIYAKE: I believe, the engineering firm referred to material which right now is not available publicly. We have checked into it and found that it's a draft form. We have a copy of it here. They will be publishing this in the future.

CHAIRMAN: What does this material cover?

MIYAKE: The possible flood zone in that area.

On this six by four culvert, it's under State jurisdiction. The ditches along side that enter into it are all privately owned. These ditches will not be maintained by the City, and also the culvert. However, the engineering firm recognized this and they have promised us to make strong attempts to get the State to clean the culvert.

Their drainage study was studied, and the activity in that area will result in the clearing of their land to take up the development from flooding so the effect upon the land will be insignificant. It does not aggravate what is already existing there. So on that basis, we have accepted their drainage report.

DUKE: Did you have an opportunity to visit that area this past ekend?

MIYAKE: No, I'm taking the place of my superior who's on leave at the present time.

DUKE: Well, the problem in my mind right now is whether to give this CUP for the sewage treatment plant, not really to control all the floods back there, no. I believe that floods really have some bearing on the operation of this particular system which has an open drying bed. What do you think might have happened this past weekend?

MIYAKE: They will be raising that land much higher than what is presently there now, an elevation of 10 to insure that the flood beds will not be inundated.

DUKE: How high will it be above the highway?

MIYAKE: About three feet higher.

DUKE: With the weather we had this past weekend, what effect do you think that rainfall would have on the open drying bed?

MIYAKE: I wonder if Sewers could comment on that. We do not deal with the flood bed. We have no experience on it.

DUKE: I might add, would it under any condition contaminate the ground water or would it create obnoxious odors?

YAKE: That I cannot answer.

HARRIS: We have representatives from the Health Department and the Sewers Division. Mr. Miyake is strictly drainage.

DUKE: Well, they sure had some drainage problems out there this weekend. I know this is unusual but it does happen.

SULLAM: The Soil Conservation Service said they are fearful of seepage of the effluent into the beach, that is if the system is in continuous use. Where did the Soil Conservation Service obtain their information?

MIYAKE: Yes, you are correct. The lowland will be inundated. Those lands will be cleared. If they are permitted to build this STP, they will fill this area.

SULLAM: You feel the buildup will take care of the problem?

MIYAKE: Yes, so that it won't be inundated.

CHAIRMAN: Is it your feeling that with the buildup of the land in this area that there will not be the possibility of polluting the beaches?

MIYAKE: I have to say again, if you have heavy rainfall and whether that heavy rainfall will pollute the beaches, that question I cannot answer. I'm not an authority on sewage. But, if they raise the land, that land will not be inundated.

At this point, Mr. Albert Imamura from the Division of Sewers was questioned by the Commission.

CHAIRMAN: Have you had an opportunity to go over some of the questions which were raised regarding this proposed sewage treatment plant.

IMAMURA: I believe you're concerned with that large drying bed.

CHAIRMAN: And the effect of highwater on that drying bed.

IMAMURA: Not in that sense. We only get involved as far as the function of the treatment process itself.

CRANE: There seems to be concern of drainage and heavy flooding during heavy rains, and if this would indeed pollute the beaches. Are you prepared to answer that? He couldn't answer it because he's an expert on drainage. Can you answer it?

IMAMURA: No I can't either because--

CRANE: Could you tell me who could because I don't know who to ask.

EXHIBIT 7

Information relating to cases in downzoning.

The information attached relates to three cases in downzoning. The information are summaries which have recently appeared in the publication: Land Use Law & Zoning Digest from 1978 to 1979. These are examples only limited time precluded the citation of additional detailed information and cases.

Two zoning cases were consolidated for trial, one concerning rezoning and the other concerning vested rights. In the rezone case the trial court voided the reconing, and in the vested rights case the court directed the city to continue processing the building permit application. The state supreme court affirmed the trial court opinion. In 1967 the city adopted a comprehensive plan and a new zoning ordinance. In 1959 the propto a classification permitting apartment construction. Plaintiff's subsequent petition to have the subject lots rezoned for high-rise was denied. After a city order to bring his buildings up to code standard or demolish them, the plaintiff applied for a demolition permit. In erty at issue was rezoned from single-family residential

30 ZD 360-361

the permit application. In 1975 the developer sought to compel the superintendent to proceed with the processing of the application, and, thus, the vested rights ing permit to construct an apartment building on the ot and discontinued its efforts to obtain a demolition permit. Then the City Council voted to rezone the land to single-family use. At the Building Department's request, the developer submitted an environmental assessment; however, for a variety of reasons, the superintendent of buildings refused to continue to process 1974 residents filed a petition to rezone the lots back to single-family use. Then the plaintiff applied for a buildcase was commenced.

> 54 25

in demonstrating that conditions have substantially changed since the original zoning; and (3) the rezone must bear a substantial relationship to the public health, safety, morals, or welfare. Proof of a changed weight; however, it should not be controlling. The court also held that the developer had a vested right because he had diligently made an application for a building therefore, arbitrary and capricious. Based on case the proponents of the rezone have the burden of proof attitude in the neighborhood indicating support for rezoning to single family should be given substantial precedent, the court noted that: (1) there was no pre-The court held that the decision to rezone the property was unsupported by credible evidence and was, sumption of validity favoring the action of rezoning; (2) permit, and his efforts were frustrated by the city.

Parkridge v. City of Seattle, Supreme Court of Washington shighest courts, Decided January 5, 1978, 573

31 ZD 339

The plaintiff sought either a declaratory judgment

REZONING

ARIZONA

trial to residential was invalid or damages because the fore a taking of his property without compensation. The plaintiff owned a 10' by 60' lot on which he wished to rezoning rendered his property useless and was therethat the city's downzoning of his property from induserect a sign advertising his gas station.

that the city's action constituted a taking since the property had no value after the rezoning, even though junction with surrounding land. The court found that erty because the landowner's only choices after the re-That would put him in a position where the surrounding landowners could either pay him very little for his The court invalidated the rezoning because it had no general welfare of the public. The city had already protected the surrounding residential land through setback requirements and limits on illumination of signs located on abutting industrial property. The court also found the lot could be used for residential purposes in conthis was an excessive restriction on the use of the propzoning would be to sell his land or buy the adjacent land. substantial relation to the health, safety, morals, or and or charge him excessive prices for their land.

Arizona [highest court], Decided March 28, 1979, 593 Cardon Oil Co. v. City of Phoenix, Supreme Court of

ZONING ORDINANCES 31 ZD 492

GEORGI

which was zoned single family residential. The count denied his request three times. Subsequently, he file suit, and the lower court ordered the county to rezor the property. The county did so, changing it to a lor density, single-family zone. The lower court the enjoined the county from any future attempt to enfor on one side by single-family residences and on the oth side by commercial uses. The court first consider held that it was because the plaintiff had shown the his land could not be developed under the presen zoning classification and the county had failed to sho that the zoning bore substantial relation to publ health, safety, morality, or general welfare. The cou also stated that, since the neighboring residential pro erty owners, who were innocent parties, would be tl ones to suffer, the county would be given one mo chance within a reasonable time to zone the land consi A property owner sought a rezoning of his propert any zoning on the property. The property was bounde whether the county's rezoning was unconstitutional. tutionally.

DeKalb County v. Flynn, Supreme Court of Georg highest court, Decided May 30, 1979, 256 S.E.2d 362

APPENDIX A

SOCIOECONOMIC PROFILE OF CENSUS TRACT 102
(Hauula, Punaluu, Kaaawa, Malaekahana, Laie)
1975 Census Update Survey

Census Tract 102 consists of the area which covers Hauula, Punaluu, Kaaawa, Malaekahana, and Laie. The objective of providing this information is to identify (with the latest data available) the socioeconomic characteristics of the surrounding area. The impact of new people in this community of approximately 8,000 (1980 estimate) cannot be accurately predicted. However, it would be anticipated that approximately 306 people will be generated by the Punaluu Shores project. This would represent about 4.0 percent of the present population in this area. The occupants, based on the income level of mortgage qualifiers, would likely be older couples and families which would utilize their unit for a second or vacation-type residence. Other units will be lodging units available for short-term visitors. Whenever a development such as this is located in a rural-type community, there is likely to be some opposition to this use (i.e. hotel). However, socioeconomic reports and papers, suggest that many visitors (short- and long-term) select this type of environment (e.g. secluded, rural) to "get away" from the more intense urban environment. As such, most of the visitors advocate retaining the rural atmosphere and find that further urbanization is undesirable. The local people reaction to such visitors vary; however, the short period in which most of them remain in the community or the infrequency of the stay (for second home type residents) appear to result in lesser conflicts versus permanent residents. Because of the short-term or periodic residency of these visitors, the community is expected to remain the much the same even with the implementation of this project.

Summary of Socioeconomic Profile for Census Tract 102. The total 1975 population of Census Tract 102 was 7,122 or 1.05 percent of Oahu's population. The population of CT 102 is younger than the rest of Oahu. The population consists of a higher percentage of Part-Hawaiian, and less people of Chinese and Japanese extraction. The household size for CT 102 is larger, 4.0 persons per household versus 3.43 persons per household for Oahu. Although CT 102 has a higher percentage (90.0) of permanent residents (versus Oahu's total of 85.2 percent), it has a lesser percentage of U.S. citizens (87.0 versus 92.8 for Oahu). Residency data (living at the same residence for one and five years) show that the population of CT 102 is more mobile than the total population of Oahu. Education levels attained are approximately the same for all Oahu.

In the area of income, CT 102 in 1975 had a lower personal income than all Oahu (\$6,600 versus \$7,470); the median household income for the population of CT 102 is considerably lower (\$12,300 versus \$16,273 for Oahu). CT 102 also has a higher percentage of households below poverty level (13.3 percent for CT 102 versus 10.0 percent for all Oahu). Related to income, is the employment data which reflects the higher percentage of unemployed persons in CT 102 (5.4 percent) versus Oahu's 4.4 percent. Also of interest is that employment in the service industry (which includes hotels) is significantly higher (41.7 percent) than Oahu's percentage of 20.8. Finally, it is noted that CT 102 has a slightly higher percentage of renters than all of Oahu.

SOCIO-ECONOMIC DATA FROM 1975 CENSUS UPDATE SURVEY

	CENSUS TRA	CT 102
	No.	<u>%</u>
TOTAL NUMBER OF PERSONS	7,122	100.0
MALE	3,549	50.0
FEMALE	3,573	50.0
AGE DISTRIBUTION		
UNDER 5 YEARS	1,073	15.0
5-19 YEARS	2,152	30.0
20-29 YEARS	1,567	22.0 28.0
30-64 YEARS	1,971 329	5.0
65 YEARS +	329	J.U
ETHNICITY	25	25
BLACK	25 1,861	.35 26.0
CAUCASIAN, NOT PORTUGUESE CAUCASIAN, PORTUGUESE	40	.56
CHINESE	237	3.3
FILIPINO	59	.82
HAWAIIAN	114	1.6
PART-HAWAIIAN	2,622	37.0
JAPANESE	263	3.7
KOREAN	13	.18
PUERTO RICAN	49	.68
SAMOAN	861	12.0
MIXED	400	5.6
OTHER	462	6.5
MARITAL STATUS OF POPULATION (OVER 14)		
NOW MARRIED	4,240	60.0
WIDOWED	351	4.9
DIVORCED	288	4.0
SEPARATED	35	.49
NEVER MARRIED	2,091	29.3
REFUSED/DON'T KNOW	16	.22
NUMBER IN HOUSEHOLD		
1	110	1.5
2	626	8.8
3-4	2,635	37.0
5-7	1,955	27.4
7-8	1,329	18.7
9-10	463	6.5
11 OR MORE	0	0.0
ESTIMATED AVERAGE PERSON HOUSEHOLD	4.0	

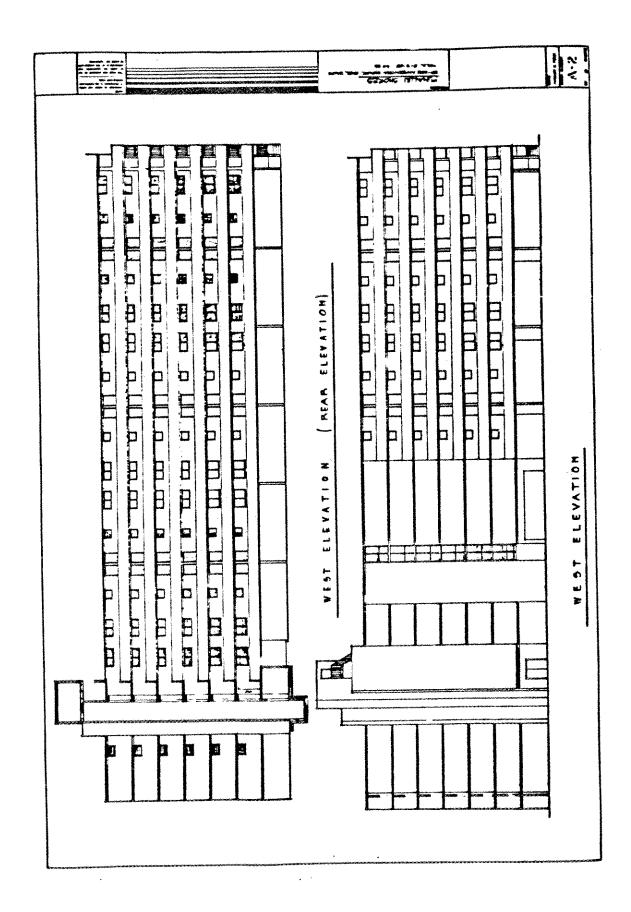
	No.	<u>%</u>
RELATIONSHIP TO HEAD OF HOUSEHOLD	mirten kroen .	
HOUSEHOLD HEAD, SPOUSE OF HEAD	6 100	06.0
SON OR DAUGHTER GRANDCHILD, PARENT, SON/DAUGHTER-IN-LAW,	6,188	86.9
BROTHER/SISTER, OTHER RELATIVE	458	6.4
UNRELATED	480	6.7
PERMANENT RESIDENTS AS PERCENT OF TOTAL	6,407	90.0
PLACE OF BIRTH		
OAHU	3,647	51.0
ELSEWHERE IN STATE	333	4.7
OTHER U.S. STATE	1,638	23.0
U.S. POSSESSION OR TERRITORY	388	5.4
OTHER COUNTRY	1,069	15.0
CITIZENSHIP		
U.S. CITIZEN	6,174	87.0
U.S. NATIONAL	63	.88
CITIZEN OF OTHER COUNTRY	887	12.0
LIFETIME RESIDENCY		
OAHU	3,289	46.0
STATE	3,649	51.0
RESIDENCY ONE YEAR AGO		
SAME HOUSE	4,276	60.0
OTHER HOUSE ON OAHU	1,381	19.0
OTHER ISLAND	46	.64
OTHER U.S. STATE	588	8.2
U.S. POSSESSION OR TERRITORY	0	0.0
NOT APPLICABLE/REFUSED/DIDN'T KNOW	464 369	6.5 5.2
OTHER COUNTRY	303	2 * 4
RESIDENCY FIVE YEARS AGO		
SAME HOUSE	2,538	36.0
OTHER HOUSE ON OAHU	2,854	40.0
OTHER ISLAND OTHER U.S. STATE	92 916	1.3 13.0
U.S. POSSESSION OR TERRITORY	43	.60
REFUSED/DON'T KNOW	0	0.0
OTHER COUNTRY	678	9.5
HIGHEST GRADE COMPLETED: POPULATION		
18 +		
NO GRADE - 1	0	0.0
GRADES 1-8	507	7.1
GRADES 9-12	3,674	51.0
SOME COLLEGE	1,374 599	19.0
BA DEGREE SOME GRADUATE	333	8.4 4.7
GRADUATE DEGREE	333	4.7
BUSINESS/TRADE SCHOOL	18	.25
REFUSED/DON'T KNOW	134	1.88

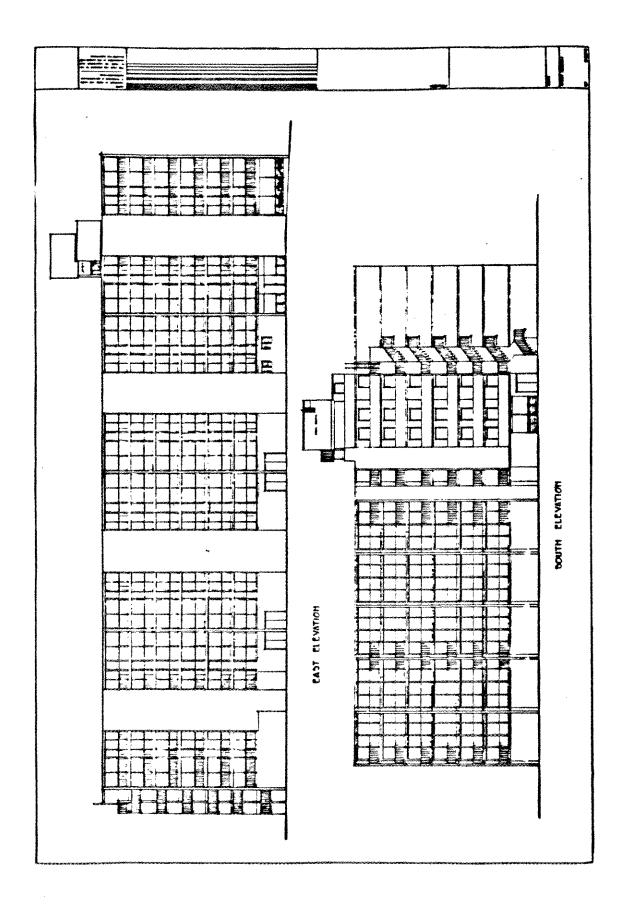
		No.	2
PERSONAL INCOME (IN 1975) MEAN (APPROXIMATE)	\$ 6,600		
HOUSEHOLD INCOME MEDIAN (APPROXIMATE) MEAN (APPROXIMATE)	\$12,300 \$15,000		
PERCENT BELOW POVERTY			
EMPLOYMENT STATUS. POPULATION EMPLOYED PART OR FULL TIME UNEMPLOYED, LOOKING FOR WOR NOT IN LABOR FORCE ACTIVE MILITARY RETIRED NO DATA/REFUSED/DON'T KNOW		4,647 2,355 250 1,476 124 442	100.0 50.7 5.4 31.8 2.7 9.5 0.0
INDUSTRY OF EMPLOYED POPULATION AGRICULTURE, HUNTING, FISHE MINING AND CONSTRUCTION MANUFACTURING TRANSPORTATION, COMMUNICATE WHOLESALE RETAIL FINANCE AND INSURANCE SERVICE (INCLUDING HOTELS) GOVERNMENT MISC. REFUSED/DON'T KNOW	ING		1.0 13.5 3.8 9.3 1.0 13.9 2.1 41.7 13.4
UNEMPLOYMENT PERSONS 16 LOOKING FOR WORK AGRICULTURE, FISHING, HUNTI CONSTRUCTION AND MINING MANUFACTURING TRANSPORTATION, COMMUNICATI WHOLESALE RETAIL FINANCE, INSURANCE, REALEST SERVICE GOVERNMENT REFUSED/DON'T KNOW	ON, GAS		9.6 25.0 0.0 10.0 0.0 16.7 14.5 0.0 4.5 6.5
HOUSING OWNERSHIP OWNED/BEING BOUGHT (INCLUDI RENTED/OCCUPIED NO CASH	NG COOP/CONDO)		44.0 56.0

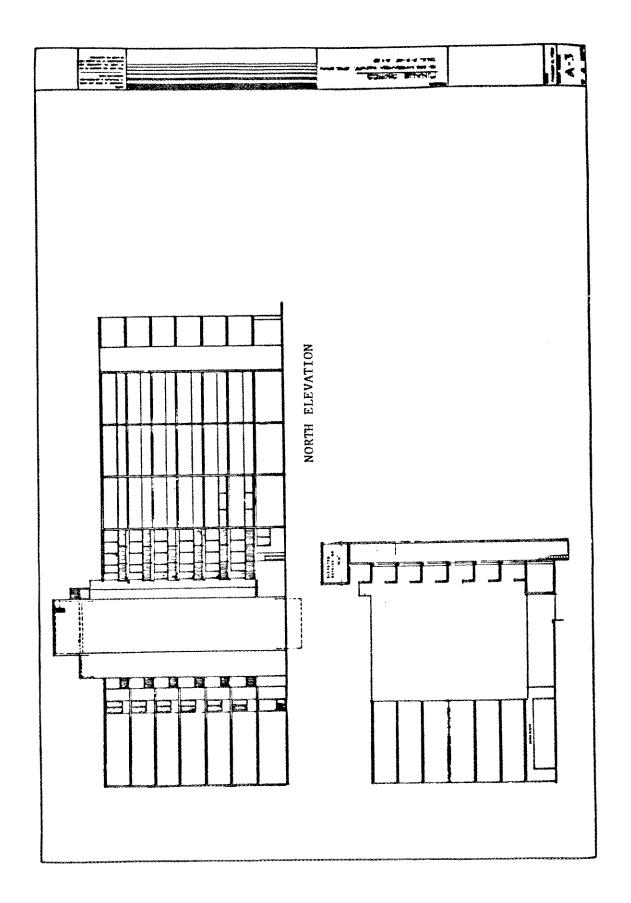
	No.	<u>%</u>
TOTAL MONTHLY HOUSING COSTS FOR		
OWNER OCCUPIED UNITS	938	100.0
MORTGAGE PAID		
UNDER \$100 \$100-\$199		31.6
\$200-\$299		12.5
\$300 - \$399		17.6
\$400 - \$499		13.0 8.0
\$500 OR MORE		6.4
NOT APPLICABLE/REFUSED/DON'T KNOW		11.0
MEDIAN (APPROXIMATE) \$200		11.0
MEAN (APPROXIMATE) \$205		
TOTAL MONTHLY RENT FOR RENTAL UNITS	1,097	100.0
UNDER \$100	•	3.8
\$100-\$199		37.0
\$200 - \$299		38.0
\$300-\$399		15.6
\$400-\$499		1.5
\$500 OR MORE		• 2
REFUSED/DON'T KNOW		1.3
MEDIAN (APPROXIMATE) \$221		
MEAN (APPROXIMATE) \$228		

APPENDIX B

ELEVATIONS OF THE PROPOSED PUNALUU SHORES BUILDING







APPENDIX C

DRAINAGE STUDY

PUNALUU APARTMENT-HOTEL

RECEIVED

LAKE VECTATOR

DRATHAGE STUDY PUNALUU APARTHENT-HOTEL

DRATHAGE STUDY PUHALUU APARTHENT-HOTEL

PHRPOSE

This drainage study is for the development of a hotel-apartment complex in Punaluu, Dahu, Hawaii. The 1.8 acre site is shown on the location map (Figure 1) and on the site plan (Figure 2). The proposed grading and drainage plan for this site is shown in Figures 3 and 4.

EXISTING CONDITIONS

The site, which is mauka of Kamehameha Highway, slopes away from the highway from an elevation of seven feet to an elevation of two feet at the back lot. A ditch exists along the southern boundary of the site and drains into the ocean under the highway via a 6-foot by 4-foot box culvert which is partially clogged with sand and debris at this time. The back lot is drained by existing canals or swales (see Figure 1). These swales which are west of the site, are shown on the U. S. Geological These swales which are west of the site, are shown on the U. S. Geological grown there. It appears that the drainage from the mountains and the low-lying areas are collected by these canals and eventually conveyed to low-lying areas are collected by these canals and eventually conveyed to the ocean through the existing bridge across Kamehameha Highway, approximately 800 feet north of the proposed apartment-hotel site. These swales, mately so overgrown with tall grass.

In the low-lying areas mauka of the highway, historic flooding up to approximately elevation six feet has been noted. There are approximately six residences in this low-lying area to the west of the site.

PROPOSED GRADITIE AND DRAINAGE

The proposed project site plan and grading are shown in Figure 3. The drainage system is shown in Figure 4. The lot will be filled to elevation 9.5 feet for both the sewage treatment plant and the apartment area. The hotel building will have a first floor elevation of 10.0 feet. The site grading was designed to drain as much of the onsite storm runoff to the existing ditch along the southern boundary to reduce flooding that exists in the low-lying area to the west of the property. The existing ditch (south boundary) will be cleared and should aid in relieving the existing flooding in the low-lying area.

The onsite drainage improvements being proposed are a grass swale to drain the western area of the site and a concrete channel section to drain the northeast part of the site. Brainage area boundaries and computed peak discharges used are shown in Figure 3, and substantiating calculations are included in the Appendix.

SUPPLARY

The proposed grading and drainage plan shown in Figure 3 is necessary to keep the apartment-hotel complex and sludge treatment plant from being inundated during large storms. By directing the storm water falling on the project property to the highway culvert and cleaning the existing ditch leading to the culvert, a heneficial, rather than detrimental, effect is anticipated for the surrounding low-lying area.

Prepared By: Lifting Date Africa.	Checked By: Checked By:	56 - 405 Districts	100 000 00 00 00 00 00 00 00 00 00 00 00	A. Mr. 15 x 8 pr. 2.25 ces
His and the second seco	Wassace			
Project i	E		: : : : : : : : : : : : : : : : : : :	

R M TOWILL CORPORATION

serve sinvercing fried describes proprious sections frestribes affine the proprosession

fineation Prepared By: Chic. Date 620	Consister of the desice		6. 11 - 1.5×3.98 - 5510×55	Arco = \$ 60 57 8 0 = 4.5 ; 2 (3 - , 6)	1. 1.56 · 63 · 010) . (4)	21 (11 (110))	R M TOWILL CORPORATION
Location Preprint By: Collection Contracts Collection Contracts Collection Contracts Collection Col	150700777 =-3	3 - 3 - 3 -	CE 6 KIN T. (= E) X E CE & Y6 M2. X.	FOR GASS 20 STANCE	130x.13=	(D) A = . 46.46.00 38.00	R M TOWILL CORPORATION

C--3

STREET STREET STREET BESTELLING STREET BESTELLING STREET STREET STREET STREET STREET STREET STREET

Civil Ewilszene provens wydoconniene ondigonamustus Embinetes asolic profodantwist

TOWILL CORPORATION Project title Location £ * : Dale Cilla Prepared By: Cast TOWILL CORPORATION Checked By: 2 Project Title Location

C-4

Dette 4/22 Det Property By: Citt. M TOWILL CORPORATION Checked By: ۲, 4. Ocallon ... 6.10 ·110 Propered By . Gill. R M TOWILL CORPORATION Checkad By: Lacktion m.

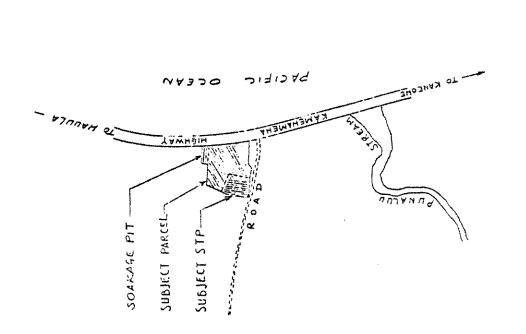
BENTATES OF A TRIBOT BESTELLE CONTRACTOR CONTRACTOR OF THE OFFICE OFFICE OF THE OFFICE OF THE OFFICE OF THE OFFICE OFFICE OF THE OFFICE OFFICE OFFICE OFFICE OFFICE OFFICE OFFICE OFFICE OF THE OFFICE OFFICE

S Prepared By: 62/K. * GX/160 VERTINAL Checked By 11591 "ask 0 = cm; col . Project Tille Location H.H. 64.0 Prepared By: Sivila. Checked By: Fax January Deput Project Yille. Location

T.M.K. 5-3-05-243

SCALE; |" = 400 SITE LOCATION

PUNALUU HOTEL-APARTKENT



MIBON

LOCATION MAD

ě

MONOLULU, HAWAII ***13

RECEIVED

973 LOV 7 FUL IZ 38 ***** FAUL DEVENS

DEPT OF LAND UNITY ATTOM C & C NOTOLUNU

BEC 13-1507

November 5, 1973

MR. GEORGE MORIGUCHI, DIRECTOR DEPARTMENT OF LAND UTILIZATION

2

EDWARD Y. HIRATA, DIRECTOR AND CHIEF ENGINEER DEPARTMENT OF PUBLIC WORKS FROM

CONDITIONAL USE PERMIT (72/CUP-21)
TAX MAP KEY: 5-3-05: 38
APPLICANT: N & C LTD. SUBJECT:

This supplements our earlier comments of July 23, 1973 (EC 73-1022) on this CUP.

The drafnage study by R. M. Towill Corporation has been reviewed and is acceptable.

We concur with the report conclusion that filling of the proposed site will not measurably or adversely affect surrounding properties in the flood plain. The increase of flood elevation of less than 1/4 inch is considered to be insignificant.

Minor surface drainage problems resulting from the construction of the retaining wall along the Kahuku boundary can be evaluated and resolved with the final grading plan.

from Ethyard Linear Ebward F. HIRATA Director and Chief Engineer

APPENDIX D

HAWAII CZM PROGRAM ASSESSMENT FORMAT

HAWAII CZM PROGRAM ASSESSMENT FORMAT

RECREATIONAL RESOURCES

Objective: Provide coastal recreational opportunities accessible to the public.

Policies

- Improve coordination and funding of coastal recreation planning and management.
- Provide adequate, accessible, and diverse recreational opportunities in the coastal zone management area by:
 - a) Protecting coastal resources uniquely suited for recreational activities that cannot be provided in other areas;
 - b) Requiring replacement of coastal resources having significant recreational value, including but not limited to surfing sites and sandy beaches, when such resources will be unavoidably damaged by development; or requiring reasonable monetary compensation to the State for recreation when replacement is not feasible or desirable;
 - Providing an adequate supply of shoreline parks and other recreational facilities suitable for public recreation;
 - e) Encouraging expanded public recreational use of County, State, and Federally owned or controlled shoreline lands and waters having recreational value;
 - f) Adopting water quality standards and regulating point and non-point sources of pollution to protect and where feasible, restore the recreational value of coastal waters;
 - g) Developing new shoreline recreational opportunities, where appropriate, such as artificial reefs for surfing and fishing; and
 - h) Encouraging reasonable dedication of shoreline areas with recreational value for public use as part of discretionary approvals or permits by the land use commission, board of land and natural resources, county planning commissions; and crediting such dedication against the requirements of section 46-6.

IMPACT ON RECREATIONAL RESOURCES

Policies:

- 1) Not applicable.
- 2) a) The project site is not adjacent to the shoreline; nor is it uniquely suited for recreational activities.
 - b) The site is not find to have significant recreational value.
 - c) The shoreline area in the vicinity of the project is almost entirely open to recreational use.
 - e) Note: no d). Not applicable to the project.
 - f) Not applicable to the project.
 - g) Not applicable to the project.
 - h) Not applicable to the project.

HISTORIC RESOURCES

Objective: Protect, preserve, and where desirable, restore those natural and man-made historic and pre-historic resources in the coastal zone management area that are significant in Hawaiian and American history and culture.

Policies

- 1) Identify and analyze significant archaeological resources;
- Maximize information retention through preservation of remains and artifacts or salvage operations; and
- 3) Support State goals for protection, restoration, interpretation, and display of historic resources.

Discussion:

There are no known historical and/or archaeological resources or sites on the project site. Nor will any known historical/archaeological sites be affected by this project.

SCENIC AND OPEN SPACE RESOURCES

Objective: Protect, preserve and, where desirable, restore or improve the quality of coastal scenic and open space resources.

Policies

- Identify valued scenic resources in the coastal zone management area;
- Insure that new developments are compatible with their visual environment by designing and locating such developments to minimize the alteration of natural landforms and existing public views to and along the shoreline;
- Preserve, maintain and, where desirable, improve and restore shoreline open space and scenic resources; and
- 4) Encourage those developments which are not coastal dependent to locate in inland areas.

Discussion:

The view plane along the coastal zone will be affected. The 7-story hotel will be visible from various high points along the coastline. The development, is dependent on the location because of the zoning designation and its proximity to the shoreline which enhances its use to a visitor from outside the island or to the local resident who wants to utilize their unit as a vacation residence.

COASTAL ECOSYSTEMS

Objective: Protect valuable coastal ecosystems from disruption and minimize adverse impacts on all coastal ecosystems.

Policies

- 1) Improve the technical basis for natural resource management;
- Preserve valuable coastal ecosystems of significant biological or economic importance;
- Minimize disruption or degradation of coastal water ecosystems by effective regulation of stream diversions, channelization, and similar land and water uses, recognizing competing water needs; and
- 4) Promote water quantity and quality planning and management practices which reflect the tolerance of fresh water and marine ecosystems and prohibit land and water uses which violate State water quality standards.

Discussion:

The water quality should not be adversely affected; as identified in the Final EIS, subsection 5.5, item (a), water quality is presently being adversely affected by the present cesspools. The proposed project intends to utilize a private sewage treatment plant which will provide the sewage generated by the project with secondary treatment. The effluent will be disposed in injection wells which have been approved by the Department of Health. Prior to certifying the plant for use, the Department of Health requires a monitoring of the effluent to insure that the effluent meets the standards set by Chapter 38 relating to sewage treatment plants.

ECONOMIC USES

Objective: Provide public or private facilities and improvements important to the State's economy in suitable locations.

Policies

- Concentrate in appropriate areas the location of coastal dependent development necessary to the State's economy.
- Insure that coastal dependent development such as harbors and ports, visitor industry facilities, and energy generating facilities are located, designed, and constructed to minimize adverse social, visual, and environmental impacts in the coastal zone management area; and
- Direct the location and expansion of coastal dependent developments to areas presently designated and used for such development and permit reasonable long-term growth at such areas, and permit coastal dependent development outside of presently designated areas where
 - a) Utilization of presently designated locations is not feasible;
 - b) Adverse environmental effects are minimized; and
 - c) Important to the State's economy.

Discussion:

Policies:

- 1) The project is not in an area of concentration of development. However, there are two other hotels in the area.
- 2) Environmental impacts are described in the Final EIS document.
- 3) The project site is being developed because of its desirable location and the H-l zoning of the property.

COASTAL HAZARDS

Objective: Reduce hazard to life and property from tsunami, storm waves, stream flooding, erosion, and subsidence.

Policies

- Develop and communicate adequate information on storm wave, tsunami, flood, erosion, and subsidence hazard;
- 2) Control development in areas subject to storm wave, tsunami, flood, erosion, and subsidence hazard;
- 3) Ensure that developments comply with requirements of the Federal Flood Insurance Program; and
- 4) Prevent coastal flooding from inland projects.

Discussion:

Information on flooding and tsunamis are provided in the text of the Final EIS. The site will be graded to prevent flooding of the sewage treatment plant. The hotel will be built so that the living units are above the second floor (so as to prevent flooding).

MANAGING DEVELOPMENT

Objective: Improve the development review process, communication, and public participation in the management of coastal resources and hazards.

Policies

- Effectively utilize and implement existing law to the maximum extent possible in managing present and future coastal zone development;
- 2) Facilitate timely processing of application for development permits and resolve conflicting permit requirements; and
- 3) Communicate the potential short and long-term impacts of proposed significant coastal developments early in their life cycle and in terms understandable to the general public to facilitate public participation in the planning and review process.

Discussion:

These management objective and policies are not applicable to the proposed project.