PLANNING DEPARTMENT

CITY AND COUNTY OF HONOLULU

650 SOUTH KING STREET

FRANK F. FASI MAYOR 193 JUN 30 ALL 42 OFC. OF English OUALITY General



ROBIN FOSTER CHIEF PLANNING OFFICER ROLAND D. LIBBY, JR,

DEPUTY CHIEF PLANNING OFFICER

June 30, 1993

Honorable Brian J. Choy, Director Office of Environmental Quality Control State of Hawaii Central Pacific Plaza 220 South King Street, 4th Floor Honolulu, Hawaii 96813

Dear Mr. Choy:

Negative Declaration for a Central Oahu Development Plan Land Use Map Amendment from Public Facility and Preservation to Industrial, <u>TMK: 9-6-03: 22, 23, & 46, Oahu Hawaii</u>

The Planning Department has reviewed the subject application for a Development Plan Land Use Map amendment and Environmental Assessment for a Laborer's Training Center in Waiawa. We have determined that the subject project does not require the preparation of an EIS and are therefore filing this notice of Negative Declaration.

The subject site is bounded by Waiawa Stream, Kamehameha Highway, Farrington Highway, and Waiawa Access Road. The proposed amendment to the Central Oahu Development Plan Land Use Map would allow the Laborer's International Union of North America to relocate their existing training center from in Halawa Valley to this 3.2-acre site in Waiawa.

Our determination is based on the limited scope of the proposed project and potential environmental impacts on surrounding areas. However, we have notified the applicant that certain unresolved issues remain. These are related to: (1) traffic impact, (2) concerns pertaining to the existing right-of-way and rapid transit alignment, and (3) the City's ownership of an existing parcel that impacts the site.

[O]

Honorable Brian J. Choy, Director Office of Environmental Quality Control June 30, 1993 Page 2

Attached are four copies of the Environmental Assessment and the "DOCUMENT FOR PUBLICATION IN THE OEQC BULLETIN." Should you have any questions, please contact Eugene Takahashi of our staff at 527-6022.

Sincerely,

the Fort

ROBIN FOSTER Chief Planning Officer

RF:lh

Attachments

cc: Wallace Omori, AIA

- 19	3-07-23-0A-FEA- Labrur Training Center JUL 83151993
•	
	WALLACE Y. OMORI, AIA ARCHITECTURE-INTERIORS-SPACE PLANNING
	DAVIES PACIFIC CENTER 841 BISHOP STREET, SUITE 301 Honolulu, Hawaii 96813 Telephone (808) 528-4511
en en	
े. 	
449 - 11 - 22	
) - C. 1 - C. 1 zanz	FINAL ENVIRONMENTAL ASSESSMENT
	FOR
] - W 	LABORERS' INTERNATIONAL UNION OF NORTH AMERICA, LOCAL 368 AFL-CIO
	June 15, 1993

	INDEX	Pag	je .
etti. Marina oli internationali internationali internationali internationali internationali internationali internation	Section I: Section II:	Background	1 3
	Section III:		5
	Section IV:	Federal, State and City Plans and Programs Involved	б
•	Section V:	Impacts	7
i	Section VII:	Summary Sheet	17
	Section VIII:	Notification Requirements	18
-•	Map 1:	Island of Oahu	19
	Map 2:	Location Map: Waipahu and Pearl City Districts	20
	Map 3:	Тах Мар	21
	Map 4:	Property Boundaries - 1" = 1000'	22
	Map 5:	Development Plan Designation	23
	Мар б:	Proposed Mass Transit Route	24
 	Map 7:	Proposed Mass Trasit Route - Topographic Survey	25
	Map 8:	Zoning Designation	26
 ;	Map 9:	Topographic Survey Map	27
	Map 10:	Department of Transportation Map	28
••	Map 11:	Proposed Facilities Schematic Plan .	29
	Appendix:	Comments Received and Replys to Agencies	3Ø
· · ·			
-			

APPLICATION FOR DEVELOPMENT PLAN AMENDMENT AND ENVIRONMENTAL ASSESSMENT

I. Background A. Essential Information 1: Applicant: Laborers' International Union of North America, Local 368 AFL-CIO • • •• • 1 1617 Palama Street Honolulu, Hawaii 96817 Tel: 841-5877 Landowner: Laborers' International Union 2. of North America, Local 368-AFL-CIO 1617 Palama Street Honolulu, Hawaii 96817 Tel: 841-5877 3. Request: Development Plan amendment from Public Facilities to Industrial. 4. Area: 3.261 acres plus road and less mass transit right-of-way. 5. Location: Between the Pearl City and Waipahu districts, east of the H-1/H-2 interchange, between Kamehameha Highway ramp to Waipahu, Farrington Highway ramp to Pearl City, Waiawa Overpass Road and Waiawa Stream. 6. Address: 96-138 and 96-150 Farrington Highway Pearl City, Oahu, Hawaii 7. TMK: 9-6-03: parcels 22, 23, and 46 plus road right-of-way indicated on Map 10 and less the mass transit right-of-way (See Map 3). The road right-of-way within the property boundaries is owned by the City and County of Honolulu. The right-of-way outside of the property boundaries is owned by the State of Hawaii. 8. Existing Use: Vacant Land. 9. State Land Use: Urban. 10. Development Plan Designation: Land Use Map - Public Facilities & Preservation. See Map 5. Public Facilities Map - Mass Transit. See Map 6 & 7. . . Page 1

1.2

11. Zoning: R-5 Residential. See Map 8. B. Description of the property 1. Property boundary: The property is bounded on the north and south sides by the west-bound and ÷ south sides by the west-bound and east-bound ramps connecting Pearl City and Waipahu. It is bounded on the east by Waiawa Stream and on the west by Waiawa Overpass Road. The Rapid Transit right of way encroaches slightly into the property on the southern edge. (See maps 3 & 7) 2. Topography: The property consists of two generally flat areas divided by a paved road and sloping down to Waiawa Stream. Features include various trees, overgrown shrubs and weeds, and the stream. Elaborate on existing uses: 3. Parcels are presently vacant and unproductive, as all structures have been demolished. 4. Slope: Property slopes down towards Waiawa Stream with two generally flat terraces. High point on the property is elevation 50.07 feet and low point of elevation 2.54 feet (bottom of Waiawa Stream). The buildable area elevation is between elevations 22.00' and 30.00 feet. 5. Soils: Varying types of soil includes light brown silty soil, backfill, and asphalt and concrete paved areas from previous uses. Property has been since vacated and used as dumping grounds for debris from construction demolition, etc.

II. Development Proposal:

· · ·

۰.

. .

.'

7

A. Applicant's Proposed Use of Property:

Applicant proposes to relocate the Hawaii Laborers' Training Center presently located in Halawa Valley on land leased from the Queen Emma Foundation. The Training Center is a vocational school funded by a Labor/Management contract where the following courses are taught. where the following courses are taught:

Day Courses:

Blueprint reading. Trenching, shoring and laying sewer and drain lines. Hand excavation and laying water lines. Concrete training. Air tools and gas engines.

Erect scaffolding and plaster & mason tender.

Part-time Courses: First aid and CPR. Flag person for traffic control at construction sites. Occupational Safety & Health standards. Operating Fork lift.

Asbestos removal. Landscaping, fertilizer and pesticides. Truck driving. Back training, physical fitness and nutrition.

Literacy training.

Full time courses are conducted Monday thru Friday between the hours of 7:00 AM to 3:00 PM. A maximum of two classes with 8-12 students each are conducted at any one time. Part-time courses are conducted evenings, between 6:00 and 8:00 PM and on Saturdays between 7:00 and 11:00 AM. A maximum of three classes with 20 students each are conducted at any one time. Total full time staff is 5 persons.

Accessory uses to the Training Center proposed for the property are administrative offices, multi-purpose room for large functions, toilets, boarding rooms for off-island members, and custodian/security guard living quarters.

The proposed project will be a one-story clustered type structure with partial basement to take advantage of the sloping grade, and will comply with all current city and county zoning codes and Federal ADA accessibility requirements. The Applicant will pursue purchasing the road right-of-way from the City and County of Honolulu. The Applicant will also subdivide and consolidate the parcels upon receiving approval of this amendment and appropriate zoning. Dedication of the mass transit right-of-way will be included in the subdivisioⁿ.

• •

٠.

·•••

B. Development Timetable:

The land owner has given notice to the Training Center to vacate their existing location in 1995. Therefore completion of the proposed facility by late 1994 is desirable.

C. Approximate Cost:

. . .

.

۰.

:

i

Proposed facilities construction cost will be approximately \$2,000,000.00.

Need for Proposed Development: III.

A. Public problem or need:

The State of Hawaii's vocational school system does not provide courses for the specialized subjects listed above. This school provides an • opportunity for those willing to advance themselves to take courses not avaliable anywhere else and at no cost. Approximately 15%-20% of those taking courses did not graduate from high school and many are aliens from a foreign country. The Laborers' International Union of North America, Local 368 AFL-CIO is the only construction union that does not require its members to graduate from high school.

B. Intended market:

• ...•

....

• • • • •

> Member firms of the following organizations will have their employees attend the school:

1. General Contractors Association of Hawaii

2. Building Industry Labor Association

3. Masons Contractors Association of Hawaii

4. Pacific Bureau of Lathing & Plastering Inc.

5. Landscape Industry Contract Council

6. Environmental Contractors

C. Designated use vs. proposed use:

The designated use will leave the land vacant, unproductive and an eyesore. The proposed use will educate members of our community, will provide a social gathering place for its members and be landscaped and maintained to the high standard of the organization (the Union's existing headquarters on Palama Street is the example).

Federal, State and City Plans and Programs Involved: IV.

A. Federal: National Flood Insurance Program.

B. State: B. State:
1. State Land Use District: Urban District.
2. State Functional Plans: Complies with Plan.
3. Department of Transportation: Sale of
3. Department land to applicate. ••• •..• . remament land to applicate.

C. City: 1. General Plan:

- Population no impact I.
- Economic Activity II.
 - Objective E, Policy 1: The proposed project will allow continuation of training services for workers entering the construction industry.
 - Natural Environment no impact
- III. Housing - no impact IV.
- Transportation and Utilities -no impact v. Energy - not applicable VI.
- Physical Development and Urban Design The proposed project will improve the VII. physical character of the site,
- Public Safety: no impact VIII. Health and Education, Objective B, Policies 1 and 2: The proposed IX. project will provide training in areas not covered by Hawaii's vocational schools, at no cost to the students, many who are foreign aliens or lack a high school diploma. The facility will provide both day and night classes, as well as a multi-purpose room that will support various functions at night or on weekends.
 - Culture and Recreation: no impact х.

2. Development Plan:

- a. Common Provisions: Annual Amendment
- Review amend Land Use Map. b. Special Provisions: Not applicable.
- c. Land Use Map: Public Facility & Preservation (Waiawa Stream).
- d. Public Facilities Map: Mass Transit Right-of-way.
- e. Others: none

V. Impacts:

.

·1.

3.

4.

•

A'. Demographic impacts:

Residential population: No impact. Visitor population: No impact. Character or culture of the neighborhood: 2.

> The parcel is located between two major ramps connecting Pearl City with Waipahu. Waiawa Stream is located on the East side of the parcel and forms a natural barrier between the adjacent parcel. Waiawa Overpass Road is located on the West side which is the only vehicular access side to the parcel.

The proposed mass transit line will further separate the parcel from the Residential designated parcel on the South side. The distance to the closest adjoining parcel is approximately 100 feet and include the ramp and mass transit right of way.

Adjacent properties are currently designated Commercial, Industrial, Agricultrual, Medium Density Apartment, Preservation and Residential on the Development Plan. The numerous designations indicate the area is in transition and no single type dominates the area. The Highway system further physically separates the existing uses. The nature and location of the site, combined with the current zoning of its adjacent parcels, make the site inappropriate for residential use.

The parcel is essentially an island and any development will be self-contained. Waiawa Stream will remain untouched. The development will have no impact on the character or culture of the neighborhood.

Displacement: No person is being displaced.

5. Other Social Impacts: The proposed relocation of the existing school will allow the continuation of the much needed education for the Union's membership.

.Economic impacts: •.... Economic growth: No impact, as the proposed 1. project is non income-generating.

. '

- 2. Employment: No impact, as the school is being relocated and no new permanant jobs will be created. The construction phase of the project will create employment for those working on the project.
- з. Government revenues (taxes): No impact, as the Union is a non-profit organization. Sale of land to the applicant will reduce maintenance and libility cost.
- Location vis-a-vis intended market: 4. No impact.
- C. Housing impacts:
 - Increase supply: No impact. 1.
 - 2. Affordable units: No impact.
- D. Public Services:

و. ाल्ह

j-1-1

1.78

1.44

7

1. Access and Transportation:

a. Impacts: Access to the parcel is permitted from the Waiawa Access Road (West Side) only. Morning Traffic after 7:00 a.m. on this road is very heavy due to the community college. The Department of Transportation has expressed concerns about access to the site and potential traffic impacts generated by the proposed project. A Traffic Impact Analysis Report is currently being prepared by Pacific Planning and Engineering, Inc. to address these concerns.

b. Mitigative measures: Roadway improvements recommended in the report to mitigate traffic impacts will be implemented, subject to approval by the Department of Transportation for all work:
Within the State Highway right-of-way.

The proposed school's maximum day population of 29 including instructors, the 7:00 AM start of class time, and percentage of the students arriving by bus or car-pooling, all contribute to minimizing the school's impact on the early morning traffic.

Night time or weekend use of the multi-purpose facility should have no impact on traffic, due to the hours, and the site is large enough to accommodate all vehicles requiring parking.

2. Water:

- a. Impacts: Water usage for the proposed facility is very low except for fire protection. The Board of Water Supply has indicated that the existing off-site water system cannot provide adequate fire protection for the proposed project.
- b. Mitigative Measures: The proposed facility will be required to construct and pay for a new fire hydrant to be located within 125 linear feet of the site as well as the extension of the 12" main located on Kuala Street near Kamehameha Highway to the project site. Installation of the fire hydrant will benefit surrounding properties as the area currently does not have water for fire fighting.

The project will also comply with all additional Board of Water Supply requirements and standards in regards to water charges, water meters, backflow prevention devices, etc.

3. Wastewater:

- a. Impacts: The project site is served by the Honouliuli Sewer Treatment plant, which presently services areas between Makakilo, Ewa, Halawa and Mililani. The nearest existing sewer line is located at Kuala Street. The daily wastewater generated by the proposed project for normal everyday use will have no impact on the existing sewer system.
- b. Mitigative Measures: In order to access the existing sewer system, the project will construct and pay for a sewage pump system and extension of the line on Kuala Street. If this is not feasible, or if the city's existing system is inadequate due to lack of capacity, an alternate solution is to install a private system, subject to Department of Health approval. The private system will not have any effect on Waiawa Stream. Preliminary discussion with the Department indicates the private system may be possible depending on the amount of sewage the project generates.

4. Drainage:

[...]

- a. Impacts: On-site water presently flows into Waiawa Stream. The proposed project will not alter the flow pattern, with only storm water entering the stream. The proposed project will not produce any hazardous waste, and there is no danger to the stream.
- b. Mitigative Measures: The project will implement an Erosion Control Plan prior to grading and construction activities to ensure that there will be no adverse effects upon Waiawa Stream.

5. Solid Waste:

. .

a. Impacts:

A. Impacts: The proposed project will generate only consumer type rubbish, ie. paper, plastic, etc. Solid waste resulting from the various training courses involving concrete work will also be produced. No industrial type or hazardous waste will be generated.

b. Mitigative Measures:

All solid waste generated from training and washing of equipment, will be drained into a sump. Clean-up and disposal of the sump contents, as well as disposal of other solid wastes will be performed by commercial means.

6. Schools: The proposed project will provide vocational education and will have no impact on the existing school system's enrollment.

- 7. Parks: The proposed project will have no impact on recreational facilities in the vicinity.
- 8. Police: There will be no population impact and the facility will have its own security system.

9. Fire: Fire protection services from Pearl City and Waipahu engine companies are adequate for the proposed project. Installation of the proposed fire hydrant will improve fire protection for the area.

10. Utilities:

- a. Electricity avaliable on site.
- b. Gas not required.
- c. Telephone avaliable on site.
- d. Others none required.

11. Rapid Transit:

. . .

. . .

a. Impacts:

The site of the proposed project includes portions that may be dedicated to the City and County of Honolulu for its proposed rapid transit alignment. Additionally, Waiawa Access Road, which will provide access to the training facility may be improved to serve proposed rapid transit station and its park-and-ride facility. Th exact extents of land to be dedicated depends on final requirements of the rapid The transit alignment, which may be modified.

.

.

b. Mitigative Measures: The actual developed area of the proposed project is only part of the entire site and the siting of the facilities is intended to be flexible, depending on the requirements of the rapid transit alignment. The makai portion of the site, where the rapid transit is currently planned for, is not being intended for the main training facility. The areas closest to Waiawa Access Road is planned for parking, which can be easily modified.

As an alternative, the siting of the facility can be easily modified to accomodate a land exchange involving the dedicated areas, or a modification or relocation of the intersection of Waiawa Access Road and Farrington Highway.

.....

- 12. List of Agencies consulted: Note: An asterisk (*) beside the agency been received by the time of printing of this document. Copies of these responses are included the end of this environmental assessment.
 - a. Federal Agencies:
 - * Dept. of Agriculture, Soil Conservation Service
 - * Dept. of the Air Force Dept.of the Army, Director of Public Works

. Dept. of Commerce, National Marine Fisheries Service Dept. of the Interior, Fish and Wildlife Service * Dept. of the Navy, Naval Facilities Engineering Command b. State Agencies: •••••; : • . . : Commission on Water Resource Mgt. * Dept. of Accounting and General Services Dept. of Agriculture * Dept. of Business, Economic Development and Tourism, Land Use Commission * Dept. of Education * Dept. of Hawaiian Home Lands Dept. of Health Dept. of Human Services * Dept. of the Land and Natural Resources, Historic Preservation Division * Department of Transportation Leeward Community College Office of State Planning c. City and County Agencies: * Board of Water Supply Building Department Dept. of Budget * * Dept. of Finance * Dept. of Housing and Community Development * Dept. of Human Resources * Dept. of General Planning * Dept. of Land Utilization * Dept. of Parks and Recreation Dept. of Public Works * pept. of Transportation Services * Fire Department * Police Department d. Independent Agencies: American Institute of Architects Hawaii's Thousand Friends League of Women Voters * Pearl City Neighborhood Board Waipahu Neighborhood Board Page 13

•

] _____

E. Environmental impacts:

1. Noise:

-

a. Impacts: The existing project site is currently exposed to high noise levels generated by the surrounding highways, roads, and off-ramps. The site itself currently generates no noise.

Indoor classes will not generate any noise. Potential sources of noise from the facility will be outdoor training activities, including power tools and small gas engines, jack hammering, compacting, sawing, etc. Nighttime functions in the Multi-purpose Room may also generate noise.

b. Mitigative Measures: Noise generated by the equipment used for outdoor training are within the Occupational Safety and Health Administration (OSHA) established noise level allowances. Outdoor training noise will be buffered from the surrounding areas by landscaping designed to absorb or disperse the impact. Additionally the existing highway traffic noise will offset the noise generated by the facility. As an alternative, the training facility may investigate ways of holding more classes indoors to contain the noise.

Noise generated by functions held in the Multi-purpose Room will be contained by the room itself or will be buffered by designed landscaping. Additionally, potential noise will be offset by highway traffic noise and further controlled by limiting hours of use in the Multi-purpose room.

2. Air Quality:

• • • • •

a. Impacts:

The site is currently exposed to motor vehicle traffic emissions from the surrounding highways. Potential sources of short term air quality impact from the proposed project will be the construction of the facility. Sources of long term impact will be activities of the outdoor classes, including sawing, jack hammering and sand blasting.

• • • • •

- b. Mitigative Measures During contruction, means will be taken to control dust, including erection of temporary barriers and watering of affected areas. During outdoor classes, periodic water spraying of the affected areas will mitigate dust emissions. Additional means include holding classes indoors whenever possible and using alternative methods of teaching classes.
- 3. Compatibility with surrounding environment: The immediate surrounding area consists of highways with pockets of old residences located on the north and south sides across the highway. Other uses and zoning within a 1,000 feet radius include Agricultural, Industrial, Commercial, and Medium Density Apartments. The proposed facility, being a low density two story building with open parking, will be compatibable with all of the uses listed above.
- 4. Historic and archaeological resources: There is no known historic or archaeological value to the parcel. The site has been occupied previously. In the event that anything of possible significance is discovered on the site, the Department of Land and Natural Resources will be contacted immediately, and all operations halted until the findings are verified.
- 5. Natural resources:
 - a. Water resources No impact, as parcel is small and near the ocean.

b. Flood Plane management - Waiawa Stream is within the Flood Plane. Project development will be above the Flood Plane and Waiawa Stream will be untouched. The project will Stream will be untoucned. The project will implement an Erosion Control Plan prior to grading activities to ensure that there will be no adverse effects upon Waiawa Stream. Design of the project will include permanent methods of preventing runoff from the facilities from entering Waiawa Stream.

•

•

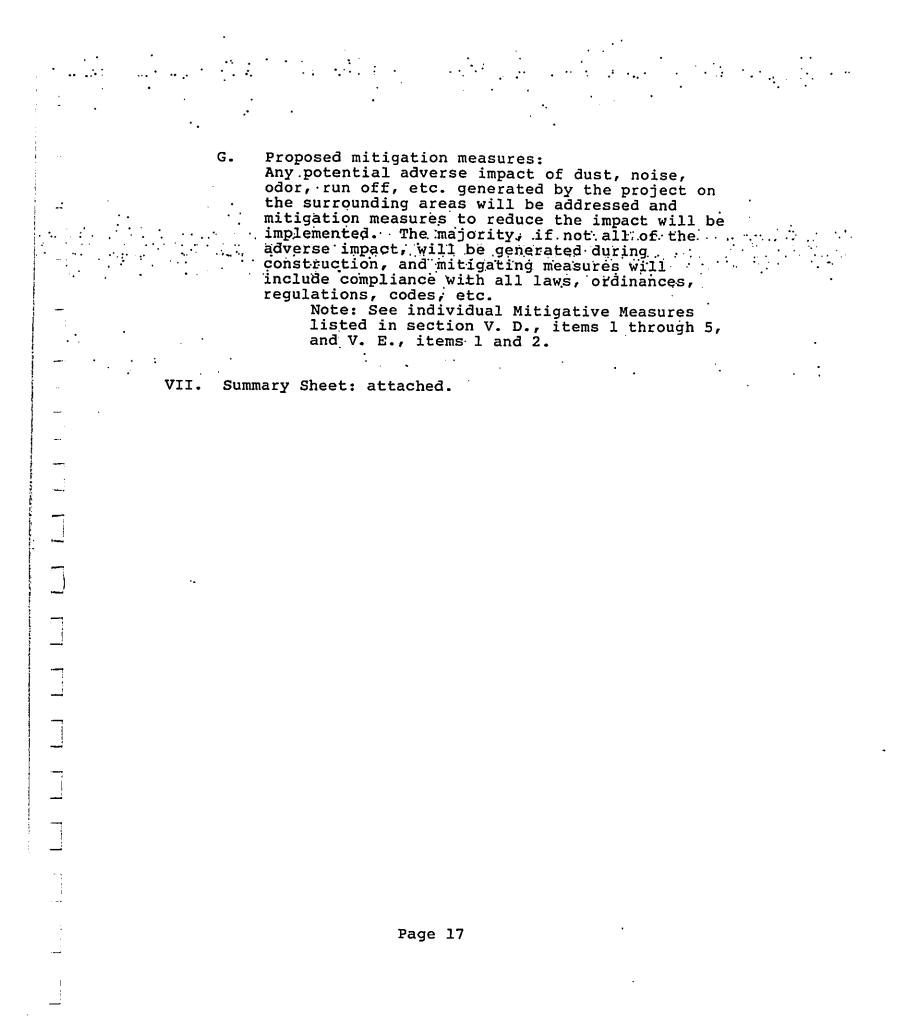
· . . ·

. . . .

- c. Wetlands protection no impact.
- d. Coastal zone management not applicable.
- e. Unique natural features none. f. Vegetation and animal life none.
- g. Agricultural Lands not applicable.
- h. Open Space Parcel is remnant land from the Freeway and is considered Open Space. The parcel is undesireable Open Space for recreational use due to its location, size, and shape. The proposed low density use will maximize open space and minimize impact on Open Space.

6. Hazards:

- a. Nuisances and site safety no impact. b. Thermal explosive - not applicable.c. Airport clear zone - not applicable.
- Alternatives considered: Other parcels in Waianae, Kahaluu, and Maui, all without F. appropriate zoning, were considered. Large parcels with zoning permitting vocational school are not avaliable except for a very high price. The high cost of zoned parcels, the present unproductive use of this parcel and primarily its location, made this parcel attractive and convinced the Union, a non-profit organization, to pursue amending the Development Plan and the rezoning.



. . . . ·. : ·· and the second second а ко**бек измекта свравникуна стравет на конио чеко**чекиета, комата настраниета конскително сополно кож кото се со and a second of the second DGP REF. NO.: MAP REF. NO.: DP-3 NB AREA: WAIPAHU . • PEARL CITY TMK: 9-6-03:22,23,46 a sa sa sa sa **sa sa sa s**a sa sa sa sa sa • ÷ CENTRAL OAHU . DEVELOPMENT PLAN LAND USE AMENDMENTS BEING CONSIDERED • : . : <u>Amendment/Project Information</u> Amendment Request: Amend Land Use designation from Public Facilities to Industrial. :. ". "----- vedat Location: Waiawa, Oahu, Hawaii - bounded by Waiawa Stream to the East, Farrington Highway to the South, Waiawa Access Road to the West and Kamehameha Highway to the North. Address: 96-150 Farrington Highway. Owner/Developer: Laborers' International Union of North America, Local 368 AFL-CIO Basis for Request: Annual amendment review. Type of Project: Vocational School with accessory uses. Impact on Provision of Housing: None. Present Plan/Zoning Designations Existing Conditions State Land Use: Land Use: Public Facilities & Urban. Preservation DP Public Facilities Map: Structures: Mass Transit. None DP Special Provisions: ALISH: None. Soil Features: Zoning: R-5 Varying types Possible Constraints:

.

•---- •

ς.

VIII. Notification Requirements:

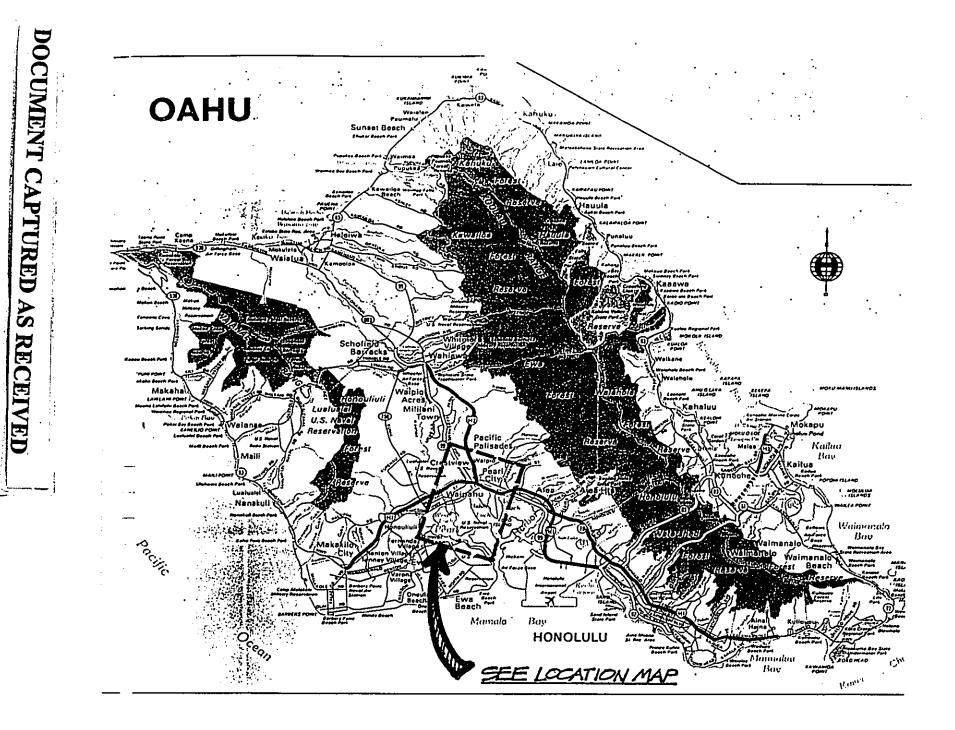
A. Parties notified: See Sheets 12 and 13.

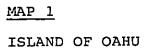
B. Certificaton:

Ordinance 84-1111 states: No application for Development Plan Land Use Map amendment shall be accepted for processing unless the applicant notifies, by mail, all owners, lessees, sub-lessees and residents of the affected property and of each abutting parcel.

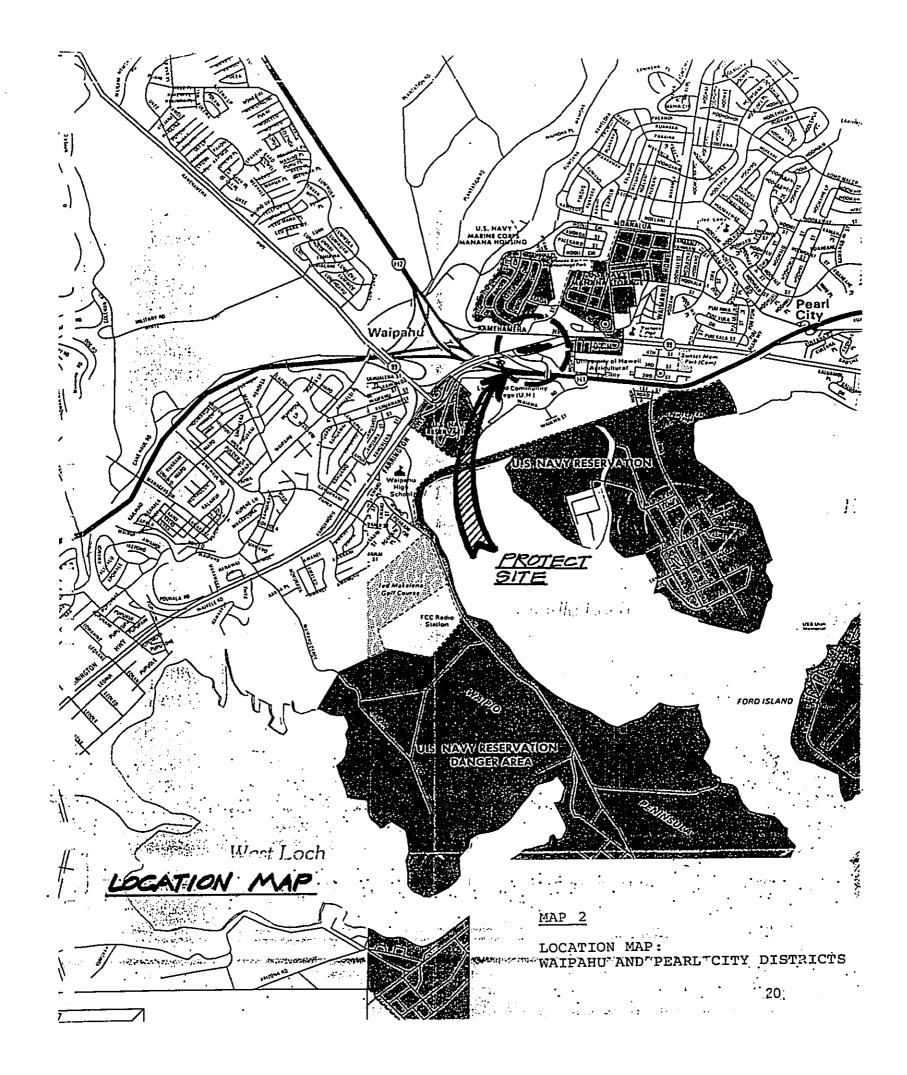
I hereby certify that I have complied with the notification requirement of Ordinance 84-1111.

Berjamin Sepurpo Business Manager/ • • 1 mos Secretary-Treasurer

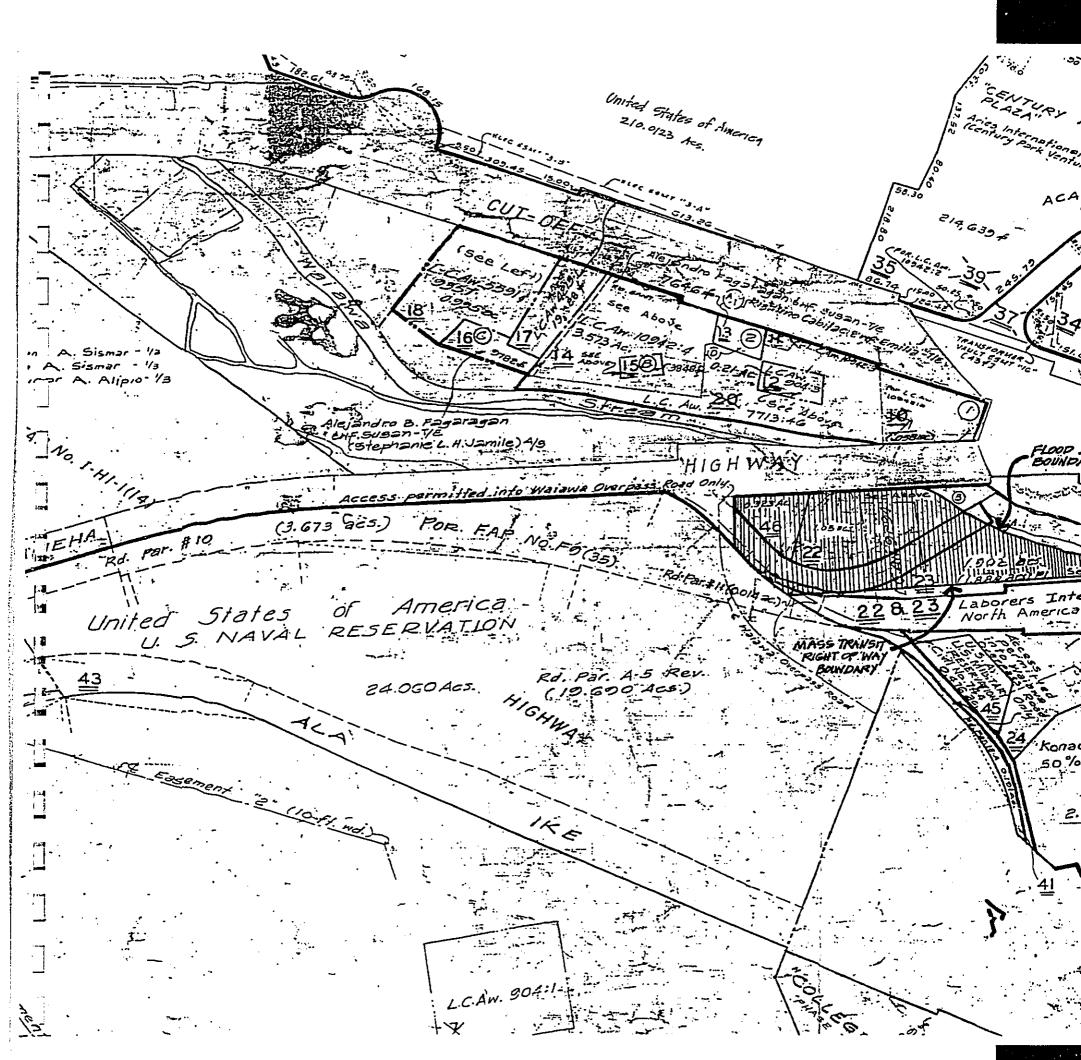




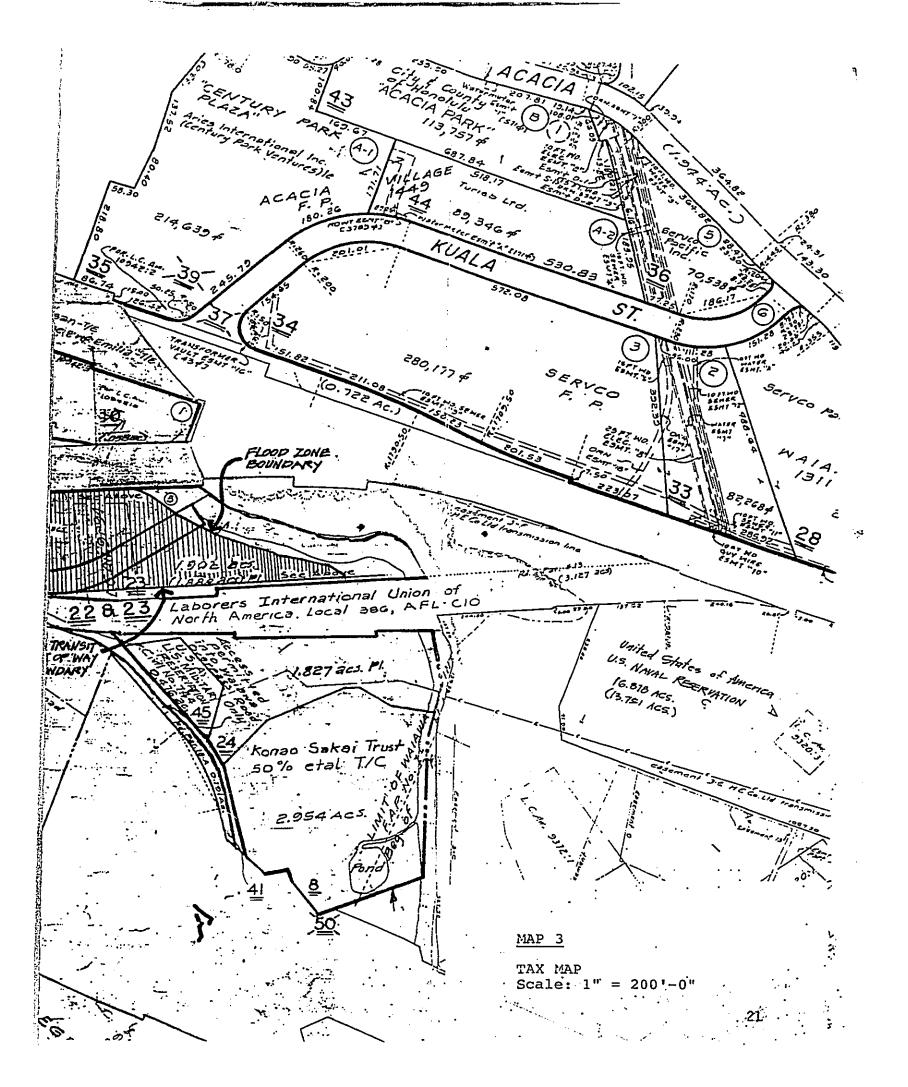





· - · · ·



•• • • •

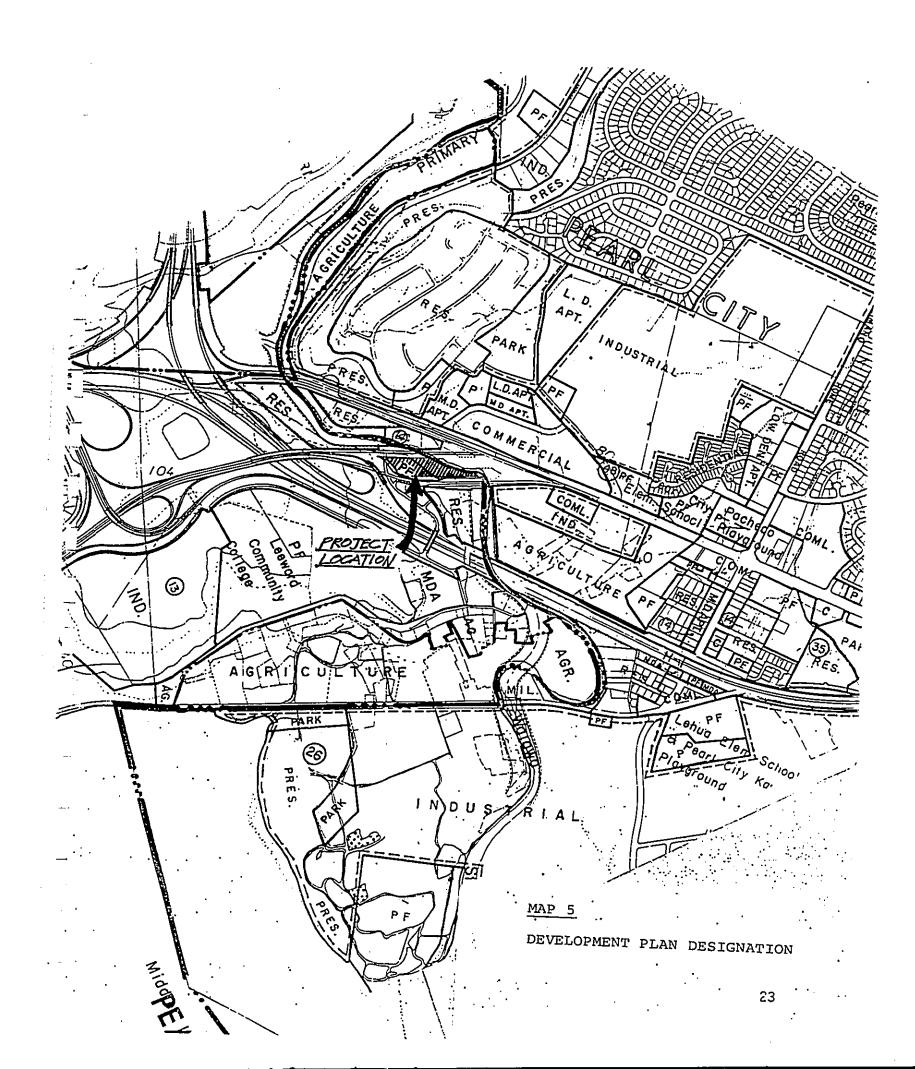




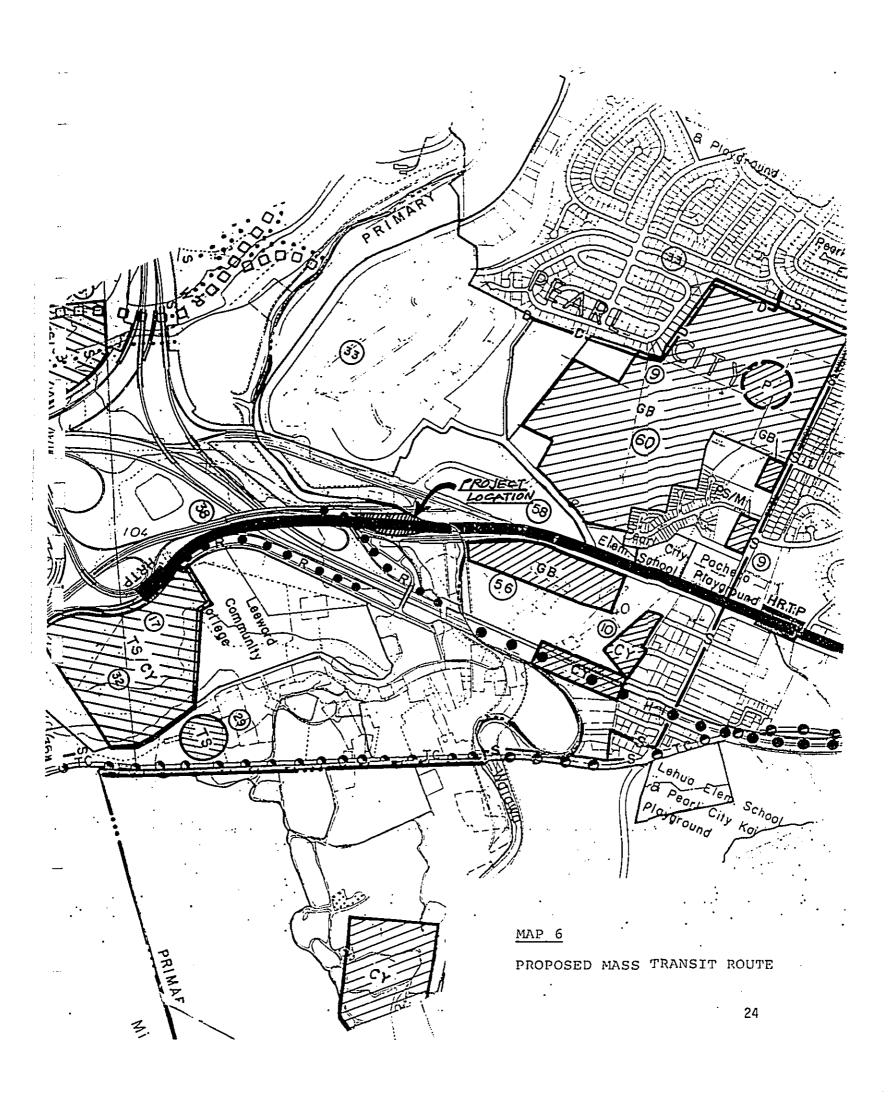
......

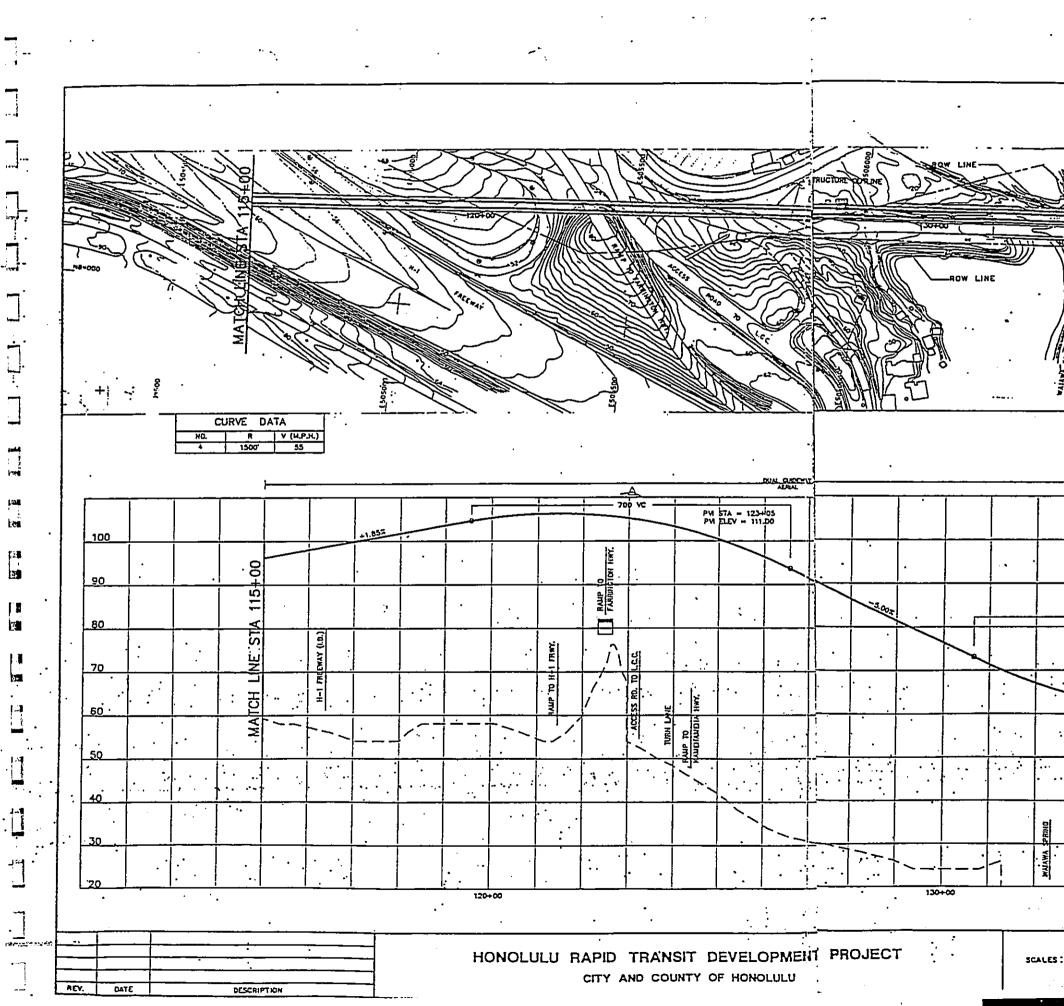
· · → ••••

. .



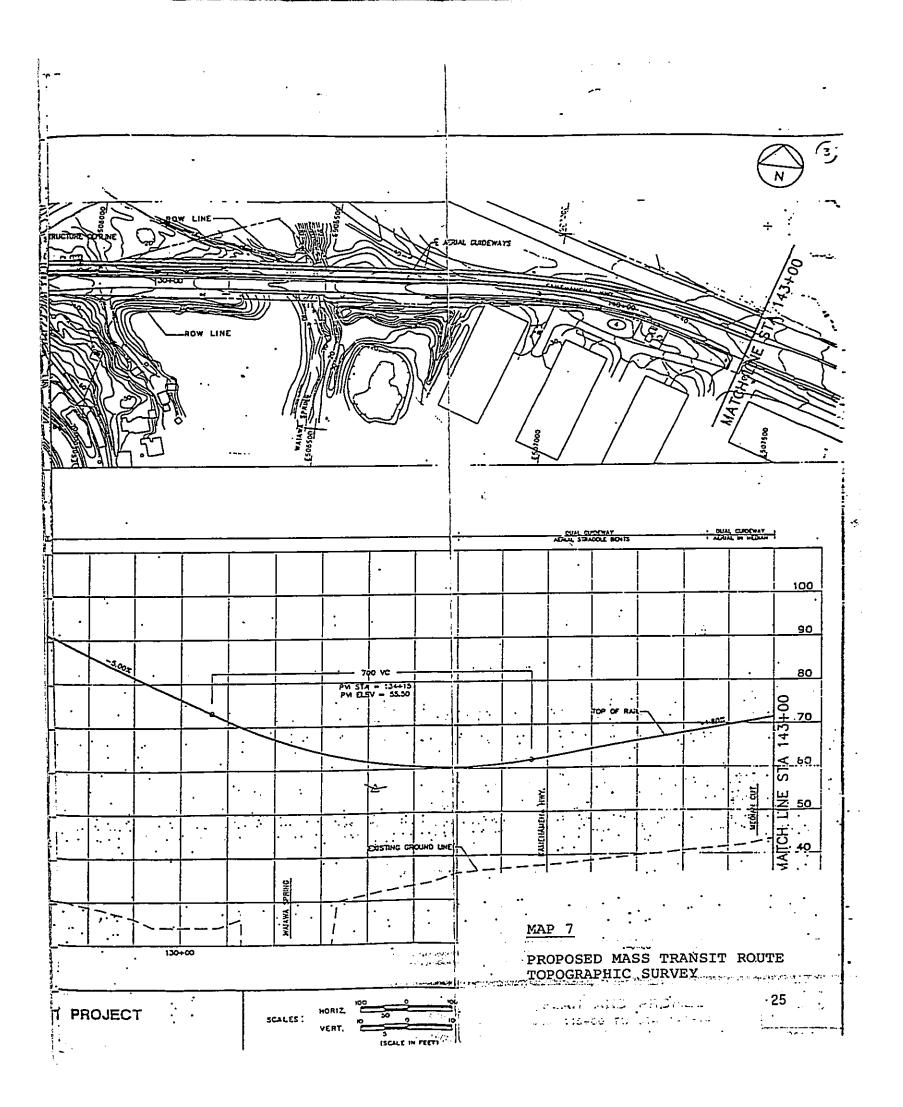
-- ·



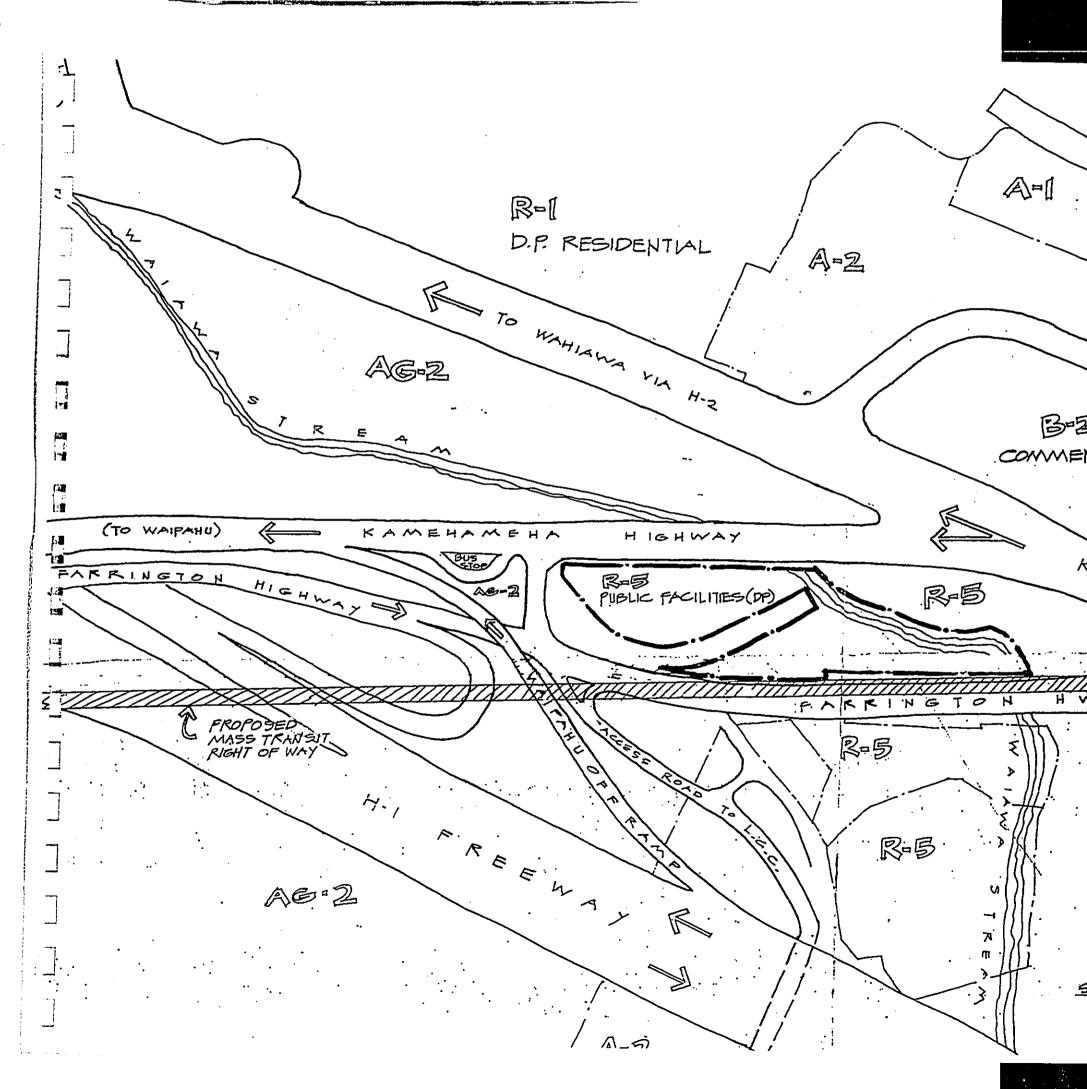


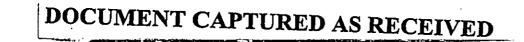
• • •

· - ··



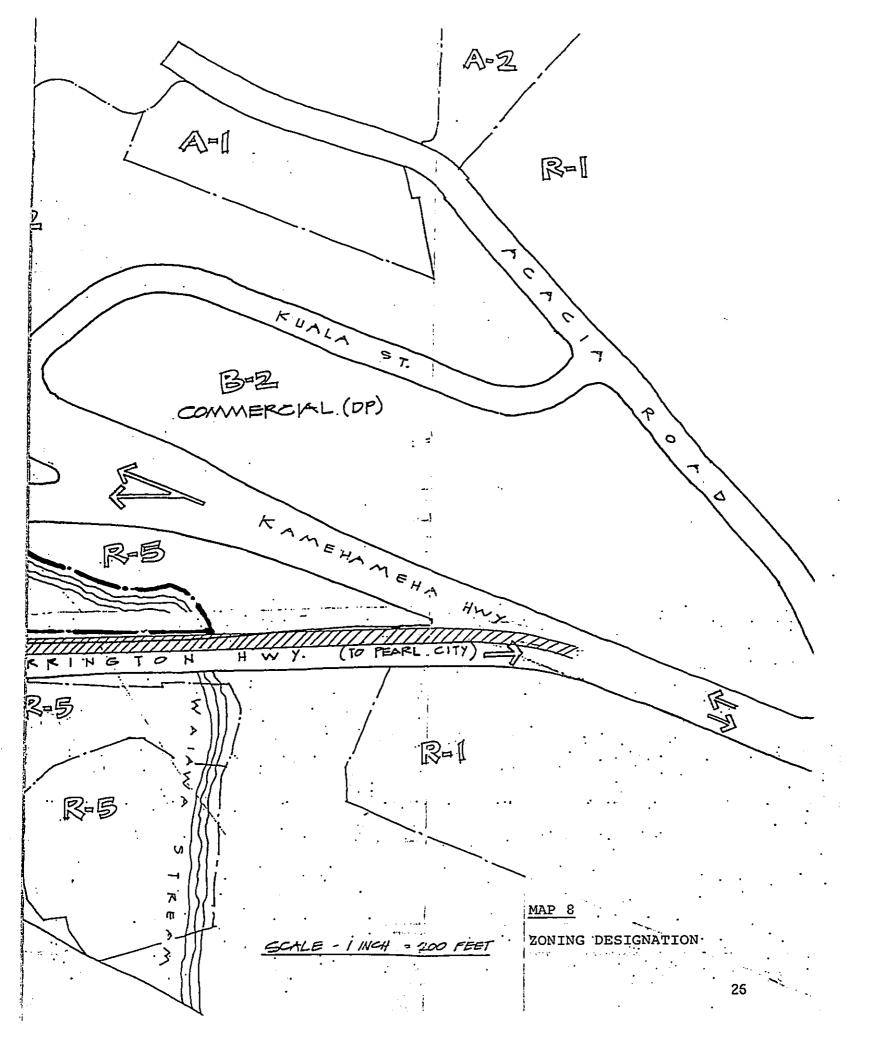
• • • • •

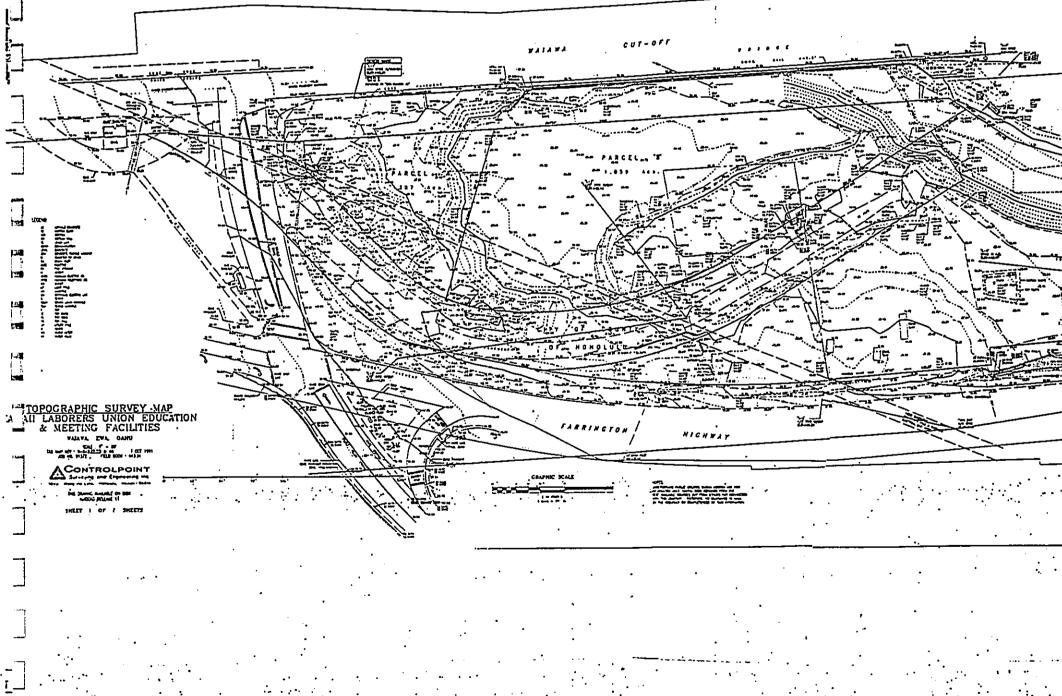




• • • • •

. . _ . .

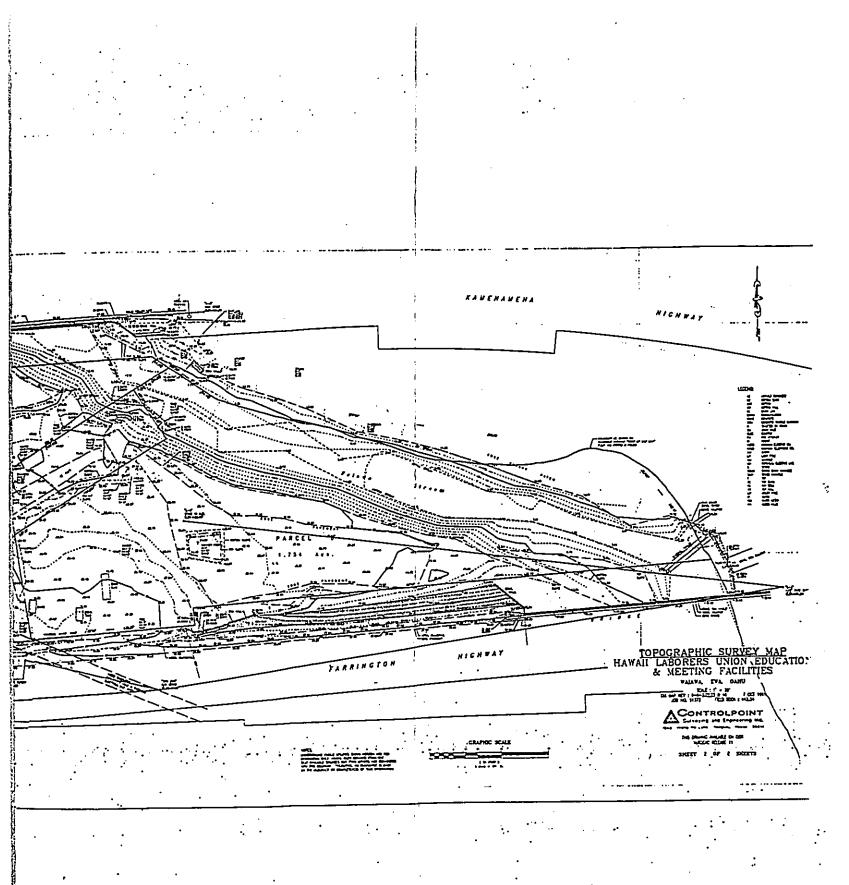






•••

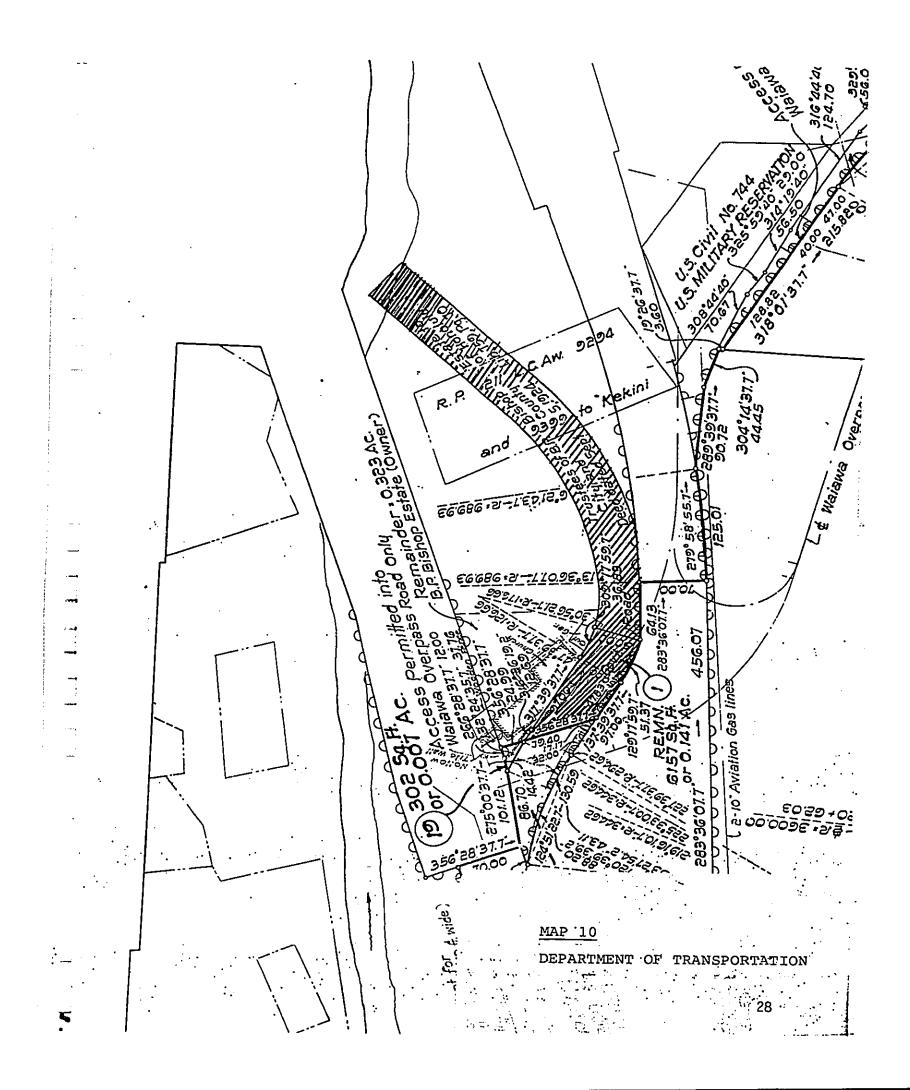
- -

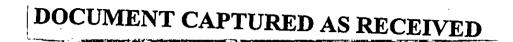



MAP 9 TOPOGRAPHIC SURVEY MAP

DOCUMENT CAPTURED AS RECEIVED

- -







Proposed New Facilities for LABORER'S UNION INTERNATIONAL of NORTH AMERICA

WALLACE Y. OMORI, AIA

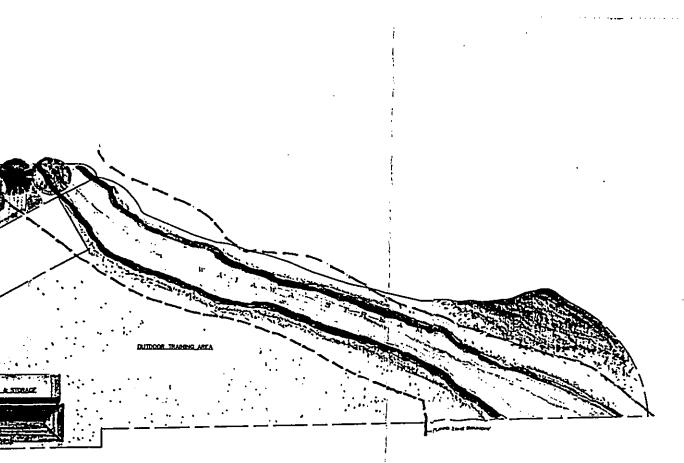
F A RR

DOCUMENT CAPTURED AS RECEIVED

•-- --

•

. . . .



FARRINGTON HIGHWAY

. .

1

W ~ Y

•. • •

<u>MAP 11</u>

PROPOSED FACILITIES SCHEMATIC PLAN

ġ.

-				
	BOARD OF W	ATER SUPPLY		FRANK F. FASI, Mayor
	CITY AND COUNTY OF	F HONOLULU		WALTER O. WATSON, JR., Chairman MAURICE H. YAMASATO, Vice Chairman
	630 SOUTH BERETANI	A STREET		SISTER M. DAVILYN AH CHICK, O.S.F. JOHN W. ANDERSON, JR. REY D. JOHNSON
	HONOLULU, HAWAII 9	6843		REX D. JOHNSON MELISSA Y.J. LUM C. MICHAEL STREET
-			June 8, 1993	KAZU HAYASHIDA Manager and Chief Engineer
	Davies Pa 841 Bish	ace Y. Omori, AIA acific Center op Street, Suite 301 I, Hawaii 96813		
-	Dear Mr.	Omori:		
	Subject:	Plan Amendment and International Union o	7, 1993 on the Application Environmental Assessmer f North America, Local 36 <u>3: 22, 23, 46, Kamehamel</u>	t for the Laborers' 8 Training Facility,
استمر ب				
. j.⊶i	Thank yo training f		o review and comment on	the proposed industrial
t »¶	We have	the following comments	5:	
	1.	required by our Water facilities require a fire the site and be able to The nearest fire hydra applicant will therefor improvements to upgra	System Standards. Our s hydrant to be located with provide a flow of 2,000 nt is located approximated e be required to install the ade the fire protection in	hin 125 linear feet (l.f.) of gallons per minute (gpm). y 700 l.f. away. The e necessary water system
	2.			he applicant will be required the fire flow to 4,000 gpm.
	3.	Application is submitte available, the applicant	er will be determined whe ed for our review and app t will be required to pay o nsmission and daily storag	oval. If water is made ur Water System Facilities
<u> </u>				
_				

 \overline{Pure} Water . . . man's greatest need – use it wisely

. . .

i

ŕ

Ż

Ę :

......

ì

÷

į.



Mr. Wallace Y. Omori Page 2 June 8, 1993

, r

. 1....

1-----

_ 4

- 4. If a three-inch or larger meter is required, the construction drawings for the installation of the meter should also be submitted for our review and approval.
- 5. The on-site fire protection requirements should be coordinated with the Fire Prevention Bureau of the Honolulu Fire Department.
- 6. Board of Water Supply approved reduced pressure principle backflow prevention assemblies will be required after the water meters serving the facility.

If you have any questions, please contact Roy Doi at 527-5235.

Very truly yours,

FOR KAZU HAYASHIDA Manager and Chief Engineer



	WALLACE Y. OMORI, AIA
	ARCHITECTURE-INTERIORS-SPACE PLANNING
-	DAVIES PACIFIC CENTER 841 BISHOP STREET, SUITE 301 JUNE 15, 1993 HONOLULU, HAWAII 96813 TELEPHONE (808) 528-4511
	Kazu Hayashida Manager and Chief Engineer Board of Water Supply City and County of Honolulu 630 South Beretania Street
	Project: Laborers' International Union of North America, Local 368 Subject: Final Environmental Assessment
I	Forwarded herewith is one copy of the Final Environmental Assessment FEA for the above project. Thank you for reviewing and responding to the Application for a Development Plan Amendment and Environmental Assessment, submitted to you earlier.
Vera	Comments in your letter dated June 8, 1993 will be addressed as follows:
	 A new fire hydrant will be installed within 125 feet of the site to provide 2000 GPM to upgrade fire protection services to Board of Water Supply standards. Drawings will be submitted for review. There will be no industrial uses at the site. The project will pay all applicable Water System Facility Charges upon approval of the Building Permit
	 Application. 4. Drawings for installation of a water meter will be submitted for review should a three-inch or larger meter be required for the project. 5. The on-site fire protection requirements will be coordinated with the Fire Prevention Bureau of the Honolulu Fire Department. 6. A Board of Water Supply approved backflow prevention assembly will be installed between the new meter and any branch.
	Please refer to Section V. D., items 2 and 9, which have been revised to incorporate your comments. Please address any additional concerns your agency may have regarding this project to our office.
÷-	

.

If there are any questions, please feel free to call me.

Very truly yours,

Wallace Y. Opori, AIA xXc Laborers Union

_4 I... I I... I --

- .

	BUILDING DEPARTMENT	
		_

CITY AND COUNTY OF HONOLULU

HONOLULU MUNICIPAL BUILDING 650 SOUTH KING STREET HONOLULU, HAWAIL 96813



HERBERT K. MURAOKA DIRECTOR AND BUILDING SUPERINTENDENT

WILLIAM F. REMULAR DEPUTY

PB 93-533

May 24, 1993

Wallace Y. Omori, AIA Davies Pacific Center 841 Bishop Street, Suite 301 Honolulu, Hawaii 96813

Dear Mr. Omori:

FRANK F. FASI

MAYOR

Subject: Application for Development Plan Amendment and Environmental Assessment Laborers' Union of North America, Local 368

We have reviewed subject application and E.A. and have no comments to offer. Thank you for considering us in your review process.

Very truly yours,

HERBERT K. MURAOKA Director and Building Superintendent

cc: J. Harada



. ;

174

WALLACE Y. OMORI, AIA ARCHITECTURE-INTERIORS-SPACE PLANNING

DAVIES PACIFIC CENTER 841 BISHOP STREET, SUITE 301 Honolulu, Hawaii 96813 TELEPHONE (808) 528-4511

June 15, 1993

Herbert K. Muraoka Director and Building Superintendent Building Department City and County of Honolulu 650 South King Street, 2nd Flr Honolulu, Hawaii 96813

> Project: Laborers' International Union of North America, Local 368 Subject: Final Environmental Assessment

Forwarded herewith is one copy of the Final Environmental Assessment (FEA) for the above project. Thank you for reviewing and responding to the Application for a Development Plan Amendment and Environmental Assessment, submitted to you earlier.

Please address any additional concerns your agency may have regarding this project to our office. If there are any questions, please feel free to call me.

Very truly yours, Ç allone Wallace Y. Omori, AIA

x/c Laborers Union

DEPARTMENT OF FINANCE

CITY AND COUNTY OF HONOLULU

HONOLULU, HAWAIL 96813

FRANK F. FASI MAYOR

Í....

الندو • • • •



May 24, 1993

RUSSELL W. MIYAKE DIRECTOR

GLEN S. NONAKA DEPUTY DIRECTOR

Mr. Wallace Y. Omori, AIA Davies Pacific Center 841 Bishop Street, Suite 301 Honolulu, Hawaii 96813

Dear Mr. Omori:

SUBJECT: APPLICATION FOR DEVELOPMENT PLAN AMENDMENT LABORERS' INTERNATIONAL UNION OF NORTH AMERICA, LOCAL 368

This is in response to your letter dated May 17, 1993, regarding the subject unions proposed project at Waiawa.

Please be informed that this portion of former Kamehameha Highway that separates the unions properties is owned by the City and was approved for sale in July, 1990, by the City Council to the then abutting property owners Kurisu & Fergus and Woo. The approved sale price was \$272,175.00.

The roadway property was not sold to the union since they were not agreeable to pay the sale price.

The property is still available for sale.

Sincerely, .

Rumun W. Mugche

RUSSELL W. MIYAKE Director of Finance

RWM:jw

cc: Planning Department



WALLACE Y. OMORI, AIA

DAVIES PACIFIC CENTER 841 BISHOP STREET, SUITE 301 HONOLULU, HAWAII 96813 TELEPHONE (808) 528-4511

June 15, 1993

Russell W. Miyake Director Department of Finance City and County of Honolulu 650 South King Street Honolulu, Hawaii 96813

> Project: Laborers' International Union of North America, Local 368 Subject: Final Environmental Assessment

Forwarded herewith is one copy of the Final Environmental Assessment (FEA) for the above project. Thank you for reviewing and responding to the Application for a Development Plan Amendment and Environmental Assessment, submitted to you earlier.

The City's ownership of the right-of-way separating the subject property is acknowledged and the FEA has been revised to address your comment. Please address any additional concerns your agency may have regarding this project to our office. If there are any questions, please feel free to call me.

Very truly yours,

Kellan Wallace Y. Ombri, AIĂ xXg Laborers Union

ITY		COUN	ITY	OF	HONOLULU
DEPAR	TMENT OF	HOUSING	AND CC	мминт	TY DEVELOPMENT

CITY AND COUNTY OF

650 SOUTH KING STREET. 5TH FLOOR HONOLULU, HAWAII 96813 PHONE: (808) 523-4427 + FAX: (808) 527-5498



E. JAMES TURSE DIRECTOR

GAIL M. KAITO DEPUTY DIRECTOR

Ì,

FRANK F. FASI MAYOR

June 7, 1993

Mr. Wallace Y. Omori, AIA Davies Pacific Center 841 Bishop Street, Suite 301 Honolulu, Hawaii 96813

.

Dear Mr. Omori:

Laborers' International Union of North America, Local 368 AFL-CIO Application for Development Plan Amendment and Environmental Subject: Assessment Pearl City, Oahu

We have no comments to offer on the application for the Development Plan Amendment from Public Facilities to Industrial and Environmental Assessment for the Laborers' International Union of North America, Local 368 AFL-CIO.

Should you have any questions, please contact Jason Ching of our Planning and Analysis Division at 523-4368.

Thank you for the opportunity to comment.

E. JAMES TURSE



WALLACE Y. OMORI, AIA

DAVIES PACIFIC CENTER 841 BISHOP STREET, SUITE 301 Honolulu, Hawaii 96813 Telephone (808) 528-4511

June 15, 1993

E. James Turse Director Department of Housing and Community Development City and County of Honolulu 650 South King Street, 5th Floor Honolulu, Hawaii 96813

> Project: Laborers' International Union of North America, Local 368 Subject: Final Environmental Assessment

Forwarded herewith is one copy of the Final Environmental Assessment (FEA) for the above project. Thank you for reviewing and responding to the Application for a Development Plan Amendment and Environmental Assessment, submitted to you earlier.

Please address any additional concerns your agency may have regarding this project to our office. If there are any questions, please feel free to call me.

Very truly yours,

1---

all Wallace Y. AIA Ombri, ₩d Laborers Union

CITY AND COUNTY OF HONOLULU

STANDARD FINANCE BUILDING 715 SOUTH KING STREET, 2ND FLOOR HONOLULU, HAWAII 96813 • (808) 527-5311

FRANK F. FASI MAYOR

· · · *,

......



May 24, 1993

VICTOR D. GUILLERMO, JR. DIRECTOR

RUDY PACARRO

Mr. Wallace Y. Omori, AIA Architecture-Interiors-Space Planning Davies Pacific Center 841 Bishop Street, Suite 301 Honolulu, Hawaii 96813

Dear Mr. Omori:

SUBJECT:

Application for Development Plan Amendment and Environmental Assessment - Laborer's International Union of North America, Local 368

The Department of Human Resources has reviewed the application packet pertaining to the proposed relocation of the Hawaii Laborers' Training Center and offers the following comments:

(1) We recommend that the applicant consult the State Commission for Persons with Disabilities for information regarding accessible architectural design. This will enable people with disabilities equal access to the specialized programs offered by the Laborers' Union; and,

(2) The Department of Human Resources recognizes the value of employment training/vocational programs as alternative educational resources for the community. We recommend that the applicant coordinate its efforts with other public/private employment training programs such as WorkHawaii, Alu Like and the Department of Labor and Industrial - Department of Education School-To-Work Transition Centers. This will ensure that the specialized programs offered by the applicant will be made available to those desiring such an alternative educational program. Mr. Wallace Y. Omori, AIA May 24, 1993

•--- ·-•

VDG:ds

Page 2

Thank you for the opportunity to comment on this matter.

•

Sincerely,

VICTOR D. GUILLERMO, JR. Director

١.

c:\Local368



WALLACE Y. OMORI, AIA ARCHITECTURE-INTERIORS-SPACE PLANNING DAVIEG PACIFIC CENTER 841 BISHOP STREET, SUITE 301 Honolulu, Hawaii 96813 Telephone (808) 528-4511 June 15, 1993 Victor Guillermo, Jr. Director Department of Human Resources City and County of Honolulu Standard Finance Building 715 South King Street, 2nd Floor Project: Laborers' International Union of North America, Local 368 Subject: Final Environmental Assessment Forwarded herewith is one copy of the Final Environmental Assessment (FEA) for the above project. Thank you for reviewing and responding to the Application for a Development Plan Amendment and Environmental Assessment, submitted to you earlier. Comments in your letter dated May 24, 1993 will be addressed as follows: 1. Plans and Specifications for the project will be thoroughly review to ensure compliance with all the Federal Americans with Disabilities Act (ADA) Ň requirements for all parts of the facility open to [___] the general public. 2. The Laborers Union will investigate all possible efforts to coordinate their training programs with other public and private employment training programs such as those mentioned in your letter. Please address any additional concerns your agency may have regarding this project to our office. If there as If there are any questions, please feel free to call me. [Very truly yours, ---- 4 allare y. llace ÂÎA Onor1,

x/2 Laborers Union

PLANNING DEPARTMENT

CITY AND COUNTY OF HONOLULU

650 SOUTH KING STREET



ROBIN FOSTER CHIEF FLANNING OFFICER

ROLAND D. LIBBY, JR. DEPUTY CHIEF PLANNING OFFICER

 \mathbf{ET}

June 10, 1993

Mr. Wallace Y. Omori, AIA Davies Pacific Center 841 Bishop Street, Suite 301 Honolulu, Hawaii 96813

Dear Mr. Omori:

Development Plan Land Use Amendment for the <u>Proposed Hawaii Laborer's Training Center, 93/CO-4</u>

We have the following concerns regarding the proposed amendment that require clarification:

- 1. The Final Environmental Assessment for the project must be submitted to us on or before June 15.
- 2. The existing right-of-way separating parcels 22 and 23 is City-owned and may not be included in the amendment without authorization. Accordingly, we request that you submit a site plan showing how the separated parcels are to be used. In addition, we also request an explanation of the proposed project's affect on the City's land.
- 3. The City's Development Plan Public Facilities (DPPF) Map for Central Oahu shows that the proposed rapid transit alignment bisects the project site area. While the exact alignment has not been determined, there may be significant limitations on the use of this site. We therefore request that you describe what flexibility the project design may have to accommodate the rapid transit alingment if located as shown on the DPPF Map. A copy of recent comments from the Department of Transportation Services is also enclosed for your reference.

....

FRANK F. FASI

MAYOR

Mr. Wallace Y. Omori June 10, 1993 Page 2

Your immediate response to these concerns is crucial to our recommendation on the application. Please call Eugene Takahashi of our staff 527-6022 to arrange a meeting to discuss these concerns or to answer any questions you may have.

ROLAND D. LIBBY, JR. Deputy Chief Planning officer

RDL:ft

Enclosure

-

· ...

+

4/93 - 1403

DEPARTMENT OF TRANSPORTATION SERVICES

MONOLULU MUNICIPAL BUILDING 630 SOUTH KING STREET HONOLULU, HAWAII 96813



June 7, 1993

JOSEPH M. MAGALDI, JR DIRECTOR

AMAR SAPPAL

RECEIVE

56-

RUP.

0

AM

~...

<u>د</u>ے

<u>MEMORANDUM</u>

FRANK F. FASI

MAYOR

. ---

• . •

TO: ROBIN FOSTER, CHIEF PLANNING OFFICER PLANNING DEPARTMENT

ATTN: EUGENE TAKAHASHI, STAFF PLANNER

FROM: JOSEPH M. MAGALDI, JR., DIRECTOR

SUBJECT: HAWAII LABORERS' TRAINING CENTER--APPLICATION FOR DP AMENDMENT AND ENVIRONMENTAL ASSESSMENT

We have reviewed the subject document dated January 15, 1993 and are providing the following comments:

1. In addition to providing access to the proposed training center site, Waiawa Access Road may be improved to also serve the proposed rapid transit station and park-and-ride facility in Waiawa. Therefore, the design of the center's access should address transit's access requirements.

2. The proposed rapid transit alignment and right-of-way depicted in the application are based upon system requirements that may be refined or modified. This will affect the land area to be dedicated.

3. Hazardous waste assessments are presently required on all land dedications for transit purposes and cleanup of the site may be required prior to dedication.

Due to the potential impacts on rapid transit, we request continued coordination of this project with our Office of Rapid Transit. Further, submittal of a roadway plan to the Division of Traffic Engineering for review is also required.

Robin Foster, Chief Planning Officer June 7, 1993 Page Two

Thank you for providing us with the opportunity to comment on the application. Should you have any questions, please contact Ernest Tomita of my staff at 527-6395.

JOSEPH M. MAGALDI, JR.

cc: Wallace Y. Omori, AIA

••• •	гіз	Y AND	PLANNING DEPARTMI COUNTY O 650 SOUTH KING STREET HONOLULU, HAWAII 96813	F HONOLL	JLU
FRANK F. Mator					ROBIN FOSTER CHIEF PLANNING OFFICER ROLAND D. LIBBY, JR. DEPUTY CHIEF PLANNING OFFI ET
			June 7, 1993		
	<u>Laborer</u> We have : additions and 1. The Fina: a concept	reet, Suite aii 96813 i: Environmenta <u>s Training (</u> reviewed the or clarific l Environmer tual site p]	al Assessment (1 <u>Center Amendment</u> subject DEA an cations: ntal Assessment Lan showing prop	t, <u>Central Oah</u> nd recommend th (FEA) should in posed improvement	u <u>, Oahu</u> ne following incorporate ents and
	Waiawa St Transit I	rne pian sn tream flood Project alig	plain as well a north a plain as well a priment.	ate the limits is the Honolulu	s of the 1 Rapid
	FEA shoul	-way that bi ld discuss h	ose the City's sects the propo ow the City-own n of the projec	ed project si right-of-wa	te. The
3	. Informati should be Stream.	on in the F revised to	EA regarding fl address Waiawa	ood plain mana Stream and no	gement t Waikele
4	can be ta	ken to mini	ss additional m mize potential o avoid conflic	traffic impact	s (e.a.
5	• The FEA s proposed	hould ident: project will	ify how solid wall be disposed.	aste generated	by the

Mr. Wallace Omori June 7, 1993 Page 2

- .

.....

_

..

[---]

[· · · ·]

-

[

|----| |----

) - 4 2 - 4 23**7**0

•••

;

6. Potential impacts and any mitigation measures to be implemented during construction of the proposed project should be addressed.

Should you have any questions, please call Eugene Takahashi of our staff at 527-6022.

Sincerely,

1St Tost

ROBIN FOSTER Chief Planning Officer

ŕ

RF:ft



WALLACE Y. OMORI, AIA ARCHITECTURE-INTERIORS-SPACE PLANNING DAVIES PACIFIC CENTER 841 BISHOP STREET, SUITE 301 HONOLULU, HAWAII 96813 TELEPHONE (808) 528-4511 June 15, 1993 Robin Foster Chief Planning Officer Department of General Planning City and County of Honolulu 650 South King Street Honolulu, Hawaii 96813 Project: Laborers' International Union of North America, Local 368 Subject: Final Environmental Assessment Forwarded herewith is one copy of the Final Environmental Assessment (FEA) for the above project. Thank you for reviewing and responding to the Application for a Development Plan Amendment and Environmental Assessment, submitted to you earlier. Comments in your letter dated June 10, 1993 will be addressed as follows: 1. So noted 2. The applicant will continue to pursue the purchase of the City-owned right-of-way. A schematic site plan has been added to the FEA. 3. The project has been designed with the unsettled nature of the Rapid Transit Alignment in mind. The majority of the site will remain as open space or open parking, which may be readily modified. A copy of a letter from the applicant to your department has been included for your reference. Comments in your letter dated June 7, 1993 will be addressed as follows: 1. A schematic site plan has been added to the FEA. 2. The FEA has been updated to disclose the City's ownership of the right of way. Should it remain City-owned, it will continue to be used as a road. 3. The FEA has been revised to address "Waiawa Stream." 4. A Traffic Impact Analysis Report is currently being undertaken on the site. The project will implement any mitigative measures identified in the report, subject to applicable reviews and approvals.

- Everyday solid waste will be disposed of by commercial means. Construction-oriented waste generated by training courses will be drained into a sump and cleaned and disposed of by commercial means.
 The project will implement mitigative measures to
- 5. The project will implement mitigative measures to control noise, dust, runoff, etc. generated during construction. These are discussed as individual items in Section V of the FEA.

Please refer to Section I-A, item 7, Section II-A, final paragraph, Section V-D, items 1, 2, 3, 4, 5 and 11, Section V-E, items 1, 2, 5a and 5b, all of which have been revised to incorporate your comments.

Please address any additional concerns your agency may have regarding this project to our office. If there are any questions, please feel free to call me.

Very truly yours,

allere (1 U Wà AIA

x/c Laborers Union

.....

....

DEPARTMENT OF LAND UTILIZATION

CITY AND COUNTY OF HONOLULU

650 SOUTH KING STREET HONOLULU, HAWA!| 96813 + (808) 523-4432



DONALD A. CLEGG DIRECTOR

LORETTA K.C. CHEE DEPUTY DIRECTOR 93-03600(JT)

June 9, 1993

Mr. Wallace Y. Omori, AIA Davies Pacific Center 841 Bishop Street, Suite 301 Honolulu, Hawaii 96813

Dear Mr. Omori:

HAWAII LABORERS' TRAINING CENTER DEVELOPMENT PLAN AMENDMENT TAX MAP KEY: 9-6-03: 22, 23 AND 46

We appreciate the opportunity to review and comment on the Draft Environmental Assessment (DEA) for the above mentioned project.

The proposed vocational school is not a permitted use in the R-5 Residential District. It is, however, permitted as a principal use in the I-2 Intensive Industrial District. Should the requested development plan amendment from Public Facilities to Industrial designation be approved, a zone change from R-5 to I-2, Intensive Industrial District, will also be necessary to permit the development of the school.

Should you have any questions, please contact Joan Takano of our staff at 527-5038.

Truly yours, Very VILLA

LØRETTA K. C. CHEE Acting Director of Land Utilization

LKCC:ak

g:dealabor.jht

FRANK F. FASI MAYOR

÷



WALLACE Y. OMORI, AIA ARCHITECTURE-INTERIORS-SPACE PLANNING

DAVIES PACIFIC CENTER 841 BISHOP STREET, SUITE 301 HONOLULU, HAWAII 96813 TELEPHONE (808) 528-4511

June 15, 1993

Donald Clegg Director Department of Land Utilization City and County of Honolulu 65Ø South King Street Honolulu, Hawaii 96813

> Project: Laborers' International Union of North America, Local 368 Subject: Final Environmental Assessment

Forwarded herewith is one copy of the Final Environmental Assessment (FEA) for the above project. Thank you for reviewing and responding to the Application for a Development Plan Amendment and Environmental Assessment, submitted to you earlier.

Comments in your letter dated June 9, 1993 will be addressed as follows:

Should the Development Plan Amendment from Public Facilities to Industrial be approved, the applicant will then pursue a zone change from R-5 to I-2, Intensive Industrial District, by the City and County of Honolulu.

Please address any additional concerns your agency may have regarding this project to our office. If there are any questions, please feel free to call me.

Very truly yours,

Dre Y. 11ace Ondri

/c Laborers Union

(PARTMENT	OF	PARKS AND RECREATIO.	
· .	PARTMENT	OF	PARKS AND RECREATION	

CITY AND COUNTY OF HONOLULU

650 SOUTH KING STREET HONOLULU, HAWAII 96813



May 25, 1993

WALTER M. OZAWA DIRECTOR ALVIN K.C. AU DEPUTY DIRECTOR

Mr. Wallace Y. Omori, AIA Davies Pacific Center 841 Bishop Street, Suite 301 Honolulu, Hawaii 96813

/--

Dear Mr. Omori:

FRANK F. FASI

-.*

|-----

. .

Subject: Application for Development Plan Amendment (DPA) and Environmental Assessment (EA) Laborers' International Union of North America Training Center

Development of the proposed training facility will not have any impact on recreation facilities in proximity to the project site.

Thank you for the opportunity to review the DPA and EA.

Sincerely, ١ Wi

For WALTER M. OZAWA, Director

wMO:js



WALLACE Y. OMORI, AIA ARCHITECTURE-INTERIORS-SPACE PLANNING DAVIES PACIFIC CENTER B41 BISHOP STREET, SUITE 301 HONOLULU, HAWAII 96813 TELEPHONE (808) 528-4511

Walter M. Ozawa Director Department of Parks and Recreation City and County of Honolulu 650 South King Street Honolulu, Hawaii 96813

> Project: Laborers' International Union of North America, Local 368 Subject: Final Environmental Assessment

Forwarded herewith is one copy of the Final Environmental Assessment (FEA) for the above project. Thank you for reviewing and responding to the Application for a Development Plan Amendment and Environmental Assessment, submitted to you earlier.

Please address any additional concerns your agency may have regarding this project to our office. If there are any questions, please feel free to call me.

Very truly yours,

allare Iace Y. Omori, AIA

x/c Laborers Union

DEPARTMENT OF TRANSPORTATION SERVICES

CITY AND COUNTY OF HONOLULU

HONOLULU MUNICIPAL BUILDING 650 SOUTH KING STREET HONOLULU, HAWAII 96813



JOSEPH M. MAGALGI, JR DIRECTOR AMAR SAPPAL DEPUTY DIRECTOR

June 7, 1993

MEMORANDUM

TO: ROBIN FOSTER, CHIEF PLANNING OFFICER PLANNING DEPARTMENT

ATTN: EUGENE TAKAHASHI, STAFF PLANNER

FROM: JOSEPH M. MAGALDI, JR., DIRECTOR

SUBJECT: HAWAII LABORERS' TRAINING CENTER--APPLICATION FOR DP AMENDMENT AND ENVIRONMENTAL ASSESSMENT

We have reviewed the subject document dated January 15, 1993 and are providing the following comments:

- 1. In addition to providing access to the proposed training center site, Waiawa Access Road may be improved to also serve the proposed rapid transit station and park-and-ride facility in Waiawa. Therefore, the design of the center's access should address transit's access requirements.
- 2. The proposed rapid transit alignment and right-of-way depicted in the application are based upon system requirements that may be refined or modified. This will affect the land area to be dedicated.
- 3. Hazardous waste assessments are presently required on all land dedications for transit purposes and cleanup of the site may be required prior to dedication.

Due to the potential impacts on rapid transit, we request continued coordination of this project with our Office of Rapid Transit. Further, submittal of a roadway plan to the Division of Traffic Engineering for review is also required.

.:

FRANK F. FASI MAYOR Robin Foster, Chief Planning Officer June 7, 1993 Page Two

Thank you for providing us with the opportunity to comment on the application. Should you have any questions, please contact Ernest Tomita of my staff at 527-6395.

ne di JOSEPH M. MAGALDI, JR.

Ņ

cc: Wallace Y. Omori, AIA V



1000

1----

1-1

.....

1 +

1.1

1.1

1-st

i

WALLACE Y. OMORI, AIA

DAVIES PACIFIC CENTER 841 BISHOP STREET, SUITE 301 Honolulu, Hawaii 96813 Telephone (808) 528-4511

June 15, 1993

Joseph M. Magaldi, Jr. Director Department of Transportation Services City and County of Honolulu 650 South King Street Honolulu, Hawaii 96813

> Project: Laborers' International Union of North America, Local 368 Subject: Final Environmental Assessment

Forwarded herewith is one copy of the Final Environmental Assessment (FEA) for the above project. Thank you for reviewing and responding to the Application for a Development Plan Amendment and Environmental Assessment, submitted to you earlier.

Comments in your letter to the Planning department dated June 7, 1993 will be addressed as follows:

- 1. The project's access has been planned for Waiawa Access Road. Should the road be improved or altered to accomodate the rapid transit facilities, the design can be readily modified, as the area in question currently is planned open parking.
- 2. The project was designed with the unsettled nature of the rapid transit alignment in mind. A copy of a letter from the Laborer's Union to the Planning Department regarding this matter is included for your reference.
- 3. If land is to be dedicated to the City and County of Honolulu, a hazardous waste assessment and cleanup will be performed on the areas affected.

Please refer to Section V-D, items 1 and 11 of the FEA, which have been revised or added to incorporate your comments.

Please address any additional concerns your agency may have regarding this project to our office. If there are any questions, please feel free to call me.

Very truly yours,

Wallace Y. Ompri, AIA x/c Laborers Union

V

121

1361 (7-0

14

1-

4

2

		FIRE DEPARTN	MENT	
CITY	AND	COUNTY	OF	HONOLULU

3375 KOAPAKA STREET, SUITE H425 HONOLULU, HAWAII 96819-1869

.



DONALD S.M. CHANG

RICHARD R. SETO-MOOK OCPUTY FIRE CHIEF

Mr. Wallace Y. Omori, AIA **Davies Pacific Center** 841 Bishop Street, Suite 301 Honolulu, Hawaii 96813

Dear Mr. Omori:

Project: Laborers' International Union of North America, Local 368 Subject: Application for Development Plan Amendment and Evironmental Assessment

We have reviewed the subject material provided and foresee no adverse impact in Fire Department facilities or services. Fire protection services provided from Waipahu and Pearl City engine companies with ladder service from Waipahu are adequate.

Access for fire apparatus, water supply and building construction shall be in conformance to existing codes and standards.

Should you have any questions, please call Assistant Chief Attilio Leonardi of our Administrative Services Bureau at 831-7775.

Very truly yours,

-

ance Sun Ban

DONALD S. M. CHANG **Fire Chief**

.

AKL:ny

HATOP



1 :

: 4

1.

1

13

-

.....

WALLACE Y. OMORI, AIA

DAVIES PACIFIC CENTER 841 BISHOP STREET, SUITE 30¹ Honolulu, Hawaii 96813 Telephone (808) 528-4511

June 15, 1993

Donald S. M. Chang Fire Chief Fire Department City and County of Honolulu 3375 Koapaka Street, Suite H425 Honolulu, Hawaii 96819-1869

> Project: Laborers' International Union of North America, Local 368 Subject: Final Environmental Assessment

Forwarded herewith is one copy of the Final Environmental Assessment (FEA) for the above project. Thank you for reviewing and responding to the Application for a Development Plan Amendment and Environmental Assessment, submitted to you earlier.

Please address any additional concerns your agency may have regarding this project to our office. If there are any questions, please feel free to call me.

Very truly yours,

Wàllace Y. AIA Om

x Laborers Union

-	POLICE DEPARTMENT CITY AND COUNTY OF HONO 801 South Beretania Street Honolulu, Hawaii 96813 - Area code (808) 529-3111	LULU
FRANK F. MAYC		MICHAEL S. NAKAMURA CHIEF Harold M. Kawasaki Deputy Chief
OUR REF	ERENCE BS-LK May 27, 1993	
	Mr. Wallace Y. Omori, AIA Architecture-Interiors-Space Planning Davies Pacific Center 841 Bishop Street, Suite 301 Honolulu, Hawaii 96813 Dear Mr. Omori:	
ран 1-1 2-2 2-2	This is in response to your request for comments application for a development plan amendment and assessment for the Laborers'International Union of Local 368. The Honolulu Police Department wishes to make no	f North America,
	project at this time. Thank you for the opportunity to review this docu	<u>v</u>
	Sincerely, MICHAEL S. NAKAMURA Chief of Police By Chemica EUGENE UEMURA	
	Assistant Chief of Administrative Bure	Police au

•

•••



.

:	
~ <u></u>	WALLACE Y. OMORI, AIA
· <u>····</u> =····	ARCHITECTURE-INTERIORS-SPACE PLANNING
	DAVIES PACIFIC CENTER 841 BISHOP STREET, SUITE 303 HONOLULU. HAWAII 96813 TELEPHONE (808) 528-4511
	Michael S. Nakamura Chief of Police Police Department City and County of Honolulu 801 South Beretania Street Honolulu, Hawaii 96813
	Project: Laborers' International Union of North America, Local 368 Subject: Final Environmental Assessment
2	Forwarded herewith is one copy of the Final Environmental Assessment (FEA) for the above project. Thank you for reviewing and responding to the Application for a Development Plan Amendment and Environmental Assessment, submitted to you earlier.
	Please address any additional concerns your agency may have regarding this project to our office. If there are any questions, please feel free to call me.
1 4	Very truly yours,
	Jallan 21 Chur
	Wallace Y. Omóri, AIA xXc Laborers Union
i - 8 	
•;	·

JOHN WAIHEE GOVERNOR OF HAWAII



KEITH AHUE, CHAIRPERSON BOARD OF LAND AND NATURAL RESOURCE

DEPUTIES JOHN P. KEPPELER II DONA L. HANAIKE

AQUACULTURE DEVELOPMENT AQUATIC RESOURCES

ENVIRONMENTAL AFFAIRS

ENVIRONMENTAL AFFAIRS CONSERVATION AND RESOURCES ENFORCEMENT CONVEYANCES FORESTRY AND WILDUFE HISTORIC PRESERVATION DIVISION LAND MANAGEMENT STATE PARKS WATER AND LAND DEVELOPMENT

DOC NO: 9306TD11

CONSERVATION AND

LOG NO: 8428

STATE OF HAWAII

DEPARTMENT OF LAND AND NATURAL RESOURCES

,

STATE HISTORIC PRESERVATION DIVISION 33 SOUTH KING STREET, 6TH FLOOR HONOLULU, HAWAII 96813

June 4, 1993

Mr. Wallace Y. Omori 841 Bishop Street, Suite 301 Honolulu, Hawaii 96813

Dear Mr. Omori:

Application for Development Plan Amendment and Environmental SUBJECT: Assessment, Laborers' International Union of North America, Local 368 Waiawa, 'Ewa, O'ahu TMK: 9-6-3: 22, 23, 46

Thank you for the opportunity to review this project. A review of our records shows that there are no known historic sites at these parcels. Portions of these parcels have been previously developed and are now used as dumping grounds for construction debris. It is possible that historic sites remain on portions of the parcel along Waiawa Stream, since these portions appear not to have been developed. Therefore, we would like to review development plans for these parcels in order to ensure that historic sites are not adversely affected.

Thank you for your interest in historic preservation.

Sincerely,

DON HIBBARD, Administrator State Historic Preservation Division

TD:bek

-• ----..... 1 -



WALLACE Y. OMORI, AIA ARCHITECTURE-INTERIORS-SPACE PLANNING

DAVIES PACIFIC CENTER 841 BISHOP STREET, SUITE 301 Honolulu, Hawaii 96813 Telephone (808) 528-4511

June 15, 1993

Don Hubbard, Administrator State Historic Preservation Division Department of Land and Natural Resources City and County of Honolulu 33 South King Street, 6th Honolulu, Hawaii 96813

> Project: Laborers' International Union of North America, Local 368 Subject: Final Environmental Assessment

Forwarded herewith is one copy of the Final Environmental Assessment (FEA) for the above project. Thank you for reviewing and responding to the Application for a Development Plan Amendment and Environmental Assessment, submitted to you earlier.

Please address any additional concerns your agency may have regarding this project to our office. If there are any questions, please feel free to call me.

Very truly yours,

- -1

1-

1

1-1-1

Ind

1

· · · · · · · · · ·

allar. Wallace Y. Omori, AIA

x/c Laborers Union

		JOHN WAIHEE GOVERNOR GOVERNOR STATE OF HAWAII DEPARTMENT OF ACCOUNTING AND GENERAL SERVICES P. 0, BOX 119, HONOLULU, HAWAII 96610
	-	IIINT 77 10000
	١.	JUN 7 1993
		Mr. Wallace Y. Omori, AIA Davies Pacific Center
		Dear Mr. Omori:
		Subject: Laborers' International Union of North America, Local 368 AFL-CIO Development Plan Amendment Environmental Assessment
	-	Thank you for the opportunity to review the subject document. We have no comments to offer.
and the second second		If there are any questions, please have your staff contact Mr. Ralph Yukumoto of the Planning Branch at 586-0488.
nen bornen en		Very truly yours GORDON MATSUOKA State Public Works Engineer
a te 12 1		
•	 	
	1	
• •	1	
:	1	•
	, ,	•
	-	<u> </u>
1		



_

- .

1-4

| - 4 | - 1 | - 1

1 1

101 - N

WALLACE Y. OMORI, AIA

DAVIES PACIFIC CENTER 841 BISHOP STREET, SUITE 301 HONOLULU, HAWAII 96813 TELEPHONE (808) 528-4511

June 15, 1993

Gordon Matsuoka State Public Works Engineer Department of Accounting and General Services State of Hawaii P.O. Box 119 Honolulu, Hawaii 96810

> Project: Laborers' International Union of North America, Local 368 Subject: Final Environmental Assessment

Forwarded herewith is one copy of the Final Environmental Assessment (FEA) for the above project. Thank you for reviewing and responding to the Application for a Development Plan Amendment and Environmental Assessment, submitted to you earlier.

Please address any additional concerns your agency may have regarding this project to our office. If there are any questions, please feel free to call me.

Very truly yours,

10 lb llace Y. Omori, ÂIA

x/c Laborers Union



DEPARTMENT OF BUSINESS, ECONOMIC DEVELOPMENT & TOURISM

JOHN WAIHEE Governor MUFI HANNEMANN Derector BARBARA KIM STANTON Deputy Director RICK EGGED Deputy Director TAKESHI YOSHIHARA Deputy Director

Central Pacific Plaza, 220 South King Street, 11th Floor, Honolulu, Hawall Mailing Address: P.O. Box 2359, Honolulu, Hawall 96804 — Telephone: (808) 586-2406 — Fax: (808) 586-2377

May 26, 1993

Mr. Wallace Y. Omori Wallace Y. Omori, AIA Davies Pacific Center 841 Bishop Street, Suite 301 Honolulu, Hawaii 96813

Dear Mr. Omori:

The Department of Business, Economic Development & Tourism is pleased to submit the enclosed comments on the Environmental Assessment for the Laborers' International Union of North America, Local 368 AFL-CIO.

The comments were provided by the Land Use Commission. Questions regarding these comments may be directed to Esther Ueda, LUC Executive Officer at 587-3826.

Thank you for the opportunity to comment.

Sincerely,

typshilie Mufi

Enclosure

ESTHER UEDA EXECUTIVE OFFICER

١.

.

STATE OF HAWAII DEPARTMENT OF BUSINESS, ECONOMIC DEVELOPMENT & TOURISM LAND USE COMMISSION Room 104, Old Federal Building 335 Merchant Street Honolulu, Hawaii 96813 Telephone: 587-3822

May 21, 1993

SUBJECT: Director's Referral No. 93-148-C Application for Development Plan Amendment and Environmental Assessment for Laborers' International Union of North America, Local 368 AFL-CIO

We have reviewed the subject development plan amendment and environmental assessment (Document) and have the following comments to offer:

- We confirm that the subject property, identified as TMK: 9-6-03: parcels 22, 23 and 46 (plus road right-ofway as indicated on Map 10 of the Document and less the mass transit right-of-way as indicated on Map 3 of the Document), is within the State Land Use Urban District.
- 2) We note that on page 6 of the document, under section IV. B., item number 1 should read "<u>State Land Use</u> <u>District</u>: Urban District."

We have no further comments to offer at this time.

EU:LRA:th

. ..

J IN WAIHEE JYERNOR

t size

1 ····

ي.....

نيب ا

!"

F t

1.1



WALLACE Y. OMORI, AIA ARCHITECTURE-INTERIORS-SPACE PLANNING DAVIES PACIFIC CENTER 841 BISHOP STREET, SUITE 301 Honolulu, Mawaii 96813 Telephone (808) 528-4511 . June 15, 1993 ; ; ; Mufi Hannemann ----Director Department of Business, Economic Development and Tourism 4.14 State of Hawaii 220 South King Street, 11th floor Honolulu, Hawaii 96813 ÷ • Project: Laborers' International Union of 1.000 North America, Local 368 Subject: Final Environmental Assessment Forwarded herewith is one copy of the Final Environmental Assessment (FEA) for the above project. Thank you for b..... reviewing and responding to the Application for a Development Plan Amendment and Environmental Assessment, 1-1 submitted to you earlier. Comments in the letter from the Land Use Commission, dated May 21, 1993 will be addressed as follows: 1. so noted. 2. Section IV-B, item 1 in the FEA has been revised to read "State Land Use District: Urban District." Please address any additional concerns your agency may have regarding this project to our office. If there are any questions, please feel free to call me. Very truly yours, laĉê Omoi ΆΊΑ

x Laborers Union

1.4

1.8

1.1

ine

1 ! 1.00

4.4

14

CHARLE	S T.	TOG	UCHI
SUPER	INT	ENDE	NT



STATE OF HAWAII DEPARTMENT OF EDUCATION P. O. 80X 2360 HONOLULU, HAWAII 96804

OFFICE OF THE SUPERINTENDENT

JOHN WAIHEE GOVERNOR

۰.

....

·

····)

1-

.____

-

1-4

May 24, 1993

N

Mr. Wallace Y. Omori, AIA Davies Pacific Center 841 Bishop Street, Suite 301 Honolulu, Hawaii 96813

Dear Mr. Omori:

SUBJECT: Application for Development Plan Amendment and Environmental Assessment Pearl City, Oahu, Hawaii <u>TMK: 9-6-02: parcels 22,23, and 46</u>

We have reviewed the subject amendment and environmental assessment and have determined that the proposed development will have no impact on the public schools in the area.

Thank you for the opportunity to comment.

Sincerely, . D/ Charles T. Toguchi

Superintendent

-

CTT:hy

cc: A. Suga, OBS L. Chung, LDO

.

AN AFFIRMATIVE ACTION AND EQUAL OPPORTUNITY EMPLOYER



1....

1.4

-

[

. .

·___

1-1

1 11

11

WALLACE Y. OMORI, AIA ARCHITECTURE-INTERIORS-SPACE PLANNING

DAVIES PACIFIC CENTER 841 BISHOP STREET, SUITE 301 Honolulu, Hawaii 96813 Telephone (808) 528-4513

June 15, 1993

Charles T. Toguchi Superintendent Department of Education State of Hawaii P.O. Box 2360 Honolulu, Hawaii 96804

> Project: Laborers' International Union of North America, Local 368 Subject: Final Environmental Assessment

Forwarded herewith is one copy of the Final Environmental Assessment (FEA) for the above project. Thank you for reviewing and responding to the Application for a Development Plan Amendment and Environmental Assessment, submitted to you earlier.

Please address any additional concerns your agency may have regarding this project to our office. If there are any questions, please feel free to call me.

Very truly yours,

Ł Ý. lace <u>orto</u> i

xXc Laborers Union



HOALIKU L. DRAKE CHAIRMAN HAWAIIAN HOMES COMMISSION

STATE OF HAWAII DEPARTMENT OF HAWAIIAN HOME LANDS P. O. BOX 1879 HONOLULU, HAWAII 96805 MAY 28 1993

Wallace Y. Omori, AIA Architecture-Interiors-Space Planning Davies Pacific Center 841 Bishop Street, Suite 301 Honolulu, Hawaii 96813

Dear Mr. Omori:

JOHN WAIHEE GOVERNOR STATE OF HAWAII

1.

1,

1,

|,

7

14

19

170

÷

1000

2.5

.

Subject: Relocation of Hawaii Laborers Training Center: Application for Development Plan Amendment and Environmental Assessment

The proposed project will have no direct impacts upon the Department of Hawaiian Home Lands.

We have no objections to the Development Plan Amendment and acceptance of the Environmental Assessment.

Warmest aloha,

Hoaliku L. Drake, Chairman Hawaiian Homes Commission Drake, Cha/1 rman

HLD/JC:jmk/2861L



1

123

ы

1.2

14

31

1 SH

1 ***

1-

1-

.....

ł

È ţ -24 178

ł

ł

WALLACE Y. OMORI, AIA ARCHITECTURE-INTERIORS-SPACE PLANNING

DAVIES PACIFIC CENTER 841 BISHOP STREET, SUITE 301 Honolulu, Hawaii 96813 Telephone (808) 528-4511

June 15, 1993

Hoaliku L. Drake Chairman Hawaiian Homes Commision Department of Hawaiian Home Lands State of Hawaii P.O. Box 1879 Honolulu, Hawaii 96805

> Project: Laborers' International Union of North America, Local 368 Subject: Final Environmental Assessment

Forwarded herewith is one copy of the Final Environmental Assessment (FEA) for the above project. Thank you for reviewing and responding to the Application for a Development Plan Amendment and Environmental Assessment, submitted to you earlier.

Please address any additional concerns your agency may have regarding this project to our office. If there are any questions, please feel free to call me.

Very truly yours,

alle a uz l ¥.l AIA Onlor llace

x/c Laborers Union



STATE OF HAWAII DEPARTMENT OF TRANSPORTATION 869 PUNCHBOWL STREET HONOLULU, MAWAII 96813-5097

June 3, 1993

Mr. Wallace Y. Omori, AIA Davies Pacific Center 841 Bishop Street, Suite 301 Honolulu, Hawaii 96813

Dear Mr. Omori:

JOHN WAIHEE

Ι.

1

11

E 1

-

11

Subject: Laborer's International Union of North America, Local 368 Application for Development Plan Amendment and Environmental Assessment

We continue to be concerned about potential traffic impacts that may be generated by the proposed Hawaii Laborer's Training Center at its new Pearl City/Waipahu site. As expressed in our earlier letter (copy attached) to Mr. Donald A. Clegg, Director of the Department of Land Utilization, access to the new sites was, and still is, our major concern.

Accordingly, we wish to iterate our request to have the applicant provide us with a Traffic Impact Analysis Report (TIAR) for our review. Any required roadway improvements identified by the TIAR to mitigate traffic impacts will be the responsibility of the applicant. However, before these improvements are implemented, the construction plans must be submitted for our review and approval for all work within the State highway right-of-way.

Thank you for the opportunity to provide comments.

Sincerely ho Rex D. Johnson

Director of Transportation

Enc.

REX D. JOHNSON DIRECTOR

DEPUTY DIRECTORS JOYCE T. OMINE AL PANG JEANNE K. SCHULTZ CALVIN M. TSUDA

IN REPLY REFER TO: STP 8.5239

HWY 9687

HWY–PS 2.2940

Mr. Donald A. Clegg, Director Department of Land Utilization City and County of Honolulu 650 South King Street Honolulu, Hawaii 96813

Dear Mr. Clegg:

Hawaii Laborers Training Trust Fund Application for Site Plan Review to Waiawa land TMK: 9-6-03: Parcels 22, 23 & 46

JUL 30 1990

We are responding to the attached letter of June 28, 1990, regarding the subject application.

We have previously indicated our objection to the redesignation of this 4.0 acre property from residential to commercial/industrial (see attached letter HWY-PS 2.0528, February 22, 1990). Access to and from this property is our main concern. Even though an education center and meeting facilities are permitted on a zoned R-5 residential, the generated traffic from these uses may cause traffic problems. Please have the applicant provide us with a traffic impact analysis report identifying the project impacts and required mitigation measures, including intersection analyses for affected intersections in the area.

Very truly yours,

Edward Y. Hirata Director of Transportation

Enc.

1. 130 F46 F# 4 Ŀ‡ ġ. Ŀ1 ₿¥. Þ H. B. Ð M 11 į٩



L.

20

WALLACE Y. OMORI, AIA ARCHITECTURE-INTERIORS-SPACE PLANNING

DAVIES PACIFIC CENTER 841 BISHOP STREET, SUITE 301 HONOLULU, HAWAII 96813 TELEPHONE (808) 528-4511

June 15, 1993

Rex Johnson Director Department of Transportation State of Hawaii 869 Punchbowl Street Honolulu, Hawaii 96813

> Project: Laborers' International Union of North America, Local 368 Subject: Final Environmental Assessment

Forwarded herewith is one copy of the Final Environmental Assessment (FEA) for the above project. Thank you for reviewing and responding to the Application for a Development Plan Amendment and Environmental Assessment, submitted to you earlier.

Comments in your letter dated June 3, 1993 will be addressed as follows:

A Traffic Impact Analysis Report is currently being performed for the site by Pacific Planning and Engineering, Inc., and will be submitted for your review upon completion. The applicant intends to implement any roadway improvements identified in the TIAR to mitigate traffic impacts, subject to your department's approval.

Please refer to Section V-D, item 1 of the FEA, which have been revised to incorporate your comments.

Please address any additional concerns your agency may have regarding this project to our office. If there are any questions, please feel free to call me.

Very truly yours,

.10. allace Y. Ompri, AIA

xXt Laborers Union



[]

Γ,

OFFICE OF STATE PLANNING

Office of the Governor MAILING ADDRESS: P.O. BOX 3540, HONOLULU, HAWAII 9681 1-3540 STREET ADDRESS: 250 SOUTH HOTEL STREET, 4TH FLOOR TELEPHONE: (808) 587-2846, 587-2800

Ref. No. P-4342

May 25, 1993

Mr. Wallace Y. Omori, AIA Davies Pacific Center 841 Bishop Street, Suite 301 Honolulu, Hawaii 96813

Dear Mr. Omori:

We have reviewed the Development Plan Amendment and Environmental Assessment for the Laborers' International Union of North America, Local 368. We note that the proposed area is in the Urban District.

We have no comments.

Sincerely,

Harold S. Masumoto Director

.

.

ì

JOHN WAIHEE, GOVERNOR

FAX: DIRECTOR'S OFFICE 587-2848 PLANNING DIVISION 587-2824

177



WALLACE Y. OMORI, AIA ARCHITECTURE-INTERIORS-SPACE PLANNING

DAVIES PACIFIC CENTER 841 BISHOP STREET, SUITE 301 HONOLULU, HAWAII 96813 TELEPHONE (808) 528-4511

June 15, 1993

Harold S. Masumoto, Director Office of State Planning Office of the Governor State of Hawaii P.O. Box 3540 Honolulu, Hawaii 96811-3540

> Project: Laborers' International Union of North America, Local 368 Subject: Final Environmental Assessment

Forwarded herewith is one copy of the Final Environmental Assessment (FEA) for the above project. Thank you for reviewing and responding to the Application for a Development Plan Amendment and Environmental Assessment, submitted to you earlier.

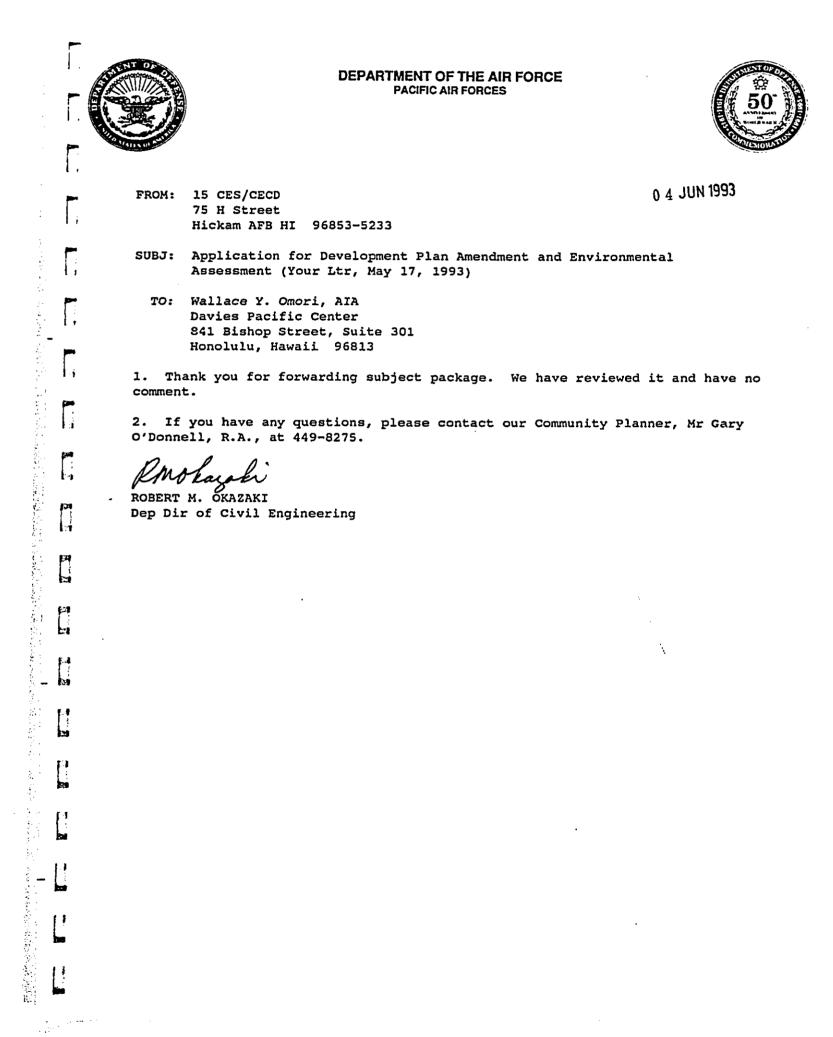
Please address any additional concerns your agency may have regarding this project to our office. If there are any questions, please feel free to call me.

Very truly yours,

 \mathcal{O} allan Ϋ́Υ. AIA Omori, Wallace

x∕c Laborers Union

والمتعلقين والع



• .



WALLACE Y. OMORI, AIA ARCHITECTURE-INTERIORS-SPACE PLANNING

DAVIES PACIFIC CENTER 841 BISHOP STREET, SUITE 301 Honolulu, Hawaii 96813 Telephone (908) 528-4511

June 15, 1993

Robert M. Okazaki, Director Department of Civil Engineering Pacific Air Forces U. S. Department of the Air Force 15 CES/CECD 75 H Street Hickam AFB, Hawaii 96853-5233

> Project: Laborers' International Union of North America, Local 368 Subject: Final Environmental Assessment

Forwarded herewith is one copy of the Final Environmental Assessment (FEA) for the above project. Thank you for reviewing and responding to the Application for a Development Plan Amendment and Environmental Assessment, submitted to you earlier.

Please address any additional concerns your agency may have regarding this project to our office. If there are any questions, please feel free to call me.

Very truly yours,

ĀŤA

xX Laborers Union

—

11

1

li

> H H

.

UNITED STATES DEPARTMENT OF AGRICULTURE SOIL CONSERVATION SERVICE P. O. BOX 50004 HONOLULU, HAWAII 96850

٩.

Ν

June 14, 1993

Mr. Wallace Y. Omori, AIA Davies Pacific Center 841 Bishop Street, Suite 301 Honolulu, Hawaii 96813

Dear Mr. Omori:

Subject: Laborers' International Union of North American, Local 368 Application for Development Plan Amendment and Environmental Assessment

The proposed development is in the Waiawa Watershed; therefore, it is not within the Waikele Stream Floodplain as indicated on Page 11. As such, any earth-moving activities will incur adverse environmental impacts to the Waiawa/Pearl Harbor Wetlands without a properly designed and installed Erosion Control Plan. The Environmental Assessment does not address this important aspect.

Thank you for the opportunity to review this environmental assessment. If you have any questions, please contract Mike Tulang at 541-2606.

Sincerely,

pressins

NATHANIEL R. CONNER State Conservationist



WALLACE Y. OMORI, AIA ARCHITECTURE-INTERIORS-SPACE PLANNING

DAVIES PACIFIC CENTER 841 BISHOP STREET, SUITE 301 HONOLULU, HAWAII 96813 TELEPHONE (808) 528-4511

June 15, 1993

Nathaniel Conner State Conservationist U.S. Department of Agriculture P.O. Box 50004 Honolulu, Hawaii 96850

> Project: Laborers' International Union of North America, Local 368 Subject: Final Environmental Assessment

Forwarded herewith is one copy of the Final Environmental Assessment (FEA) for the above project. Thank you for reviewing and responding to the Application for a Development Plan Amendment and Environmental Assessment, submitted to you earlier.

Comments in your letter dated June 14, 1993 will be addressed as follows:

An Erosion Control Plan will be implemented at the site prior to construction to prevent debris from entering Waiawa Stream. Permanent means will be designed into the project to prevent runoff into the stream from the facilities.

Please refer to Section V-D, item 4, and Section V-E, item 5b. of the FEA, which have been revised to incorporate your comments.

Please address any additional concerns your agency may have regarding this project to our office. If there as any questions, please feel free to call me. If there are

Very truly yours,

V illen llace Y. Omori, AIA

x/c Laborers[|] Union

.

1.4



1,

F 1

F h

F 52

F 9 s

.

DEPARTMENT OF THE NAVY COMMANDER NAVAL BASE PEARL HARBOR BOX 110 PEARL HARBOR, HAWAII 96860-5020

IN REPLY REFER TO: Ser N4(235)/2000 1 2 JUN 1993

١

Mr. Wallace Y. Omori WALLACE Y. OMORI, AIA Davies Pacific Center 841 Bishop Street, Suite 301 Honolulu, HI 96813

Dear Mr. Omori:

APPLICATION FOR DEVELOPMENT PLAN AMENDMENT AND ENVIRONMENTAL ASSESSMENT

Thank you for the opportunity to review the subject amendment application and environmental assessment dated January 15, 1993. The Navy has no comments to offer at this time. Our point of contact is Mr. Stanford Yuen, Facilities Engineer, at 471-3324.

Sincerely,

Stay fue que



WALLACE Y. OMORI, AIA

DAVIES PACIFIC CENTER 841 BISHOP STREET, SUITE 301 MONOLULU, HAWAII 96813 TELEPHONE (808) 528-4511

June 15, 1993

Stanford Yuen Facilities Engineer Naval Base Pearl Harbor U. S. Department of the Navy Box 110 Pearl Harbor, Hawaii 96860-5020

> Project: Laborers' International Union of North America, Local 368 Subject: Final Environmental Assessment

Forwarded herewith is one copy of the Final Environmental Assessment (FEA) for the above project. Thank you for reviewing and responding to the Application for a Development Plan Amendment and Environmental Assessment, submitted to you earlier.

Please address any additional concerns your agency may have regarding this project to our office. If there are any questions, please feel free to call me.

Very truly yours,

llace ÃΙΑ

x C Laborers Union

ł

1.

Γ,

57

15



[

ľ

ľ

F

PEARL CITY NEIGHBORHOOD BOARD NO. 21 P.O. BOX 1025 PEARL CITY, HAWAII 96782



March 29, 1993

RECEIVEJ Neichborhond Comm

ALB

2 co řH '93

5 c,

^{RUNNOL UL U}

Mr. J. Robin Foster Chief Planning Officer Department of General Planning City and County of Honolulu 650 South King Street, 8th Floor Honolulu, Hawaii 96813

Dear Mr. Foster:

Environmental Assessment for Development Plan Land Use Map Amendment - Central Oahu (#93/CO-4) Subject: Waiawa, Ewa, Oahu, Hawaii Tax Map Key: 9-6-03:22,23 and 46 Applicant: Laborers' International Union of North America, Local 368, AFL-CIO

We have been informed that this Laborers' Training Center project is anticipated to receive a Negative Declaration, under provisions of Sections 343-3 and 343-5b and 5c (Act 241 of 1992), HRS, which also allow for a 30-day comment period subsequent to the publication of the Draft Environmental Assessment Notice in Bulletin.

As a result of a review of the Development Plan Amendment and Environmental Assessment report and a briefing by the applicant's architect of the project at the Board's Development Plan and Zoning Committee meeting on March 18, 1993, the Pearl City Neighborhood Board No. 21 voted (13-0-0) at its March 25, 1993 Declaration be withheld until the following specific items of serious concern, which may have significant effect and adverse impact on the environment, are resolved and mitigative measures disclosed in the Final Environmental Assessment document:

1. Affected Environment · a.

Noise: Disclose on anticipated activities and potential sources of ambient noise expected to exceed legal decible levels and affect the surrounding area during the operation of the vocational school and after-hour social events from 6:00 a.m. to 10:00 p.m.

 Page 2 b. Air: Disclose potential activities which may exceed air pollution standards with the generation of fugitive dust from outdoor classroom demonstrations of training activities. 2. Fulcion "plaint" management: Discuss matheds of how the development cite will be filled to negate impacts of run-off from entering "Weiawa" Stream during lot grading operations. Disclose the type of permits to be obtained if work is to be conducted in the flood way or flood fringe areas. Is the project site within the Special Management Area of Oahn? 3. Transportation Traffic Study: Provide a regional traffic analysis of the Alea to Waiphah area to assess the adverse impacts that are anticipated to occur from the increase of traffic volumes and affect the project site during weekdays during vocational school operations and during the evening and weekends from Labores' Union social functions. With the certain worsaning of traffic congestion of the highway system from the opening of the Parel Highlands Center on Kamehameha Highway, the Navy Surtass development on Fearl City Peninsul, as well as the location of the future development of the Project site and the bilty of drives to safely exit and enter existing travelway. Therefore, how will agress and ingress for the project site be specifically unplaned. 4. Utilities 5. Sanitary Sever: Discuss availability of water to service the project site store substitue water such the public sever system at Honouliul may be inadequide the public sever system at Honouliul may be indeveloped to a source, storage and transmission. b. Sanitary Sever: Discuss the availability and alternatives for water and storage and transmission. b. Sanitary Sever: Discuss the availability and alternatives for water and storage and the public sever system at Honouliul may be indevelopment on solar stores and the project site stores and the public sever transmission. 		Marc	Robin Foster sh_29, 1993
 aif pollution siandards with the generation of fugitive dust from outdoor classroom demonstrations of training activities. Public Safety <pre>Flood "plaim management: Discuss methods of how the development site will be filled to negate impacts of run-off from entering "Waiawa" Stream during lot grading operations. Disclose the type of permits to be obtained if work is to be conducted in the flood way or flood fringe areas. Is the project site within the Special Management Area of Oahu?</pre> Transportation <pre>Traffic Study: Provide a regional traffic analysis of the Alies to Naipahu area to assess the adverse impacts that are and affect the project site during weekdays during vocational school operations and during the evening and weekends from Laborers' Union social functions. With the certain worsening of traffic congestion of the highway system from the opening of the Pearl Highlands Center on Kamehameha Highway at Acacts Road this summer and that warehouse properties by the City, the traffic Studies and and the future development of the Navy's Pearl City Junction and Manane Warehouse properties by the City, the traffic Sureau of Prisons, somewhere in Pearl City, the traffic Insection on Pearl City Pennicula, as well as the location of the Federal Detention Center as proposed by the US. Bureau of Prisons, somewhere in Pearl City, the traffic impact on the proposed vocational achoel weter to chose unilizing the project site, in accordance with the policy of the Board of Water Supply to provide water to service the project site, in accordance with the policy of the Board of Water Supply to provide water commitment based on source, storage and transmission.</pre> 		Page	2
 Public Safety Flood "plain" management: Discuss methods of how the development site will be filled to negate impacts of run-off from entering "Waiawa" Stream during lot grading operations. Disclose the type of permits to be obtained if work is to be conducted in the flood way or flood fringe areas. Is the project site within the Special Management Area of Oahu? Transportation Traffic Study: Provide a regional traffic analysis of the Alea to Walpahu area to assess the adverse impacts that are anticipated to occur from the increase of traffic volumes and affect the project site during weekdays during vocational school operations and during the evening and weekends from Laborers' Union social functions. With the certain worsening of traffic congestion of the highway system from the opening of the Pearl Highlands Center on Kamehameha Highway at Acacia Road this summer and the future development of the Navy's Pearl City Junction and Manana Warehouse properties by the City, the propsed Honolulu Rapid Transit System route and Mass Transit Station along Kamehameha Highway, the Navy Surtass development on Pearl City Peninsula, as well as the location of the Federal Detention Center as proposed by the U.S. Bureau of Prisons, somewhere in Pearl City, the traffic impact on the proposed vocational school will be critical for those utilizing the project site and the ability of drivers to safely exit and enter existing travelways. Therefore, how will egress and ingress for the project site be specifically implemented with or without the remnant Toadway parcei purchase? Utilities <u>Potable Water</u>: Discuss the availability and alternatives for wastewater disposal, in anticipation that the public sever system at Ronouliuli may be inadequate due to lack of capacity or methods for sever treatment. How will a potential private wastewater treatment. How will a potential private wastewater treatment and storage facilities impact Waiawa Stream and the groundwater table			air pollution standards with the generation of fugitive dust from outdoor classroom demonstrations of training
 development size will be filled to negate impacts of run-off from entering "Walawa" Stream during lot grading operations. Disclose the type of permits to be obtained if work is to be conducted in the flood way or flood fringe areas. Is the project site within the Special Management Area of Oahu? Transportation Transportation transfic analysis of the Alea to Walpahu area to assess the adverse impacts that are anticipated to occur from the increase of traffic volumes and affect the project site during weekdays during vocational school operations and during the evening and weekends from Laborers' Union social functions. With the certain worsening of traffic congestion of the highway system from the opening of the Pearl Highlands Center on Kamehameha Highway at Acacia Road this summer and the future development of the Navy's Pearl City Junction and Manana Warehouse properties by the City, the proposed Honolulu Rapid Transit System route and Mass Transit Station along Kamehameha Highway, as well as the location of the Federal Detention Center as proposed by the U.S. Bureau of Prisons, somewhere in Pearl City, the traffic impact on the proposed vocational school will be critical for those utilizing the project site and the ability of drivers to safely exit and enter existing travelways. Therefore, how will egress and ingress for the project site be specifically unplementage with or without the remnant Toadway parcel purchase? Utilities Potable Water: Discuss the availability and alternatives for wastewater disposal, in anticipation that the public sever system at Honoulium may be inadequate due to lack of capacity or methods for sever treatment. How will a potential private wastewater treatment and storage facilities impact Waiawa Stream and the groundwater table of the Pearl Harbor Aquifer. 		2.	Public Safety
 project site within the Special Management Area of Oahu? 3. Transportation Traffic Study: Provide a regional traffic analysis of the Alea to Walpahu area to assess the adverse impacts that are anticipated to occur from the increase of traffic volumes and affect the project site during weekdays during vocational school operations and during the evening and weekends from Laborers' Union social functions. With the certain worsening of traffic congestion of the highway system from the opening of the Pearl Highlands Center on Kamehameha Highway at Acacia Road this summer and the future development of the Navy's Pearl City Junction and Manana Warehouse properties by the City, the proposed Honolulu Rapid Transit System route and Mass Transit Station along Kamehameha Highway, the Navy Surtass development on Pearl City Peninsula, as well as the location of the Federal Detention Center as proposed by the U.S. Bureau of Prisons, somewhere in Pearl City, the traffic impact on the propead vocational school will be critical for those utilizing the project site and the ability of drivers to safely exit and enter existing travelways. Therefore, how will egress and ingress for the project site be specifically implemented with or without the remnant Toadway parcel purchase? 4. Utilities a. Potable Water: Discuss availability of water to service the project site, in accordance with the policy of the Board of Water Supply to provide water commitment based on source, storage and transmission. b. Sanitary Sewer: Discuss the availability and alternatives for wastewater disposal, in anticipation that the public sewer system at Honouliuli may be inadequate due to lack of capacity or methods for sewer treatment. How will a potential private wastewater treatment and storage facilities impact Waiawa Stream and the groundwater table of the Pearl Harbor Aquifer. 	Ŕ		development site will be filled to negate impacts of run-off from entering "Waiawa" Stream during lot grading operations. Disclose the type of permits to be obtained if work is to be
 Traffic Study: Provide a regional traffic analysis of the Alea to Walpahu area to assess the adverse impacts that are anticipated to occur from the increase of traffic volumes and affect the project site during weekdays during vocational school operations and during the evening and weekends from Laborers' Union social functions. With the certain worsening of traffic congestion of the highway system from the opening of the Pearl Highlands Center on Kamehameha Highway at Acacia Road this summer and the future development of the Navy's Pearl City Junction and Manana Warehouse properties by the City, the proposed Honolulu Rapid Transit System route and Mass Transit Station along Kamehameha Highway, the Navy Surtass development on Pearl City Peninsula, as well as the location of the Federal Detention Center as proposed by the U.S. Bureau of Prisons, somewhere in Pearl City, the traffic impact on the proposed vocational school will be critical for those utilizing the project site and the ability of drivers to safely exit and enter existing travelways. Therefore, how will egress and ingress for the project site be specifically implemented with, or without the remnant Töadway parcel purchase? Utilities Potable Water: Discuss availability of water to service the project site, in accordance with the policy of the Board of Water Supply to provide water commitment based on source, storage and transmission. Sanitary Sewer: Discuss the availability and alternatives for wastewater disposal, in anticipation that the public sewer system at Honouluili may be inadequate due to lack of capacity or methods for sewer treatment. How will a potential private wastewater dreatment and storage facilities impact Waiawa Stream and the groundwater table of the Pearl Harbor Aquifer. 	1		
 vocational school operations and during the evening and weekends from Laborers' Union social functions. With the certain worsening of traffic congestion of the highway system from the opening of the Pearl Highlands Center on Kamehameha Highway at Acacia Road this summer and the future development of the Navy's Pearl City Junction and Manana Warehouse properties by the City, the proposed Honolulu Rapid Transit System route and Mass Transit Station along Kamehameha Highway, the Navy Surtass development on Pearl City Peninsula, as well as the location of the Federal Detention Center as proposed by the U.S. Bureau of Prisons, somewhere in Pearl City, the traffic impact on the proposed vocational school will be critical for those utilizing the project site and the ability of drivers to safely exit and enter existing travelways. Therefore, how will egress and ingress for the project site be specifically umplemented with or without the remnant Toadway parcel purchase? 4. Utilities <u>Potable Water</u>: Discuss availability of water to service the project site, in accordance with the policy of the Board of Water Supply to provide water commitment based on source, storage and transmission. <u>Sanitary Sewer</u>: Discuss the availability and alternatives for wastewater disposal, in anticipation that the public sever system at Honouliuli may be inadequate due to lack of capacity or methods for sewer treatment. How will a potential private wastewater treatment. How will a potential private wastewater and the groundwater table of the Pearl Harbor Aquifer. 	al.	3.	<u>Traffic Study</u> : Provide a regional traffic analysis of the Alea to Walpahu area to assess the adverse impacts that are anticipated to occur from the increase of traffic volumes
 Genter on Kamehameha Highway at Acacia Road this summer and the future development of the Navy's Pearl City Junction and Manana Warehouse properties by the City, the proposed Honolulu Rapid Transit System route and Mass Transit Station along Kamehameha Highway, the Navy Surtass development on Pearl City Peninsula, as well as the location of the Federal Detention Center as proposed by the U.S. Bureau of Prisons, somewhere in Pearl City, the traffic impact on the proposed vocational school will be critical for those utilizing the project site and the ability of drivers to safely exit and enter existing travelways. Therefore, how will egress and ingress for the project site be specifically implemented with or without the remnant Toadway parce: purchase? Utilities Potable Water: Discuss availability of water to service the project site, in accordance with the policy of the Board of Water Supply to provide water commitment based on source, storage and transmission. Sanitary Sever: Discuss the availability and alternatives for wastewater disposal, in anticipation that the public sever system at Honouliuli may be inadequate due to lack of capacity or methods for sever treatment. How will a potential private wastewater treatment and storage facilities impact Waiawa Stream and the groundwater table of the Pearl Harbor Aquifer. 			vocational school operations and during the evening and weekends from Laborers' Union social functions. With the certain worsening of traffic congestion of the
 development on Pearl City Peninsula, as well as the location of the Federal Detention Center as proposed by the U.S. Bureau of Prisons, somewhere in Pearl City, the traffic impact on the proposed vocational school will be critical for those utilizing the project site and the ability of drivers to safely exit and enter existing travelways. Therefore, how will egress and ingress for the project site be specifically implemented with or without the remnant Toadway parcel purchase? 4. Utilities a. Potable Water: Discuss availability of water to service the project site, in accordance with the policy of the Board of Water Supply to provide water commitment based on source, storage and transmission. b. Sanitary Sewer: Discuss the availability and alternatives for wastewater disposal, in anticipation that the public sewer system at Honouliuli may be inadequate due to lack of capacity or methods for sewer treatment. How will a potential private wastewater disawa Stream and the groundwater table of the Pearl Harbor Aquifer. 			Center on Kamehameha Highway at Acacia Road this summer and the future development of the Navy's Pearl City Junction and Manana Warehouse properties by the City, the proposed
 impact on the proposed vocational school will be critical for those utilizing the project site and the ability of drivers to safely exit and enter existing travelways. Therefore, how will egress and ingress for the project site be specifically implemented with or without the remnant Toadway parcel purchase? 4. Utilities a. Potable Water: Discuss availability of water to service the project site, in accordance with the policy of the Board of Water Supply to provide water commitment based on source, storage and transmission. b. Sanitary Sewer: Discuss the availability and alternatives for wastewater disposal, in anticipation that the public sewer system at Honouliuli may be inadequate due to lack of capacity or methods for sewer treatment. How will a potential private wastewater diadewas Stream and the groundwater table of the Pearl Harbor Aquifer. 			Station along Kamehameha Highway, the Navy Surtass development on Pearl City Peninsula, as well as the location of the Federal Detention Center as proposed by the U.S.
 be specifically implemented with or without the remnant roadway parcel purchase? 4. Utilities a. Potable Water: Discuss availability of water to service the project site, in accordance with the policy of the Board of Water Supply to provide water commitment based on source, storage and transmission. b. Sanitary Sewer: Discuss the availability and alternatives for wastewater disposal, in anticipation that the public sewer system at Honouliuli may be inadequate due to lack of capacity or methods for sewer treatment. How will a potential private wastewater treatment and storage facilities impact Waiawa Stream and the groundwater table of the Pearl Harbor Aquifer. 			impact on the proposed vocational school will be critical for those utilizing the project site and the ability of drivers to safely exit and enter existing travelways.
 4. Utilities a. <u>Potable Water</u>: Discuss availability of water to service the project site, in accordance with the policy of the Board of Water Supply to provide water commitment based on source, storage and transmission. b. <u>Sanitary Sewer</u>: Discuss the availability and alternatives for wastewater disposal, in anticipation that the public sewer system at Honouliuli may be inadequate due to lack of capacity or methods for sewer treatment. How will a potential private wastewater treatment and storage facilities impact Waiawa Stream and the groundwater table of the Pearl Harbor Aquifer. 	FD		be specifically implemented with or without the remnant
 service the project site, in accordance with the policy of the Board of Water Supply to provide water commitment based on source, storage and transmission. b. Sanitary Sewer: Discuss the availability and alternatives for wastewater disposal, in anticipation that the public sewer system at Honouliuli may be inadequate due to lack of capacity or methods for sewer treatment. How will a potential private wastewater treatment and storage facilities impact Waiawa Stream and the groundwater table of the Pearl Harbor Aquifer. 	·	4.	
Alternatives for Wastewater disposal, in anticipation that the public sewer system at Honouliuli may be inadequate due to lack of capacity or methods for sewer treatment. How will a potential private wastewater treatment and storage facilities impact Waiawa Stream and the groundwater table of the Pearl Harbor Aquifer.			service the project site, in accordance with the policy of the Board of Water Supply to provide water
treatment and storage facilities impact Waiawa Stream and the groundwater table of the Pearl Harbor Aquifer.			alternatives for wastewater disposal, in anticipation that the public sewer system at Honouliuli may be
			treatment. How will a potential private wastewater treatment and storage facilities impact Waiawa Stream
	21		

J. Robin Foster March 29, 1993 Page 3

[

[

ľ

P

)) []

. Я

いた。それにおきたりのができたがないがくればいたがありためがありたがありたがないのであったがいたができたからよりたいができたがあり、これでいたがありできたがないがあります。 それに、それにおきたりのができたがないがくればいたがありためがありたがありたがいたがあったができたからよりたいですが、これにいたがいた。これには、これにおりていたが、これには、これには、これには、これには、これには、これに、

Based on the receipt of satisfactory responses to the above listed concerns, the Pearl City Neighborhood Board will defer any action on the Development Plan Land Use Map Amendment for Industrial use of the property during the 1993 Annual Review period. Although we feel that the use of the site may be appropriate for the planned uses, the overall benefit of this facility to the community must first meet environmental objectives.

Very Truly Yours,

Thomas K. Y. Karn G.V. Chairman

cc: Wallace Omori, AIA
 -Eugene Takahashi, DGP
 Councilmember Arnold Morgado, Jr.
 Norman Janeki, Jr., LIUNA, Local 368
 Waipahu Neighborhood Board No. 22
 Pearl City Neighborhood Board Members
 Neighborhood Commission Office

WALLACE Y. OMORI, AIA ARCHITECTURE-INTERIORS-BPACE PLANNING DAVIES PACTURE ENTERIOR DAVIES PACTURE ENTERIOR June 15, 1993 MENDICUL, MANUAL DESIS June 15, 1993 MENDICULU, MANUAL DESIS June 15, 1993 MENDICUL, MANUAL DESIS June 15, 1993 MENDICULU, MANUAL DESIS June 15, 1993 June 15, 1993 MENDICUL, MANUAL DESIS June 15, 1993 June 15, 1993 June 15, 1993 June 15, 1993 MENDICULU, MANUAL DESIS June 16, 1905 Project: Laborers' International Union of North America, Local 368 Subject: Final Environmental Assessment Forwarded herewith is one copy of the Final Environmental Assessment (FEA) for the above project. Thank you for reviewing and responding to the Application for a Development Plan Amendment and Environmental Assessment, submitted to you earlier. Lomments in your letter		
WALLACE Y. OMORI, AIA ARCHITEGTURE-INTERIORS-SPACE PLANNING DAVIES FACING CENTER DAVIES FACING CENTER Davies FACTURE CENTER	a.	
WALLACE Y. OMORI, AIA ARCHITEGTURE_INTERIORS-SPACE FLANNING Davies FACIFIC CENTER Thomas K. Y. Kam Chairman Pearl City Neighborhood Board P.O. Box 1825 Honolulu, Hawail 96732 Project: Laborers' International Union of North America, Local 368 Subject: Final Environmental Assessment Proverded herewith is one copy of the Final Environmental Assessment (FEA) for the above project. Thank you for reviewing and responding to the Application for a Development Plan Amendment and Environmental Assessment, Submitted to you earlier. Comments in your letter to the Department of General Planning, dated March 29, 1993 will be addressed as follows: 1a. Various methods will be employed to control noise from training course activities and after-hour events in the Multi-purpose room. Plase refer to Section V-E, item 1, which has been revised. 1b. Periodic water-spraying of affected areas, holding of classes indoors, and alternative teaching methods are potential means of controlling dust generated by the training courses. Please refer to Section V-E, item 2, which has been revised. 2. No development will occur in the Flood Fringe areas. The project will employ various measures to ensure that Waiawa Stream remains unaffected by the construction and operation of	P	
ARCHITECTURE_INTERIORS-SPACE PLANNING DAVES PACHOLONTER And BUNCH FARET. AUVISION TRELEPHONE FORCE AUVISION TRELEPHONE TRELEPHONE TRELEPHONE FORCE AUVISION TRELEPHONE TRELEP	1	
 DAVIES PACIFIC CENTER Set BEACK FURCH, SUPERING TELEPHORM COOD SESSENT TELEPHORM COOD SESSENT Post 1255 HONOLUL, Hawaii 96782 Project: Laborers' International Union of NOTEL America, Local 368 Subject: Final Environmental Assessment Forwarded herewith is one copy of the Final Environmental Assessment (FEA) for the above project. Thank you for reviewing and responding to the Application for a Development Plan Amendment and Environmental Assessment, submitted to you earlier. Comments in your letter to the Department of General Planning, dated March 29, 1993 will be addressed as follows: 1a. Various methods will be employed to control noise from training course activities and after-hour events in the Multi-purpose room. Please refer to Section V-E, item 1, which has been revised. 1b. Periodic water-spraying of affected areas, holding of classes indoors, and alternative teaching methods are potential means of controlling dust generated by the training courses. Please refer to Section V-E, item 2, which has been revised. No development will occur in the Flood Fringe areas. The project will employ various measures to ensure that Waiawa Stream remains unaffected by the construction and operation of the facilities. An Erosion Control Plan will be implemented prior to grading, and permanent means will be designed into the project to prevent runoff from the facilities from entering the stream. Please refer to Section V-D, item 4, and Section V-E, item 5D, which have been revised. A Traffic Impact Analysis Report is currently being undertaken on the site by Pacific Planning and Emperiment The applicant intends to implement 	PI	WALLACE Y. OMORI, AIA
 June 15, 1993 June 15, 1993 Thomas K. Y. Kam Chairman Pearl City Neighborhood Board P.O. Box 1825 Honolulu, Hawaii 96732 Project: Laborers' International Union of North America, Local 368 Subject: Final Environmental Assessment Forwarded herewith is one copy of the Final Environmental Assessment (FEA) for the above project. Thank you for reviewing and responding to the Application for a Development Plan Amendment and Environmental Assessment, submitted to you earlier. Comments in your letter to the Department of General Planning, dated March 29, 1993 will be addressed as follows: Ia. Various methods will be employed to control noise from training course activities and after-hour events in the Multi-purpose room. Please refer to Section V-E, item 1, which has been revised. Ib. Periodic water-spraying of affected areas, holding of classes indoors, and alternative teaching methods are potential means of controlling dust generated by the training course. Please refer to Section V-E, item 2, which has been revised. No development Will occur in the Flood Fringe areas. The project will employ various measures to ensure that Waiawa Stream remains unaffected by the construction and operation of the facilities. An Brosion Control Plan will be implemented prior to grading, and permanent means will be designed into the project to prevent runoff from the facilities from entering the stream. Please refer to Section V-D, item 4, and Section V-E, item 55, which have been revised. A Taffic Impact Analysis Report is currently being undertaken on the site by Pacific Planning and Environment, Environment 60, The applicant intends to implement 		ARCHITECTURE-INTERIORS-SPACE PLANNING
 Themony (use subset) Thomas K. Y. Kam Chairman Pearl City Neighborhood Board P.O. Box 1025 Honolulu, Hawaii 96732 Project: Laborers' International Union of North America, Local 368 Subject: Final Environmental Assessment Forwarded herewith is one copy of the Final Environmental Assessment (FEA) for the above project. Thank you for reviewing and responding to the Application for a Development Plan Amendment and Environmental Assessment, submitted to you earlier. Comments in your letter to the Department of General Planning, dated March 29, 1993 will be addressed as follows: Ia. Various methods will be employed to control noise from training course activities and after-hour events in the Multi-purpose room. Please refer to Section V-E, item 1, which has been revised. Ib. Periodic water-spraying of affected areas, holding of classes indoors, and alternative teaching methods are potential means of controling dust generated by the training courses. Please refer to Section V-E, item 2, which has been revised. No development will occur in the Flood Fringe areas. The project will employ various measures to ensure that Waiawa Stream remains unaffected by the construction and operation of the facilities. An Broein Control Plan will be implemented prior to grading, and permanent means will be designed into the project to prevent runoff from the facilities from entering the stream. Please refer to Section V-D, item 4, and Section V-E, item 5b, which have been revised. A Traffic Impact Analysis Report is currently being undertaken on the site by Pacific Planning and Environ The project in The applicant intends to implement 	P	841 BISHOP STREET, SUITE 301 JUNE 15, 1993
 Chairman Pearl City Neighborhood Board P.O. Box 1025 Honolulu, Hawaii 96732 Project: Laborers' International Union of North America, Local 366 Subject: Final Environmental Assessment Forwarded herewith is one copy of the Final Environmental Assessment (FEA) for the above project. Thank you for reviewing and responding to the Application for a Development Plan Amendment and Environmental Assessment, submitted to you earlier. Comments in your letter to the Department of General Planning, dated March 29, 1993 will be addressed as follows: Ia. Various methods will be employed to control noise from training course activities and after-hour events in the Multi-purpose room. Please refer to Section V-E, item 1, which has been revised. Ib. Periodic water-spraying of affected areas, holding of classes indoors, and alternative teaching methods are potential means of controlling dust generated by the training courses. Please refer to Section V-E, item 2, which has been revised. No development will occur in the Flood Fringe areas. The project will employ various measures to ensure that Waiawa Stream remains unaffected by the construction and operation of the facilities. An Erosion Control Plan will be implemented prior to grading, and permanent means will be designed into the project to prevent runoff from the facilities from entering the stream. Please refer to Section V-D, item 4, and 'Section V-E, item 5b, which have been revised. A Traffic Impact Analysis Report is currently being undertaken on the site by Pacific Planning and Environment, The applicant intends to implement 	13	
 Chairman Pearl City Neighborhood Board P.O. Box 1025 Honolulu, Hawaii 96732 Project: Laborers' International Union of North America, Local 366 Subject: Final Environmental Assessment Forwarded herewith is one copy of the Final Environmental Assessment (FEA) for the above project. Thank you for reviewing and responding to the Application for a Development Plan Amendment and Environmental Assessment, submitted to you earlier. Comments in your letter to the Department of General Planning, dated March 29, 1993 will be addressed as follows: Ia. Various methods will be employed to control noise from training course activities and after-hour events in the Multi-purpose room. Please refer to Section V-E, item 1, which has been revised. Ib. Periodic water-spraying of affected areas, holding of classes indoors, and alternative teaching methods are potential means of controlling dust generated by the training courses. Please refer to Section V-E, item 2, which has been revised. No development will occur in the Flood Fringe areas. The project will employ various measures to ensure that Waiawa Stream remains unaffected by the construction and operation of the facilities. An Erosion Control Plan will be implemented prior to grading, and permanent means will be designed into the project to prevent runoff from the facilities from entering the stream. Please refer to Section V-D, item 4, and 'Section V-E, item 5b, which have been revised. A Traffic Impact Analysis Report is currently being undertaken on the site by Pacific Planning and Environment, The applicant intends to implement 		
 P.O. Box 1025 Honolulu, Hawaii 96732 Project: Laborers' International Union of North America, Local 368 Subject: Final Environmental Assessment Forwarded herewith is one copy of the Final Environmental Assessment (FEA) for the above project. Thank you for reviewing and responding to the Application for a Development Plan Amendment and Environmental Assessment, submitted to you earlier. Comments in your letter to the Department of General Planning, dated March 29, 1993 will be addressed as follows: Ia. Various methods will be employed to control noise from training course activities and after-hour events in the Multi-purpose room. Please refer to Section V-E, item 1, which has been revised. Ib. Periodic water-spraying of affected areas, holding of classes indoors, and alternative teaching methods are potential means of controlling dust generated by the training courses. Please refer to Section V-E, item 2, which has been revised. No development will occur in the Flood Fringe areas. The project will employ various measures to ensure that Waiawa Stream remains unaffected by the construction and operation of the facilities. An Erosion Control Flam will be implemented prior to grading, and permanent means will be designed into the project to prevent runoff from the facilities from entering the stream. Please refer to Section V-D, item 4, and 'Section V-E, item 5b, which have been revised. A Traffic Impact Analysis Report is currently being undertaken on the site by Pacific Planning and Environment The applicant intends to implement 	11	
 Project: Laborers' International Union of North America, Local 368 Subject: Final Environmental Assessment Forwarded herewith is one copy of the Final Environmental Assessment (FEA) for the above project. Thank you for reviewing and responding to the Application for a Development Plan Amendment and Environmental Assessment, submitted to you earlier. Comments in your letter to the Department of General Planning, dated March 29, 1993 will be addressed as follows: Ia. Various methods will be employed to control noise from training course activities and after-hour events in the Multi-purpose room. Please refer to Section V-E, item 1, which has been revised. Ib. Periodic water-spraying of affected areas, holding of classes indoors, and alternative teaching methods are potential means of controlling dust generated by the training courses. Please refer to Section V-E, item 2, which has been revised. No development will occur in the Flood Fringe areas. The project will employ various measures to ensure that Waiawa Stream remains unaffected by the construction and operation of the facilities. An Erosion Control Plan will be implemented prior to grading, and permanent means will be designed into the project to prevent runoff from the facilities from entering the stream. Please refer to Section V-D, item 4, and Section V-E, item 5b, which have been revised. A Traffic Impact Analysis Report is currently being undertaken on the site by Pacific Planning and Envincering. Inc. The application timeds to implement 	P	
 North America, Local 368 Subject: Final Environmental Assessment Forwarded herewith is one copy of the Final Environmental Assessment (FEA) for the above project. Thank you for reviewing and responding to the Application for a Development Plan Amendment and Environmental Assessment, submitted to you earlier. Comments in your letter to the Department of General Planning, dated March 29, 1993 will be addressed as follows: 1a. Various methods will be employed to control noise from training course activities and after-hour events in the Multi-purpose room. Please refer to Section V-E, item 1, which has been revised. 1b. Periodic water-spraying of affected areas, holding of classes indoors, and alternative teaching methods are potential means of controlling dust generated by the training courses. Please refer to Section V-E, item 2, which has been revised. A. No development will occur in the Flood Fringe areas. The project will employ various measures to ensure that Waiawa Stream remains unaffected by the construction and operation of the facilities. An Erosion Control Plan will be implemented prior to grading, and permanent means will be designed into the project to prevent runoff from the facilities from entering the stream. Please refer to Section V-D, item 4, and Section V-E, item 5b, which have been revised. A Traffic Impact Analysis Report is currently being undertaken on the site by Pacific Planning and 	h	
 North America, Local 368 Subject: Final Environmental Assessment Forwarded herewith is one copy of the Final Environmental Assessment (FEA) for the above project. Thank you for reviewing and responding to the Application for a Development Plan Amendment and Environmental Assessment, submitted to you earlier. Comments in your letter to the Department of General Planning, dated March 29, 1993 will be addressed as follows: 1a. Various methods will be employed to control noise from training course activities and after-hour events in the Multi-purpose room. Please refer to Section V-E, item 1, which has been revised. 1b. Periodic water-spraying of affected areas, holding of classes indoors, and alternative teaching methods are potential means of controlling dust generated by the training courses. Please refer to Section V-E, item 2, which has been revised. A. No development will occur in the Flood Fringe areas. The project will employ various measures to ensure that Waiawa Stream remains unaffected by the construction and operation of the facilities. An Erosion Control Plan will be implemented prior to grading, and permanent means will be designed into the project to prevent runoff from the facilities from entering the stream. Please refer to Section V-D, item 4, and Section V-E, item 5b, which have been revised. A Traffic Impact Analysis Report is currently being undertaken on the site by Pacific Planning and 	23	Project: Laborers' International Union of
 Forwarded herewith is one copy of the Final Environmental Assessment (FEA) for the above project. Thank you for reviewing and responding to the Application for a Development Plan Amendment and Environmental Assessment, submitted to you earlier. Comments in your letter to the Department of General Planning, dated March 29, 1993 will be addressed as follows: 1a. Various methods will be employed to control noise from training course activities and after-hour events in the Multi-purpose room. Please refer to Section V-E, item 1, which has been revised. 1b. Periodic water-spraying of affected areas, holding of classes indoors, and alternative teaching methods are potential means of controlling dust generated by the training courses. Please refer to Section V-E, item 2, which has been revised. 2. No development will occur in the Flood Fringe areas. The project will employ various measures to ensure that Waiawa Stream remains unaffected by the construction and operation of the facilities. An Erosion Control Plan will be implemented prior to grading, and permanent means will be designed into the project to prevent runoff from the facilities from entering the stream. Please refer to Section V-D, item 4, and Section V-E, item 5b, which have been revised. 3. A Traffic Impact Analysis Report is currently being undertaken on the site by Pacific Planning and Environment means to the site by Pacific Planning and 	Ē.	North America, Local 368
 Forwarded herewith is one copy of the Final Environmental Assessment (FEA) for the above project. Thank you for reviewing and responding to the Application for a Development Plan Amendment and Environmental Assessment, submitted to you earlier. Comments in your letter to the Department of General Planning, dated March 29, 1993 will be addressed as follows: 1a. Various methods will be employed to control noise from training course activities and after-hour events in the Multi-purpose room. Please refer to Section V-E, item 1, which has been revised. 1b. Periodic water-spraying of affected areas, holding of classes indoors, and alternative teaching methods are potential means of controlling dust generated by the training courses. Please refer to Section V-E, item 2, which has been revised. No development will occur in the Flood Fringe areas. The project will employ various measures to ensure that Waiawa Stream remains unaffected by the construction and operation of the facilities. An Erosion Control Plan will be implemented prior to grading, and permanent means will be designed into the project to prevent runoff from the facilities from entering the stream. Please refer to Section V-D, item 4, and Section V-E, item 5D, which have been revised. A Traffic Impact Analysis Report is currently being undertaken on the site by Pacific Planning and Environment means 	b 1	Subject: Final Environmental Assessment
Assessment (FEA) for the above project. Thank you for reviewing and responding to the Application for a Development Plan Amendment and Environmental Assessment, submitted to you earlier. Comments in your letter to the Department of General Planning, dated March 29, 1993 will be addressed as follows: 1a. Various methods will be employed to control noise from training course activities and after-hour events in the Multi-purpose room. Please refer to Section V-E, item 1, which has been revised. 1b. Periodic water-spraying of affected areas, holding of classes indoors, and alternative teaching methods are potential means of controlling dust generated by the training courses. Please refer to Section V-E, item 2, which has been revised. 2. No development will occur in the Flood Fringe areas. The project will employ various measures to ensure that Waiawa Stream remains unaffected by the construction and operation of the facilities. An Erosion Control Plan will be implemented prior to grading, and permanent means will be designed into the project to prevent runoff from the facilities from entering the stream. Please refer to Section V-D, item 4, and 'Section V-E, item 5, which have been revised. 3. A Traffic Impact Analysis Report is currently being undertaken on the site by Pacific Planning and Engineering. Inc. The applicant intends to implement		Forwarded herewith is one copy of the Final Environmental
 Development Plan Amendment and Environmental Assessment, submitted to you earlier. Comments in your letter to the Department of General Planning, dated March 29, 1993 will be addressed as follows: la. Various methods will be employed to control noise from training course activities and after-hour events in the Multi-purpose room. Please refer to Section V-E, item 1, which has been revised. lb. Periodic water-spraying of affected areas, holding of classes indoors, and alternative teaching methods are potential means of controlling dust generated by the training courses. Please refer to Section V-E, item 2, which has been revised. No development will occur in the Flood Fringe areas. The project will employ various measures to ensure that Waiawa Stream remains unaffected by the construction and operation of the facilities. An Erosion Control Plan will be implemented prior to grading, and permanent means will be designed into the project to prevent runoff from the facilities from entering the stream. Please refer to Section V-D, item 4, and 'Section V-E, item 5b, which have been revised. A Traffic Impact Analysis Report is currently being undertaken on the site by Pacific Planning and Encineering. Inc. The applicant intends to implement 		Assessment (FEA) for the above project. Thank you lot reviewing and responding to the Application for a
 Comments in your letter to the Department of General Planning, dated March 29, 1993 will be addressed as follows: la. Various methods will be employed to control noise from training course activities and after-hour events in the Multi-purpose room. Please refer to Section V-E, item 1, which has been revised. lb. Periodic water-spraying of affected areas, holding of classes indoors, and alternative teaching methods are potential means of controlling dust generated by the training courses. Please refer to Section V-E, item 2, which has been revised. No development will occur in the Flood Fringe areas. The project will employ various measures to ensure that Waiawa Stream remains unaffected by the construction and operation of the facilities. An Erosion Control Plan will be implemented prior to grading, and permanent means will be designed into the project to prevent runoff from the facilities from entering the stream. Please refer to Section V-D, item 4, and Section V-E, item 5b, which have been revised. A Traffic Impact Analysis Report is currently being undertaken on the site by Pacific Planning and Engineering. Inc. The applicant intends to implement 		Development Plan Amendment and Environmental Assessment,
 Planning, dated March 29, 1993 will be addressed as follows: la. Various methods will be employed to control noise from training course activities and after-hour events in the Multi-purpose room. Please refer to Section V-E, item 1, which has been revised. lb. Periodic water-spraying of affected areas, holding of classes indoors, and alternative teaching methods are potential means of controlling dust generated by the training courses. Please refer to Section V-E, item 2, which has been revised. No development will occur in the Flood Fringe areas. The project will employ various measures to ensure that Waiawa Stream remains unaffected by the construction and operation of the facilities. An Erosion Control Plan will be implemented prior to grading, and permanent means will be designed into the project to prevent runoff from the facilities from entering the stream. Please refer to Section V-D, item 4, and Section V-E, item 5b, which have been revised. A Traffic Impact Analysis Report is currently being undertaken on the site by Pacific Planning and Engineering. Inc. The applicant intends to implement 	t∙∎	submitted to you earlier.
 follows: la. Various methods will be employed to control noise from training course activities and after-hour events in the Multi-purpose room. Please refer to Section V-E, item 1, which has been revised. lb. Periodic water-spraying of affected areas, holding of classes indoors, and alternative teaching methods are potential means of controlling dust generated by the training courses. Please refer to Section V-E, item 2, which has been revised. 2. No development will occur in the Flood Fringe areas. The project will employ various measures to ensure that Waiawa Stream remains unaffected by the construction and operation of the facilities. An Erosion Control Plan will be implemented prior to grading, and permanent means will be designed into the project to prevent runoff from the facilities from entering the stream. Please refer to Section V-D, item 4, and Section V-E, item 5b, which have been revised. 3. A Traffic Impact Analysis Report is currently being undertaken on the site by Pacific Planning and Engineering. Inc. The applicant intends to implement 	p.	Comments in your letter to the Department of General
 la. Various methods will be employed to control noise from training course activities and after-hour events in the Multi-purpose room. Please refer to Section V-E, item 1, which has been revised. lb. Periodic water-spraying of affected areas, holding of classes indoors, and alternative teaching methods are potential means of controlling dust generated by the training courses. Please refer to Section V-E, item 2, which has been revised. 2. No development will occur in the Flood Fringe areas. The project will employ various measures to ensure that Waiawa Stream remains unaffected by the construction and operation of the facilities. An Erosion Control Plan will be implemented prior to grading, and permanent means will be designed into the project to prevent runoff from the facilities from entering the stream. Please refer to Section V-D, item 4, and Section V-E, item 5b, which have been revised. 3. A Traffic Impact Analysis Report is currently being undertaken on the site by Pacific Planning and Engineering. Inc. The applicant intends to implement 	11	
 1a. Various methods will be employed to control holds intermined training course activities and after-hour events in the Multi-purpose room. Please refer to Section V-E, item 1, which has been revised. 1b. Periodic water-spraying of affected areas, holding of classes indoors, and alternative teaching methods are potential means of controlling dust generated by the training courses. Please refer to Section V-E, item 2, which has been revised. 2. No development will occur in the Flood Fringe areas. The project will employ various measures to ensure that Waiawa Stream remains unaffected by the construction and operation of the facilities. An Erosion Control Plan will be implemented prior to grading, and permanent means will be designed into the project to prevent runoff from the facilities from entering the stream. Please refer to Section V-D, item 4, and Section V-E, item 5b, which have been revised. 3. A Traffic Impact Analysis Report is currently being undertaken on the site by Pacific Planning and Engineering. Inc. The applicant intends to implement 	p.a	
 Multi-purpose room. Please refer to Section V-E, item which has been revised. 1b. Periodic water-spraying of affected areas, holding of classes indoors, and alternative teaching methods are potential means of controlling dust generated by the training courses. Please refer to Section V-E, item 2, which has been revised. No development will occur in the Flood Fringe areas. The project will employ various measures to ensure that Waiawa Stream remains unaffected by the construction and operation of the facilities. An Erosion Control Plan will be implemented prior to grading, and permanent means will be designed into the project to prevent runoff from the facilities from entering the stream. Please refer to Section V-D, item 4, and Section V-E, item 5b, which have been revised. A Traffic Impact Analysis Report is currently being undertaken on the site by Pacific Planning and Engineering. Inc. The applicant intends to implement 	-	training course activities and after-hour events in the
 Ib. Periodic water-spraying of affected areas, holding of classes indoors, and alternative teaching methods are potential means of controlling dust generated by the training courses. Please refer to Section V-E, item 2, which has been revised. No development will occur in the Flood Fringe areas. The project will employ various measures to ensure that Waiawa Stream remains unaffected by the construction and operation of the facilities. An Erosion Control Plan will be implemented prior to grading, and permanent means will be designed into the project to prevent runoff from the facilities from entering the stream. Please refer to Section V-D, item 4, and Section V-E, item 5b, which have been revised. A Traffic Impact Analysis Report is currently being undertaken on the site by Pacific Planning and Engineering. Inc. The applicant intends to implement 		Multi-purpose room. Please refer to Section V-E, item
 classes indoors, and alternative teaching methods are potential means of controlling dust generated by the training courses. Please refer to Section V-E, item 2, which has been revised. 2. No development will occur in the Flood Fringe areas. The project will employ various measures to ensure that Waiawa Stream remains unaffected by the construction and operation of the facilities. An Erosion Control Plan will be implemented prior to grading, and permanent means will be designed into the project to prevent runoff from the facilities from entering the stream. Please refer to Section V-D, item 4, and Section V-E, item 5b, which have been revised. 3. A Traffic Impact Analysis Report is currently being undertaken on the site by Pacific Planning and Engineering. Inc. The applicant intends to implement 		l, which has been revised. The Periodic water-spraving of affected areas, holding of
 training courses. Please refer to Section V-E, item 2, which has been revised. 2. No development will occur in the Flood Fringe areas. The project will employ various measures to ensure that Waiawa Stream remains unaffected by the construction and operation of the facilities. An Erosion Control Plan will be implemented prior to grading, and permanent means will be designed into the project to prevent runoff from the facilities from entering the stream. Please refer to Section V-D, item 4, and Section V-E, item 5b, which have been revised. 3. A Traffic Impact Analysis Report is currently being undertaken on the site by Pacific Planning and Engineering. Inc. The applicant intends to implement 	6.0	classes indoors, and alternative teaching methods are
 which has been revised. 2. No development will occur in the Flood Fringe areas. The project will employ various measures to ensure that Waiawa Stream remains unaffected by the construction and operation of the facilities. An Erosion Control Plan will be implemented prior to grading, and permanent means will be designed into the project to prevent runoff from the facilities from entering the stream. Please refer to Section V-D, item 4, and Section V-E, item 5b, which have been revised. 3. A Traffic Impact Analysis Report is currently being undertaken on the site by Pacific Planning and Engineering, Inc. The applicant intends to implement 	F	potential means of controlling dust generated by the
 2. No development will occur in the Flood Fringe areas. The project will employ various measures to ensure that Waiawa Stream remains unaffected by the construction and operation of the facilities. An Erosion Control Plan will be implemented prior to grading, and permanent means will be designed into the project to prevent runoff from the facilities from entering the stream. Please refer to Section V-D, item 4, and Section V-E, item 5b, which have been revised. 3. A Traffic Impact Analysis Report is currently being undertaken on the site by Pacific Planning and Engineering, Inc. The applicant intends to implement 	Car	which has been revised.
 Waiawa Stream remains unaffected by the construction and operation of the facilities. An Erosion Control Plan will be implemented prior to grading, and permanent means will be designed into the project to prevent runoff from the facilities from entering the stream. Please refer to Section V-D, item 4, and Section V-E, item 5b, which have been revised. A Traffic Impact Analysis Report is currently being undertaken on the site by Pacific Planning and Engineering, Inc. The applicant intends to implement 		2. No development will occur in the Flood Fringe areas.
and operation of the facilities. An Erosion Control Plan will be implemented prior to grading, and permanent means will be designed into the project to prevent runoff from the facilities from entering the stream. Please refer to Section V-D, item 4, and Section V-E, item 5b, which have been revised. 3. A Traffic Impact Analysis Report is currently being undertaken on the site by Pacific Planning and Engineering, Inc. The applicant intends to implement		The project will employ various measures to ensure that Wajawa Stream remains unaffected by the construction
Plan will be implemented prior to grading, and permanent means will be designed into the project to prevent runoff from the facilities from entering the stream. Please refer to Section V-D, item 4, and Section V-E, item 5b, which have been revised. 3. A Traffic Impact Analysis Report is currently being undertaken on the site by Pacific Planning and Engineering, Inc. The applicant intends to implement		and operation of the facilities. An Erosion Control
 prevent runoff from the facilities from entering the stream. Please refer to Section V-D, item 4, and Section V-E, item 5b, which have been revised. 3. A Traffic Impact Analysis Report is currently being undertaken on the site by Pacific Planning and Engineering, Inc. The applicant intends to implement 	P	Plan will be implemented prior to grading, and
stream. Please refer to Section V-D, item 4, and Section V-E, item 5b, which have been revised. 3. A Traffic Impact Analysis Report is currently being undertaken on the site by Pacific Planning and Engineering, Inc. The applicant intends to implement		permanent means will be designed into the project to provent runoff from the facilities from entering the
Section V-E, item 5b, which have been revised. 3. A Traffic Impact Analysis Report is currently being undertaken on the site by Pacific Planning and Engineering, Inc. The applicant intends to implement		stream. Please refer to Section V-D, item 4, and
undertaken on the site by Pacific Planning and Engineering, Inc. The applicant intends to implement		Section V-E, item 5b, which have been revised.
(' Engineering, Inc. The applicant intends to implement		3. A Traffic Impact Analysis Report is currently being undertaken on the site by Pacific Planning and
any roadway improvements identified in the report to	f F	Engineering, Inc. The applicant intends to implement
	2244	any roadway improvements identified in the report to

mitigate traffic impacts, subject to any applicable reviews and approvals. Please refer to Section V-D, item 1, which has been revised.

4a. Anticipated water use at the proposed facility will be relatively low. The Board of Water Supply will review

relatively low. The Board of Water Supply will review all development plans prior to construction and assess water charges as required. Refer to Section V-D, item 2, which has been revised.
4b. A private sewage disposal system is being investigated, subject to approval by the Department of health. More information on this private system will be provided when available. All measures will be taken to prevent any effects on Waiawa Stream.

Please address any additional concerns your agency may have regarding this project to our office. If there are any questions, please feel free to call me.

Very truly yours, alla Omor kace Υ. Wa

*/ Laborers Union

Ţ

Γ.,

1

F1

1

57

8 - 1 - 1

П b

P

F 1 ы

 $[\cdot]$ Č.

.....

i L