RECEIVED

DAVID W. BLANE

Director

GWEN OHASHI HIRAGA Deputy Director

PLANNING DEPARTMENT 95 SEP 15 P1:48 250 S, HIGH STREET WAILUKU, MAUI, HAWAII 96793 UFC. OF ENVIRONMENT OUALITY CONTRU-

September 8, 1995

Mr. Gary Gill, Director Office of Environmental Quality Control 200 South King Street, Fourth Floor Honolulu, Hawaii 96813

Dear Mr. Gill:

LINDA CROCKETT LINGLE

Mayor

Final Negative Declaration for the Proposed Waiehu Car RE: Wash at Paukukalo, Maui, Hawaii, TMK: 3-4-27:35

The Maui County Planning Department, as the accepting authority, is transmitting for publication in the upcoming OEQC Bulletin, the Final Environmental Assessment for the Waiehu Car Wash Facility proposed by the applicant, Waiehu Beach Partners on 5,408 sq. ft. of property.

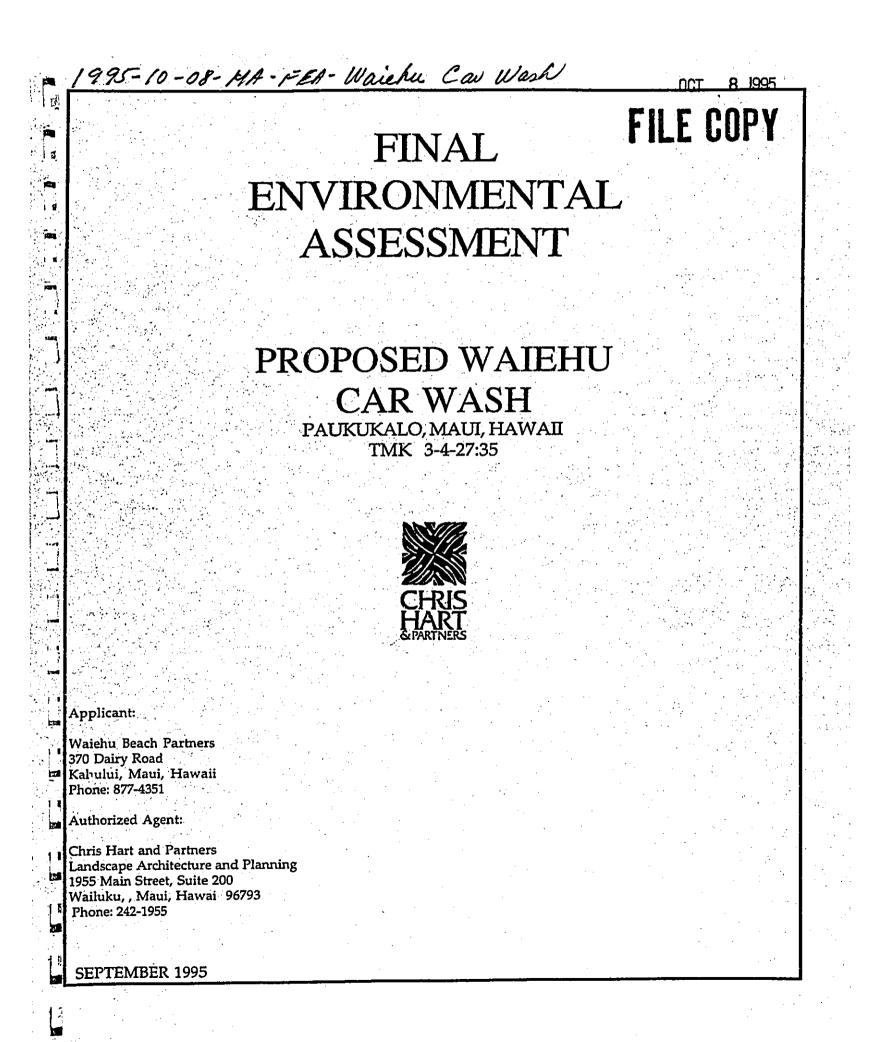
A brief description of the proposed action is contained in the summary section in the enclosed OEQC Bulletin Publication Form. We have also enclosed four (4) copies of the Final Environmental Assessment for your use.

Thank you for your cooperation. If further clarification is required, please contact Ms. Ann Cua of this office.

Very truly yours,

DAVID W. BLANE Planning Director

ATC:tm Enclosures cc: John Min Colleen Suyama Ann Cua Project File a: Draft.GG



FINAL ENVIRONMENTAL ASSESSMENT PROPOSED WAIEHU CAR WASH PAUKUKALO, MAUI, HAWAII TMK 3-4-27:35 ļ Applicant: Waiehu Beach Partners 370 Dairy Road Kahului, Maui, Hawaii Phone: 877-4351 Authorized Agent: Chris Hart and Partners Landscape Architecture and Planning 1955 Main Street, Suite 200 Wailuku, , Maui, Hawai 96793 Phone: 242-1955 SEPTEMBER 1995

.

TABLE OF CONTENTS

SECTION	AGE
I PROJECT OVERVIEW	1
I. PROJECT OVERVIEW A. PROJECT LOCATION, EXISTING USE, AND LAND	
A. PROJECT LOCATION, EXISTING COL, THE	1
D CURRENT LAND LISE DESIGNATIONS	1
1 Community Plan Amendment	2
2. Change in Zoning	2
 D. PROPOSED CHANGES TO LAND USE DEDICITIEST OF THE DEDICITIEST OF THE DEDICITIEST OF THE CHANGES TO LAND USE E. REASONS JUSTIFYING THE CHANGES TO LAND USE 	2
E. REASONS JUSTIFIING THE CHARGED FOR AND DESIGNATIONS	∠
II. DESCRIPTION OF THE SURROUNDING ENVIRONMENT	3
A. PHYSICAL ENVIRONMENT	3
 A. PHYSICAL ENVIRONMENT 1. Surrounding Land Uses 2. Climate 	3
	4
 Topography and Soli Characteristics	4
 Flood and Isunaini Hazard Flora and Fauna 	4
1 Decreational Eacilities	
 Recreational Facilities	7
 Police and File Flotection	8
4. Health Care	8
4. Health Calculation5. SchoolsD. INFRASTRUCTURE	8
D. INFRASTRUCTURE 1. Roadways	8
4. Drainage 5. Electric	10
III. PROJECT IMPACT ASSESSMENT	10
III. PROJECT IMPACT ASSESSMENT A. PHYSICAL ENVIRONMENT	10
 Surrounding Land Oses Topography/Landform 	_

3. Flora and Fauna	11
4. Air Quality	11
 An Quanty	11
 Kolse	12
6. Visual Resources	12
7. Archaeological Resources	
8. Identification and Assessment of Chemicals to be used	10
and Potential Environmental Impacts	13
B. SOCIO-ECONOMIC ENVIRONMENT	13
1. Population and Local Economy	13
C. PUBLIC SERVICES	13
D. INFRASTRUCTURE	14
1. Roadways	14
2. Wastewater	
2. Wastewater	14
3. Water	15
4. Drainage	10
5. Other Infrastructure Systems	15
IV. RELATIONSHIP TO GOVERNMENTAL PLANS, POLICIES AND	
CONTROLS	15
A STATE AND COUNTY LAND USE LAWS	15
B. GENERAL PLAN OF THE COUNTY OF MAUI	16
C. WAILUKU-KAHULUI COMMUNITY PLAN	16
D COUNTY ZONING	

D. COUNTY ZONING	17
V. FINDINGS AND CONCLUSIONS	20
VI. AGENCIES CONTACTED IN THE PREPARATION OF THE DRAFT ENVIRONMENTAL ASSESSMENT	21
VII. COMMENTS ON THE DRAFT ENVIRONMENTAL ASSESSMENT	21

REFERENCES

......

- ATTACHMENTS Figure 1 Regional Location Map Figure 2 Project location Map Figure 3 Site Plan Figure 4 Elevations

 - DRAFT E.A. COMMENTS AND RESPONSES ٠

PREFACE

The applicant, Mr. Glenn Nakamura, proposes to construct a car wash and accessory uses as an adjunct to an existing automobile service station and convenience store at Paukukalo, Maui, Hawaii (TMK 3-4-27:35). Applications include the following: (1) an Environmental Assessment pursuant to Chapter 343, Hawaii Revised Statutes, Chapter 200 of Title 11, Administrative Rules, <u>Environmental Impact Statement Rules</u>; (2) a Community Plan Amendment from Single-Family to Business use; and (3) a Change in Zoning from R-2 Residential District to B-2 Community Business District. This report addresses the project's technical characteristics, environmental impacts, and findings and conclusions relative to the significance of project impacts.

i

]

PROJECT OVERVIEW

١.

A. PROJECT LOCATION, EXISTING USE, AND LAND OWNERSHIP

The applicant, Mr. Glen Nakamura, is proposing to construct and operate a car wash and accessory uses in Paukukalo, Maui, Hawaii (TMK 3-4-27:35). See Figure 1. The subject property, comprising approximately 5,408 square feet in area, is adjacent to Waiehu Shell service station along Waiehu Beach Road. See Figure 2.

The project site is currently in residential use. Improvements include a single-family residential dwelling, perimeter fencing and/or walls, storage building and other accessory structures.

The land owner of the subject property is

B. CURRENT LAND USE DESIGNATIONS

- State Land Use District: Urban
- Wailuku-Kahului Community Plan: Single-Family
- Maui County Zoning: R-2 Residential District
- Special Management Area, pursuant to HRS Chapter 205A

C. PROPOSED ACTION

The applicant proposes to construct a car wash facility to be operated in conjunction with an existing service station (Waiehu Chevron) on Waiehu Beach Road. The proposed facility will measure approximately 22 feet by 42 feet and have a height of 14 feet. See Figure 3. Improvements will include eight (8) paved parking stalls, a retaining wall around the north, east, and west sides of the property, and landscaping; which will include trees, plants, and hedges. See Figure 4. The proposed car wash facility will incorporate a "zero discharge" reclamation system to recover the rinse water for reuse in the wash and rinse cycles. Dirt and oil are collected in the system's filters. Since the wash water is captured and

PROJECT OVERVIEW

A. PROJECT LOCATION, EXISTING USE, AND LAND OWNERSHIP

The applicant, Mr. Glen Nakamura, is proposing to construct and operate a car wash and accessory uses in Paukukalo, Maui, Hawaii (TMK 3-4-27:35). See Figure 1. The subject property, comprising approximately 5,408 square feet in area, is adjacent to Waiehu Shell service station along Waiehu Beach Road. See Figure 2.

The project site is currently in residential use. Improvements include a single-family residential dwelling, perimeter fencing and/or walls, storage building and other accessory structures.

The land owner of the subject property is

B. CURRENT LAND USE DESIGNATIONS

- State Land Use District: Urban
- Wailuku-Kahului Community Plan: Single-Family
- Maui County Zoning: R-2 Residential District
- Special Management Area, pursuant to HRS Chapter 205A

C. PROPOSED ACTION

The applicant proposes to construct a car wash facility to be operated in conjunction with an existing service station (Waiehu Chevron) on Waiehu Beach Road. The proposed facility will measure approximately 22 feet by 42 feet and have a height of 14 feet. See Figure 3. Improvements will include eight (8) paved parking stalls, a retaining wall around the north, east, and west sides of the property, and landscaping; which will include trees, plants, and hedges. See Figure 4. The proposed car wash facility will incorporate a "zero discharge" reclamation system to recover the rinse water for reuse in the wash and rinse cycles. Dirt and oil are collected in the system's filters. Since the wash water is captured and

DESCRIPTION OF THE SURROUNDING ENVIRONMENT

PHYSICAL ENVIRONMENT

1. Surrounding Land Uses

The project site is surrounded by single-family residential uses and commercial and light industrial uses. Specific land uses to the immediate east and southeast of the subject property include the Waiehu Shell service station; a super stop convenience store, the Waiehu Market Place project, the Waiehu Beach Center, and the KMVI 55 Radio Station. A '76 Gas and Service Station is located approximately 800 feet to the south of the project site.

ו ר

2

С

Э

S

5

þ þ

٦

ıſ

У n

۱.

/. 31

S

۶r

Single-family residential homes are located to the north and northeast of the project site.

To the west of the project site, across Waiehu Beach Road, is the Maui Furnigation, Co., and single-family residences.

2. Climate

(-1 ; { }

Like most areas of Hawaii, Maui's climate is relatively uniform yearround. Characteristic of Hawaii's climate, the project site experiences mild and uniform temperatures year round, moderate humidity and a consistent northeasterly tradewinds.

Average temperatures at the project site (based on temperatures recorded at Kahului Airport) range from lows in the 60's (degrees Fahrenheit) to highs in the 80's (degrees Fahrenheit). August is historically the warmest month, while January and February are the coolest. Rainfall at the project site averages approximately 20 inches per year. Winds in the Wailuku-Kahului region are predominantly out of the north-northeast and northeast.

6. Air Quality

Air quality in the Wailuku-Kahului region is considered good as point sources (e.g., Maui Electric Power Plant, HC&S Mill), and non-point sources (e.g., automobile emissions) of emission are not significant to generate high concentration of pollutants. The relatively high quality of air can also be attributed to the regions constant exposure to winds which quickly disperse concentrations of emissions. This rapid dispersion is evident during burning of sugar cane in fields located to the southeast of the Kahului residential core.

7. Noise Characteristics

Traffic noise is the predominant source of background noise in the vicinity of the project site. Light industrial operations located to the east and southeast of the subject property are also a source of noise in this locale.

8. Visual Resources

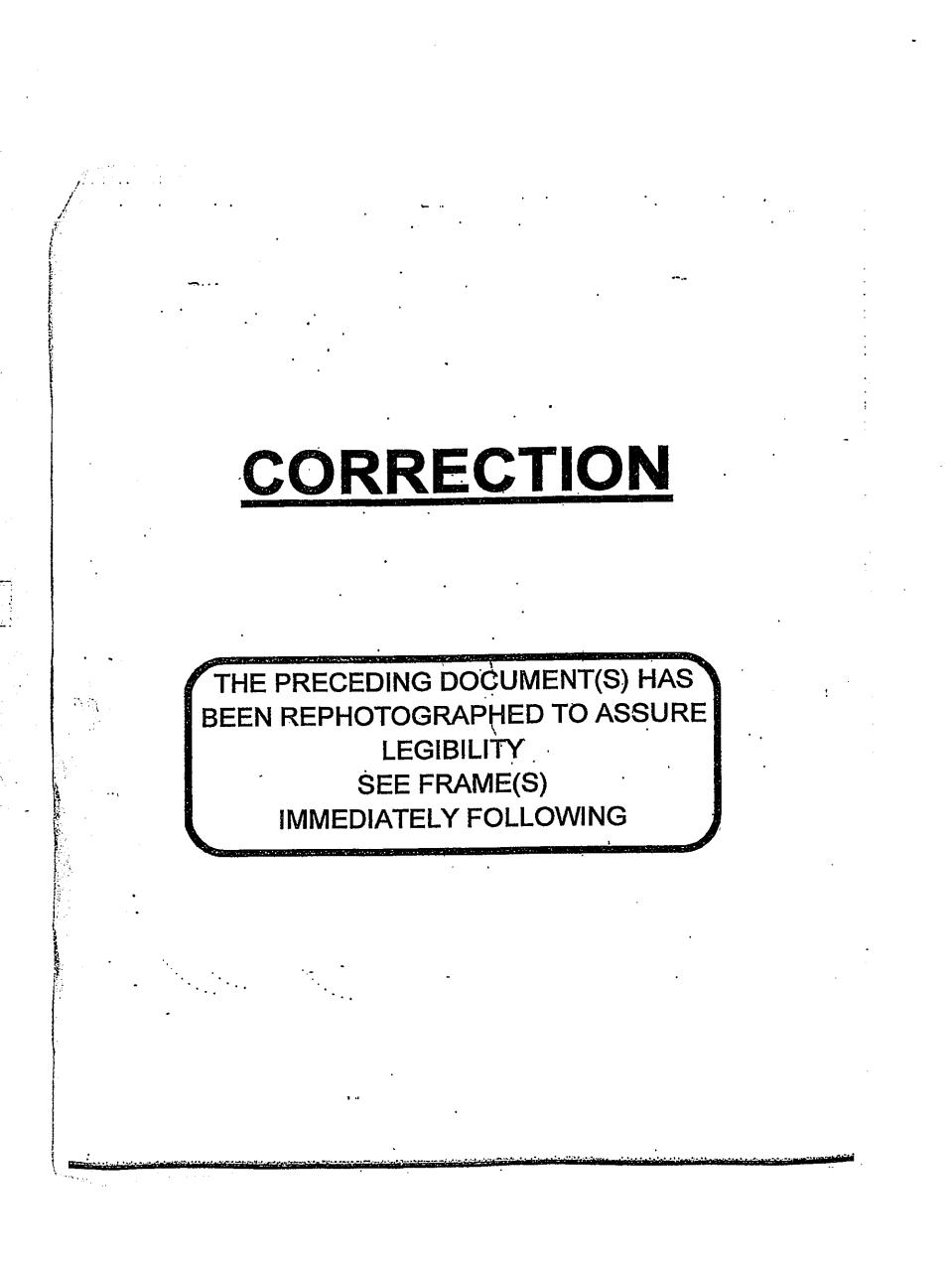
The subject property is located in the midst of commercial, light industrial, and residential areas. The site is not a part of a scenic or unique scenic corridor, nor does it provide valuable vantage points to scenic resources.

9. Archaeological Resources

The areas proposed for the construction of the car wash has been previously graded and disturbed. The existing single-family dwelling constructed in 1939 is approximately 54 years old and is considered a historic structure.

1 2

| R



DESCRIPTION OF THE SURROUNDING ENVIRONMENT

PHYSICAL ENVIRONMENT

Δ.

1. Surrounding Land Uses

The project site is surrounded by single-family residential uses and commercial and light industrial uses. Specific land uses to the immediate east and southeast of the subject property include the Waiehu Shell service station; a super stop convenience store, the Waiehu Market Place project, the Waiehu Beach Center, and the KMVI 55 Radio Station. A '76 Gas and Service Station is located approximately 800 feet to the south of the project site. ٦

٦

2

Э

Э

2

S

5

h

ıl

У n

۱,

1.

3,

S

r

Single-family residential homes are located to the north and northeast of the project site.

To the west of the project site, across Waiehu Beach Road, is the Maui Fumigation, Co., and single-family residences.

2. Climate

4

!---

1.1

Like most areas of Hawaii, Maui's climate is relatively uniform yearround. Characteristic of Hawaii's climate, the project site experiences mild and uniform temperatures year round, moderate humidity and a consistent northeasterly tradewinds.

Average temperatures at the project site (based on temperatures recorded at Kahului Airport) range from lows in the 60's (degrees Fahrenheit) to highs in the 80's (degrees Fahrenheit). August is historically the warmest month, while January and February are the coolest. Rainfall at the project site averages approximately 20 inches per year. Winds in the Wailuku-Kahului region are predominantly out of the north-northeast and northeast.

6. Air Quality

Air quality in the Wailuku-Kahului region is considered good as point sources (e.g., Maui Electric Power Plant, HC&S Mill), and non-point sources (e.g., automobile emissions) of emission are not significant to generate high concentration of pollutants. The relatively high quality of air can also be attributed to the regions constant exposure to winds which quickly disperse concentrations of emissions. This rapid dispersion is evident during burning of sugar cane in fields located to the southeast of the Kahului residential core.

7. Noise Characteristics

Traffic noise is the predominant source of background noise in the vicinity of the project site. Light industrial operations located to the east and southeast of the subject property are also a source of noise in this locale.

8. Visual Resources

The subject property is located in the midst of commercial, light industrial, and residential areas. The site is not a part of a scenic or unique scenic corridor, nor does it provide valuable vantage points to scenic resources.

9. Archaeological Resources

The areas proposed for the construction of the car wash has been previously graded and disturbed. The existing single-family dwelling constructed in 1939 is approximately 54 years old and is considered a historic structure.

B. SOCIO-ECONOMIC ENVIRONMENT

1. Population

The population of the County of Maui has exhibited relatively strong growth over the past decade. The 1990 population was estimated to be 100,374 residents, a 41.7% increase over the 1980 population of 70,847 residents. Growth in the County is expected to continue, with resident population projections to the year 2000 and 2010, estimated to be 123,900 and 145,200, respectively.

The Wailuku-Kahului Community Plan region follows the Countywide pattern of population growth, with the region's 1990 estimated population of 32,816, expected to rise to 43,549 by the year 2000 and to 54,763 by the year 2010.

2. Economy

As noted previously, the project site is surrounded by commercial and light industrial uses. Neighboring Kahului, the Island's center of commerce, contains Kahului Harbor, the Island's only deep water port, and the Kahului Airport, the second busiest airport in the State. With its proximity to the Harbor and Airport, the Kahului region has emerged as the focal point for heavy industrial, light industrial and commercial activities and services. Combined with neighboring Wailuku, the region's economic character encompasses a broad range of commercial, service, and governmental activities. In addition, the region is surrounded by large agricultural acreage which include sugar cane fields, pineapple fields, and macadamia nut orchards. The vast expanse of agricultural lands managed by HC&S and Wailuku Agribusiness Company, is considered a key component of the local economy.

C. PUBLIC SERVICES

1. Recreational Facilities

The project site does not abut the shoreline or public recreational facilities. In general, the Wailuku-Kahului region encompasses a full range of recreational opportunities, including shoreline and boating activities at the Kahului Harbor and adjoining beach parks, and individual and organized athletic activities offered at numerous County parks and the War Memorial Complex. The subject property is located within one mile of the Wailuku Community Center and the County's Papohaku Park.

2. Police and Fire Protection

Police protection for the Wailuku-Kahului region is provided by the County Police Department headquartered at the Wailuku Station, approximately two (2) miles from the project site. The region is served by the Department's Central Maui patrol which includes approximately 100 full-time personnel.

Fire prevention, suppression, and protection services for the Wailuku-Kahului region is provided by the County Department of Fire Control's Wailuku Station, located in Wailuku Town, approximately two (2) miles from the subject area. The Wailuku Station is staffed by 27 fulltime personnel. In addition, the Department has recently completed construction of the new Kahului Station (located on Dairy Road).

3. Solid Waste

Single-family residential solid waste collection service is provided by the County of Maui on a once-a-week basis. Residential solid waste collected by County crews are disposed at the County's 55-acre Central Maui Landfill, located four miles southeast of the Kahului Airport. In addition to County-collected refuse, the Central Maui Landfill accepts commercial waste from private collection companies.

4. Health Care

Maui Memorial Hospital, the only major medical facility on the island, services the Wailuku-Kahului region. Acute, general and emergency care services are provided by the 145-bed facility. In addition, numerous privately operated medical/dental clinics and offices are located in the area to serve the region's residents.

5. Schools

The Wailuku-Kahului region is served by the State Department of Education's public school system as well as several privately operated schools accommodating elementary, intermediate and high school students. Department of Education facilities in the region include Waihe'e, Kahului, and Lihikai Schools (Grades K-6), Maui Waena Intermediate School (Grades 7-8), Baldwin High School (Grades 9-12) and Maui High School (Grades 9-12). St. Anthony's School (grades K-12), a private school, is located on lower Main St. The University of Hawaii's Maui Community College is located on Kaahumanu Avenue, approximately two (2) miles away from the subject area.

D. INFRASTRUCTURE

1. Roadways

The Wailuku-Kahului region is served by a roadway network which includes arterial, collectors and local roads. Major roadways include Kaahumanu Avenue, the principal linkage between Wailuku and Kahului, Lower Main/Beach Road, Hana Highway, and Puunene Avenue.

Access to the project site is provided via two driveways; one off of Waiehu Beach Road and the other off of Eluene Place.

2. Wastewater

Domestic wastewater generated in the Wailuku-Kahului region is conveyed to the County's Wailuku-Kahului Wastewater Reclamation Facility located one-half mile south of Kahului Harbor at Naska. The design capacity of the facility is 7.9 million gallons per day (MGD). Average daily flow currently processed through the plant is approximately 5.3 MGD.

An 8-inch sewer line along Kainalu Place services the project site. Sewage from the 8-inch line enters the Wailuku Wastewater Pump Station located at the end of Eluene Place. The Wailuku Wastewater Pump Station then transports sewage through a 20-inch force main to the Wailuku-Kahului Wastewater Reclamation Facility.

3. Water

The Wailuku-Kahului region is served by the Board of Water Supply's (BWS) domestic water system. Water drawn from the Iao Aquifer System is conveyed to this region for distribution and consumption. The Iao Aquifer, which serves the Central Maui region, has a sustainable yield of 20 MGD. Recent estimates place the average withdrawal from the aquifer at over 18 MGD (Council of the County of Maui, December 21, 1990).

Water service to the project site is provided via a 16-inch waterline located along Waiehu Beach Road. The project site has a current 5/8 water meter to serve the existing residence. Two water tanks, the Waiehu Terrace Tank and the Mokuhau Tank feed the distribution system serving Paukukalo.

4. Drainage

Runoff generated at the project site sheet flows in a southwest to a northeast direction. Runoff sheet flows along the nearby roads and ultimately discharges into the ocean.

5. Electric

The project site is serviced by Maui Electric Co., Ltd. Overhead powerlines located along Waiehu Beach Road.

III. PROJECT IMPACT ASSESSMENT

A. PHYSICAL ENVIRONMENT

1. Surrounding Land Uses

The applicant proposes to construct a car wash and accessory uses. The car wash will operate in conjunction with the Waiehu Chevron Service Station and super stop convenience store. The subject property is located within the midst of light industrial, commercial and residential uses. The project will include a retaining wall and landscaping which will include trees and hedges. The wall and landscaping will serve as a physical barrier as well as a visual screen for the surrounding single-family residential homes. As such, the proposed project is not anticipated to have any adverse effects on surrounding land uses.

2. Topography/Landform

The proposed project will involve clearing, grubbing and grading of approximately 5,408 square feet of previously developed land. In general, however, finished contours will be graded to accommodate the new car wash and some additional parking. The new grade will follow existing grades to minimize earthwork costs. Therefore, the project is not expected to result in any negative impacts to the topography or landform.

3. Flora and Fauna

The proposed project will result in the removal of existing vegetation from the site, however, there are no rare, endangered or threatened species of plants found within the subject area. The proposed project will not have an adverse impact upon these environmental features.

4. Air Quality

Air quality impacts attributed to the project will include dust generated by short-term, construction-related activities. Site work such as grading and utilities and roadway construction, for example, will generate airborne particulates. Dust control measures such as regular watering and sprinkling will be implemented as needed to minimize wind-blown emissions.

The proposed project will result in a slight increase in volume of traffic being attracted to the project site. As an additional convenience, the proposed car wash will likely be used primarily by patrons of the existing gas station and/or convenience store. Since car washrelated traffic relates primarily to existing retail services and represents only a portion of overall traffic activity in the region, the proposed project is not anticipated to be detrimental to local air quality.

5. Noise

Ambient noise conditions will be affected over the short-term by construction activities. Construction equipment, such as bull dozers, front end loaders and materials-carrying trucks, would be the dominant source of noise during the site construct period. Construction is anticipated to be limited to daylight hours only and will be minimized through proper adherence to Department of Health noise regulations regarding construction equipment. Construction noise should not have a significant adverse impact on the vicinity. On a long-term basis, the operation of the car wash facility will be limited to the hours between 8:00 a.m. and 5:00 p.m. from Monday through Saturday. Currently, there are no noise standards applicable to Maui County. In the City and County of Honolulu, the acceptable noise level for a commercial use is 60 dBA. Mitigation measures will be implemented to maintain noise levels of the proposed car wash facility at or below 60 decibels (dBA) in relation to the adjacent residential properties. Improvements will include a concrete masonry wing wall along the northern property boundary to function as a sound barrier. A 10 ft. high masonry wall currently exists along the eastern boundary of the subject property. An acoustical study of a comparable car wash facility substantiates that such structural improvements will effectively reduce noise levels at or below generally accepted commercial use standards.

Traffic related noise associated with the car wash is considered to be insignificant and is not anticipated to generate adverse noise conditions within the region.

6. Visual Resources

The proposed project will be designed to blend with the surrounding buildings and environment. The proposed landscaping will provide a visual screen and buffer from the adjacent single-family residential homes to the north and northeast of the subject property. As such, the proposed project will not have an adverse impact upon scenic view corridors or the visual character of the area.

7. Archaeological Resources

As noted earlier, the project site has been previously disturbed and developed. Thus there is minimal potential of encountering significant historical or cultural resources. In the event that cultural remains are encountered during the site excavation process, an adequate mitigation plan will be developed in conjunction with the State Historic Preservation Office. In addition, a photo documentation and brief history of the existing single family dwelling constructed in 1939 has been submitted to the State Historic Preservation Division, as a prerequisite to demolition.

8. Identification and Assessment of Chemicals to be used and Potential Environmental Impacts

The proposed car wash will utilize biodegradable low nitrogen and phosphor washing detergents, wetting agents, and liquid spray wax. These chemicals are biodegradable, and as such there will be no long term impacts on the environment. There will be some sludge consisting of dirt, sand, gravel, and cinders which will accumulate on the bottom of the water reclamation system. This material will be periodically removed and disposed of as prescribed by the Department of Health.

B. SOCIO-ECONOMIC ENVIRONMENT

1. Population and Local Economy

On a short-term basis, the project will support construction and construction-related employment.

The proposed car wash will not require the hiring of any additional full-time or part-time employees. As such, the construction of the proposed car wash will not have a significant impact on the local population or the employment opportunities in the region.

C. PUBLIC SERVICES

| .¶

Since there will not be any additional employees, the employment related impacts of the project upon public service needs, such as police, medical facilities, and schools are not considered significant.

D. INFRASTRUCTURE

1. Roadways

Access to and from the car wash will be via the existing Waiehu Chevron service station. A minimal increase in traffic can be expected to be generated by the proposed car wash facility. The project should not significantly alter automobile trip characteristics within the area, insofar as the proposed project will operate in conjunction with the existing Waiehu Chevron service station and super stop convenience store. Access to the car wash will be from within the existing service station and convenience store site only. The applicant will meet the ingress and egress requirements of the State Department of Transportation which will help to mitigate any adverse effect that may be caused by the slight increase in traffic.

2. Wastewater

The proposed car wash facility will utilize a "zero discharge" reclamation system to recover the rinse water for reuse in the wash and rinse cycles. Dirt and oil are collected in the system's filters. Since the wash water will be captured and fully contained within the car wash's reclamation system, the proposed facility will <u>not</u> require a leach field or connection into the County's sewerage system for wastewater disposal. Also, the proposed project will <u>not</u> include the installation of any restroom facilities.

3. Water

The existing water meter is capable of providing a maximum flow of 20 gpm. Under normal operating conditions, the reclaimed water that is filtered and contained in the system's storage tank will provide a sufficient flow for the car wash. If there is an insufficient amount of reclaimed water, however, the supplemental use of potable water may be necessary at a flow of 6 gpm for a duration of 15 to 20 seconds per car (2.25 to 3 gallons per car). Other demands on the

water system will be for landscape irrigation which will be designed for a flow rate of 8 to 10 gpm. The total demand will therefore be in the 8 to 16 gpm range which is within the capacity of the existing 5/8inch water meter. It is anticipated that 75 to 100 cars will be washed daily. With the "zero discharge" reclamation system, the total water usage by the car wash should <u>not</u> exceed 100 gallons per day plus irrigation, which is less than the average water consumption of a typical residence.

4. Drainage

The drainage runoff from the project site will be contained on-site and disposed of in a dry well. The dry well system will be designed to store the run-off and allow percolation into the ground over a short period of time. There will be no drainage impact on any of the adjoining or downstream properties.

5. Other Infrastructure Systems

Since the proposed project represents a use that will be in conjunction with an existing service station and convenience store, the impacts upon the infrastructure systems are expected to be negligible.

IV. RELATIONSHIP TO GOVERNMENTAL PLANS, POLICIES AND CONTROLS

A. STATE AND COUNTY LAND USE LAWS

The Hawaii Land Use Law, Chapter 205, Hawaii Revised Statutes, establishes four major land use districts in which all lands in the State are placed. These districts are designated "Urban", "Rural", "Agriculture", and "Conservation". The subject property is located within the State "Urban" District. Car wash facilities are a permitted use within the State "Urban" District.

B. GENERAL PLAN OF THE COUNTY OF MAUI

The General Plan of the County of Maui (1991) update provides long term goals, objectives, and policies directed toward the betterment of living conditions in the County. Addressed are social, environmental, and economic issues pertaining to future growth in Maui County. The following General Plan objective and policies are addressed by the proposed project:

- **Objective:** To provide an economic climate which will encourage controlled expansion and diversification of the County's economic base.
- **Policy:** Maintain a diversified economic environment compatible with acceptable and consistent employment.
- **Objective:** To provide a balance between visitor industry employment and non-visitor employment for a broader range of employment choices for the County's residents.
- **Objective:** To see that all developments are well designed and are in harmony with their surroundings.

C. WAILUKU-KAHULUI COMMUNITY PLAN

Nine (9) community plan regions have been established in Maui County. Each region's growth and development is guided by a Community Plan which contain objectives and policies in accordance with the County General Plan. The purpose of the Community Plan is to outline a relatively detailed agenda for carrying out these objectives.

The proposed project is located within the Wailuku-Kahului Community Plan region. The proposed project meets the following recommendations of the current Wailuku-Kahului Community Plan:

- Support the revitalization of the Wailuku commercial core and adjacent areas by expanding the range of commercial services; improving circulation and parking; establishing urban design guidelines; and providing opportunities for new residential uses. <u>Improve Wailuku's</u> image and <u>level of service as a commercial center for the region's population</u>. A combination of renewal and rehabilitation actions is necessary to meet the needs of a growing center. (<u>Emphasis added</u>)
- Protect nearshore waters by ensuring that discharges from waste disposal meet water quality standards. Continuous monitoring of existing and future waste disposal system is necessary to ensure their efficient operation.

Maps are included within each Community Plan in order to spatially define appropriate future land uses. The project site is designated "Single-Family" in the current Wailuku-Kahului Community Plan Land Use Map. As such, the applicant will be seeking a Community Plan Amendment from "Single-Family" to "Business" use.

The update of the Wailuku-Kahului Community Plan is currently pending approval by the Maui County Council.

D. COUNTY ZONING

_

The subject property is County Zoned "R-2 Residential". As such, the applicant will be seeking a Change in Zoning from "R-2 Residential" to "B-2 Business".

Pursuant to Maui County Code, Chapter 19.510.040, the County Council may grant a change in Zoning if the following criteria are met:

a. The proposed request meets the intent of the general plan and the objectives and policies of the community plans of the County.

Response:

As noted earlier in the foregoing sections IV, B and C, the proposed project meets the intent of the general plan and relates to the objectives and policies of the Wailuku-Kahului Community Plan.

b. The proposed request is consistent with the applicable community plan land use map of the County.

Response:

The proposed project site is designated "Single-Family" by the Wailuku-Kahului Community Plan. As such, the applicant is seeking a Community Plan Amendment from "Single-Family" to "Business" use. Therefore, the proposed project will be consistent with the Wailuku-Kahului Community Plan if the Community Plan Amendment is adopted by the County Council.

c. The proposed request meets the intent and purpose of the district being requested.

Response:

1

A car wash facility is a permitted use within B-2 Business District.

d. The application, if granted, would not adversely affect or interfere with public or private schools, parks, playgrounds, water systems, sewage and solid waste disposal, drainage, roadway and transportation systems, or other public requirements, conveniences and improvements.

Response:

The proposed project will not require the hiring of any additional employees. As such, the employment related impacts of the project upon public service needs, such as

police, medical facilities, parks, and schools are not considered significant.

The application, if granted, would not adversely impact the θ. social, cultural, economic, environmental, and ecological character and quality of the surrounding area.

Response:

On a short-term basis, the project will support construction and construction-related employment.

The proposed project will not require the hiring of any additional employees. As such, the construction of the proposed car wash will not have a significant impact on the local population or the employment opportunities in the region.

The proposed project will result in the removal of existing vegetation from the site, however, there are no rare, endangered or threatened species of plants found within the subject area. The proposed project will not have an adverse impact upon these environmental features.

f.

If the application change in zoning involves the establishment of an agricultural district with a minimum lot size of two acres, an agricultural feasibility study shall be required and reviewed by the Department of Agriculture and the United States Soil Conservation Service.

Response:

The proposed project does not involves the establishment of an agricultural district.

V. FINDINGS AND CONCLUSIONS

The proposed project will operate in conjunction with the existing Waiehu Chevron Service Station and a Super Stop convenience store. The project will include a 6 foot retaining wall and landscaping which will include trees and hedges. The wall and landscaping will serve as a physical barrier as well as a visual screen for the surrounding singlefamily residential homes. In addition, a concrete masonry wing wall along the northern property boundary will maintain noise levels at or below generally accepted commercial use standards. As such, the proposed project is not anticipated to have any adverse effects on surrounding land uses.

The proposed project will involve earthwork and building construction activities. In the short-term, these activities may generate nuisances normally associated with construction activities. All construction activities are anticipated to be limited to normal daylight working hours. Impacts generated from construction activities are not considered adverse.

From a long-term perspective, the proposed project is not anticipated to result in adverse environmental impacts. The proposed project site is located in Zone "C", an area of minimal flooding. There are no rare, endangered or threatened species of flora or fauna found within the project site. The project will have "no effect" on significant historic sites.

The project will not have a significant impact on employment opportunities, nor will it have an impact upon local population levels. Public service needs such as police, medical facilities and schools will not be adversely impacted by the project. Impacts upon roadways, water, wastewater, drainage, and other infrastructure systems are not considered significant.

In light of the foregoing findings, it is concluded that the proposed action will not result in any significant impacts.

VI. AGENCIES CONTACTED IN THE PREPARATION OF THE DRAFT ENVIRONMENTAL ASSESSMENT

The following agencies were consulted in preparing this draft Environmental Assessment:

State of Hawaii:

1. Department of Land and Natural Resources, Division of Historic Sites.

County of Maui:

- 1. Department of Public Works and Wastewater Management, Wastewater Division.
- 2. Department of Planning
- 3. Department of Water Supply

VII. COMMENTS ON THE DRAFT ENVIRONMENTAL ASSESSMENT

The following agencies reviewed this draft Environmental Assessment and submitted written comments:

<u>Federal</u>

1. U.S. Army Engineer, Honolulu District, Department of the Army --Letter dated April 7, 1995

<u>State</u>

- 1. State Historic Preservation Division, Department of Land and Natural Resources-- Letter dated February 21, 1995
- 2. Office of Hawaiian Affairs-- Letter dated March 28, 1995
- 3. Maui District Health Office, Department of Health-- Letter dated April 18, 1995

- 4. Department of Transportation-- Letter dated April 18, 1995
- 5. Office of Environmental Quality Control-- Letter dated July 18, 1995

County of Maui

- 1. Department of Fire Control-- Response received on March 28, 1995
- 2. Department of Public Works and Waste Management-- Letter dated April 13, 1995
- 3. Department of Water Supply-- Letter dated April 24, 1995

<u>Other</u>

.

1. Maui Electric Company-- Letter dated March 30, 1995

REFERENCES

Community Resources, Inc., <u>Maui County Community Plan Update Program</u> Socio-Economic Forecast Report, March 1992.

County of Maui, The General Plan of the County of Maui, 1990 Update.

County of Maui, Wailuku-Kahului Community Plan, 1987.

1

R.M. Towill Corporation, Maui Public Facilities Assessment, August 17, 1992.

U.S. Department of Agriculture, Soil Conservation Service, <u>Soil Survey of</u> Islands of Kauai, <u>Oahu, Maui, Molokai, and Lanai, State of Hawaii</u>, 1972.

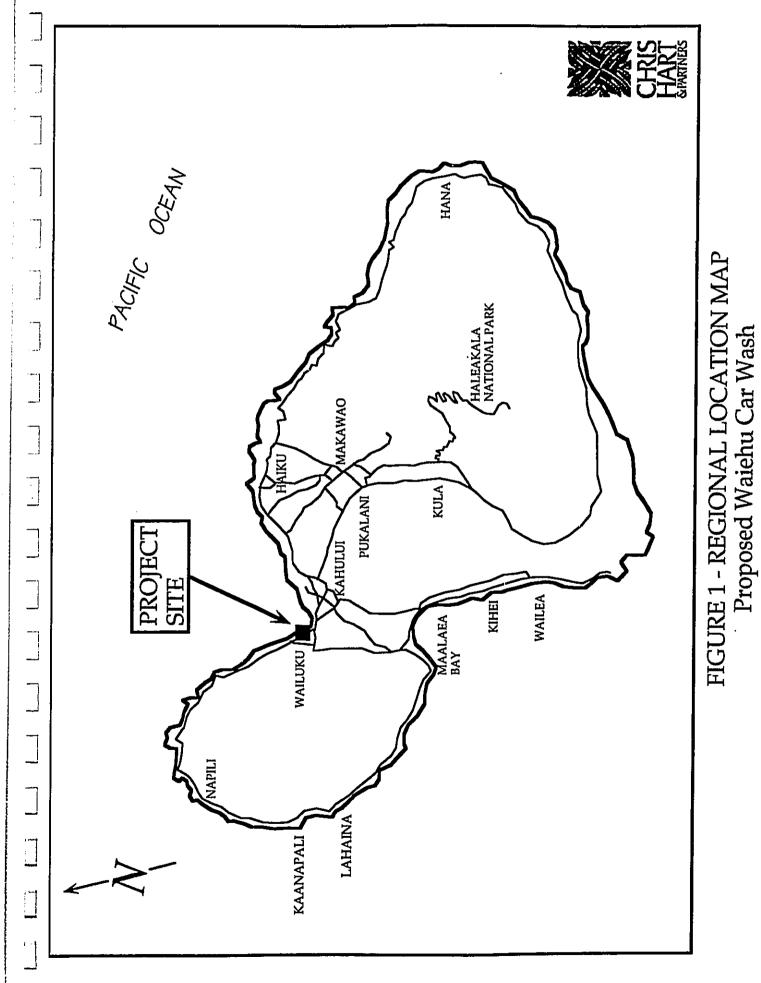
University of Hawaii, Department of Geography, <u>Atlas of Hawaii</u>, Second Edition, 1983.

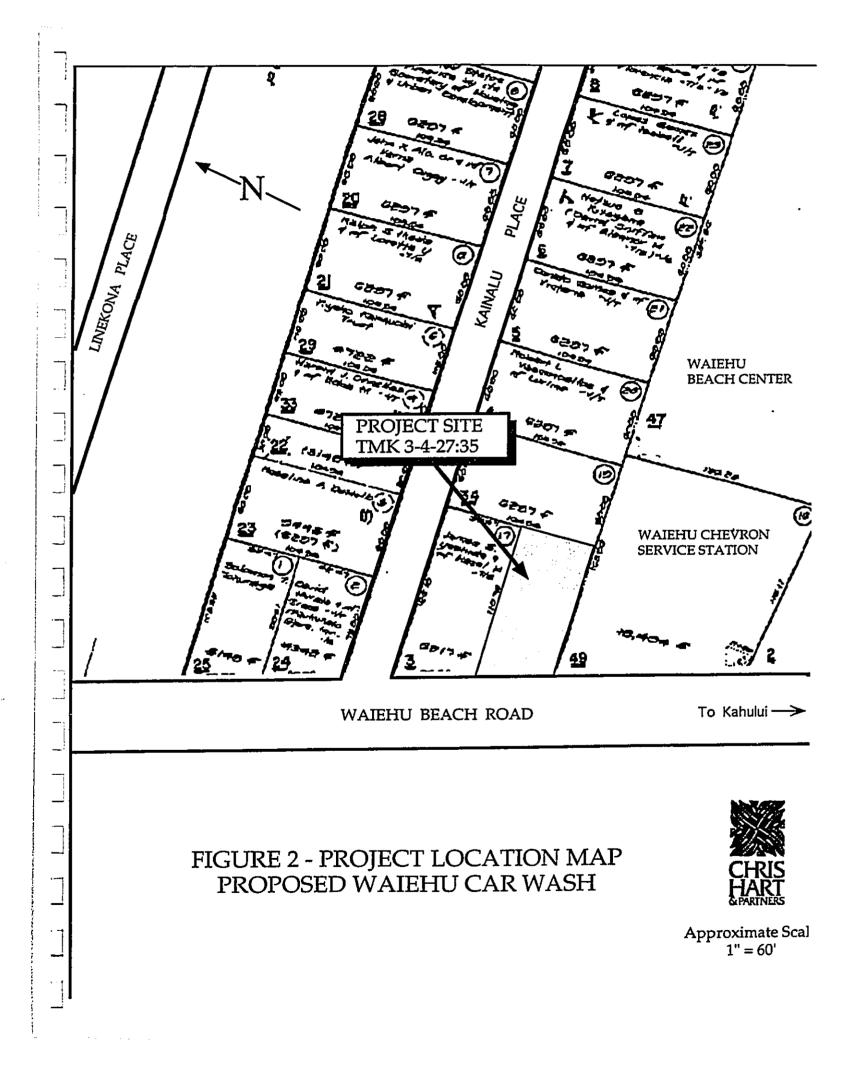
Wilson Okamoto & Associates, Inc., Maui Community Plan Update Land Use Forecast Technical Study, 1992.

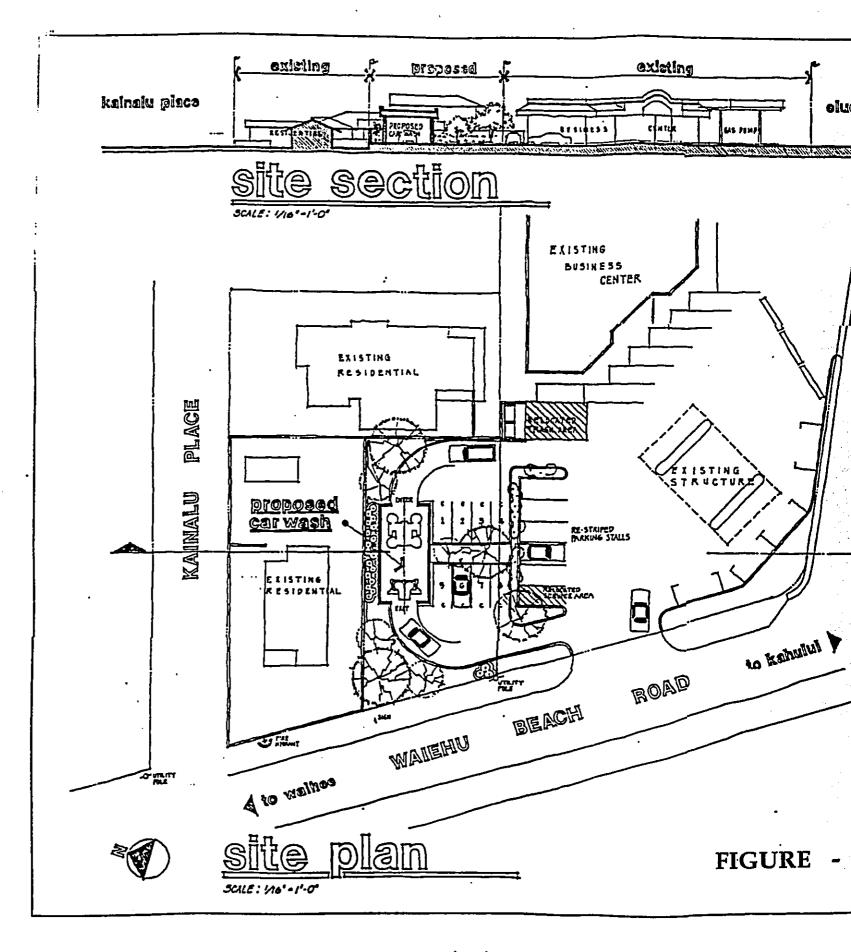
Colia Acoustical Consultants, <u>Acoustical Analysis of the Proposed Car Wash at</u> <u>Northwest Corner of Reves Adobe Road and Canwood Street in the City of</u> <u>Aguora</u>, July 13, 1995.

DOCUMENT CAPTURED AS RECEIVED

FIGURES generativ († 11. Gegescher als 12

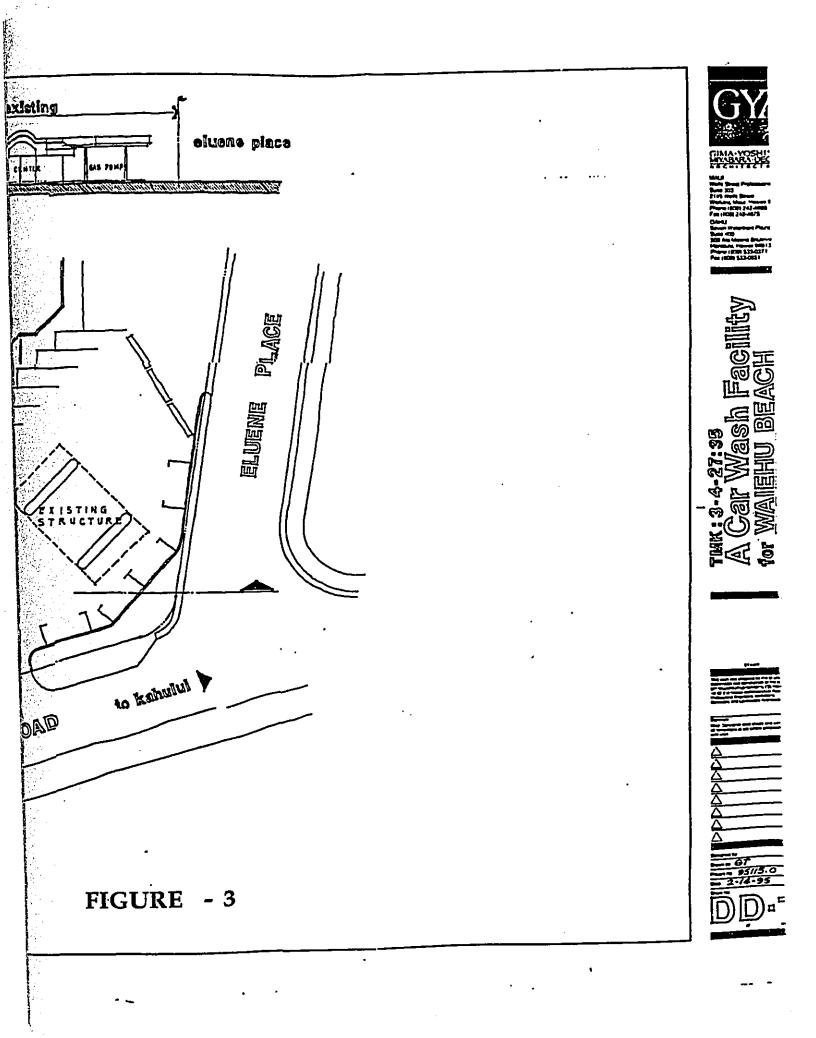


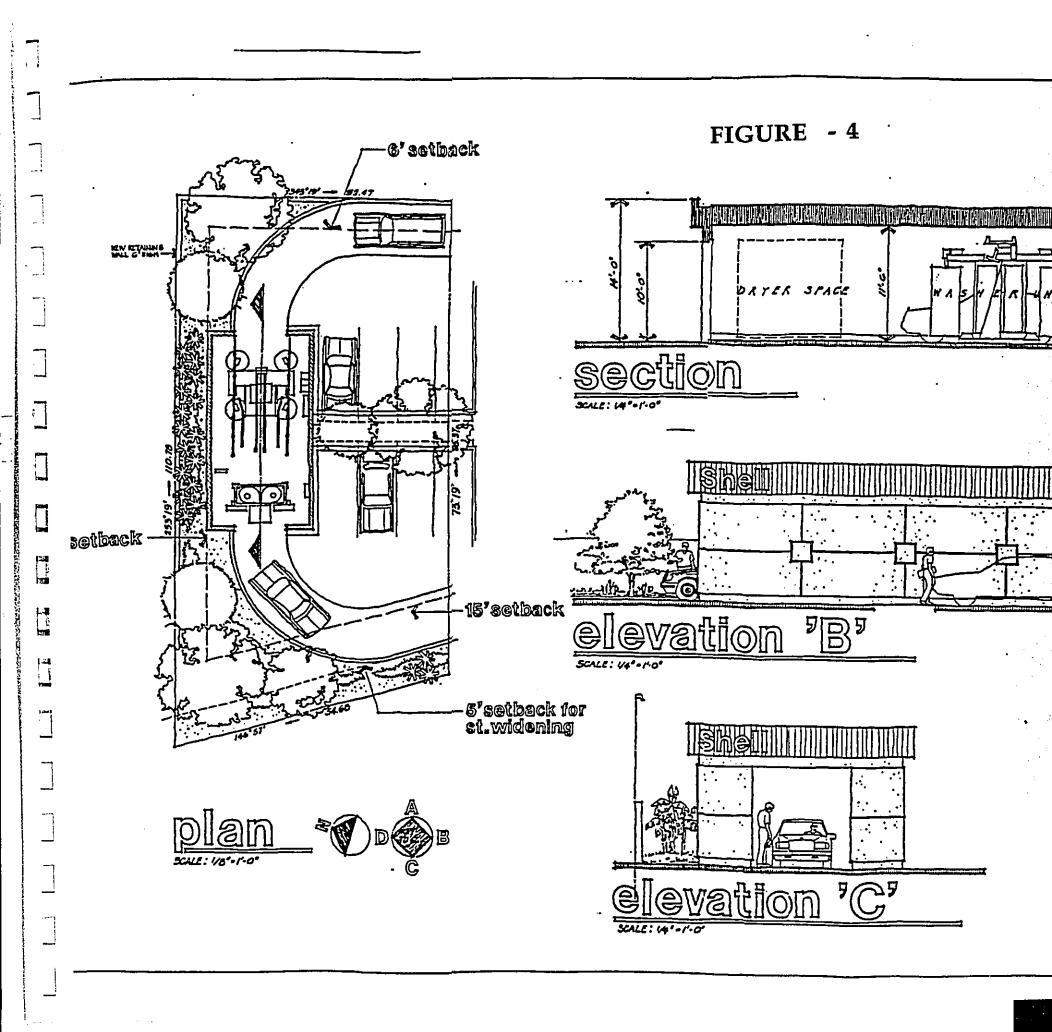


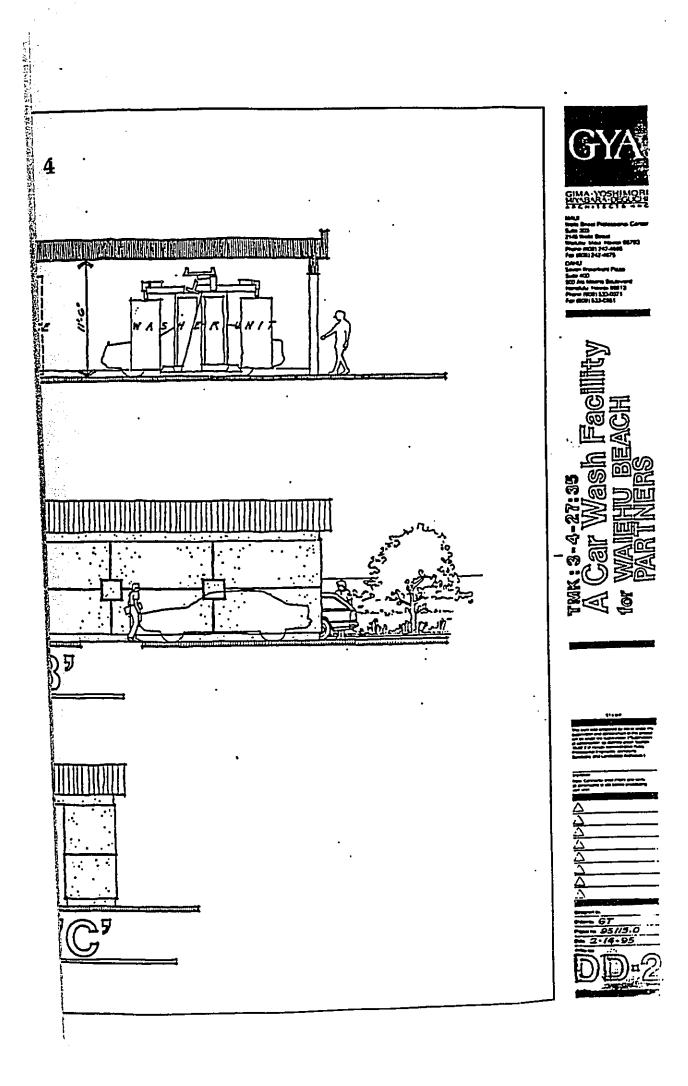


1 -. . .

••••







• • •

DOCUMENT CAPTURED AS RECEIVED

يونيو ورزيمو مرونيو ملكوني

n ann an Arainn An Arainn

적 가려가 있는지 위해와 가지 않는다. 사람은 사람은 사람은 것은 것을 다.

.

1. .

DRAFT E.A. COMMENTS AND RESPONSES

DEPARTMENT OF THE ARMY U. 1. MAY DIGMERS DETRECT. HOHOULU FT. SWITEN HAWAN 10055 5450 April 7, 1995 Planning Division MENT TO ATTERTON OF

为用11 P1 29

]

Ωτ 6. Λεύέ τ΄

Ms. Ann Cua, Staff Planner Planning Department County of Maui 250 South High Street Mailuku, Maui, Hawaii 96793

Dear Ms. Cua:

Thank you for the opportunity to review and comment on the Environmental Assessment and Project Plans for the Walebu Car Mash, Walebu, Maul (THK 3-4-27: 35). The Falebu Car Mash, Walebu, Maul (THK 3-4-27: 35). The following comments are provided pursuant to Corps of Engineers authorities to disseminate flood hazard information under the Flood Control Act of 1960 and to issue Department of the Army (DA) permits under the Clean Water Act; the Rivers and Harbors Act of 1899; and the Marine Protection, Research and Sanctuaries Act.

a. A DA permit will be required if any work involves a discharge into waters of the U.S. Additional information is required regarding on-site location and specific project features. Please contact Mr. Jim Herrington of our Regulatory Branch at 438-9258 (extension 14) and refer to file number PO95-067.

b. The flood hazard information provided on page 4 of the environmental assessment is correct.

Sincerely,

Jame D Milan CRAY H. Jyo, P.E. A. Director of Engineering

÷.

;

. ...

CHUS HART

September 1, 1995

Mr. Ray H. Jyo, P.E., Director of Engineering U.S. Arrry Engineer District, Honolulu Department of the Arrry Fl. Shatter, Hawail 96858-5440

Dear Mr. Jyo:

Re: Draft Environmental Assessment for the proposed Walehu Car Wash by Walehu Beach Partners at TMK 3-4-27: 35, Paukukalo, Walehu, Maui.

This responds to your letter dated April 7, 1995 commenting on the above Draft E.A. that was filed for review by the Maul County Planning Department.

Please be advised that the proposed project will not involve a discharge into bodies of water under the jutisdiction of your agency.

Again, thank you for your comments. Should you have any questions, please contact me.

1 golant-Mun Very truly yours.

John É. Min Plaming Consultant

1055 AMIN STREET SUIT 200 + WARUCH ANUL HAWAR 96793-1206 + THOVE R08 242-1955 + EVE H06 242 4444 LANDSCAPF. ARCHITECTURE AND PLANNING



STATE OF HAWAII

DEPARTMENT OF LAND AND NATURAL RESOURCES

STATE HISTORIC PRESERVATION DIVISION 33 SOUTH KING STREET, 6TH FLOOR HONOLULU, HAWAII 96813

February 21, 1995

Mr. John E. Min

BENJAMIN J. CAYETANO GOVERNOR OF HAWAII

NAR 30 PIZ:34

vor

95

ÐÊ C

•••

CONVEYANCES FORESTRY AND WILDLIFE HISTORIC PRESERVATION DVISION LAND MANAQUARIT STATE PARKS WATER AND LAND DEVELOPMENT

MICHAEL D. WILSON, CHAIRPERSON BOARD OF LAND AND NATURAL RESOURCES

> DEPUTY GILBERT COLOMA-AGARAN

AQUACULTURE DEVELOPMENT PROGRAM

ENVIRONMENTAL AFFAIRS

CONSERVATION AND RESOURCES ENFORCEMENT

AQUATIC RESOURCES

CONSERVATION AND

DOC NO: 13946 LOG NO: 9502TM14 Architecture

Wailuku, Hawaii 96793-1706 Dear Mr. Min:

1955 Main Street, Suite 200

Chris Hart & Partners

SUBJECT:

CCT: Waiehu Chevron – Applications for a Community Plan Amendment and Change in Zoning from R-3 to B-2, TMK: 3-4-27:035, Wailuku, Maui

Thank you for transmitting photographs for the above project. Due to the prior development of the area, we concur that it is highly unlikely that the construction of a car wash facility will affect any significant archaeological sites. Therefore, an archaeological reconnaissance survey is unnecessary.

However, the demolition of the existing 1938 home is considered an adverse effect. We recommend that photo documentation and a brief summary of the history of the house be completed before demolition occurs. Enclosed is an historic resources inventory form.. The satisfactory completion of this form accompanied by a few black and white photographs will meet the historic documentation requirement.

Thank you for the opportunity to comment. Should you have any questions, please call Tonia Moy at 587-0005.

Very truly yours,

DON HIBBARD, Administrator State Historic Preservation Division

TM:ab

CC: BRIAN MISKAE, MAUI COUNTY PLANNING DEPARTMENT

Site #	
TMK	3-4-27:35

HISTORIC RESOURCES INVENTORY

IDENTIFICATION

---- 1

> a 11 1 <u>__</u> -- ·

- 1. Common Name: Paukukalo (Sea Breeze Subdivision) 2. Historic Name, if known: Paukukalo Flats

- City: Wailuku Zip: 96793 County: Maui 4. Present Owner, if known: Florante Garcia Address if different from above: <u>30 Puakala Place, Kahului, Maui, HI</u> 96732 5. Ownership is: Public X Private 6. Present Use: Residence Original Hee. Poet 7 Other Past Uses: _____

DESCRIPTION

7. Physical Appearance:
7. Physical Appearance. Style <u>Plantation Style</u> Primary Exterior Building Material: <u>Stone</u> Stucco Adobe Other Primary Exterior Building Material: <u>Stone</u> Stucco Board Bo
Primary Exterior Building Material: Stone Stucco Auose
Wood: Clapboard Shipiap Vertical Board Source
Shingle Other
Additional Materials Other Special features Roof: X Gable Hipped X Other Special features
Roofing Material Asphalt Shingles Brackets Roof Trim: Closed Eaves Overhanging Eaves Brackets
a 11.3 Trianad ar Sheri V Eveniu Villa
Dormers: Gabled x Hipped x Sheat x Done Facade length Porch:InsetOutset x Open Enclosed Facade length
Door: <u>X</u> Centered <u>Chief</u> Onset <u>Chief</u> <u>Chief</u> Other <u>Chief</u> Other
Other Features: Post and Beam
8. Approximate Property Size: Frontage 5,408 Depth 100'
or approximate acreage
9. Is the feature Altered X Unaltered ?
10. Surroundings: Open Land Scattered Buildings _X_ Densely Built-up Residential _X_ Commercial Industrial Other
11. Is the structure X on its original site moved unknown
12. Year of initial construction <u>1939</u> This date is <u>X</u> factual <u>estimated</u> .
13. Architect (if known)None
14. Builder (if known) Unknown
15. Related features:BamCarriage HouseOuthouse _XShed(s) Formal Garden(s)WindmillWatertower/ Tankhouse CarageServants' or Guest HouseOther

16. Date of attached photograph 8/18/95

SIGNIFICANCE

· · · ·

.]

•-----

.____

17. Briefly state historical and/or architectural importance (include dates, events, and persons associated with the site when known):

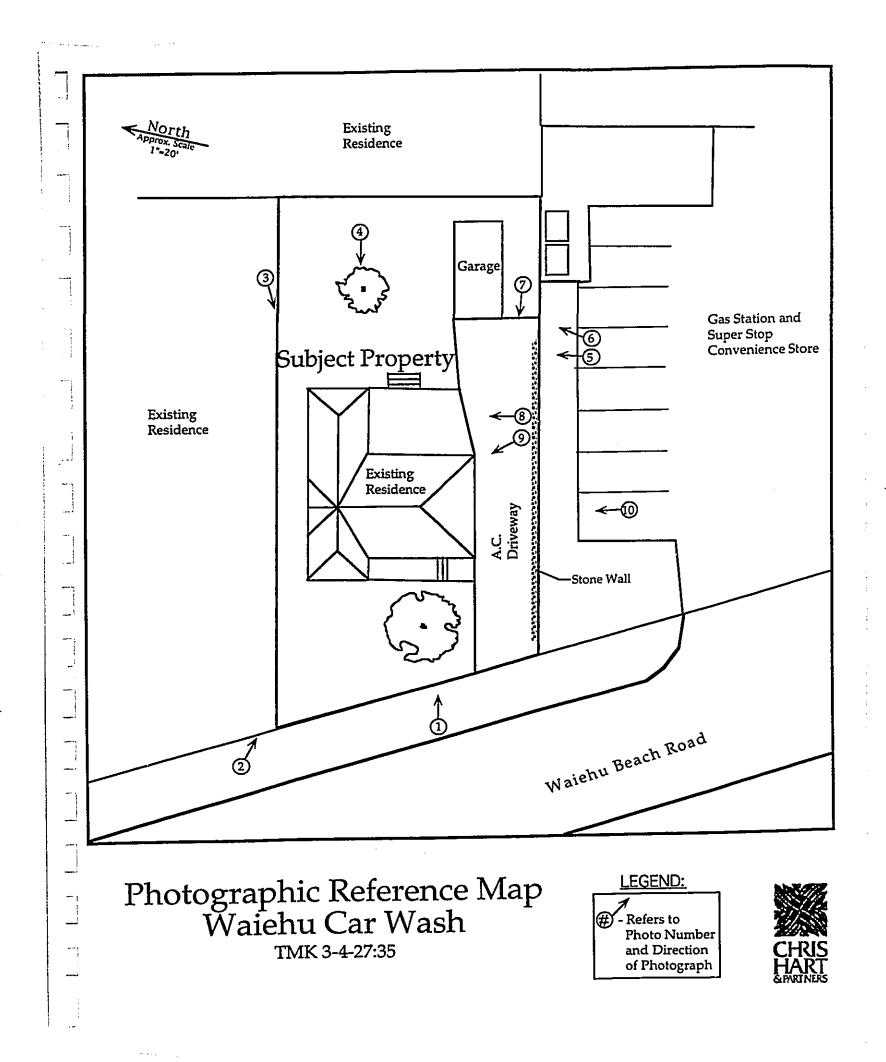
This house was constructed in one of the earlier residential subdivisions in this area.

18. Sources: List books, documents, surveys, personal interviews, and their dates:


CREDITS

Date form prepared8/23/95By (name):	Arnold Ambrose	
Date form prepared 07257545 (mano).	City: Kahului	Zip: <u>96732</u>
Address: 370 Dairy Road	tion: Dairy Road Partner	cs. Inc.
Phone: (808) 877-4351 Organizat	tion: Road Tar and	

STATE USE ONLY:








و يحد

DOCUMENT CAPTURED AS RECEIVED



DOCUMENT CAPTURED AS RECEIVED

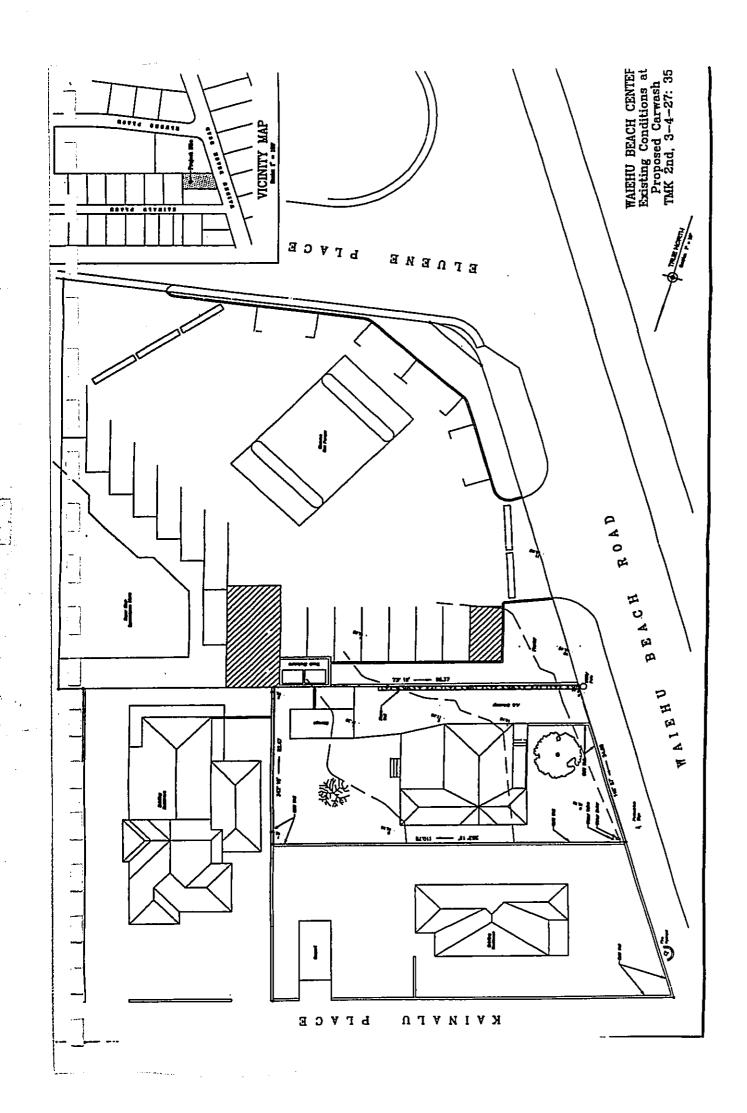
: --; ____ ·~~_ ; نـــ •

.....

Photo - 9 Facing Northwest <u>}</u>

Photo - 10 Facing Northwest





.

... ؛ ا ـــ



75 NR 30 P2:30

STATE OF HAWAI'I OFFICE OF HAWAIIAN AFFAIRS 711 KUNTOLME BOULEVAND, SUITE 500 HOMOLULL, HAWAIT 981154213 FHOME (2001 584-1383

•

5

FHOME (ROI) 644-1888 FAX (ROI) 1844-1868 March 28, 1995

Mr. Brian Miekae, Planning Director • County of Maui Planning Department 250 S. High Street Malluku, Maui, Hawai'i 96793 Re: Application by Waiehu Beach Partners for Community Plan Amendment and Change in Zoning for Proposed Waiehu Car Wash, Paukukalo, Maui, Eawaii, I.D. No. 95/CPA-001, 95/CIZ-005, 95/EA-003. 7MK: 3-4-27:35

Dear Mr. Miskae:

Thank you for the opportunity to review the Application for ... Change in Community Plan Amendment and Change in Zoning by Waiehu Beach Partners for the Walehu Car Wash. At this time we have no concerns with this project.

If you have any questions please contact Linda Pelaney, Land and Natural Resources Officer or Lynn Lee, BIS Planner at 594-1888.

<u>dministr</u> Stricerely Dante K. Y.

cc: Clayton H.W. Hee, Chairperson Board of Trustees



.)

September 1, 1995

Mr. Dante Carpenter, Administrator Office of Hawaiian Affairs 711 Kapiolani Boulevard, Suite 500 Honolulu, Hawaii 95813-5249

Dear Mr. Carpenter:

Re: Draft Environmental Assessment for the proposed Walehu Car Wash by Walehu Beach Partners at TMK 3-4-27: 35, Paukukalo, Walehu, Maui.

٨

This responds to your letter dated March 28, 1995 commenting on the above Draft.E.A. that was filed for review by the Maui County Planning Department.

Again, thank you for your comments. Should you have any questions, please contact me.

John É. Min Planning Consultant ו אורייאין Very truly yours,

LANDSCAPE ARCHITECTURE AND FLANNING 1955 MAIN STREE SUIT 200 - WAALMU MAUL HAWAII 90291-1201 - FHONL MOS 242-1755 - FAN HAM 242 - 122

Lavress Har, N.D., N.P.H. Dariet Health Service Administration (M. LAWADNEED MUDDE Director of Health JI DEMINIST OF MULTH MAUN DISTRICT HEALTH OFFICE TO AR 20 N2 31 STATE OF HAWAII LA MACH STREET MARINE, MARK, MARAN MITS • t. Rtili Department of Planning County of Maui 250 S. High Street Wailuku, Hawaii 96793 **.**.... Dear Mr. Miskae: Mr. Brian Miskae DOMINIAL L CATTERNO Contract of Hamil April 18, 1995 Director

Subject: 95/CPA-001, 95/CIZ-005, 95/EA-003, Waiehu Car Wash, TMK: 3-4-27: 35, Kahului, Maui, Hawaii

We have completed our review of the subject application and have the following comments to offer: Any construction discharge into state waters will require a National Pollutant Discharge Elimination System (NPDES) permit. ÷

Questions regarding this matter should be directed to Mr. Denis Lau of the Clean Water Branch on Oabu at 586-4309.

Excess water from the final rinse will have to be disposed of in a manner approved by the Wastewater Branch of the Department of Health. 2

If you have any questions regarding the above, please call me at 243-5255.

Sincerely,

HERBERT S. MATSUBAYASHI Acting Chief Sanitarian

September 1, 1995

CHRIS HART

. . _

Mr. Herbert S. Matsubayashi, Acting Chief Sanitarian Maui District Health Office Department of Health 54 High Street Waliuku, Hawail 95793

Dear Mr. Matsubayashi:

Re: Draft Environmental Assessment for the proposed Walehu Car Wash by Walehu Beach Partners at TMK 3-4-27: 35, Paukukalo, Walehu, Maui.

٨

This responds to your letter dated April 18, 1995 commenting on the above Draft E.A. that was filed for review by the Maui County Planning Department.

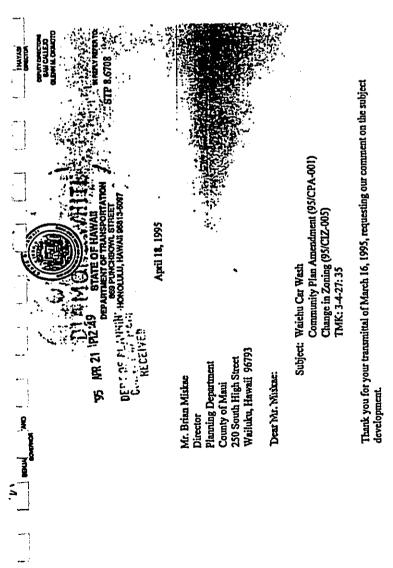
Please be advised that the project will be designed, constructed and operated in compliance with DOH requirements.

Again, thank you for your comments. Should you have any questions, please contact me.

M. Mar Very kuly yours.

John P. Min Planning Consultant

LANDSCAPE ARCHITECTURE AND FLANNING 1955 MAIN STREET, SUITE 200 + WALLIN, MALL FLAWAR 96311-1704 + FHOMF 200 242-1955 + TAN 1954 1221 1754-



The proposed development is not anticipated to have a significant impact on our transportation facilities. However, plans for construction work within the State highway right-of-way must be submitted for our review and approval.

We appreciate the opportunity to provide comments.

Director of Transportation KAZUHAYASHIDA D why Very truly yours,

September 1, 1995

CHRIS HART Environ

,

.

•

Mr. Kazu Hayashida, Director Department of Transportation 869 Punchbowf Street Honotutu, Hawaii 96813-5097 Dear Mr. Hayashida: .;е -В:

Orah Environmental Assessment for the proposed Wathon Ca Wash by Walehu Beach Partners at TMK 3-4-27: 35, Paukukalo, Walehu, Mauli.

A

This responds to your letter dated April 18, 1995 (STP 8.6708) commenting on the above Draft E.A. that was filed for review by the Maul County Planning Department.

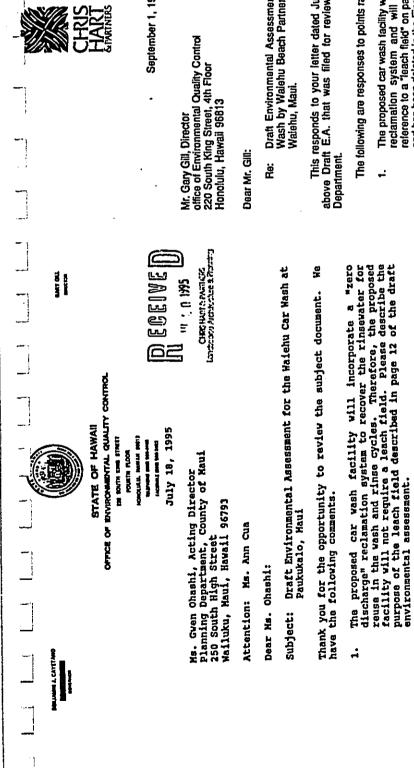
Please be advised that construction plans within the State highway right-way will be submitted to your agency for review and approval.

Again, thank you for your comments. Should you have any questions, please contact me.

Very truty yours, 1 the

John É. Min Planning Consultant

LANDSCAPE ARCHITECTURE AND FLANNING 1955 MAIN STRUEL SUIT 200 - WARURU ANUL HAWAR 92393 1704 - FHOM 808 323 1955 - 147⁵ MAN 212 1-344



- 2
- The car wash facility is located adjacent to two single family residences. Please describe the noise impacts of the facility on the residents. Please also consult the respective owners and residents regarding this project.
 - An existing 54 year old single family dwelling is proposed to be demolished. Please describe the significance of the dwelling unit in terms of its historic value. Ľ.

If you have any questions, please call Jeyan Thirugnanam at 586-4185. Thank you.

sipoerely, Director È

Walehu Beach Partners Chris Hart and Partners ü

September 1, 1995

.i

•

Re: Draft Environmental Assessment for the proposed Waiehu Car Wash by Waiehu Beach Partners at TMK 3-4-27: 35, Paukukalo, Waiehu, Maui.

This responds to your letter dated July 18, 1995 commenting on the above Draft E.A. that was filed for review by the Maui County Planning Department.

The following are responses to points raised in your letter:

- The proposed car wash facility will incorporated a "zero discharge" reclamation system and will not require a leach fight. This reference to a "feach field" on page 12 of the Draft E.A. is an error and has been deleted in the Final E.A.
- The Final E.A. addresses the issue of noise Impacts on the adjacent residences. A concrete masonry wing wall will be constructed along the <u>noithern property boundary as a sound</u> <u>barrier</u>. There is an existing 12 th high concrete masonry wall will be constructed along the eastern property boundary. Based on accustical studies, this improvement will maintain noise lavels at or below generally accepted Latandards. Also, Mr. Clein Nakamura, representing Walehu Beach Partners, has met with the adjacent property owners the proposal to construct a wing wall to mitigate noise impacts. According to Mr. Nakamura, the adjacent property owners have no objections to the proposed project. In addition, notification procedures for pending Community Plan Amendment and Change in Zoning applications will require to material and explicit property owners have no objections to the proposed project. In addition, notification procedures for pending community Plan Amendment and Change in Zoning property owners prior to the owners are applications of the proposed project. scheduled public hearing. N

125 MAIN STREET, SUIT 200 - WANUKU, MAUL HAWAN 93793-1206 - TARNI 1408 242-1955 - 14X HOM-242 1114 LANDSCAPE. ARCHITECTURE AND PLANNING


	Norman y			
	 With respect to the existing single family dwelling slated for demolition, we have transmitted to the State Historic Preservation Division a photo documentation and brief history, as directed by that agency. Again, thank you for your comments. Should you have any questions, 	Very truly yours.		
Wajehu Baach Partners Prod (saibu ThK 3-4-27:35, Partnaub, Maui Sociamber 1, 1955	 With respect to the exidemolifion, we have transition a photo docume Division a photo docume that agency. Again, thank you for your complease contact me. 			

.

.

.

•



- Comments from the Engineering Division: ÷
- The applicant shall comply with the County's Interim Drainage Standards and also shall submit a final detailed drainage report for our review and approval. Since there are no private or government drainage system adequate to accommodate runoff from this development, all site generated flows shall remain "on-site". ė

The applicant is requested to contact the Englneering Division at 243-7745 for additional Information.

- Comments from the Wastewater Reclamation Division: è
- The developer will not be allowed to connect any flow from the car wash operation to the County's system.

The applicant is requested to contact the Wastewater Reclamation Division at 243-7417 for additional information.

The second se

1

Page 2 of 2 April 13, 1995 95/CPA-001, 95/CIZ-005, 95/EA-003

.

- Comments from the Solid Waste Division:
- The owners and their contractors shall implement solid waste reduction, re-use and recycling programs to reduce the amount of solid waste to be disposed of at the County landfills.
- Contact the Central Mau Sanitary Landfill Operations Supervisor at 877-7596 or 877-5319 for instructions on the disposal of clearing and grubbing.
- Refuse collection shall be by a private collector.

The applicant is requested to contact the Solid Waste Division at 243-7875 for additional information.

ŀ

Comments from the Land Use and Codes Administration:

This division has reviewed this submittal and has no comments at this time.

- ₽ä
- Engineering Division Solid Waste Division Wastewater Reclamation Division

g:bucelu@cani weishen.ci2

•

•



September 1, 1995

Mr. Charles Jencks, Director Department of Public Works and Waste Management 200 S. High Street Walluku, Hawaii 95793

Dear Mr. Jencks:

Re: Draft Environmental Assessment for the proposed Walehu Car Wash by Walehu Beach Partners at TMK 3-4-27: 35, Paukukalo, Walehu, Maui.

This responds to your memo dated April 13, 1995 commenting on the above Dratt E.A. that was filed for review by the Maui County Planning Department.

à

The following respond to comments as enumerated in your memo:

- The project will comply with the County's Interim DraInage standards. Prior to the submittal of a building permit for the proposed car wash, a final detailed drainage report will be submitted for review and approval. ÷
- The proposed car wash facility will feature a "zero discharge" reclamation system and therefore not require connection to the County's drainage system or installation of a leach field. c,i
 - Solid waste disposal will continue to be handled by a private collector. Also, the proposed reclamation system will reuse the wash and rinse water to reduce demand for potable water. .

Again, thank you for your comments. Should you have any questions, please contact me.

Very truly yours. 1042

John E. Min Plahning Consultant

1951 AAIY STREEL, SUIT 200 - WARUKU, MMUL HAWAII 96201-1700 - CHOVE, 808 747 1955 - FAA LANDSCAPE, ARCHITECTURE AND PLANNING

Min , hum !



BOARD OF WATER BUPPLY COUNTY OF MAUI F.C. ECK 1108 WALLINU, MAUL NAWI BE7557108

April 24, 1995

E

D EGEIVE N APR 2.8 1995

Mr. Brian M. Miskae, Director Maui County Planning Department 250 South High Street Mailuku, Hawaii 95793

Dear Mr. Miskae:

Subject: Proposed car wash at THK:3-4-27:35, Walehu; Applications Nos. 95/ EA-3, 95/CFA-1, and 95/CIZ-5 submitted by Chris Hart and Partners on behalf of Walehu Car Wash

Mahalo for providing the Board with the materials and the opportunity to review the proposed car wash project.

We understand that the applicant proposes to recycle most water, and to use 2.25 to 3 gallons-per-wash for a consumption rate of 200 to 300 gallons-per-day on the existing 5/8" meter. The Board requires water use calculations at building permit application.

Other opportunities for reducing water use lay in landscape and irrigation design and maintenance. Reduce turf area; concentrate any turf in a comfortable, active play and picnicking area; and substitute low-water-use shrubs and groundcovers for turf in uncomfortable areas, such as road frontages, medians and boundary areas. We forward documents on climate-adapted plants and landscape water conservation directly to the applicant.

You can reach me at ph. 243-7816 or, staff, Ellen Kraftsow and Dana De Sors at ph. 243-7835, if we can be of further assistance.

sincerely,

MAUI COUNTY BOARD OF WATER SUPPLY

0 2 (7

David R. Craddick, Director

"By Water All Phings Find Life"



. .

September 1, 1995

Mr. David Craddick, Director Department of Water Supply 200 S. High Street Wailuku, Hawaii 96793

CHER HARI & Manuel Landscape Accelere & Planing

Dear Mr. Craddick:

Re: Draft Environmental Assessment for the proposed Watehu Car Wash by Watehu Beach Partners at TMK 3-4-27: 35, Paukukato. Watehu, Maui.

This responds to your letter dated April 24, 1995 commenting on the above Dratt E.A. that was filed for review by the Maul County Planning Department.

b

Please be advised that water use calculations will be submitted at the time of building permit application. In addition, the project's landscape planting plan will incorporate water conservation recommendations relative to planting material and irrigation system design.

Again, thank you for your comments. Should you have any questions, please contact me.

Very kuly yours. 55

John E. Min Plahning Consultant

1055 VAIN STATET, SUITE 200 - WARUNU, AMUI HAWAR PATOS-1706 - FHONE ROR 247 3055 - FAX 404 217 11-4-LANDSCAFF. ARCHITECTURE AND PLANNING

CIVEN Y, OHASHE Deputy Director Discur Federal: Matural Resources Conservath Serves Marry Corps of Engineers Tish & Wildlife Service Others: Maui Electric Company Mavilan Telephone Co. TRANSMITTED TO YOU ARE THE FOLLOWING: XX Application · Traffic Report XX Forbert Plans · Traffic Report · Nailateral Agreements XX Forbournent Assessment · Infrastructure Report · Unilateral Agreements Environment Assessment · Infrastructure Report · Unilateral Agreements Environs Agency Commant · Distinge Report · Ordinances · Pervious Agency Commant · Soila Report · Decision and Order · Dept Report/Recomm MED NO LOHIALENT AT THIS THE TO FOR BRIM MISTAL, Planning Director Tor Your Information If additional clarification is required please contact as at 243-7735. County Agencies: Z DFW, LUCA (3 copies) Z DPW, LUCA (3 copies) Z DPW of the content Z Parks and Recreation Parks and Recreation Parks and Recreation Parks and Recreation County Clark - Mayor's Office - Mayor's Office - Tinance Dept SUBJECT: I.D. No.: 95/CPA-001, 95/CIZ-005, 95/EA-003 TMK: 3-4-27:35 Project Name: Waiehu Car. Wash Applicant: Waiehu Beach Partners Flasse Submit Your Comments/Recommendations By April 17, 1995 an sam THESE ARE TRANSMITTED AS CHECKED BELOW: X For Your Commant/Recommandation For Your Approval/Signature As Requested Z Dept of Haalth, Hauf Dept of Haalth, Hauf Dept of Transportation. Every of Transportation. Every of Transportation. Every of Transportation. Z DURT-Historic Preservation Div. Dept of Agriculture, Honolulu Dept of Agriculture, Honolulu DAGS, Survey Division DAGS, Survey DAGS, Surv Colleen Suyame, Planning Dept. John Min - Chris Hart & Partners Project File Maishu Beach Partners siTRNAGCYI-WAIEHU TO: State Agencies, 2000tel 1 FRANSMITTAL: 35 NM 28 P1 21 Remarkes C... 05" 1 : : 30

CHRIS

September 1, 1995

Mr. Ron Dævis, Chief Department of Fire Control 200 Dalry nad Kahulul, Hawaii 96732

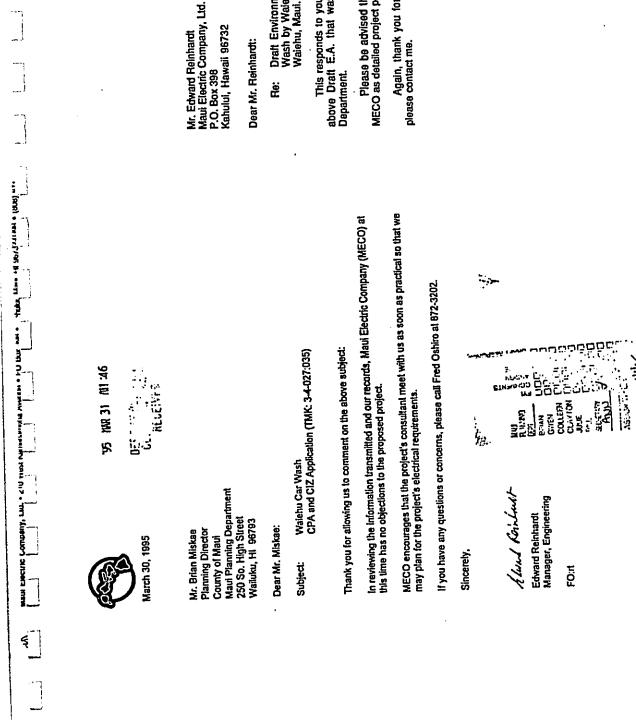
Dear Chief Davis:

Ra: Draft Environmental Assessment for the proposed Walehu Car Wash by Walehu Beach Partners at TMK 3-4-27: 35, Paukukalo, Walehu, Maui. This responds to a reply from your staff received on March 28, 1995 commenting on the above Draft E.A. that was filed for review by the Maui County Planning Department.

Again, thank you for your comments. Should you have any questions, please contact me.

Johh E' Min Planhing Consultant CHUN-1 Very Jruity yours.

LANDSCAPE, ARCHITECTURE AND PLANNING 1955 MAIN STRIFT, SLIPE - WARUKU, MAULHAWAR 9620 J 700 - 110041 308 242 1995 - 11015 - 1121 - 11



CHRIS HART

-]

September 1, 1995

Mr. Edward Reinhardt Maui Electric Company, Ltd. P.O. Box 398 Kahului, Hawaii 96732

Re: Draft Environmental Assessment for the proposed Waishu Car Wash by Waishu Beach Partners at TMK 3-4-27: 35, Paukukalo, Waishu, Maui.

k

This responds to your letter dated March 30, 1995 commenting on the above Dratt E.A. that was filed for review by the Maul County Planning Department.

Please be advised that the project's engineering consultant will contact MECO as detailed project plans are prepared.

Again, thank you for your comments. Should you have any questions, please contact me.

Very (ruly yours, 1122

John É. Min Plahning Consultant

A ... ARA 2010 A 1990 A 199 LANDSCAPE ARCHITECTURE AND PLANNING

An HEI Company

Jukth -----