DAVID Y. IGE Governor

SHAN S. TSUTSUI Lt. Governor



SCOTT E. ENRIGHT Chairperson, Board of Agriculture

RECEIVED eputy to the Chairperson

State of Hawaii

DEPARTMENT OF AGRICULTURE

1428 South King Street

1428 South King Street

Honolulu, Hawaii 96814-2512
Phone: (808) 973-9600 FAX: (808) 973-9613 FC. OF ENVIRONMENT

March 25, 2015

FILE COPY
APR 0 8 2015

Jessica E. Wooley, Director Office of Environmental Quality Control Department of Health, State of Hawai'i 235 S. Beretania Street, Room 702 Honolulu, Hawai'i 96813

Dear Director Wooley:

With this letter, the Hawai'i State Department of Agriculture hereby transmits the draft environmental assessment and anticipated finding of no significant impact (DEA-AFONSI) for the Waimānalo Irrigation System Upgrade situated at TMK (1) 4-008:080 and (1) 4-026::004, in the Ko'olaupoko District on the island O'ahu for publication in the next available edition of the Environmental Notice.

Enclosed is a completed OEQC Publication Form, two copies of the DEA-AFONSI, an Adobe Acrobat PDF file of the same, and an electronic copy of the publication form in MS Word. Simultaneous with this letter, we have submitted the summary of the action in a text file by electronic mail to your office.

If there are any questions, please contact John Kirkpatrick of Belt Collins Hawaii LLC at (808) 521-5361.

Sincerely,

Scott E. Enright, Chairperson

Board of Agriculture

Enclosures



# AGENCY ACTIONS SECTION 343-5(B), HRS PUBLICATION FORM (FEBRUARY 2013 REVISION)

Project Name Main Line Extension, Waimānalo Irrigation System

**Island:** Oʻahu

**District:** Koʻolaupoko

**TMK:** (1) 4-1-008-080 and (1) 4-1-026:004

**Permits:** Grading, grubbing and stockpiling permits; HRS 6-E consultation **Proposing/Determination Agency:** Hawai'i State Department of Agriculture

(Address, Contact Person, Telephone) Glenn M. Okamoto, Agriculture Resource Management

Division, 1428 S. King Street, Honolulu, HI 96814, (808) 973-9436

# **Accepting Authority:**

(for EIS submittals only)

Consultant: John Kirkpatrick, Belt Collins Hawaii LLC, 2153 N. King St., #200, Honolulu, HI 96819,

(808) 521-5361

(Address, Contact Person, Telephone)

Status (check one only):

x DEA-AFNSI Submit the proposing agency notice of determination/transmittal on agency letterhead, a

hard copy of DEA, a completed OEQC publication form, along with an electronic word processing summary and a PDF copy (you may send both summary and PDF to oeqchawaii@doh.hawaii.gov); a 30-day comment period ensues upon publication in the

periodic bulletin.

\_\_FEA-FONSI Submit the proposing agency notice of determination/transmittal on agency letterhead, a

hard copy of the FEA, an OEQC publication form, along with an electronic word

processing summary and a PDF copy (send both summary and PDF to

oeqchawaii@doh.hawaii.gov); no comment period ensues upon publication in the

periodic bulletin.

FEA-EISPN Submit the proposing agency notice of determination/transmittal on agency letterhead, a

hard copy of the FEA, an OEQC publication form, along with an electronic word processing summary and PDF copy (you may send both summary and PDF to

oeqchawaii@doh.hawaii.gov); a 30-day consultation period ensues upon publication in

the periodic bulletin.

\_\_Act 172-12 EISPN Submit the proposing agency notice of determination on agency letterhead, an OEQC

publication form, and an electronic word processing summary (you may send the summary to oeqchawaii@doh.hawaii.gov). NO environmental assessment is required

and a 30-day consultation period upon publication in the periodic bulletin.

\_DEIS The proposing agency simultaneously transmits to both the OEQC and the accepting

authority, a hard copy of the DEIS, a completed OEQC publication form, a distribution list, along with an electronic word processing summary and PDF copy of the DEIS (you may send both the summary and PDF to oegchawaii@doh.hawaii.gov); a 45-day comment

period ensues upon publication in the periodic bulletin.

\_\_FEIS The proposing agency simultaneously transmits to both the OEQC and the accepting

authority, a hard copy of the FEIS, a completed OEQC publication form, a distribution list, along with an electronic word processing summary and PDF copy of the FEIS (you may send both the summary and PDF to <a href="mailto:oeqchawaii@doh.hawaii.gov">oeqchawaii@doh.hawaii.gov</a>); no comment period

ensues upon publication in the periodic bulletin.

\_ Section 11-200-23

Determination The accepting authority simultaneously transmits its determination of acceptance or

nonacceptance (pursuant to Section 11-200-23, HAR) of the FEIS to both OEQC and the proposing agency. No comment period ensues upon publication in the periodic bulletin.

\_Section 11-200-27

Determination The accepting authority simultaneously transmits its notice to both the proposing agency

and the OEQC that it has reviewed (pursuant to Section 11-200-27, HAR) the previously accepted FEIS and determines that a supplemental EIS is not required. No EA is required and no comment period ensues upon publication in the periodic bulletin.

\_\_Withdrawal (explain)

Summary (Provide proposed action and purpose/need in less than 200 words. Please keep the summary brief and on this one page):

The proposed action consists of upgrading a portion of the Waimānalo Irrigation System through the installation of approximately 1,800 linear feet of 8-inch irrigation line. The Irrigation System provides water from Maunawili for farm operations in Waimānalo. The project will improve the reliability of the irrigation system and reduce the water loss currently experienced in this portion of the system.

# DRAFT ENVIRONMENTAL ASSESSMENT

# WAIMĀNALO IRRIGATION LINE UPGRADE

Waimānalo, Koʻolaupoko District, Island of Oʻahu, Hawaiʻi Tax Map Key: 4-1-008:080; 4-1-026:004; Waikupanaha Street in 4-1-008, no parcel number



Prepared for: State of Hawai'i Department of Agriculture

Prepared by: Belt Collins Hawaii LLC 2153 North King Street, Suite 200 Honolulu, HI 96819

April 2015

# **TABLE OF CONTENTS**

Acro	onymn	s and Ab	breviations	v
Gen	eral In	foramtio	on	vii
1	Intro	oduction		1-1
	1.1	Backgr	ound	1-1
		1.1.1	Department of Agriculture	1-1
		1.1.2	Waimānalo Irrigation System	1-1
	1.2	Purpos	se and Need	1-4
	1.3	Enviro	nmental Review	1-4
	1.4	Propos	sed Agency Action and Accepting Agency	1-4
2	Prop	osed Ac	tion and Alternatives Considered	2-1
	2.1	Propos	sed Action	2-1
	2.2	Project	t Schedule and Estimated Cost	2-1
	2.3	Alterna	atives Considered	2-3
		2.3.1	No Action Alternative	2-3
		2.3.2	Alternative 1 – Extended Line	2-3
3	Affected Environment		3-1	
	3.1	Land U	Jse and Land Tenure	3-2
		3.1.1	Existing Conditions	3-2
		3.1.2	Potential Impacts and Mitigation Measures	3-5
	3.2	Geolog	y, Soils, and Topography	3-5
		3.2.1	Existing Conditions	3-5
		3.2.1	Potential Impacts and Mitigation Measures	3-6
	3.3	3.3 Hydrology		3-9
		3.3.1	Water Resources	3-9
		3.3.2	Ground Water	3-9
		3.3.3	Surface Water	3-9
		3.3.4	Potential Impact and Mitigation Measures	3-11
	3.4	Archae	eological and Cultural Resources	3-11
		3.4.1	Archaeological Resources	3-11
		3.4.2	Cultural Resources	3-11
		3.4.3	Potential Impacts and Mitigation Measures	3-11
	3.5	Flora a	ınd Fauna	3-12
		3.5.1	Flora	3-12
		3.5.2	Fauna	3-12
		3.5.3	Probable Impacts and Mitigation Measures	3-13

3.6	Health a	ınd Safety	3-13
	3.6.1	Flood Hazard	3-13
	3.6.2	Tsunami Evacuation Zone	3-15
	3.6.3	Earthquake	3-15
	3.6.4	Hurricane	3-15
	3.6.5	Probable Impacts and Mitigation Measures	3-15
3.7	Air Qual	lity	3-16
	3.7.1	Existing Conditions	3-16
	3.7.2	Probable Impacts and Mitigation Measures	3-16
3.8	Noise		3-16
	3.8.1	Existing Conditions	3-16
	3.8.2	Probable Impacts and Mitigation Measures	3-16
3.9	Circulati	ion and Traffic	3-17
	3.9.1	Existing Conditions	3-17
	3.9.2	Probable Impacts and Mitigation Measures	3-17
3.10	Infrastru	ucture	3-17
	3.10.1	Sewer, Water, and Irrigation	3-17
	3.10.2	Solid Waste	3-17
	3.10.3	Electricity, Telephone, and Cable	3-17
	3.10.4	Fuel and Gas Lines	3-18
	3.10.5	Drainage	3-18
	3.10.6	Probable Impacts and Mitigation Measures	3-18
3.11	Socio-Ec	conomic Setting	3-18
	3.11.1	Existing and Anticipated Conditions	3-18
	3.11.2	Probable Impacts and MitigAtion Measures	3-20
3.12	Public S	ervices and Facilities	3-21
	3.12.1	Police, Fire, and Emergency Services	3-21
	3.12.2	Education	3-21
	3.12.3	Parks and Recreation Areas	3-21
	3.12.4	Probable Impacts and Mitigation Measures	3-21
3.13	Visual a	nd Aesthetic Resources	3-22
	3.13.1	Existing Conditions	3-22
	3.13.2	Probable Impacts and Mitigation Measures	3-22
3.14	Cumulat	tive Impacts	3-22
Laws		olicies, and Controls	
4.1	Federal	Laws	
	4.1.1	Coastal Zone Management Act of 1972	
	4.1.2	Rivers and Harbors Act of 1899	
	4.1.3	Endangered Species Act of 1973	
	4.1.4	Migratory Bird Treaty Act of 1918	
	4.1.5	National Historic Preservation Act of 1966	4-2

		4.1.6	Environmental Justice	4-2
		4.1.7	Protection of Children From Environmental Health And Safety Risks	4-2
	4.2	State I	Policies and Statutes	4-3
		4.2.1	Hawai'i State Plan	4-3
		4.2.2	State Land Use Law	4-4
		4.2.3	State Environmental Policy	4-4
		4.2.4	State Historic Preservation Program	4-6
		4.2.5	Hawai'i Coastal Zone Management Program	4-6
		4.2.6	State Water Code and Hawai'i Water Plan	4-7
		4.2.7	Department of Hawaiian Home Lands - Waimānalo Regional Plan	4-9
	4.3	City a	nd County of Honolulu	4-9
		4.3.1	General Plan	4-9
		4.3.2	Koʻolau Poko Sustainable Communities Plan	4-10
		4.3.3	Oʻahu Water Management Plan	4-13
		4.3.4	Koʻolau Poko Watershed Management Plan	4-13
		4.3.5	City Land Use Ordinance	4-14
		4.3.6	Special Management Area	4-16
		4.3.7	Summary of Required Permits and Approvals	4-16
5	Anti	cipated	Determination	5-1
6	Find	lings and	d Reasons Supporting Anticipated Determination	6-1
7	Com	ments		7-1
8	Dofo	roncoc		Q <sub>-</sub> 1
U	Reic	i ences		0-1
TA	BL	ES		
Tabl	e 3-1	Su	ımmary of Environmental Impacts	3-1
Tabl	e 3-2		emographic Characteristics, Waimānalo and City and County of Honolulu	
	e 3-3		conomic Characteristics, Waimānalo and City and County of Honolulu	
	e 4-1		ey Sections of the General Plan	
	e 4-2		ey Sections of the Koʻolau Poko Sustainable Communities Plan	4-11
Tabl	e 4-3		ey Objectives and Sub-objectives from Koʻolau Poko Watershed	A 1 A
Tabl	e 4-4		anagement Plannd Use Ordinance AG-1 Development Standards and Project Compliance	
	le 4-4 le 4-5		ima ose ordinance AG-1 Development standards and Project Compilance	
	le 7-1		gencies and Parties in the Early Consultation Process	
	, 1	116	Solves and I allies in the Barry Constitution I 100035 minimum.	/ I

# **FIGURES**

Figure 1-1	Project Location Map	1-2
Figure 1-2	Waimānalo Irrigation System Map	1-3
Figure 2-1	Site Plan	2-2
Figure 3-1	Project Location in Relation to Sections of Waimānalo	3-3
Figure 3-2	Land Ownership in Waimānalo	3-4
Figure 3-3	Soils	3-7
Figure 3-4	Agricultural Lands of Importance to the State of Hawai'i	3-8
Figure 3-5	Streams and National Wetland Inventory Sites	3-10
Figure 3-6	Flood Insurance Rate Map	3-14
Figure 4-1	State Land Use Districts	4-5
Figure 4-2	Koʻolau Poko Sustainable Communities Plan Land Use Map	4-12
Figure 4-3	Zoning According to City Land Use Ordinance	
Figure 4-4	Special Management Area	4-17

# **APPENDICES**

Appendix A	Archaeological Assessment
Appendix B	Cultural Impact Assessment
Appendix C	Biological Resources Assessment
Appendix D	Early Consultation Letters
Appendix E	Wetland Determination Correspondence

# **ACRONYMS AND ABBREVIATIONS**

ACS American Community Survey

AECOS AECOS, Inc.

AFONSI Anticipated Finding of No Significant Impact

AG-1 Restricted Agricultural District

ALISH Agricultural Lands of Importance to the State of Hawaii

AWUDP Agriculture Water Use and Development Plan

BMPs Best Management Practices
BWS Board of Water Supply

CIA Cultural Impact Assessment
City City and County of Honolulu

CO carbon monoxide

CTAHR University of Hawai'i, College of Tropical Agriculture and Human Resources

CWRM Commission on Water Resource Management

CZM Coastal Zone Management
CZMA Coastal Zone Management Act
DEA Draft Environmental Assessment

DHHL Department of Hawaiian Homelands (State)

DLNR Department of Land and Natural Resources (State)

DOA Department of Agriculture (State)
DOH Department of Health (State)

DPP Department of Planning and Permitting (City)

EA Environmental Assessment

EMS Honolulu Department of Emergency Management Services

EIS Environmental Impact Statement
EPA Environmental Protection Agency
ESA Endangered Species Act of 1973

FIRM Flood Insurance Rate Map

FONSI Finding of No Significant Impact
HAR Hawai'i Administrative Rules
HFD Honolulu Fire Department
HRS Hawaii Revised Statutes
HWP Hawai'i Water Plan

KWMP Koʻolaupoko Watershed Management Plan

LUO Land Use Ordinance (City)
MBTA Migratory Bird Treaty Act

msl mean sea level

NRHP National Register of Historic Places

NWI National Wetlands Inventory
OWMP O'ahu Water Management Plan

PM particulate matter

ROH Revised Ordinance of Honolulu SCP Sustainable Communities Plan

SCS Soil Conservation Service (now the Natural Resource Conservation Service)

SHPD State Historic Preservation Division, DLNR

SMA Special Management Area

SO<sub>2</sub> sulfur dioxide State State of Hawai'i

State Plan Hawai'i State Planning Act

TMK Tax map key (land parcel identifier)
UIC Underground Injection Control

U.S. United States

USFWS U.S. Fish and Wildlife Service WRPP Water Resource Protection Plan

ZCTA Zip Code Tabulation Area

# **GENERAL INFORMATION**

Project: Waimānalo Irrigation Line

Location: Waimānalo, Koʻolaupoko District, Island of Oʻahu, Hawaiʻi

Proposed Action: The proposed action calls for upgrading a portion of the

Waimānalo Irrigation System through the installation of approximately 1,800 linear feet of 8-inch irrigation line and

appurtenances.

Proposing Agency: State of Hawai'i Department of Agriculture
Approving Agency: State of Hawai'i Department of Agriculture

Recorded Fee Owner: State of Hawai'i (State)

Anticipated Determination: Anticipated Finding of No Significant Impact (FONSI)

**Property Profile:** 

TMK (1) 4-1-008:080; (1) 4-1-026:004; Waikupanaha Street in

4-1-008

Land Area The proposed action would involve work in a narrow area

approximately 1,800 feet long.

Existing Use: Agriculture

Proposed Use: Agriculture accessory use

Land Use Designations:

State Land Use Agriculture

County Zoning AG-1 – Agriculture Restricted

Koʻolaupoko Sustainable Agriculture

Communities Plan

Special Management Area (SMA) Not within the SMA

Major Permits and Approvals Required: Stockpiling, Grading, and Grubbing Permits from the City and

County of Honolulu Department of Planning and Permitting; Hawai'i Revised Statutes Chapter 6E determination from

State Historic Preservation Division

# THIS PAGE INTENTIONALLY LEFT BLANK

# 1 1 INTRODUCTION

- 2 The Hawai'i State Department of Agriculture (DOA) is proposing upgrades to a portion of the
- Waimānalo Irrigation System in the Koʻolaupoko District, Island of Oʻahu. The project will involve
- 4 the installation of approximately 1,800 feet of irrigation pipe and accessory structures in the
- distribution system. The properties served by the irrigation pipe are owned by the State of Hawaiʻi
- 6 (State) and the City and County of Honolulu (City). See Figure 1-1 for a project location map. This
- 7 section provides background information, identifies the reasons for the proposed action, and
- 8 describes the environmental review associated with this proposed action.

## 9 1.1 BACKGROUND

#### 10 1.1.1 DEPARTMENT OF AGRICULTURE

- DOA is the State's lead agency responsible for supporting, enhancing, and promoting the state's
- agricultural industry. Under the powers established by Chapter 167, Hawai'i Revised Statutes
- 13 (HRS), the DOA Agriculture Resource Management Division manages six irrigation systems,
- 14 including the Waimānalo Irrigation System.<sup>1</sup>

# 15 1.1.2 WAIMĀNALO IRRIGATION SYSTEM

- 16 The Waimānalo Irrigation System supplies approximately 0.4 million gallons of water per day to
- approximately 1,174 acres of farm land in Waimānalo.<sup>2</sup> The system collects water from Maunawili
- 18 Stream, Ainoni Stream, and Makawao Stream within the Maunawili Watershed, transports it via a
- tunnel under Aniani Nui Ridge, and then distributes the water to over 160 farmers in Waimānalo.<sup>3</sup>
- The irrigation system is used to supply a diversity of agriculture crops including corn, banana,
- 21 papaya, vegetables, soybeans, nursery flowers, and landscape plants.<sup>4</sup>
- 22 The Waimānalo Irrigation System was established in the late 19th century by the Waimānalo Sugar
- Company.<sup>5</sup> The system has received significant improvements over the last 30 years. In 1981, the
- Waimānalo Watershed Plan and Environmental Impact Statement (EIS) laid out a plan to
- 25 rehabilitate and improve the antiquated and deteriorated irrigation system's distribution system
- through a partnership between the United States Department of Agriculture Soil Conservation
- 27 Service (SCS) and the State Department of Land and Natural Resources (DLNR). The plan estimated
- that approximately 75 percent of water within the distribution system was lost. In order to address
- this loss, a key part of the plan's proposed action was the replacement of 15.7 miles of open, unlined
- 30 ditches with irrigation pipe.

State of Hawai'i, Office of Planning. 2012. Increased Food Security and Food Self-Sufficiency Strategy, Volume III: Assessment of Irrigation Systems in Hawai'i.

State of Hawai'i, Department of Agriculture, Agriculture Resource Management Division. No date. *Irrigation Systems*. Available as of April 9, 2014 at <a href="https://doi.org/10.1007/jde.new.nd.">https://doi.org/10.1007/jde.new.nd.</a>

<sup>&</sup>lt;sup>3</sup> State of Hawai'i, 2004. *Agriculture Water Use and Development Plan.* 

<sup>&</sup>lt;sup>4</sup> State of Hawai'i, Department of Land and Natural Resources, Commission on Water Resource Management. 2003. State Water Projects Plan: Hawai'i Water Plan. Prepared by Fukunaga and Associates, Inc.

<sup>&</sup>lt;sup>5</sup> Ibid.

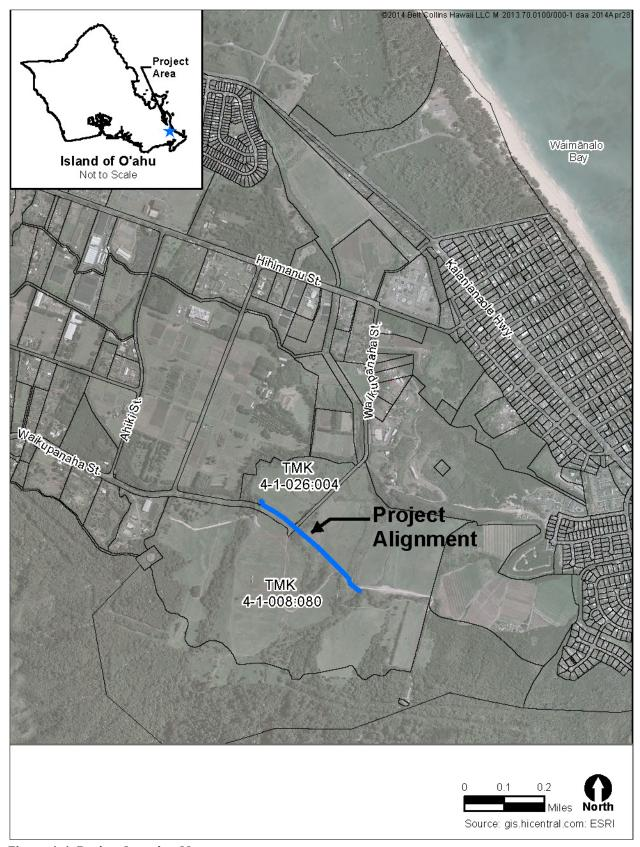


Figure 1-1. Project Location Map

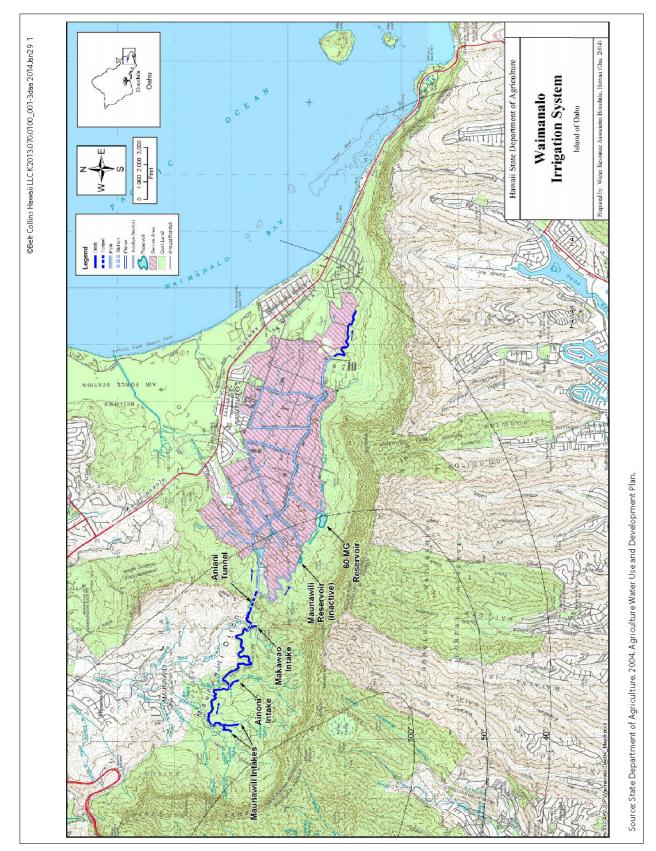


Figure 1-2. Waimānalo Irrigation System Map

- 1 Per an agreement with SCS, the State prepared the Maunawili Ditch Improvements EIS in 1984 to
- 2 cover improvements to the Waimānalo Irrigation System's collection system within the Maunawili
- Watershed. Over the course of the subsequent years, many of the actions proposed in the two EISs
- 4 have been completed, including the replacement of most of the open, unlined ditch with a pipe
- 5 system. Figure 1-2 depicts the system as of 2003; since then, additional work has been done to
- 6 upgrade the collection system within the Maunawili Watershed.6
- 7 The Agricultural Water Use and Development Plan adopted in 2003 and the Koʻolau Poko
- 8 Watershed Management Plan adopted in 2012 have carried forward many uncompleted
- 9 components proposed in the Waimānalo Watershed Plan and EIS and the Maunawili Ditch
- 10 Improvements EIS. Both of these plans include recommendations to complete the replacement of
- the remaining portions of the open, unlined ditch with pipe. The project will implement the
- recommendation for one of the last remaining sections of open, unlined ditch in the distribution
- 13 system.

14

25

## 1.2 PURPOSE AND NEED

- 15 The proposed action is needed to support DOA's management of the Waimānalo Irrigation System.
- 16 The project will replace a portion of existing open, unlined ditch which currently experiences
- significant water loss due to seepage and evaporation, with a pipe system that will reduce water
- loss to a minimum. It will increase reliability of water supply within the system and increase the
- amount of water available for distribution by DOA.

## 20 1.3 ENVIRONMENTAL REVIEW

- 21 This Environmental Assessment (EA) has been prepared because State funds and State lands are
- being used for the proposed action. It has been prepared in accordance with Chapter 343,HRS, and
- Title 11, Chapter 200, Hawai'i Administrative Rules (HAR). DOA anticipates a Finding of No
- 24 Significant Impact (FONSI) for the proposed action.

# 1.4 PROPOSED AGENCY ACTION AND ACCEPTING AGENCY

- 26 Hawaii Revised Statutes Chapter 343, Environmental Impact Statement, establishes an
- 27 environmental review process whereby a government agency or private entity proposing a project
- 28 must prepare an environmental assessment that considers potential adverse impacts from the
- 29 project. The requirement to prepare a Chapter 343 environmental assessment is triggered by,
- among other factors, the use of public funds and the use of public lands. The proposed action would
- 31 be constructed with public funds on land that is publicly owned.
- For this proposed action, the DOA is the proposing agency and accepting agency.

<sup>6</sup> City and County of Honolulu, Board of Water Supply. 2012. *Koʻolau Poko Watershed Management Plan*. Prepared by Townscape, Inc. The State of Hawaiʻi treats Koolaupoko as one word; the City and County of Honolulu views it as two (Koʻolau Poko). In this report, the two-word form is used for City and County documents.

# 2 PROPOSED ACTION AND ALTERNATIVES CONSIDERED

- 3 This section describes the proposed action, identifies the estimated cost, outlines the preliminary
- 4 schedule, and briefly summarizes the alternatives considered.

# 5 2.1 PROPOSED ACTION

1

2

- 6 The proposed action calls for upgrading a portion of the Waimānalo Irrigation System through the
- 7 installation of approximately 1,800 linear feet of 8-inch irrigation line and appurtenances.
- 8 As shown in Figure 2-1, the proposed action would include the following:
- 9 1. Install approximately 1,800 linear feet of underground 8-inch pipe to upgrade the
- distribution system. The pipe will be installed at depths ranging from 4 to 5 feet. In the one
- area where the pipe alignment crosses a ditch, a series of elbow joints will be used to
- maintain a depth of 4 to 5 feet. The installation will require excavating a trench
- approximately 2 feet wide and 6 feet deep along the entire length of the alignment.
- 2. Connection of the pipe to the existing main line at the western end of the project alignment
- will occur through the installation of couplings.
- 3. The irrigation pipe will stub-out and a valve will be provided at its eastern end, where a
- connection will need to be made by users of the adjacent parcels.

# 18 2.2 PROJECT SCHEDULE AND ESTIMATED COST

- 19 The source of funding for the project would be State of Hawai'i Department of Agriculture (DOA)
- 20 monies. The estimated cost of the proposed action is less than \$400,000.1 Prior to construction,
- 21 project design needs to be completed and permits need to be secured. Construction is anticipated to
- begin after permits are secured and would be completed in less than a year's time.

Price is from Department of Agriculture Notice to Bidders for this project plus small additional work in Maunawili.

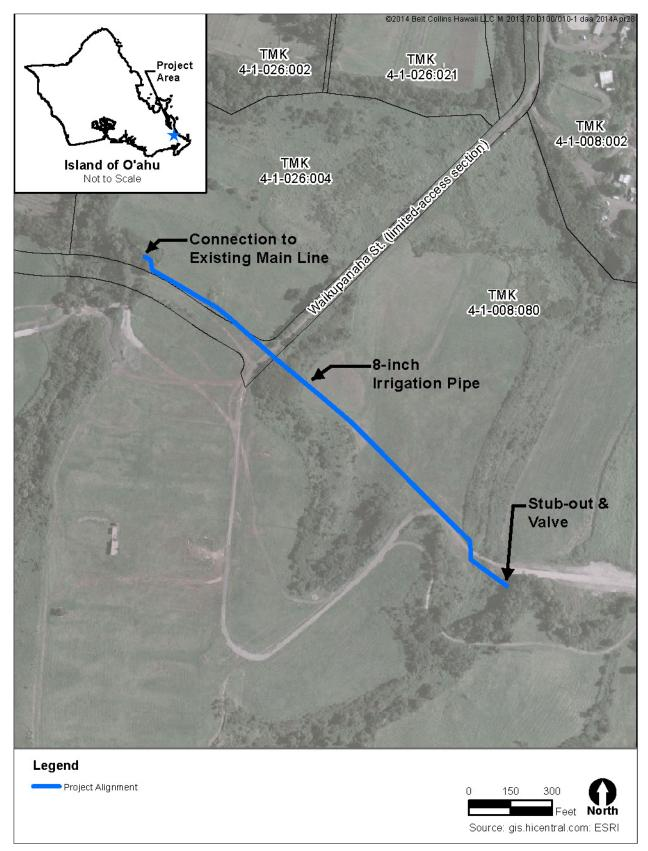


Figure 2-1. Site Plan

# 2.3 ALTERNATIVES CONSIDERED

- 2 A No Action Alternative and an Extended Line Alternative were reviewed to meet the purpose and
- 3 need of this infrastructure project. These alternatives are evaluated in the following sections.
- 4 2.3.1 NO ACTION ALTERNATIVE
- 5 Under the No Action Alternative, the existing Waimānalo Irrigation System would end at the
- 6 western end of the project. The No-Action Alternative would result in the following:
- Continued loss of water due to evaporation and seepage;
  - Maintenance cost due to having to clear debris from the ditch system; and
- Delivery of irrigation water, when available, to a site with little active agriculture.
- 10 2.3.2 ALTERNATIVE 1 EXTENDED LINE
- 11 As an alternative to the proposed action, an extended alignment was considered. This alternative
- would have been identical to the proposed action up to the eastern end of the proposed action, at
- which point it would have extended the 8-inch underground pipe approximately 1,000 linear feet
- 14 further east.

1

8

- 15 The Alternative 1 would result in the following:
- Ground disturbance from trenching an additional approximately 1,000 feet, increasing potential impacts from erosion and runoff;
- Potential impacts to historic sites, since the extended alignment runs parallel to a portion of
   the historic Kailua Ditch;
- Increased cost;
  - Minimal additional benefit to users in the Waimānalo Irrigation System; and
- Much the same environmental impacts as for the proposed action.

# THIS PAGE INTENTIONALLY LEFT BLANK

# 3 AFFECTED ENVIRONMENT

2 This chapter reviews the affected environment and identifies potential impacts and mitigating

3 measures.

1

**Table 3-1. Summary of Environmental Impacts** 

Environment/ Resource	Discussion and Determination
Land Use and Land Tenure	The proposed action is an irrigation system upgrade and will service existing agriculture lands.  No adverse impacts are anticipated.
Geology, Soils, and Topography	The proposed action will trench to install underground irrigation pipe. Best Management Practices (BMPs) will be employed during construction to control runoff, erosion, and dust.  No adverse impacts are anticipated.
Hydrology	There are no streams or water bodies located near the project site and the proposed action would not lead to an increase in water runoff. BMPs will be employed during construction to control runoff.  No adverse impacts are anticipated.
Archaeological and Cultural	The only archaeological features within the project area consists of evidence of the historic Kailua Ditch. The project continues the work of the Waimānalo Irrigation System (for which that Ditch was built), and does not deface or move any historic features.
	A cultural impact assessment has not identified any cultural sites or practices within the project area.
	No adverse impacts are anticipated.
Flora and Fauna	The survey conducted for the project area identified no sensitive flora or fauna resources. Several protected species may occasionally be found in the project area. Tree cutting restrictions and a pre-construction Hawaiian waterbird nest survey and avoidance, if present, will ensure that protected species are not impacted.
	No adverse impacts are anticipated.
Health and Safety	The proposed action does not pose any significant risk of generating health and safety impacts.
	No adverse impacts are anticipated.
Air Quality	Short-term air quality impacts would occur as part of construction activities. BMPs will be employed to minimize emissions from vehicles and dust during construction activities. After construction is complete, the project would not increase pollutant generating activities on the site.  No adverse impacts are anticipated.
N - :	
Noise	Short-term noise impacts would occur as part of construction activities. BMPs, including the use of mufflers, will be employed during construction to minimize these impacts. After construction is the complete, the project would not add to noise levels on the site.
	No adverse impacts are anticipated.

Environment/ Resource	Discussion and Determination
Circulation and Traffic	The impacts from construction traffic are expected to be minor and a traffic management plan will ensure no impacts to other users of the limited access dirt roads nearby. After construction is complete, traffic to the site would remain at current levels.
	No adverse impacts are anticipated.
Infrastructure	The proposed action would improve the existing irrigation system. Work will be coordinated with Board of Water Supply to ensure that any disruptions to the BWS system are avoided or minimized.
	No adverse impacts are anticipated.
Socioeconomic	The proposed action will increase reliability of water supply within the Waimānalo Irrigation System and will decrease water lost to seepage and evaporation. This will benefit farmers serviced by the irrigation system. The project will have a small short-term economic benefit from costs associated with construction activities.
D 11: C :	No adverse impacts are anticipated.
Public Services and Facilities	The proposed action would not affect the capacity of public services and facilities such as police and fire protection, emergency services, and parks.
	No adverse impacts are anticipated.
Visual and Aesthetic	The new underground irrigation pipe and accessory structures will not be visible from developed areas.
	No adverse impacts are anticipated.

# 3.1 LAND USE AND LAND TENURE

# 2 3.1.1 EXISTING CONDITIONS

- 3 **Regional Context:** The project is located in eastern Waimānalo Valley, approximately 0.6-miles
- 4 south of Kalaniana'ole Highway. The project site is located near the eastern terminus of the
- 5 Waimānalo Irrigation System and is surrounded by agricultural lands. The residential areas of
- 6 Waimānalo Town, Waimānalo Beach, and Waimānalo Village are located to the northwest, north,
- 7 and northeast of the project area, respectively. The project site is approximately one-mile from the
- 8 coastline and Waimānalo Bay. To the south lie the Koʻolau Mountains. See Figure 3-1 for residential
- 9 areas and some of the public facilities in the surrounding area, and Figure 3-2 for the major
- 10 landowners in Waimānalo.

These are not official names, but will be used consistently in this report. The U.S. Census identifies two Census Designated Places, Waimānalo and Waimānalo Beach. The latter includes both the Waimānalo Beach Lots subdivision and the Waimānalo Village area discussed above. The beach lots are fee-simple property. Nearly all the land to the south and east of that subdivision, to Makapu'u Point, is Department of Hawaiian Homelands (DHHL) property.



Figure 3-1. Project Location in Relation to Sections of Waimānalo

- 3 **Existing Use:** The project alignment crosses through agricultural lands and runs roughly adjacent to
- 4 the Waimānalo Irrigation System's existing ditch. The project alignment is within two State of
- 5 Hawai'i-owned (State-owned) parcels, Tax Map Key (TMK) 4-1-008:080 and TMK 4-1-026:004,
- 6 which are reserved for agricultural purposes and currently vacant. The State Department of
- 7 Agricultural (DOA) intends to lease a 53-acre portion of TMK 4-1-008:080. Wong Farm is currently
- 8 operating on the adjacent TMK 4-1-008:079 and will be relocated to the 53-acre portion of TMK 4-
- 9 1-008:080. The project crosses the Waikupanaha Street right-of-way (in TMK 4-1-008, no parcel
- number), which is in use as a limited-access, unpaved road.
- 11 There are two access points for the project area: through a secured gate on Waikupanaha Street off
- of Hīhīmanu Street; and off of Ahiki Street through the University of Hawai'i, College of Tropical
- 13 Agriculture and Human Resources' (CTAHR's) research station. Two secured gates separate the
- project area from public roads along that route.

1

Source: gis.hicentral.com: ESRI

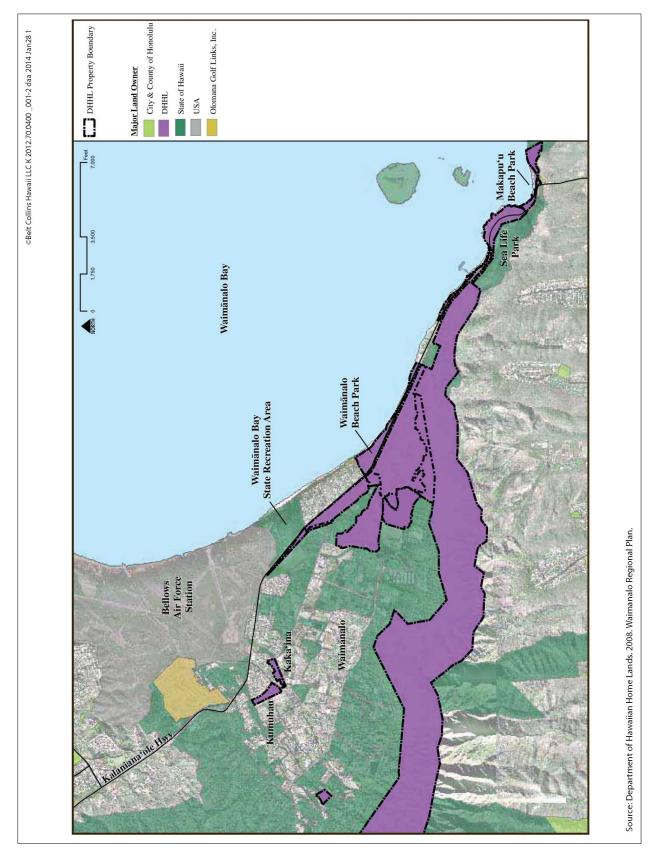


Figure 3-2. Land Ownership in Waimānalo

- 1 **Surrounding Land Use**: The project site is surrounded by agricultural lands. Just to the west of the
- 2 project site, CTAHR has a research station covering approximately 127 acres of agricultural lands.
- 3 The station includes a few support structures, including an office, laboratory, and storage
- 4 buildings.<sup>2</sup>
- 5 The lands to the north and east of the project area are owned by Department of Hawaiian
- 6 Homelands (DHHL). DHHL has planned a Waimānalo Homestead Village Center extending from the
- 7 Waimānalo Villages area.<sup>3</sup> The DHHL's Waimānalo Regional Plan proposes new commercial,
- 8 residential, public services, recreation and open space, and light industrial uses. DHHL plans to
- 9 construct 200 residential units on the 52-acre Wong Farm parcel (TMK 4-1-008:079), which is just
- to the east of the project area. This parcel was the eastern terminus of the Waimānalo Irrigation
- 11 System. With development of the parcel, water will be provided by the Board of Water Supply. The
- farmer on the current Wong Farm will be relocated to TMK 4-1-008:080, which will be served by
- the improved irrigation system.

#### 14 3.1.2 POTENTIAL IMPACTS AND MITIGATION MEASURES

- Land use and land tenure impacts are not anticipated. The proposed action is consistent with
- existing use of the site and will support ongoing agricultural activities in the area. DOA has an
- agreement in place to lease a 53-acre portion of TMK 4-1-008:080 for agricultural uses. The area is
- 18 currently vacant; while use will intensify with the return of agricultural activities to this parcel, this
- 19 change follows from an interagency agreement between DHHL and DOA, not the proposed action.
- 20 Short-term traffic impacts along the private, one-lane roads that provide access to the site would be
- 21 mitigated through coordination with other roadway users to ensure minimal disruption. After
- 22 construction is complete, activities associated with the new irrigation pipe would be limited to
- periodic maintenance. However, the upgraded portion should require less maintenance than the
- 24 existing system, which will result in a reduction in access to the project area for maintenance
- 25 purposes.

# 26 3.2 GEOLOGY, SOILS, AND TOPOGRAPHY

#### 27 3.2.1 EXISTING CONDITIONS

- The project alignment is located in the eastern part of Waimānalo Valley near the foothills of the
- 29 Koʻolau Mountain *pali* (cliffs). Waimānalo Valley is the remnant of the Koʻolau shield volcano that
- has been deeply eroded in the approximately 2 million years since eruptions ceased. Two million
- 31 years ago, Koʻolau volcano formed a caldera approximately eight miles long and four miles wide
- 32 that extended from Kāne'ohe to Waimānalo. 4 Waimānalo Valley is bounded by the Ko'olau
- 33 Mountains to the south, Aniani Nui Ridge and Keolu Hills to west, and Waimānalo Bay to the north
- 34 and east.

<sup>&</sup>lt;sup>2</sup> City and County of Honolulu, Board of Water Supply. September 2012. *Koʻolau Poko Watershed Management Plan*. Prepared by Townscape, Inc.

<sup>&</sup>lt;sup>3</sup> State of Hawai'i, Department of Hawaiian Homelands. 2008. Waimānalo Regional Plan.

<sup>&</sup>lt;sup>4</sup> City and County of Honolulu, Board of Water Supply. September 2012. *Ko'olau Poko Watershed Management Plan*. Prepared by Townscape, Inc.

- 1 The project alignment is relatively flat. Over the alignment's length, the elevation ranges from 127
- 2 feet above mean sea level (msl) at the western end to 105 feet above msl at the eastern end.
- 3 As seen in Figure 3-3, the project alignment crosses five different soil classifications. The U.S.
- 4 Department of Agriculture Soil Conservation Service's "Soil Survey of the Islands of Kauai, Oahu,
- Maui, Molokai, and Lanai, State of Hawaii," dated August 1972, <sup>5</sup> classifies the soil in the project area as:
  - Hale'iwa Silty Clay, 2-6% slopes This soil is well-drained and has a slight erosion hazard. The soil has historically been used for sugarcane and pineapple.
  - Ka'ena Clay 6-12% slopes This soil is poorly-drained and has slight to moderate erosion hazard. The soil has historically been used for sugarcane and pasture.
  - Kawaihapai Stony Clay 2-6% This soil is well-drained, has a slight erosion hazard, and has enough stones to hinder cultivation activities. The soil has historical been used for sugarcane, pasture, and other crops.
  - Pohakupu Silty Loam 0-8% slopes and 8-15% slopes The Pohakupu series are well-drained soils that have historical been used for sugarcane, pineapple, pasture, and other crops. With 0-8% slopes the soil has a slight erosion hazard, with 8-15% slopes the erosion hazard increases to slight to moderate.
- 18 The Agricultural Lands of Importance to the State of Hawai'i (ALISH) map indicates that the project
- 19 alignment crosses through areas classified as Prime Agricultural Land and Other Important
- 20 Agricultural Land. See Figure 3-4. The ALISH maps were created in 1976 and assessed soil, existing
- 21 land use, zoned land use, and land tenure factors to classify lands. Prime Agricultural Land is land
- 22 best suited for agricultural activities. Other Important Agricultural Land is land that is important for
- agricultural activities, but has some negative attributes, such as seasonal wetness or erosive soils.
- 24 3.2.1 POTENTIAL IMPACTS AND MITIGATION MEASURES
- 25 Installation of the irrigation pipe in the five different soils types described above is not expected to
- be a problem. The pipe will be installed to a depth of approximately 4 feet (requiring trenching to a
- depth of 5 feet). The evacuated soil will be stockpiled and re-used, as much as possible, to fill the
- 28 trenched area. The relatively flat topography minimizes runoff and erosion potential. Best
- 29 Management Practices (BMPs), in accordance with current City and County of Honolulu (City)
- 30 standards, will be implemented during construction to control soil erosion, surface runoff, and
- 31 dust from the proposed action. If appropriate, disturbed areas will be revegetated.
- 32 By providing an improved irrigation system, the proposed action will enhance the viability of
- agricultural activities on land designated as Prime Agricultural Land and Other Important
- 34 Agricultural Land.

7

8

9

10

11 12

13

14 15

U.S. Department of Agriculture, Soil Conservation Service. 1972. Soil Survey of the Islands of Kauai, Oahu, Maui, Molokai, and Lanai.

<sup>6</sup> State of Hawai'i, Department of Agriculture. 1977. Agricultural Lands of Importance to the State of Hawai'i.

<sup>7</sup> City and County of Honolulu. 1999. Rules Relating to Soil Erosion Standards and Guidelines.

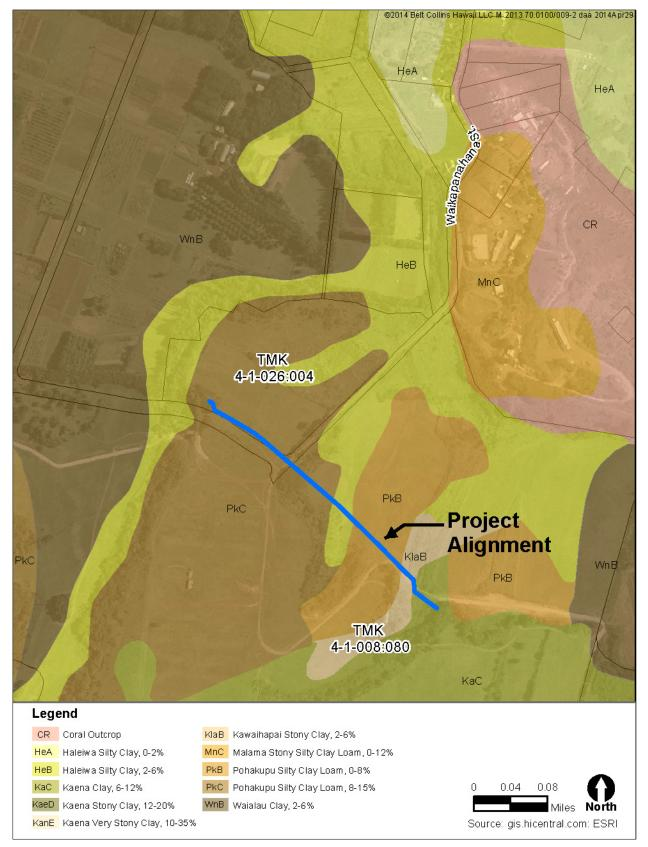


Figure 3-3. Soils

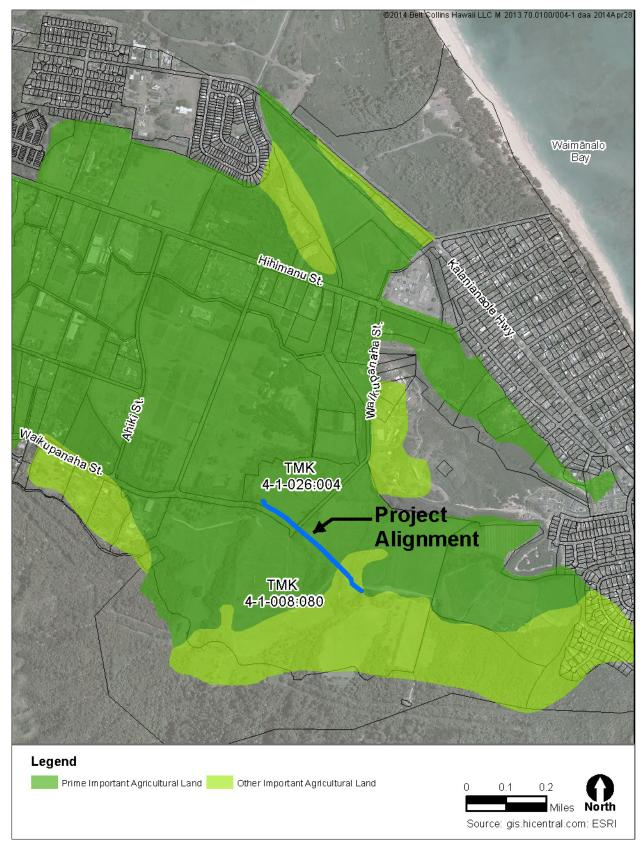


Figure 3-4. Agricultural Lands of Importance to the State of Hawaiʻi

# 1 3.3 HYDROLOGY

## 2 3.3.1 WATER RESOURCES

- 3 The annual average rainfall in the project area is about 45 inches.8 Consistent with general weather
- 4 patterns on O'ahu, heavier rainfall months are November through March, and the lowest rainfall
- 5 months are June and July.9

#### 6 3.3.2 GROUND WATER

- 7 According to the Hawai'i Water Resource Protection Plan, the site is located in the Waimānalo
- 8 hydrological unit of the Windward Aguifer Sector Area. The Waimānalo hydrological unit is
- 9 predominately high-level ground water sources. 10
- 10 The underground injection control (UIC) line was established by the State Department of Health
- 11 (DOH) as a boundary between potable and non-potable ground water sources. In general, areas
- upland of the UIC line are considered potable ground water sources and are subject to
- 13 Environmental Protection Agency (EPA) water quality standards under the Clean Water Act. The
- areas below the UIC line are subject to EPA saltwater quality standards under the Clean Water Act.
- 15 The site is located upland of the UIC line.<sup>11</sup>

#### 16 3.3.3 SURFACE WATER

- 17 The project does not cross any streams or natural waterbodies. Inaole Stream is approximately 200
- 18 feet west of the western end of the project alignment. Inaole Stream is an intermittent stream 12 and
- was assessed as having a rating of three out of 10 for biological resource conditions.<sup>13</sup>
- 20 The National Wetland Inventory (NWI) map shows two excavated ponds along the project
- 21 alignment. The two ponds match the location of two reservoirs that were in existence when the
- 22 project area was used for dairy operations. After the dairy operations ceased in 2001, the reservoirs
- 23 were drained and filled. As part of the Biological Resource Assessment conducted for the proposed
- action (included in its entirety in Appendix C), the former reservoir locations were surveyed. No
- evidence of wetlands or aquatic features was found. Survey-grade topographic maps for the project
- area show no depression at the site on the former reservoirs. The ecological consultation examined
- 27 the site of the former ponds, and conducted analyses of the soil. The samples were found not to be
- 28 hydric, i.e., not wetlands. A request for determination of wetland status was submitted to the United
- 29 States Army Corps of Engineers in December 2014. The response, identifying the former ponds as
- 30 not waters of the United States, is included in this document as Appendix E.

#### 31 See Figure 3-5 for a map of streams and NWI sites.

National Oceanic and Atmospheric Administration/National Weather Service. 2013. "Hydrology in Hawai'i". Available at: http://www.prh.noaa.gov/hnl/hydro/pages/aug13sum.php

<sup>&</sup>lt;sup>9</sup> Juvik, Sonia P. and Juvik, James O. 1998. Atlas of Hawaii.

State of Hawai'i, Department of Land and Natural Resources, Commission on Water Resource Management. June 2008. *Hawai'i Water Plan: Water Resource Protection Plan.* 

<sup>11</sup> State of Hawai'i, Department of Health. July 6, 1984. Underground Injection Control Program Quadrangle Maps.

Department of Land and Natural Resources, Division of Aquatic Resources. 2004. *DAR Streams shapefile*. Available as of November 18, 2013 at http://planning.hawaii.gov/gis/

<sup>13</sup> City and County of Honolulu, Board of Water Supply. 2012. Ko'olau Poko Watershed Management Plan. P. 2-38

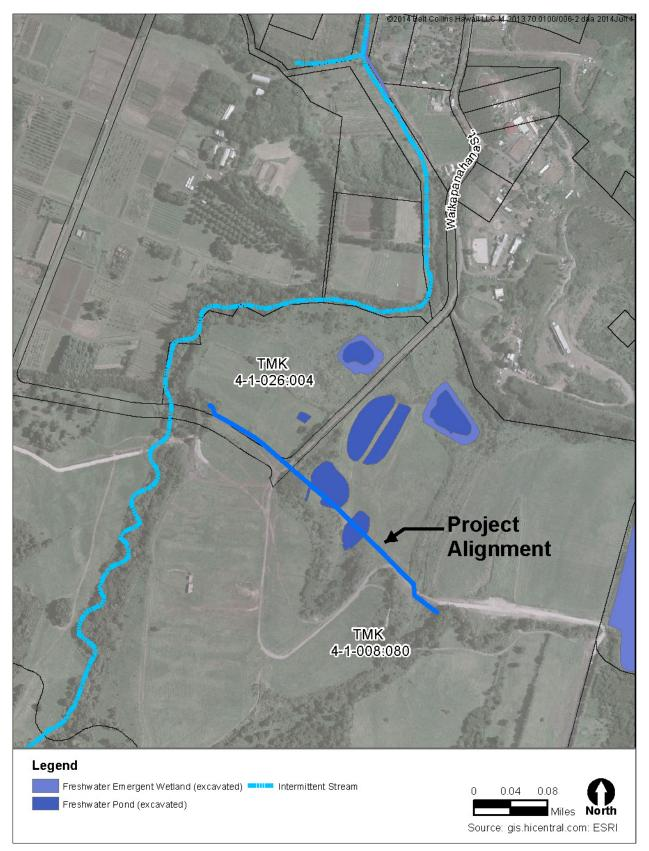


Figure 3-5. Streams and National Wetland Inventory Sites

#### 1 3.3.4 POTENTIAL IMPACT AND MITIGATION MEASURES

- 2 Due to the shallow depth of the pipe installation, the project is not anticipated to encounter
- 3 groundwater. Due to the absence of surface water sources near the project area, it is not anticipated
- 4 that the proposed work would lead to any discharges into waters of the U.S. or waters of the State.
- 5 As described in Section 3.2.1, BMPs will be implemented during construction to control surface
- 6 runoff and soil erosion. After construction is complete, no adverse impacts to water resources are
- 7 anticipated.

# 8 3.4 ARCHAEOLOGICAL AND CULTURAL RESOURCES

#### 9 3.4.1 ARCHAEOLOGICAL RESOURCES

- An archaeological inventory survey report was prepared by Scientific Consultant Services, Inc. for
- the project site. The report is based on field surveys conducted during February and March 2014
- and a review of relevant documents and databases. Four stratigraphic trenches were dug to learn
- whether finds of archaeological interest predating the Historic period were likely. The report is
- included as Appendix A.
- 15 The project crosses five exposures of the Kailua Ditch, a part of the Waimānalo Irrigation System
- that once brought water from Kailua to the plantation cane fields. These exposures were identified
- as part of a known Plantation Era site (50-80-15-4042). While the exposures are significant as
- evidence of Plantation Era activities and for information content gathered in the course of the
- survey, no further study is recommended. The trenches uncovered items (e.g., nails, PVC pipe) that
- were of recent provenance.

#### 21 3.4.2 CULTURAL RESOURCES

- 22 A Cultural Impact Assessment (CIA) was prepared by Scientific Consultant Services, Inc. for the
- 23 project site. The CIA is based on ethnographic research and a review of relevant cultural literature
- 24 research. The CIA was conducted in accordance with State Environmental Council *Guidelines for*
- 25 Assessing Cultural Impacts. 14 The report is included as Appendix B.
- The land surrounding the project has been in agricultural use for decades, and no cultural resources
- 27 or remains have been found. While the surrounding residential areas include a vibrant Native
- Hawaiian community, no traditional cultural uses of the project site have been identified.

#### 29 3.4.3 POTENTIAL IMPACTS AND MITIGATION MEASURES

- The consultant found no evidence that the project site contained a culturally important resource or
- 31 that cultural practices exist in the area that could be affected by the project. While the Kailua Ditch
- 32 component of the Waimānalo Irrigation system is archaeologically significant, no further study is
- warranted of the remnants along the project site.

State of Hawai'i. 1997. Guidelines for Assessing Cultural Impacts. Adopted by the Environmental Council, November 11, 1997.

## 3.5 FLORA AND FAUNA

- 2 This section summarizes the natural resources survey prepared by AECOS, Inc. (AECOS) for the
- 3 project site. The report is based on field surveys conducted during April 2014 and a review of
- 4 relevant documents and databases. The report is included in Appendix C.
- 5 3.5.1 FLORA

- 6 The report notes 39 plant species within the project site, only two of these species, kīpūkai
- 7 (Heliotropium curraassavicum) and naupaka kahakai (Scaevola taccada), are indigenous to Hawai'i.
- 8 These two are common plant species. A complete list of plants is included in the natural resources
- 9 survey report (Appendix C). No State or federally-listed threatened, endangered, or candidate plant
- species, or rare native Hawaiian plant species were observed on the project site.
- 11 The project site is dominated by non-native species, with vegetation on the site comprised of
- 12 grassland (pasture land) and a narrow, winding area of forest/scrub that follows the old irrigation
- ditch. Grassland is covered by a mixture of grasses and other herbaceous plants. The forest/scrub
- 14 area is mostly covered by koa haole (Leucaena leucocephala), with some Java plum (Syzgium
- cuminii) and fiddlewood (Citharexylum) trees.
- 16 3.5.2 FAUNA
- 17 **Avifauna:** During surveys conducted at 5 different locations and incidental sightings, 10 bird
- species were observed or heard in the project area. No State or federally-listed threatened,
- 19 endangered, or candidate bird species were observed. All avian species observed are non-native,
- with the exception of the Pacific golden plover or *kōlea* (*Pluvialis fulva*), a migratory bird that
- 21 winters in Hawai'i. Birds protected under the Migratory Bird Treaty Act (MBTA) of 1918 that were
- observed include the Pacific golden plover, Northern cardinal (Cardinalis cardinalis), and House
- 23 finch (Carpodactus mexicanus). The report notes that the native and endangered Hawaiian hoary
- bat or ope'ape'a (Lasiurus cinereus semotus) may occasionally occur in the project area, although it
- 25 was not observed during the study.
- In addition to the species discussed above, the United States Fish and Wildlife Service (USFWS)
- 27 noted that the following federally-protected species may occur in the vicinity of the project: the
- 28 endangered Hawaiian coot (Fulica alai), the endangered Hawaiian common moorhen (Gallinula
- 29 chloropus sandvicensis), the endangered Hawaiian stilt (Himantopus mexicanus knudseni), and the
- 30 wedge-tailed shearwater (*Puffinus pacificus*). The last is protected under the MBTA.<sup>15</sup>
- 31 **Land Mammals.** The only land mammal observed during the survey was the small Asian mongoose
- 32 (Herpestes), a non-native and non-protected species.
- 33 **Invertebrates.** The survey did not observe any protected invertebrate species. Scarlet skimmer
- dragonflies (*Crocothemis servilla*), an alien species, were observed in abundance.

United States Fish and Wildlife Service. July 1, 2014. "Technical assistance regarding preparation of a draft environmental assessment to address the Department of Agriculture's proposed Waimānalo Irrigation System project, Oʻahu". Letter included in Appendix D of this EA.

#### 1 3.5.3 PROBABLE IMPACTS AND MITIGATION MEASURES

- While the plant and wildlife habitats on the project site have been highly modified by humans and
- 3 are now largely occupied by alien flora and fauna, several species of concern exist in the area. No
- 4 State or federally-listed threatened, endangered, or candidate plant or animal species were
- 5 observed on the project site. The species of concern are: the endangered Hawaiian coot, the
- 6 endangered Hawaiian common moorhen, the endangered Hawaiian stilt, and the endangered
- 7 Hawaiian hoary bat.

10

11

12

13

14

15

16

- 8 The proposed action will include the following management measures to address potential impacts
- 9 to the species of concern:
  - **Tree cutting restriction:** Woody plants greater than 15 feet tall will not be removed or trimmed during the bat birthing and pup rearing season (June 1 through September 15).
  - Hawaiian waterbird nest survey and avoidance: Immediately prior to construction, a
    biologist will conduct a survey of the project site, including any staging area, to identify any
    Hawaiian coot, Hawaiian common moorhen, or Hawaiian stilt nests that may be present. If a
    nest is present, a 100-foot buffer will be established and maintained until the chicks have
    fledged.
- 17 An additional concern of the USFWS involved nighttime lighting and Hawaiian seabirds, particularly
- the wedge-tailed shearwater. The proposed action will not involve the installation of any
- 19 permanent lighting. Nor will nighttime construction occur that would require the use of lights.
- 20 Based on natural resource surveys and management measures, any flora and fauna impacts from
- 21 the proposed action are anticipated to be minor and the project should not result in any taking of
- 22 protected species.
- 23 3.6 HEALTH AND SAFETY
- 24 3.6.1 FLOOD HAZARD
- 25 The natural characteristics of Ko'olaupoko, which include relatively low infiltration capacity of soils
- due to saturation from frequent rainfall, make the area susceptible to flood hazards. Waimānalo
- experienced more than ten flood events between 1941 and 1983. 16
- 28 The Flood Insurance Rate Maps (FIRM) prepared by the Federal Emergency Management Agency
- do not show any floodways crossing the project site. <sup>17</sup> The FIRMs indicate that the project runs
- 30 from an area where flood hazards are minimal (X) to one where flood hazards are undetermined
- 31 (D). See Figure 3-6.

<sup>16</sup> City and County of Honolulu, Board of Water Supply. September 2012. Koʻolau Poko Watershed Management Plan.

<sup>&</sup>lt;sup>17</sup> Federal Emergency Management Agency. 2011. *Flood Hazard Areas shapefile and metadata*. Obtained from <a href="http://planning.hawaii.gov/gis/download-gis-data/">http://planning.hawaii.gov/gis/download-gis-data/</a>

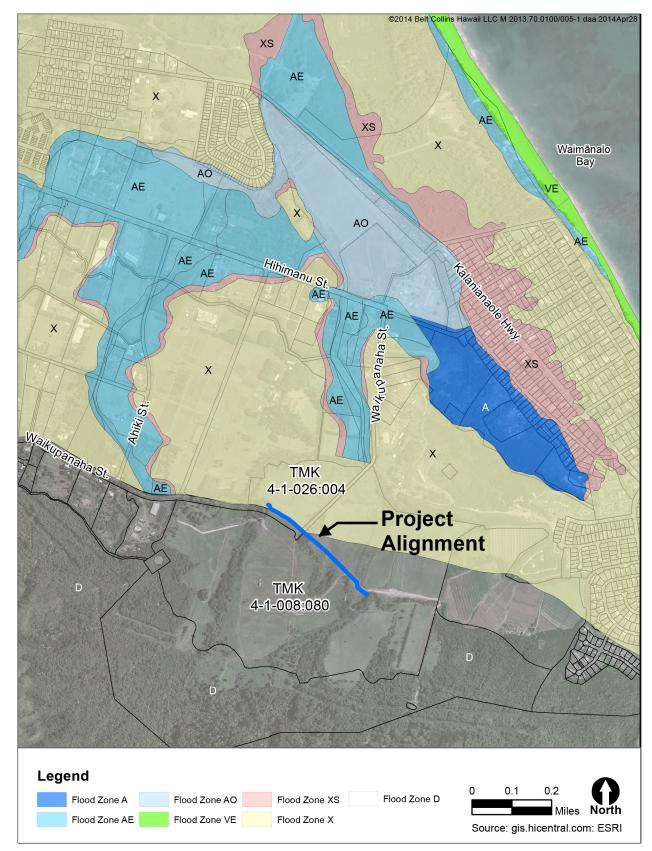


Figure 3-6. Flood Insurance Rate Map

#### 1 3.6.2 TSUNAMI EVACUATION ZONE

- 2 The Tsunami Evacuation Zone Maps were prepared by the City's Department of Emergency
- 3 Management and other agencies in 2010. The maps were based upon updated scientific techniques
- 4 and technology that were not available when the previous maps were prepared. The project is
- 5 located nearly 0.5 miles inland from the tsunami evacuation zone.

#### 6 3.6.3 EARTHQUAKE

- 7 Most earthquakes in Hawai'i are directly linked to volcanic activities and the islands' volcanic
- 8 structure. The movement of magma from active volcanoes on the island of Hawai'i causes many
- 9 small earthquakes every year. Larger tectonic quakes are caused by structural weakness at the
- volcano's base or movement deep within the earth's crust. 18
- In 2006, the State experienced the strongest recorded earthquake in 23 years. The 6.7-magnitude
- 12 earthquake from west of the island of Hawai'i caused island-wide blackouts on Oahu and Maui. On
- 13 O'ahu, the earthquake caused automatic switches and operators to shut down the Kahe and Waiau
- 14 power plants to protect the equipment.<sup>19</sup>

#### 15 3.6.4 HURRICANE

- 16 Hurricane season in Hawai'i begins in July and lasts through November. Hurricanes in the Central
- 17 Pacific generally originate in the areas off the coasts of southern Mexico and Central America. Few
- 18 of these hurricanes make it near the Hawaiian Islands region, as most die off as they move
- 19 northeasterly over cooler waters and less favorable atmospheric conditions. In the past 50 years,
- three hurricanes have made landfall in Hawai'i, all on the island of Kaua'i. Hurricane Iniki in 1992
- 21 was the most destructive of these storms, the Category 4 hurricane (recorded wind speeds of 145
- 22 mph) directly hit Kaua'i causing 6 deaths and \$2.2 billion in damages. Other hurricanes and tropical
- 23 storms have caused damage through flooding, high winds, and high waves.<sup>20</sup>

#### 24 3.6.5 PROBABLE IMPACTS AND MITIGATION MEASURES

- 25 Flooding is expected to have minimal or no adverse impact due to the project area's location away
- 26 from flood hazard areas. Similarly, the project location is well outside the tsunami evacuation zone.
- 27 Due to its underground construction, the irrigation pipe should have minimal risk from
- 28 earthquakes. The underground location should also limit any possible damages from extreme
- 29 weather. In the event the irrigation line is broken or damaged, multiple valves will be available to
- 30 shut off the system.

<sup>&</sup>lt;sup>18</sup> U.S. Geological Survey. No date. *Earthquake Hazards*. Obtained from <a href="http://pubs.usgs.gov/gip/hazards/earthquakes.html">http://pubs.usgs.gov/gip/hazards/earthquakes.html</a>.

<sup>&</sup>lt;sup>19</sup> Hawaiian Electric Company. December 28, 2006. *Investigation of 2006 Oahu Island-Wide Power Outage, PUC Docket Number 2006-0431.* 

<sup>&</sup>lt;sup>20</sup> City and County of Honolulu, Department of Emergency Management. No date. *Hurricanes in Hawaii*. Available at http://www1.honolulu.gov/dem/hurr1.htm as of November 6, 2013.

# 1 3.7 AIR QUALITY

# 2 3.7.1 EXISTING CONDITIONS

- 3 The Clean Air Branch of the DOH, as part of its statewide pollution control responsibilities,
- 4 monitors ambient levels of Carbon Monoxide (CO), Sulfur Dioxide (SO<sub>2</sub>), and Particulate Matter
- 5 (PM10 and 2.5). The nearest monitoring station to the project site is located approximately 10
- 6 miles away in Honolulu where from 2007 to 2011 readings did not exceed Federal and State
- 7 standards for CO, SO<sub>2</sub>, PM10, and PM 2.5.<sup>21</sup>
- 8 At a local level, air quality at the project site should be limited to dust generated from agricultural
- 9 activities and emissions from motor vehicles that occasionally pass through the site.

# 10 3.7.2 PROBABLE IMPACTS AND MITIGATION MEASURES

- During construction, an increase in emissions would occur as a result of construction vehicles and
- equipment accessing and working on the site. Short-term impact associated with installation of the
- underground irrigation pipe would include dust created by the excavation, stockpiling, and hauling
- of soil. BMPs will be employed during construction to minimize air quality impacts. These measures
- 15 would likely include periodically wetting down of excavated material and unpaved construction
- areas, use of dust screens, and managing the amount of areas uncovered.
- 17 No adverse air quality impacts are anticipated from the proposed action after construction.

# 18 3.8 NOISE

- 19 3.8.1 EXISTING CONDITIONS
- 20 The project parcels are currently vacant, so ambient noise at the project site is limited. Noise can
- 21 occasionally be heard from farm or maintenance vehicles, and natural sounds from wildlife and
- 22 weather. Faint sounds would be audible from CTAHR and other nearby farming operations. The
- 23 nearest noise-sensitive receptors to the project site are residences located approximately 0.5 miles
- 24 away on Lupe Street.

# 25 3.8.2 PROBABLE IMPACTS AND MITIGATION MEASURES

- 26 During construction, short-term, temporary noise is expected to occur. Some of the noisy
- 27 equipment that may be used includes backhoes, compaction equipment, flatbed trucks, and diesel
- 28 power generators. Noise suppressant devices, such as mufflers, would to be used to help reduce
- 29 objectionable noise levels. Construction activities would comply with the State DOH, Chapter 11-46,
- 30 Community Noise Control regulations. Compliance with these regulations would be part of the
- 31 project's construction contract and responsibility of the selected contractor.
- No adverse noise impacts are anticipated from the proposed action.

<sup>&</sup>lt;sup>21</sup> State of Hawai'i, Department of Health. 2012. *Annual Summary 2011 Air Quality*.

# 3.9 CIRCULATION AND TRAFFIC

# 2 3.9.1 EXISTING CONDITIONS

- 3 The two-lane Kalaniana'ole Highway enters Waimānalo from both and east and west. It is the only
- 4 road access to the ahupua'a. From Kalaniana'ole Highway, Hīhīmanu Street connects to the two
- 5 access points for the project area: through a secured gate on Waikupanaha Street; and off of Ahiki
- 6 Street through the University of Hawai'i, CTAHR's research station and through two secured gates.
- 7 Traffic within the gated roadways is limited to those accessing the agricultural lands in the
- 8 immediate vicinity.

1

# 9 3.9.2 PROBABLE IMPACTS AND MITIGATION MEASURES

- 10 The proposed action is expected to generate minimal short-term impacts during construction
- associated with vehicles traveling to and from the project site. Access to the site will likely occur via
- 12 Waikupanaha Street, in order to avoid CTAHR. Before construction activities begin, DOA will
- coordinate access with CTAHR and farmers who use the limited-access roads in order to ensure
- that any impacts are minor. After construction is complete, activities associated with the new
- irrigation pipe would be limited to periodic maintenance.

# 16 3.10 INFRASTRUCTURE

- 17 3.10.1 SEWER, WATER, AND IRRIGATION
- 18 The project site does not have a wastewater system. There are no known wastewater pipes or toilet
- 19 facilities within the site.
- The project alignment crosses a Board of Water Supply (BWS) water transmission line that
- 21 connects the Waimānalo Well III production facility with the Waimānalo treated water distribution
- 22 system. The project site does not have a connection for drinking water.
- The project is located at the eastern end of the Waimānalo Irrigation System. The system collects
- 24 water from Maunawili Stream, Ainoni Stream, and Makawao Stream within the Maunawili
- 25 Watershed, transports it via a tunnel under Aniani Nui Ridge, and then distributes the water to over
- 26 160 farmers in Waimānalo.<sup>22</sup> Within the project area, the main irrigation system consists of a
- 27 section of unpressurized pipe and a section of open ditch. The system is described in greater detail
- in Section 1.1.2. A map of the system is provided in Figure 1.2.
- 29 3.10.2 SOLID WASTE
- 30 During construction, workers will use portable toilets. The project will not bring any population to
- 31 the project site, and will not create any new solid waste demand.
- 32 3.10.3 ELECTRICITY, TELEPHONE, AND CABLE
- While electric, telephone and cable lines extend to the urban areas north and east of the project site,
- the site and the terminus of the line after improvements do not have service.

<sup>&</sup>lt;sup>22</sup> State of Hawai'i. 2004. *Agriculture Water Use and Development Plan*.

- 1 3.10.4 FUEL AND GAS LINES
- 2 No fuel or gas lines serve the project site and the fields at the terminus of the improved irrigation
- 3 line
- 4 3.10.5 DRAINAGE
- 5 Storm water runoff follows the natural contours of the region. The developed drainage system on
- 6 the project site is limited to culverts that cross under the unnamed dirt road. The historical ditch
- 7 system can direct upland runoff onto agricultural lands during times of heavy rain. Due to the heavy
- 8 vegetation found throughout the parcels where the project is located (see more detail in Section
- 9 3.5.1), most rain is absorbed by the ground in the lower slopes and flat areas.

# 10 3.10.6 PROBABLE IMPACTS AND MITIGATION MEASURES

- 11 The proposed action does not involve the construction of a drinking water or sewer system.
- 12 Drinking water and wastewater needs during construction would be handled by the contractor and
- would likely involve the provision of bottled water and portable toilets. The project will be
- coordinated with BWS to minimize any impacts to the BWS transmission line. The proposed action
- will not modify any developed drainage structures. BMPs will be implemented during construction
- to control surface runoff and soil erosion. After construction is complete, the proposed action will
- 17 not increase and modify storm water runoff on the project site.
- 18 No impact on electric, telephone, cable, fuel or gas transmission lines is anticipated.

# 19 3.11 SOCIO-ECONOMIC SETTING

- 20 3.11.1 EXISTING AND ANTICIPATED CONDITIONS
- 21 Waimānalo is a rural area within the Koʻolau Poko Sustainable Community Plan area. That area is
- 22 identified by the City as an "urban-fringe" area in which little further growth in housing or
- population is anticipated in the next few decades.<sup>23</sup>
- Waimānalo extends from the Koʻolau mountains to the ocean. The area can be identified as a
- Neighborhood Board Area (No. 32) or as Zip Code Tabulation Area (ZCTA) 96795. In 2000, the
- Neighborhood Board Area resident population was 11,234. By 2010, the population had declined to
- 27 11,141.24 Recent resident population characteristics are available for the Waimānalo ZCTA from the
- American Community Survey (ACS) for the years 2008 through 2012, as shown in Table 3-2 and
- Table 3-3. The Waimānalo population is young, in contrast to the island median. Native Hawaiians
- 30 and Pacific Islanders account for most of the population. Mixed-race identifications are more
- 31 common than for the island as a whole.

<sup>&</sup>lt;sup>23</sup> City and County of Honolulu, *General Plan.* Last amended 2002. Available as of 7/21/14 at <a href="http://www.honoluludpp.org/Portals/0/pdfs/planning/generalplan/GPReport.pdf">http://www.honoluludpp.org/Portals/0/pdfs/planning/generalplan/GPReport.pdf</a>.

State of Hawai'i, Department of Business, Economic Development and Tourism. *2012 State of Hawai'i Data Book*, Table 1.15. Available at <a href="http://dbedt.hawaii.gov/economic/databook/db2012/">http://dbedt.hawaii.gov/economic/databook/db2012/</a> as of July 21, 2014. This historical comparison is used for lack of evidence that ZCTA boundaries did not change from 2000 to 2010.

# Table 3-2. Demographic Characteristics, Waimānalo and City and County of Honolulu

	City and County of Honolulu	96795
Total population	955,215	10,037
Median Age	37.7	32.9
Race (alone or in combination)		
White	37.3%	44.3%
Black or African American	3.6%	2.5%
American Indian and Alaska Native	2.1%	2.3%
Asian	61.6%	50.2%
Native Hawaiian and Other Pacific Islander	23.6%	71.5%
Some other race	2.3%	2.7%
Average Number of Race Identifications/Person	1.31	1.73
Households	308,490	2,448
Average Household Size		
	2.98	3.97
Owner-occupied	56.4%	66.4%
Renter-occupied	43.6%	33.6%

2

1

- 5 Waimānalo has a higher unemployment rate than the County as a whole, and a lower median
- 6 household income. The distribution of resident workers by industry is similar to the island-wide
- 7 distribution. While Waimānalo has extensive farm land, the share of the population actually
- 8 involved with agriculture is small. In 2012, some 96 business establishments were based in
- 9 Waimānalo, but only five were in agriculture. Some 1,132 persons worked for establishments in
- 10 Waimānalo, of which 25 or fewer were in agriculture.<sup>25</sup>
- 11 The ACS data show that the percentage of the population in poverty in Waimānalo is higher than
- island-wide. Children in the area are more likely to be living in poverty than children in other areas.
- 13 On the other hand, the incidence of poverty among the elderly is low.

SOURCE: U.S. Census, American Community Survey, 2008-2012, available via American FactFinder (http://factfinder2.census.gov/faces/nav/jsf/pages/index.xhtml).

U.S. Census. *ZIP Code Business Patterns*, 2012, for 96795. Available at <a href="http://censtats.census.gov/cgi-bin/zbpnaic/zbpsect.pl">http://censtats.census.gov/cgi-bin/zbpnaic/zbpsect.pl</a> as of July 21, 2014. This source may undercount the number of persons actually employed in the area, since workers for firms with multiple sites are typically counted at the firm's headquarters.

2

	City and County of Honolulu	Waimānalo 96795
Employment Status		
Population 16 years and over	768,597	7,663
Civilian labor force	475,089	4,731
Percent Unemployed	5.8%	8.9%
Average commute time (minutes)	27.0	33.3
Industry of civilan workers		
Agriculture, forestry, fishing and hunting, and mining	0.7%	2.1%
Construction	7.0%	9.7%
Manufacturing	3.5%	3.7%
Wholesale trade	2.5%	2.6%
Retail trade	11.4%	11.3%
Transportation and warehousing, and utilities	5.9%	6.5%
Information	1.8%	0.8%
Finance and insurance, and real estate and rental and leasing	6.9%	5.0%
Professional, scientific, and management, and administrative and waste management	10.2%	9.2%
Educational services, and health care and social assistance	21.6%	22.4%
Arts, entertainment, and recreation, and accommodation and food services	14.2%	13.5%
Other services, except public administration	4.4%	5.1%
Public administration	9.8%	8.3%
Median Household Income	\$72,292	\$56,441
Persons below the Poverty Threshold		
Share of all persons	9.6%	12.7%
Share of persons under 18	12.7%	17.0%
Share of persons 65 or older	7.2%	2.5%

SOURCE: U.S. Census, American Community Survey, 2008-2012. Available via American FactFinder (http://factfinder2.census.gov/faces/nav/jsf/pages/index.xhtml).

# 5 3.11.2 PROBABLE IMPACTS AND MITIGATION MEASURES

- 6 The project will support agriculture in Waimānalo. No further social impact is anticipated. No
- 7 mitigation is necessary.
- 8 Construction will support a few jobs, for less than a year's time. Operation of the new irrigation
- 9 system will deliver more water and will deliver it closer to active farming than under No Action
- 10 conditions, and so will support farming as an economic activity.

# 1 3.12 PUBLIC SERVICES AND FACILITIES

# 2 3.12.1 POLICE, FIRE, AND EMERGENCY SERVICES

- 3 The Honolulu Police Department's Patrol District No.4 provides police services to the Windward
- 4 Coast from Waimānalo to Kahuku. The district is divided into Sector 1 (Waimānalo), Sector 2
- 5 (Kailua), Sector 3 (Kāne'ohe, Kahalu'u), and Sector 4 (Ka'a'awa, Kuhuku, Kawela Bay). The district
- 6 station is Kāne'ohe and the nearest sub-station to the project site is located in Kailua.<sup>26</sup> DLNR
- 7 Division of Conservation and Resource Enforcement provides police services within Conservation
- 8 districts, which includes the areas approximately 0.5-miles inland from the project.<sup>27</sup>
- 9 Fire service to the project area is provided by Honolulu Fire Department (HFD). The HFD Battalion
- 10 No. 3 serves the Windward Coast from Waimānalo to Kahuku. The nearest fire station to the project
- site is Waimānalo Fire Station No. 27 on Kalaniana'ole Highway. 28
- 12 The City Department of Emergency Services provides ambulance services throughout O'ahu
- through its Emergency Medical Services Division (EMS). The project site is within the EMS
- 14 Waimānalo Emergency Services Response Area. HFD also co-responds with first responder
- 15 emergency services.<sup>29</sup>

#### 16 3.12.2 EDUCATION

- 17 Waimānalo Elementary and Intermediate School, located on Kalaniana'ole Highway, is north of the
- project site. Pope Elementary School is in Waimānalo Beach, to the east. Both are about a mile from
- 19 the site. A Kamehameha Schools preschool is located on Ilauhole Street, near Pope Elementary.

# 20 3.12.3 PARKS AND RECREATION AREAS

- 21 The nearest park is Waimānalo District Park, located on Hihīmanu Street, inland from the
- 22 Waimānalo Elementary and Intermediate School. It is about a half-mile north and west of the
- 23 project site. Beach parks are located along the coast. These include Bellows Field Beach Park (with
- 24 sections open to the public on weekends), Waimānalo Bay State Recreation Area and Waimānalo
- 25 Beach Park.

# 26 3.12.4 PROBABLE IMPACTS AND MITIGATION MEASURES

- 27 The project will not bring or move any people to the project area. No impacts on public services and
- 28 facilities are anticipated. No mitigation is required.

<sup>&</sup>lt;sup>26</sup> City and County of Honolulu, Police Department. No date. *Patrol Districts*. Available as 1/23/14 at <a href="http://www.honolulupd.org/department/index.php?page=patrol">http://www.honolulupd.org/department/index.php?page=patrol</a> districts

<sup>&</sup>lt;sup>27</sup> State of Hawai'i, Department of Land and Natural Resources. No date. *Division of Conservation and Resource Enforcement, Strategic Plan 2009-2014*.

<sup>&</sup>lt;sup>28</sup> City and County of Honolulu, Fire Department. 2003. *Honolulu Fire Department*. Available as of 1/23/14 at <a href="http://www1.honolulu.gov/budget/execbgt/fy03hfd.pdf">http://www1.honolulu.gov/budget/execbgt/fy03hfd.pdf</a>

City and County of Honolulu, Department of Emergency Services. 2013. *Honolulu Emergency Services Department Unit Locations and Response Areas*. Available as of 12/26/13 at <a href="http://www1.honolulu.gov/esd/ems/redicustomerservicenumber.pdf">http://www1.honolulu.gov/esd/ems/redicustomerservicenumber.pdf</a>

# 1 3.13 VISUAL AND AESTHETIC RESOURCES

- 2 3.13.1 EXISTING CONDITIONS
- 3 The project area is overgrown farm land. With relocation of farmers to the area, the appearance of
- 4 the fields will change, but will remain rural.
- 5 3.13.2 PROBABLE IMPACTS AND MITIGATION MEASURES
- 6 Construction of the project will involve heavy equipment on site for a short time. Trenches will be
- 7 dug to lay the new pipe, and then filled. After construction, the irrigation line will be buried. No
- 8 lasting aesthetic impact is anticipated.

# 9 3.14 CUMULATIVE IMPACTS

- 10 The project reduces loss of water from the Waimānalo Irrigation System and extends the main
- irrigation line to reach the site where farming activity is being relocated. As such, it contributes to
- the impact of the Waimānalo Irrigation System, as set forth in the Waimānalo Watershed Plan and
- EIS. No separate cumulative impact of the proposed action is anticipated.

# 1 4 LAWS, PLANS, POLICIES, AND CONTROLS

# 2 4.1 FEDERAL LAWS

- 3 The project does not involve the use of federal lands or funds. Regardless, an analysis of the
- 4 project's consistency with federal environmental policies has been performed.

# 5 4.1.1 COASTAL ZONE MANAGEMENT ACT OF 1972

- 6 The federal Coastal Zone Management Act of 1972 (CZMA) establishes a program for management,
- 7 development, and protection of the nation's coastal zone. The states are authorized to develop and
- 8 implement their own Coastal Zone Management (CZM) program, hence the Hawai'i CZM Program.
- 9 Hawai'i Revised Statutes (HRS) 205A-1 establishes that all lands within the State are within the
- 10 CZM area. The Office of Planning under the State Department of Business, Economic Development
- and Tourism is designated as the lead agency to administer this program in Hawaiʻi. The individual
- counties of the State are responsible for identifying and establishing the Special Management Areas
- 13 (SMA) and shoreline setback areas of their jurisdiction.
- Discussions of the project's relationship to the Hawai'i CZM Program and City and County of
- Honolulu's (City's) SMA are provided respectively, in Sections 4.2.5 and 4.3.6 of this chapter.

# 16 4.1.2 RIVERS AND HARBORS ACT OF 1899

- 17 The Rivers and Harbors Act makes it illegal to discharge refuse matter of any kind into the
- navigable waters of the U.S. without a permit. The Rivers and Harbors Act also makes it illegal to
- 19 excavate, fill, or alter the course, condition, or capacity of any port, harbor, channel, or other
- 20 navigable waters and their tributaries without a permit. Although many activities covered by the
- 21 Rivers and Harbor Act are regulated under the Clean Water Act, the Rivers and Harbors Act retains
- independent vitality. The Act is administered by the U.S. Army Corps of Engineers.
- 23 The proposed action does not involve activities near any streams, water bodies or other waters of
- 24 the U.S. The project alignment crosses the location of two former reservoirs (shown in Figure 3-5)
- 25 which have subsequently been drained and filled. Section 3.3 describes the water resources in the
- project area and Section 3.10 describes drainage.

# 27 4.1.3 ENDANGERED SPECIES ACT OF 1973

- 28 The purpose of the Endangered Species Act (ESA) is to protect critically imperiled species and to
- 29 conserve the ecosystems upon which they depend. ESA's provisions encompass plants and
- 30 invertebrates as well as vertebrates. The U.S. Fish and Wildlife Service (USFWS) and National
- 31 Oceanic and Atmospheric Administration, which includes the National Marine Fisheries Service,
- 32 administer the Act.
- 33 Section 7 of the ESA requires that federally-funded projects not jeopardize species listed as
- threatened or endangered or adversely modify designated critical habitats. The project is not
- 35 receiving any federal funds. A natural resources survey conducted for this environmental
- assessment (EA) (described in Section 3.5) observed no endangered species in the project area. Due
- to the possibility that four endangered species—the Hawaiian coot, the Hawaiian common
- moorhen, the Hawaiian stilt, and the Hawaiian hoary bat—may occasionally occur in the vicinity of

- the project area appropriate measures will be implemented, as described in Section 3.5.3. The
- 2 precautionary management measures were developed, in part, through consultation with USFWS.
- 3 Based on the proposed action and management measures the project is unlikely to have any
- 4 adverse impacts on listed species.

# 5 4.1.4 MIGRATORY BIRD TREATY ACT OF 1918

- 6 The purpose of the Migratory Bird Treaty Act is to protect migratory birds and birds native to the
- 7 U.S. The Act prohibits the unregulated "taking" of covered species, which is defined as "hunting,
- 8 pursuing, killing, possessing or transporting any migratory bird, nest, egg or part thereof." The Act
- 9 extends to all bird species native to the U.S., even those that are not migratory. The Act is
- administered by the USFWS.
- 11 The biological assessment survey conducted for this EA identified three species in the surrounding
- area that are covered under the Migratory Bird Treaty Act (described in Section 3.5). The project is
- unlikely to have any adverse impact on the covered species.

# 14 4.1.5 NATIONAL HISTORIC PRESERVATION ACT OF 1966

- 15 The National Historic Preservation Act of 1966 is legislation intended to preserve historical and
- archaeological sites in the U.S. The Act created the National Register of Historic Places (NRHP), the
- 17 list of National Historic Landmarks, and in Hawai'i, the State Historic Preservation Division (SHPD).
- 18 The Act requires actions that are federally funded, authorized, or implemented take into account
- the effect a proposed project will have on any district, site, building, structure, or object that is
- included in or eligible for inclusion on the NRHP. Section 106 of the Act sets up a process involving
- coordination and consultation with the local SHPD. Since the project is receiving no federal funds,
- 22 the project is not subject to Section 106 requirements. Chapter 6E-8 of the HRS establishes similar
- 23 responsibilities for State projects to be reviewed by SHPD (described in Section 4.2.4).
- Section 3.4 of this document, entitled "Archaeological and Cultural Resources," summarizes the
- archaeological and cultural studies prepared for the project site.

#### 26 4.1.6 ENVIRONMENTAL JUSTICE

- 27 Executive Order 12898 regarding Environmental Justice requires each federal agency and federal
- aid recipients to take appropriate steps to identify and address "disproportionately high and
- 29 adverse human health or environmental effects" of federal projects on minority or low income
- 30 populations. Similar non-discrimination protection is provided by Title VI of the Civil Rights Act of
- 31 1964, as amended.
- 32 The proposed action does not have an adverse impact on any particular group. The proposed action
- will benefit farmers served by the Waimānalo Irrigation System through increasing the reliability of
- 34 the system.

# 35 4.1.7 PROTECTION OF CHILDREN FROM ENVIRONMENTAL HEALTH AND SAFETY RISKS

- Executive Order 13045 calls on federal agencies to ensure that their policies, programs, activities,
- and standards address disproportionate risks to children that result from environmental health
- risks or safety risks. The proposed project is located on secured agricultural lands, away from

3	4.2 STATE POLICIES AND STATUTES
4 5 6 7 8 9 10	4.2.1 HAWAI'I STATE PLAN  The Legislature in 1978 adopted the Hawai'i State Planning Act (State Plan), HRS, to establish direction and provide long-range planning for the State. The State Plan consists of a series of broad goals, objectives, and policies that serve as guidelines for future long-term growth and development. It further (1) provides a basis for determining priorities and allocating limited resources; (2) seeks to improve coordination of federal, State, and county plans, policies, programs, projects, and regulatory activities; and, (3) establishes a system for plan formulation and program coordination to provide for an integration of all major State and county activities.
12 13	The proposed action supports and is consistent with the following State Plan objectives and policies:
14	226-7 Objective and Policies for the Economy – Agriculture.
15	(a)(2) Growth and development of diversified agriculture throughout the State.
16 17	(b)(10) Assure the availability of agriculturally suitable lands with adequate water to accommodate present and future needs.
18 19 20	The project will upgrade a section of the Waimānalo Irrigation System distribution system. The project will decrease water loss and provide pressurized water, which will improve the reliability of the system. The improved irrigation system will contribute to achieving the above goal.
21 22	226-13 Objectives and policies for the physical environmentland, air, and water quality.
23	(b)(2) Promote the proper management of Hawai'i's land and water resources.
24 25 26 27	Through reducing water loss in the Waimānalo Irrigation System, the project will improve efficient management of water within the system. The State's <i>Agriculture Water Use and Development Plan</i> (AWUDP) and the 1981 <i>Waimānalo Watershed Plan and EIS</i> planned for increasingly efficient management in Waimānalo Irrigation System through upgrading the system.
28	226-16 Objectives and Policies for Facility Systems – Water
29 30	(b)(1) Assist in improving the quality, efficiency, service, and storage capabilities of water systems for domestic and agricultural use.
31 32 33	The project reduces water loss in the Waimānalo Irrigation System, resulting in a more efficient agricultural water system. Additionally, through providing water under pressure, reliability of irrigation water will be improved.

where children would normally be present. The proposed action is not anticipated to pose any

1

2

disproportionate risks to children.

- 1 4.2.2 STATE LAND USE LAW
- 2 The Hawai'i State Legislature adopted the State Land Use Law in 1961 to protect Hawai'i's valuable
- 3 lands from development that resulted in short-term gains for a few and long-term losses to the
- 4 income and growth potential of the State's economy. To achieve this end, the Legislature
- 5 established an overall framework of land use management. HRS Chapter 205 placed all lands within
- 6 the State in one of four land use districts: Urban, Agricultural, Conservation, or Rural (the Rural
- 7 District was added in 1963), and established the State Land Use Commission to administer the
- 8 designated land use districts.
- 9 The project site is located in the Agriculture District. See Figure 4-1. This district encompasses
- lands with capacity for cultivation; lands within the district are exclusively for agricultural uses.
- 11 The proposed action supports agricultural activities on land designated as part of the Agriculture
- 12 District.
- HRS Chapter 46-4 provides counties with the responsibility for enacting zoning regulations within
- 14 the Agriculture District, provided that regulations are consistent with State Land Use Law. See
- 15 Section 4.3.5 for discussion of City zoning.
- 16 4.2.3 STATE ENVIRONMENTAL POLICY
- 17 HRS Chapter 344 establishes an environmental policy that (1) encourages productive and enjoyable
- harmony between people and their environment; (2) promotes efforts that will prevent or
- eliminate damage to the environment and biosphere; (3) stimulates the health and welfare of
- 20 humanity; and (4) enriches the understanding of the ecological systems and natural resources
- 21 important to the people of Hawai'i.
- The proposed action is consistent with following sections of the State Environmental Policy:
- 23 HRS 344-3(1) Conserve the natural resources, so that land, water, mineral, visual, air
- 24 and other natural resources are protected by controlling pollution, by preserving or
- augmenting natural resources, and by safeguarding the State's unique natural
- 26 environmental characteristics in a manner which will foster and promote the general
- 27 welfare, create and maintain conditions under which humanity and nature can exist in
- 28 productive harmony, and fulfill the social, economic, and other requirements of the
- 29 people of Hawaii.
- 30 HRS 344-3(2)(B) Creating opportunities for the residents of Hawai'i to improve their
- quality of life through diverse economic activities which are stable and in balance with
- 32 physical and social environments.
- 33 HRS 344-4(2)(B) Promote irrigation and waste water management practices which
- 34 conserve and fully utilize vital water resources.
- 35 HRS 344-4(5)(B) Promote and foster the agricultural industry of the State and
- 36 preserve and conserve productive agricultural lands.
- 37 The project will upgrade a section of the Waimānalo Irrigation System, resulting in a more efficient
- use of irrigation water resources. The project directly supports the agricultural industry.

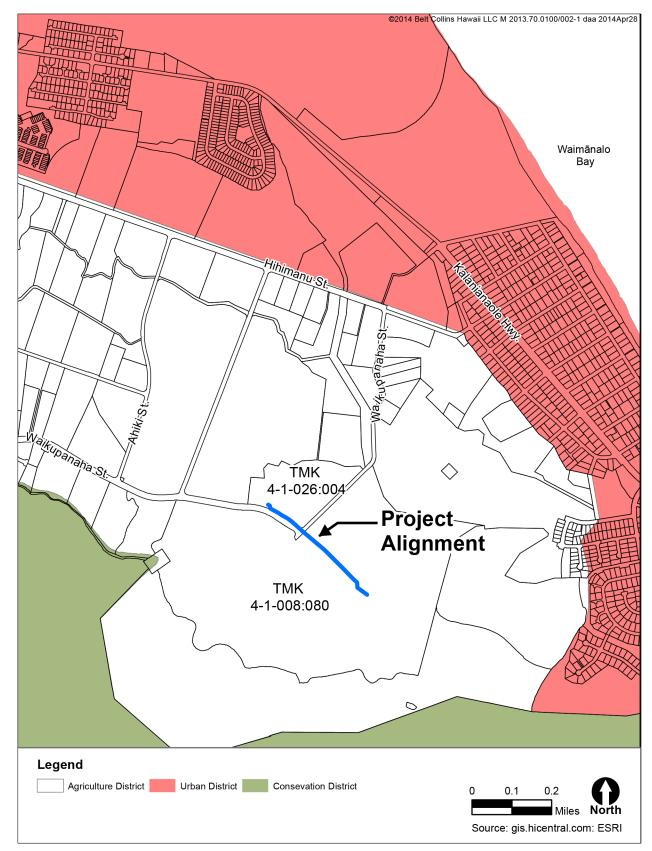


Figure 4-1. State Land Use Districts

# 1 4.2.4 STATE HISTORIC PRESERVATION PROGRAM

- 2 The State Historic Preservation Program, HRS 6E, is intended to conserve and develop the historic
- 3 and cultural property within the State for the public good. The legislation declares that it shall be
- 4 the public policy of the State to provide leadership in preserving, restoring, and maintaining
- 5 historic and cultural property, and to conduct activities, plans, and programs in a manner
- 6 consistent with the preservation and enhancement of historic and cultural property. Chapter 6E-8
- 7 requires that a proposed State project which may affect historic property or a burial site must
- 8 conduct consultation with the SHPD and that the project shall not commence until the SHPD has
- 9 given written concurrence.
- In 1981, SHPD listed the Waimānalo Ditch System as eligible for NRHP (Site Number 50–80–15–
- 11 4042).1
- 12 Section 3.4 of this document, entitled "Archaeological and Cultural Resources," describes the
- archaeological and cultural studies that have been conducted for the project site. These studies
- have found no evidence of cultural resources or practices that might be affected by the project, and
- have documented five remnants of the Historic Kailua Ditch. In the opinion of the archaeologist, no
- 16 further study is warranted. Consultation with SHPD will be conducted in accordance with Chapter
- 17 6E-8.

# 18 4.2.5 HAWAI'I COASTAL ZONE MANAGEMENT PROGRAM

- 19 The Hawai'i CZM Program was promulgated in 1977 in response to the federal CZMA. Per HRS
- 20 205A-1, the areas encompassed by the CZM are all the lands and waters of the State. The next
- sections assess the project in relation to the objectives and policies of the CZM Program.

#### 22 4.2.5.1 Recreational Resources

- 23 The proposed project will not interfere with, nor obstruct public efforts to meet the CZM objective
- 24 and policies relating to providing coastal recreational opportunities accessible to the public.
- 25 4.2.5.2 Historic Resources
- 26 Studies have been conducted to investigate and identify archaeological and cultural resources that
- 27 might be impacted by the proposed project. See Section 3.4.3 of this document and Appendices A
- and B. No adverse impacts on archaeological or cultural resources are anticipated.

#### 29 4.2.5.3 Scenic and Open Space Resources

- 30 The project will not interfere with nor obstruct public efforts to meet the CZM objective and policies
- relating to the protection, preservation, and restoration or improvement of the quality of coastal
- 32 scenic and open space resources. The proposed action involves the installation of underground
- irrigation pipe and appurtenances, which will not impact any views or open space resources.

# 34 4.2.5.4 Coastal Ecosystems

- 35 The proposed project is located approximately a mile inland from the shoreline and would not
- adversely impact valuable coastal ecosystems, including offshore reefs.

T.S. Dye & Colleagues, Archaeologists, Inc. 2008. Historic Properties Assessment for the Proposed T-Mobile West Waimānalo Cell Site.

- 1 4.2.5.5 Economic Uses
- 2 The CZM objective and policies pertaining to economic uses are to provide for public or private
- 3 facilities and improvements important to the State's economy in suitable locations. The proposed
- 4 action involves installation of underground irrigation pipe on agricultural land, and is in line with
- 5 the CZM economic objective.
- 6 4.2.5.6 Coastal Hazards
- 7 Due to the proposed project's inland location, there is no risk to the proposed project from coastal
- 8 hazards.
- 9 4.2.5.7 Managing Development
- 10 The proposed project will not interfere with public efforts to improve the development review
- 11 process, communication, and public participation in the management of coastal resources and
- 12 hazards.
- 13 4.2.5.8 Public Participation
- 14 The proposed project is open to public participation by virtue of this EA preparation and public
- 15 comment/response process. Through this State environmental review process, information and
- public awareness are generated on the project and its affected environment.
- 17 4.2.5.9 Beach Protection
- Due to the proposed project's inland location, there is no risk of adverse impacts to beaches for
- 19 public use and recreation.
- 20 4.2.5.10 Marine Resources
- 21 The proposed project is located approximately one mile from the ocean. Best Management
- 22 Practices would be employed during construction to control runoff and erosion.
- 23 The proposed project would not obstruct public efforts to implement the State's ocean resources
- 24 management plan.
- 25 4.2.6 STATE WATER CODE AND HAWAI'I WATER PLAN
- The State Water Code, HRS 174C, is intended to protect, control, and regulate use of the State's
- water resources for the benefit of the people. HRS 174C incorporated the Public Trust Doctrine
- 28 from the State Constitution into the Water Code.
- 29 It is recognized that the waters of the State are held for the benefit of the citizens of
- the State. It is declared that the people of the State are beneficiaries and have a right
- 31 to have the waters protected for their use. (HRS 174C-2)
- 32 The Water Code established the Hawai'i Water Plan (HWP) to comprehensively address rules and
- policy regarding water resources. HRS 174C established the Commission on Water Resource
- 34 Management (CWRM) to have overall responsibility for the HWP and the authority to prepare,
- 35 update, and implement the HWP. The HWP is comprised of eight documents, with responsibility for
- 36 preparation of the documents assigned to different State agencies and county governments:
  - Water Resource Protection Plan prepared by the CWRM
  - Water Quality Plan prepared by the Department of Health

37

38

- State Water Projects Plan prepared by the Department of Land and Natural Resources
   (DLNR)
  - Agricultural Water Use and Development Plan prepared by the DOA
  - Water Use and Development Plans, one plan for each of the four counties, prepared by the respective counties
- 6 The Water Resource Protection Plan, Agricultural Water Use and Development Plan, and O'ahu
- 7 Water Use and Development Plan are relevant to the project and are described in the following
- 8 sections; the Oʻahu Water Management Plan is described in the City section of this chapter in
- 9 Section 4.3.3.

3

4

5

# 10 4.2.6.1 Water Resource Protection Plan

- 11 The objective of the Water Resource Protection Plan (WRPP) is to protect and sustain ground and
- 12 surface water resources, watersheds, and natural stream environments. The WRPP contains
- 13 general water management principles and policies; resource inventories and assessments;
- monitoring plans; existing demand reporting and future demand forecasting; program directives
- and policies addressing conservation, augmentation, watershed protection, water quality, use, and
- drought planning; and, priority recommendations and an implementation plan.
- 17 The project was originally included in the 1981 Waimānalo Watershed Plan and EIS recommended
- actions. It was designed to conserve water within the Waimānalo Irrigation System and thus to
- augment the supply of water available for farmers. By reducing water loss within the irrigation
- system, the project is consistent with the WRPP's goals and objectives.

# 21 4.2.6.2 Agriculture Water Use and Development Plan

- The intention of the Agriculture Water Use and Development Plan (AWUDP) is to provide a plan to
- 23 rehabilitate and maintain the irrigation systems constructed during the plantation-era for future
- 24 agricultural use. With the AWUDP, the State Department of Agriculture was to: inventory the State's
- 25 irrigation systems; identify maintenance and rehabilitation needs for the irrigation systems and
- costs for the work; develop criteria to prioritize the needed work; develop a 5-year program to
- 27 repair the systems; and, develop a long-range plan to manage the systems.
- The Waimānalo Irrigation System is one of ten public irrigation systems included in the AWUDP.
- 29 The AWUDP proposes maintenance and capital improvement projects for the Waimānalo Irrigation
- 30 System, establishes project prioritization criteria, and includes a five-year program. In 2003, when
- 31 the AWUDP was finalized, the Waimānalo Irrigation System had benefited from the implementation
- of significant improvements as proposed in the 1981 Waimānalo Watershed Plan and EIS and the
- 1984 Maunawili Ditch Improvements EIS. The work completed included the replacement of the
- majority of the originally open, unlined ditch distribution system with ductile iron pipes. The
- 35 AWUDP intends to improve water management in Waimānalo Irrigation System through replacing
- 36 remaining portions of open, unlined ditches of the collection and distribution systems; constructing
- a system to treat sewage effluent and distribute it for irrigation use; enhancing environmental
- 38 quality through retaining farmland in agriculture uses; preserving the historic ditch system; and,
- 39 providing a solid waste collection site. Most of the Waimānalo Irrigation System recommendations

- 1 in the AWUDP are carried forward from the Waimānalo Watershed Plan and EIS and the Maunawili
- 2 Ditch Improvements EIS.
- 3 The project is included in the AWUDP. It will upgrade a section of the distribution system.
- 4 4.2.7 DEPARTMENT OF HAWAIIAN HOME LANDS WAIMĀNALO REGIONAL 5 PLAN
- 6 The Department of Hawaiian Home Lands (DHHL) created the Waimānalo Regional Plan to guide
- 7 development and use of the agency's nearly 2,000 acres in Waimānalo. A central component of the
- 8 plan is the establishment of the Waimānalo Homestead Village Center, which builds on existing
- 9 DHHL residential and institutional uses by providing new residential, recreational, commercial,
- light industrial, and agricultural in the surrounding areas.
- 11 The DHHL plan proposes homestead and recreational/open space development in the
- approximately 52-acre Wong Farm parcel (TMK 4-1-008:079) near the project site. The Wong Farm
- parcel was transferred from DLNR to DHHL as part of the settlement under Act 14, Special Session
- Laws of Hawai'i, 1995. The parcel is currently served by the Waimānalo Irrigation System at the
- eastern terminus of the system. Once DHHL has received the necessary subdivision approvals,
- irrigation service will be discontinued to the parcel and the farmer using the land will be relocated
- to the currently vacant TMK 4-1-008:080.

# 18 4.3 CITY AND COUNTY OF HONOLULU

- 19 4.3.1 GENERAL PLAN
- The City's General Plan (last amended in 2002) is comprised of 11 sections: Population; Economic
- 21 Activity; Natural Environment; Housing; Transportation and Utilities; Energy; Physical
- 22 Development and Urban Design; Public Safety; Health and Education; Culture and Recreation; and
- 23 Government Operations and Fiscal Management. The section on Economic Activity, Physical
- 24 Development and Urban Design, and Culture and Resources are relevant to this EA and are
- 25 presented and discussed in Table 4-1.

# Table 4-1. Key Sections of the General Plan

# **Economic Activity**

#### **OBJECTIVE A:**

To promote employment opportunities that will enable all the people of Oahu to attain a decent standard of living.

# Policy 1:

Encourage the growth and diversification of Oahu's economic base.

#### COMMENT:

By improving the Waimānalo Irrigation System, the project supports agricultural activities, which are identified as an important part of Oʻahu's diversified economic base.

# Table 4-1. Key Sections of the General Plan

# **OBJECTIVE C:**

To maintain the viability of agriculture on Oahu

#### Policy 1:

Assist the agriculture industry to ensure the continuation of agriculture as an important source of income and employment.

#### Policy 5:

Maintain agricultural land along the Windward, North Shore, and Waianae coasts for truck farming, flower growing, aquaculture, livestock production, and other types of diversified agriculture

#### Policy 7:

Encourage the use of more efficient production practices by agriculture, including the efficient use of water.

#### COMMENT:

The proposed action will improve the Waimānalo Irrigation System by decreasing water loss and enhancing reliability, which will result in more efficient use of water resources to support agricultural activities in Waimānalo.

# **Physical Development and Urban Design**

#### **OBJECTIVE D:**

To maintain those development characteristics in the urban-fringe and rural areas which make them desirable places to live.

#### Policy 4:

Maintain rural areas as areas which are intended to provide environments supportive of lifestyle choices which are dependent on the availability of land suitable for small to moderate size agricultural pursuits, a relatively open and scenic setting, and/or a small town, country atmosphere consisting of communities which are small in size, very low density and low rise in character, and may contain a mixture of uses.

#### COMMENT:

The proposed action supports agricultural activities and rural lifestyle in Waimānalo.

#### **Culture and Resources**

#### **OBIECTIVE B:**

To protect Oahu's cultural, historic, architectural, and archaeological resources.

#### Policy 2:

Identify, and to the extent possible, preserve and restore buildings, sites, and areas of social, cultural, historic, architectural, and archaeological significance.

#### **COMMENT:**

Cultural and archaeological studies that were conducted for this EA, as described in Section 3.4 of this document, show that the project will not affect cultural, historic, architectural or archaeological resources.

# 4.3.2 KOʻOLAU POKO SUSTAINABLE COMMUNITIES PLAN

- 2 The City Charter requires the establishment of development plans with conceptual schemes for
- 3 accomplishing the objectives and policies of the City's General Plan. The City has created eight
- 4 development plans that include land use maps, statements establishing land use standards and
- 5 principles, statements establishing urban design principles and controls, and statements
- 6 establishing priorities necessary to guide major development activities. Based on the City's policy to

1

- 1 guide development to specific regions, the plans for 'Ewa and the Primary Urban Center, to which
- 2 most development is to be directed, are titled "Development Plans," and the plans for the remaining
- 3 six communities, where growth is to remain relatively stable, are titled "Sustainable Communities
- 4 Plans."
- 5 The Koʻolau Poko Sustainable Communities Plan (SCP) provides a conceptual, long-range vision,
- and policies for land use and infrastructure development in the Ko'olaupoko area (see Figure 4-2).<sup>2</sup>
- 7 The Ko'olau Poko SCP identifies a vision guided by ten key elements, including to "preserve and
- 8 promote agriculture uses and open space in rural areas." The plan notes that Waimānalo has the
- 9 largest concentration of high-quality agricultural land in the Koʻolau Poko area. The plan's
- 10 provisions related to the Open Space Preservation, Historic and Cultural Resources, and
- Agricultural Use are relevant to the proposed project and are presented and discussed in Table 4-2.

# Table 4-2. Key Sections of the Ko'olau Poko Sustainable Communities Plan

#### **Open Space Preservation**

#### Policy:

Design and locate building and other facilities that are accessory to an agricultural operation in a way that minimizes visual impacts within the view corridors identified (as important). (Section 3.1.3.5 of Koʻolau Poko SCP)

#### COMMENT:

The project involves the installation of underground irrigation pipe and appurtenances, which will not impact any views.

#### **Historic and Cultural Resources**

#### Policy:

Preserve significant historic features from earlier periods. (Section 3.4.2 of Koʻolau Poko SCP)

#### COMMENT

The project will avoid any adverse impacts to the historic Waimānalo Ditch System. See Section 3.4 for more discussion.

# **Agricultural Use**

#### Policy:

Provide support infrastructure, services, and facilities to foster and sustain agricultural operations (Section 3.5.2 of Koʻolau Poko SCP)

#### COMMENT:

The project upgrades the Waimānalo Irrigation System, which is essential infrastructure for supporting agricultural operations in Waimānalo.

The current version of the Sustainable Communities Plan was passed in 2000. An update is in progress, and a new draft is now being circulated. The City now uses "Koʻolau Poko," in two words, for the region, and this usage is followed for all references to the City's plans herein. Proposed changes to the text of the plan involve no substantive changes to the policies mentioned in Table 4-2. For the draft and a summary of major changes, see <a href="http://www.honoluludpp.org/Planning/DevelopmentSustainableCommunitiesPlans/KoolaupokoPlan.aspx">http://www.honoluludpp.org/Planning/DevelopmentSustainableCommunitiesPlans/KoolaupokoPlan.aspx</a> (viewed on November 24, 2014).

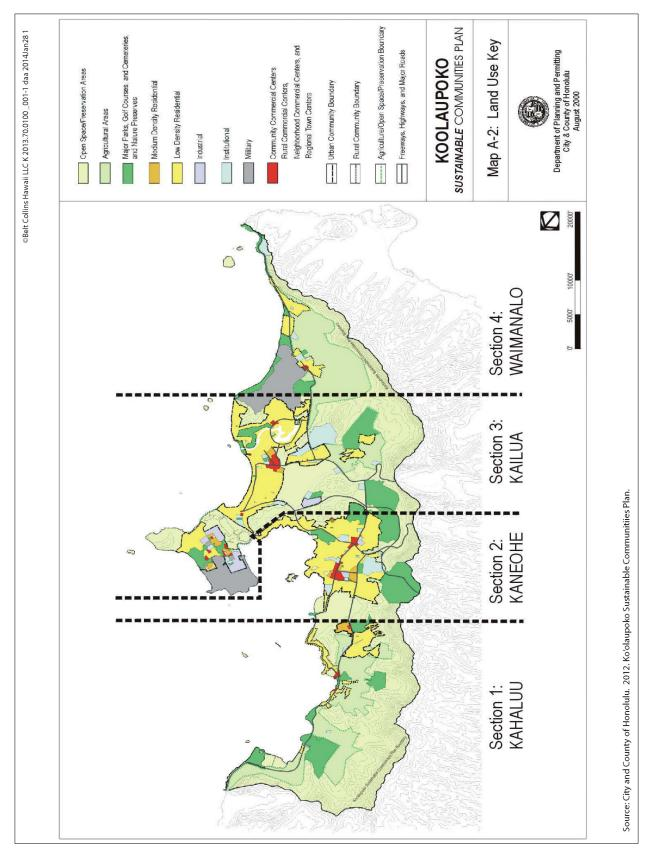


Figure 4-2. Koʻolau Poko Sustainable Communities Plan Land Use Map

- 1 4.3.3 O'AHU WATER MANAGEMENT PLAN
- 2 The State Water Code (described in Section 4.2.6 of this chapter) places the responsibility for
- 3 preparing water use and development plans at the county level. In response to State Water Code,
- 4 the City established the O'ahu Water Management Plan (OWMP), Revised Ordinances of Honolulu
- 5 (ROH) 30, in 1990. The OWMP includes policies and strategies to regulate water management and
- 6 guide decisions regarding water on O'ahu by the State CWRM (described in Section 4.2.6 of this
- 7 chapter).
- 8 A Hawai'i Supreme Court 2000 ruling changed the way water laws were interpreted in Hawai'i by
- 9 identifying four public trust uses that have priority over other water uses: (1) maintenance of
- waters in their natural state; (2) domestic water use; (3) waters necessary for the exercise of Native
- Hawaiian and traditional and customary rights; and, 4) water for Hawaiian Home Lands. At the time
- of the ruling, the Board of Water Supply (BWS) had begun making preparation for an update of the
- OWMP. Based on the ruling and public feedback, BWS decided to have plans developed at the
- regional level, utilizing a holistic watershed-based approach and integrating the four priority uses
- identified in the ruling into the plans' objectives. The planning framework developed by BWS
- integrated the principles of the Hawaiian concept of the *ahupua'a*, considering environmental,
- economic, and cultural values, to guide the creation of regional watershed management plans for
- the City's eight development plan areas.
- 19 The relevant regional plan for the project area, the Ko'olau Poko Watershed Management Plan, is
- 20 described in the following section.

# 21 4.3.4 KOʻOLAU POKO WATERSHED MANAGEMENT PLAN

- Following the OWMP established framework for regional watershed management plans, the
- 23 Koʻolau Poko Watershed Management Plan (KWMP) was adopted in 2012. The planning framework
- 24 included the following five major objectives:
- 25 1. Promote sustainable watersheds
- 26 2. Protect and enhance water quality and quantity
  - 3. Protect Native Hawaiian's traditional and customary rights
- 4. Facilitate public participation, education, and project implementation
- 29 5. Meet future water demands at reasonable cost.
- 30 The KWMP identifies a number of sub-objectives within the five major objectives; those relevant to
- 31 the project are identified with discussion in Table 4-3.
- 32 The KWMP focuses additional attention on five "critical watersheds," where "catalyst projects" are
- identified as high-priority projects or focus areas that have immense potential to accomplish the
- plan's objectives in the watershed. The adjoining Waimānalo and Kahawai watersheds, which cover
- all the agricultural lands serviced by the Waimānalo Irrigation System, are included as critical
- 36 watersheds. The catalyst project for the watersheds is to "increase water supplies for Waimānalo
- farmers;" under which four specific actions are proposed, including the implementation of ditch
- improvements to the Waimānalo Irrigation System.

27

# Table 4-3. Key Objectives and Sub-objectives from Ko'olau Poko Watershed Management Plan

#### Objective 1: Promote sustainable watersheds

Sub-objective 1.1:

Promote the cultivation of more locally grown food and the concept of "food security"

#### COMMENT:

Through improving the Waimānalo Irrigation System, the project supports agricultural activities in the KWMP area.

# Objective 4: Facilitate public participation, education, and project implementation

#### Sub-objective 4.1:

Promote public participation in planning and implementation of watershed management projects and programs.

#### COMMENT:

By virtue of this EA preparation and public comment/response process, the project is engaging public participation in the planning process for changes to the agriculture water system.

# Objective 5: Meet future water demands at a reasonable cost

#### Sub-objective 5.2:

Develop alternative water sources for agriculture

#### COMMENT:

Through upgrading a section of the distribution system the project will decrease water loss within the Waimānalo Irrigation System, which will result in increased availability of water within the system for distribution by DOA.

- 1 The KWMP focuses additional attention on five "critical watersheds," where "catalyst projects" are
- 2 identified as high-priority projects or focus areas that have immense potential to accomplish the
- 3 plan's objectives in the watershed. The adjoining Waimānalo and Kahawai watersheds, which cover
- 4 all the agricultural lands serviced by the Waimānalo Irrigation System, are included as critical
- 5 watersheds. The catalyst project for the watersheds is to "increase water supplies for Waimānalo
- 6 farmers;" under which four specific actions are proposed, including the implementation of ditch
- 7 improvements to the Waimānalo Irrigation System.

# 8 4.3.5 CITY LAND USE ORDINANCE

- 9 The project site is within the State Conservation District, which is administered by the State Board
- of Land and Natural Resources, as described in Section 4.2.2. The City's Land Use Ordinance (LUO)
- map shows that the project site is AG-1, Restricted Agriculture District. See Figure 4-3. The purpose
- of the AG-1 District is to conserve important agricultural lands for the agricultural uses. The LUO
- allows for accessory uses within the AG-1 District as long as the uses perpetuate the use of the lands
- for production of food, feed, forage, fiber crops, or horticultural plants.

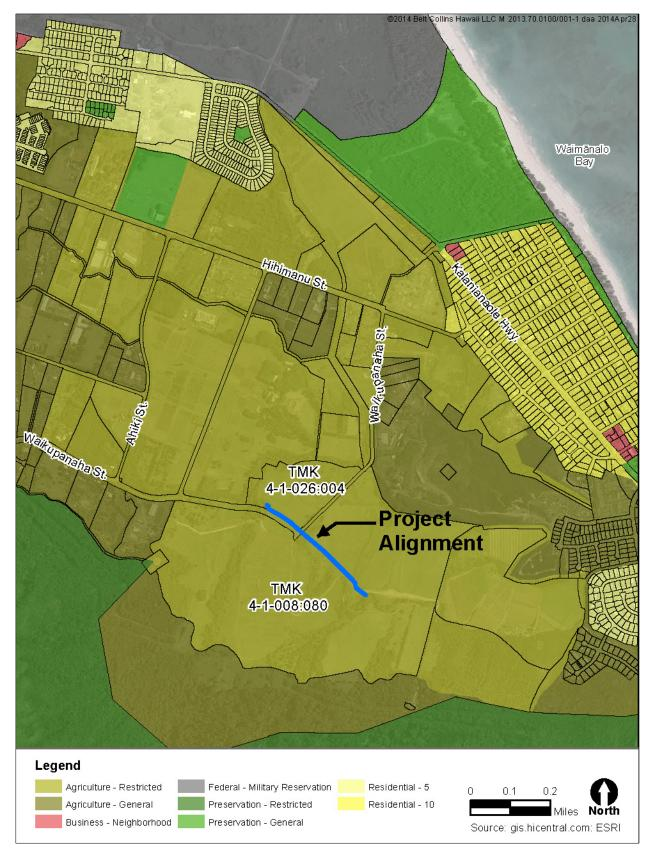


Figure 4-3. Zoning According to City Land Use Ordinance

- 1 The project involves the installation of pipe to upgrade a distribution section of the Waimānalo
- 2 Irrigation System. The system provides water for agricultural uses and is therefore consistent with
- 3 the LUO zoning district. As confirmed by the City Department of Planning and Permitting (DPP), the
- 4 project is categorized as a Utility Installation Type A, which is a permitted use in the AG-1 District.
- 5 Table 4-4 describes LUO development standards for the AG-1 District and project compliance.

Table 4-4. Land Use Ordinance AG-1 Development Standards and Project Compliance

Development Standard	AG-1 District	Project Compliance
Minimum lot area	5 acres	Both project parcels exceed standard.
Minimum lot width and depth	150 feet	Both project parcels exceed standard.
Front yard setback	15 feet	Water lines and appurtenances less than 30 inches in height are permitted, per LUO Section 21-4.30.
Rear and side yard setback	10 feet	Water lines and appurtenances less than 30 inches in height are permitted, per LUO Section 21-4.30.
Maximum height	15-25 feet	Surface structures installed will be limited to irrigation appurtenances.

- 6 4.3.6 SPECIAL MANAGEMENT AREA
- 7 The Special Management Area (SMA) on O'ahu is administered by the City. The SMA map shows the
- 8 project site is located over 0.5 miles inland from the SMA and, therefore, would not be subject to
- 9 Chapter 25, ROH, governing SMAs. See Figure 4-4.
- 10 4.3.7 SUMMARY OF REQUIRED PERMITS AND APPROVALS
- 11 The necessary permits and approvals, as summarized in Table 4-5, will be obtained before
- 12 construction commences.

**Table 4-5. Summary of Required Permits and Approvals** 

<b>Construction Activity</b>	Required Permit/ Approvals	Approving Agency
Earthwork and installation of water lines.	Grading, grubbing, and stockpiling permits	DPP
General construction	HRS Chapter 6E-8 consultation and determination of no adverse effect	SHPD

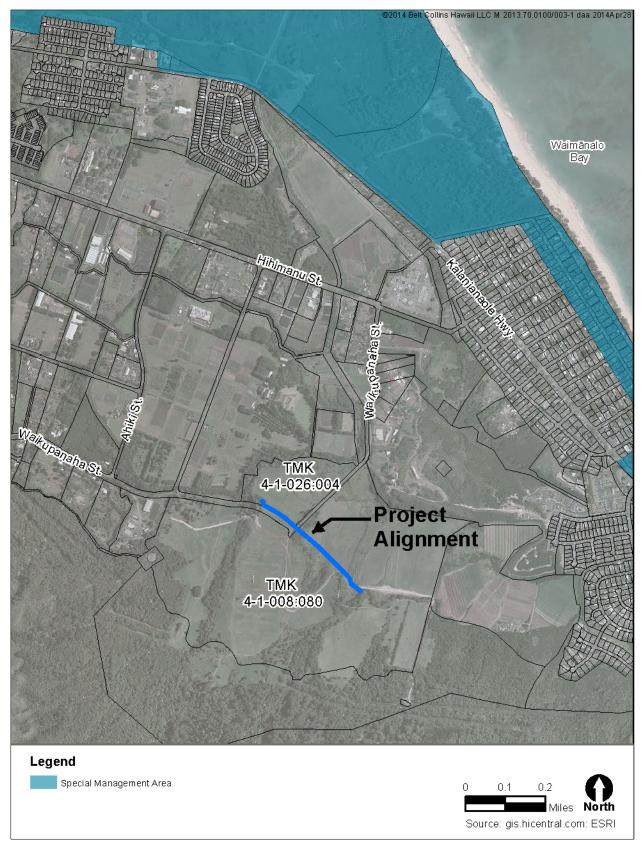


Figure 4-4. Special Management Area

# THIS PAGE INTENTIONALLY LEFT BLANK

# 1 5 ANTICIPATED DETERMINATION

- 2 This Draft Environmental Assessment demonstrates that the proposed action will have no
- 3 significant adverse impact on the environment and that an Environmental Impact Statement is not
- 4 warranted. A Finding of No Significant Impact (FONSI) is, therefore, anticipated for this proposed
- 5 action.

# THIS PAGE INTENTIONALLY LEFT BLANK

# 6 FINDINGS AND REASONS SUPPORTING ANTICIPATED DETERMINATION

- 3 The following findings and reasons indicate that the proposed action will have no significant
- 4 adverse impact on the environment based on the 13 significance criteria provided in the Hawai'i
- 5 Administrative Rules 11-200-12, and as a result supports the Anticipated Finding of No Significant
- 6 Impact (AFONSI) determination.

1

2

7

8 9

10

29

- Involves an irrevocable commitment to loss or destruction of any natural or cultural resource.
   Response. The flora, fauna, archaeological, and cultural impact studies conducted for this proposed action indicate that with the implementation of identified management measures there will be no significant adverse impacts on natural or cultural resources.
- Curtails the range of beneficial uses of the environment.
- Response. The project will support agricultural use of farm lands, and does not curtail any beneficial use of the environment.
- Conflicts with the state's long-term environmental policies or goals and guidelines as expressed in Chapter 344, Hawai'i Revised Statutes (HRS).
- Response. As demonstrated in this document, the proposed action is consistent with the
  State of Hawai'i's long-term environmental policies and guidelines as expressed in Chapter
  344, HRS.
- Substantially affects the economic or social welfare of the community or state.
- Response. The project is not anticipated to have an impact on the economic and social welfare of the community and State beyond improving the efficiency of the Waimānalo Irrigation System and providing irrigation water at its terminus.
- Substantially affects public health.
- 24 **Response**. No impact on public health is anticipated.
- Involves substantial secondary impacts, such as population changes or effects on public facilities.
- 27 **Response.** No substantial secondary impacts are anticipated.
- Involves a substantial degradation of environmental quality.
  - **Response.** The project will not degrade environmental quality.
- Is individually limited but cumulatively has considerable effect upon the environment or involves a commitment for larger actions.
- Response. The project follows on a DOA decision to relocate farm operations to the parcel surrounding the end of the irrigation line. That decision and the project will not have further cumulative impacts.

- Substantially affects a rare, threatened, or endangered species, or its habitat.
   Response. The project is not expected to affect rare, threatened or endangered species. A proposed management action will provide assurance that construction will not affect such species. After construction, impacts on such species and their habitat will be minimal or
- Detrimentally affects air or water quality or ambient noise levels.
   Response. No impact on air or water quality is anticipated. Construction will involve some noise, but at considerable distance from sensitive receivers.
- Affects or is likely to suffer damage by being located in an environmentally sensitive area such
   as a flood plain, tsunami zone, beach, erosion-prone area, geologically hazardous land,
   estuary, fresh water, or coastal waters.
- 12 **Response.** The project is located in farm lands which are not environmentally sensitive.
- Substantially affects scenic vistas and viewplanes identified in county or state plans or studies.
   Response. The project does not affect any vistas or viewplanes identified in plans and studies.
- Requires substantial energy consumption.
   Response. The project will involve limited energy consumption.

5

absent.

# 1 7 COMMENTS

- 2 The agencies and interested parties contacted for the early consultation process are indicated.
- 3 Those who responded are indicated to the right. Copies of the comment and the response letters
- 4 are included in Appendix D of this document.

**Table 7-1. Agencies and Parties in the Early Consultation Process** 

Agency	Responded to early- consultation letter
FEDERAL AGENCIES	
Environmental Protection Agency, Region IX, Pacific Islands Office	
U.S. Army Corps of Engineers, Pacific Ocean Division	
U.S. Department of Agriculture, Natural Resource Conservation Services	
U.S. Department of Commerce, National Marine Fisheries Service, Pacific Islands Regional Office	
U.S. Department of the Interior, U.S. Fish and Wildlife Service	X
STATE OF HAWAI'I	
Senator Laura Thielen, State Senate District 25	
Representative Chris Lee, State House District 51	
Department of Accounting and General Services	Х
Department of Agriculture	
Department of Business, Economic Development, and Tourism	x (Office of Planning)
Department of Hawaiian Home Lands	
Department of Health	x (two responses)
Department of Land and Natural Resources (DLNR)	
Office of Conservation and Coastal Lands, DLNR	X
Office of Hawaiian Affairs	X
State Historic Preservation Division, DLNR	
CITY AND COUNTY OF HONOLULU	
Councilmember Ikaika Anderson, Council District 3	
Board of Water Supply	X
Department of Design and Construction	X
Department of Environmental Services	
Department of Facility Maintenance	
Department of Parks and Recreation	X
Department of Planning and Permitting	X
Department of Transportation Services	X

**Table 7-1. Agencies and Parties in the Early Consultation Process** 

Agency	Responded to early- consultation letter
OTHER STAKEHOLDERS	
Hawai'i Farm Bureau Federation	
Historic Hawai'i Foundation	
The Nature Conservancy of Hawaiʻi	
University of Hawaiʻi at Mānoa, College of Tropical Agriculture and Human Resources, Waimānalo Research Station	X
Waimānalo Agriculture Association	
Waimānalo Hawaiian Homes Association	
Waimānalo Neighborhood Board	

# 1 8 REFERENCES

2	City and County of Honolulu, <i>General Plan.</i> Last amended 2002. Available as of January 21, 2014 at <a href="https://www.honoluludpp.org/Portals/0/pdfs/planning/generalplan/GPReport.pdf">www.honoluludpp.org/Portals/0/pdfs/planning/generalplan/GPReport.pdf</a> .
4	City and County of Honolulu. 2000. Koʻolau Poko Sustainable Communities Plan.
5	City and County of Honolulu. 1999. Rules Relating to Soil Erosion Standards and Guidelines.
6	City and County of Honolulu. 1990. O'ahu Water Management Plan.
7 8	City and County of Honolulu Board of Water Supply. 2012. <i>Koʻolau Poko Watershed Management Plan</i> . Prepared by Townscape, Inc.
9 10	City and County of Honolulu, Department of Emergency Management. No date. <i>Hurricanes in Hawaii</i> . Available at <a href="www1.honolulu.gov/dem/hurr1.htm">www1.honolulu.gov/dem/hurr1.htm</a> as of November 6, 2013.
11 12 13	City and County of Honolulu, Department of Emergency Services. 2013. <i>Honolulu Emergency Services Department Unit Locations and Response Areas</i> . Available as of December 26, 2013 at <a href="https://www1.honolulu.gov/esd/ems/redicustomerservicenumber.pdf">www1.honolulu.gov/esd/ems/redicustomerservicenumber.pdf</a> .
14 15	City and County of Honolulu Fire Department. 2003. <i>Honolulu Fire Department</i> . Available as of January 23, 2014 at <a href="www1.honolulu.gov/budget/execbgt/fy03hfd.pdf">www1.honolulu.gov/budget/execbgt/fy03hfd.pdf</a> .
16 17	City and County of Honolulu Police Department. No date. <i>Patrol Districts</i> . Available as December 26 2013 at <a href="www.honolulupd.org/department/index.php?page=patrol districts">www.honolulupd.org/department/index.php?page=patrol districts</a> .
18	Juvik, S. P. and Juvik, J.O, 1998. Atlas of Hawai'i. 3rd edition.
19 20	Hawaiian Electric Company. December 28, 2006. Investigation of 2006 Oahu Island-Wide Power Outage, PUC Docket Number 2006-0431.
21	State of Hawai'i. Hawai'i Revised Statutes, Chapter 6E. State Historic Preservation Program.
22	State of Hawai'i Revised Statutes, Chapter 174C. State Water Code.
23	State of Hawai'i Revised Statutes, Chapter 205, Land Use Commission.
24	State of Hawai'i. Hawai'i Revised Statutes, Chapter 205A. Coastal Zone Management.
25	State of Hawai'i. Hawai'i Revised Statutes, Chapter 341, Environmental Quality Control.
26	State of Hawai'i. Hawai'i Revised Statutes, Chapter 343, Environmental Impact Statement.
27	State of Hawai'i. Hawai'i Revised Statutes, Chapter 344. Environmental Policy Act.
28 29	State of Hawai'i. 1997. <i>Guidelines for Assessing Cultural Impacts</i> . Adopted by the Environmental Council, November 11, 1997.

1	State of Hawai'i, Department of Agriculture. 2004. Agriculture Water Use and Development Plan.
2	State of Hawai'i, Department of Agriculture. 1977. Agricultural Lands of Importance to the State of Hawai'i.
4 5	State of Hawai'i, Department of Agriculture, Agriculture Resource Management Division. No date. Irrigation Systems. Available as of April 9, 2014 at <a href="https://hdoa.hawaii.gov/arm/irrigation-systems/">hdoa.hawaii.gov/arm/irrigation-systems/</a>
6 7	State of Hawaiʻi, Department of Business, Economic Development and Tourism. 2013. 2012 State of Hawaii Data Book.
8	State of Hawai'i, Department of Hawaiian Homelands. 2008. Waimānalo Regional Plan.
9	State of Hawai'i Department of Health. 2012. Annual Summary 2011 Air Quality.
10 11	State of Hawai'i, Department of Health. 1992a. <i>Hawai'i Administrative Rules, Title 11, Chapter 23, Underground Injection Control</i> .
12 13	State of Hawai'i, Department of Health. 2003. <i>Hawai'i Administrative Rules, Title 11, Chapter 60.1, Ain Pollution Control</i> .
14 15	State of Hawaiʻi, Department of Health. 1996a. <i>Hawaiʻi Administrative Rules, Title 11, Chapter 200.</i> Environmental Impact Statement Rules.
16 17	State of Hawaiʻi, Department of Health. 1996b. <i>Hawaiʻi Administrative Rules, Title 46, Community Noise Control.</i>
18 19	State of Hawai'i, Department of Land and Natural Resources. 2011. <i>Hawai'i Administrative Rules</i> 13-5.
20 21	State of Hawai'i. Department of Land and Natural Resources. No date. Division of Conservation and Resource Enforcement, Strategic Plan 2009–2014.
22 23 24	State of Hawaiʻi, Department of Land and Natural Resources. Commission on Water Resource Management. 2003. <i>State Water Projects Plan: Hawaiʻi Water Plan</i> . Prepared by Fukunaga and Associates, Inc.
25 26	State of Hawaiʻi, Department of Land and Natural Resources, Commission on Water Resource Management. June 2008. <i>Hawaiʻi Water Plan: Water Resource Protection Plan.</i>
27 28 29	State of Hawai'i, Department of Land and Natural Resources, Division of Forestry and Wildlife. No date. <i>Fire Response Maps</i> . Available as of November 20, 2013 at <a href="mailto:dlnr.hawaii.gov/forestry/fire/response-maps/">dlnr.hawaii.gov/forestry/fire/response-maps/</a> .
30 31	State of Hawaiʻi, Office of Planning. 2012. Increased Food Security and Food Self-Sufficiency Strategy, Volume III: Assessment of Irrigation Systems in Hawaiʻi.
32 33	T.S. Dye & Colleagues, Archaeologists, Inc. 2008. Historic Properties Assessment for the Proposed T-Mobile West Waimānalo Cell Site.

1	U.S. Bureau of the Census, American Community Survey, 2008–2012, available via American
2	FactFinder at <a href="http://factfinder2.census.gov/faces/nav/jsf/pages/index.xhtml">http://factfinder2.census.gov/faces/nav/jsf/pages/index.xhtml</a>
3	U.S. Bureau of the Census. ZIP Code Business Patterns, 2012, for 96795. Available at
4	http://censtats.census.gov/cgi-bin/zbpnaic/zbpsect.pl as of July 21, 2014.
5	U.S. Department of Agriculture, Soil Conservation Service. 1981. Waimānalo Watershed
6	Management Plan and Environmental Impact Statement. Available as of November 26, 2014
7	at <a href="https://www.nrcs.usda.gov/Internet/FSE"><u>www.nrcs.usda.gov/Internet/FSE</u></a> DOCUMENTS/nrcs142p2 036790.pdf.
8	U.S. Department of Agriculture, Soil Conservation Service. August 1972. Soil Survey of the Islands of
9	Kauai, Oʻahu, Maui, Molokai, and Lanai, State of Hawaiʻi.
10	U.S. Federal Emergency Management Agency. 2011. Flood Hazard Areas shapefile and metadata.
11	Obtained from <a href="mailto:planning.hawaii.gov/gis/download-gis-data/">planning.hawaii.gov/gis/download-gis-data/</a>
12	U.S. Geological Survey. No date. <i>Earthquake Hazards</i> . Obtained from
13	pubs.usgs.gov/gip/hazards/earthquakes.html
14	U.S., National Oceanic and Atmospheric Administration/National Weather Service. 2013.
15	"Hydrology in Hawai'i". Available at: <a href="https://www.prh.noaa.gov/hnl/hydro/pages/aug13sum.php">www.prh.noaa.gov/hnl/hydro/pages/aug13sum.php</a>

# THIS PAGE INTENTIONALLY LEFT BLANK

# Appendix A

**Archaeological Assessment** 

SCS Project Number 1532-1 AIS

# ARCHAEOLOGICAL INVENTORY SURVEY REPORT FOR THE MAIN LINE EXTENSION WAIMĀNALO IRRIGATION SYSTEM PROJECT WAIMĀNALO AHUPUA`A, KO`OLAUPOKO DISTRICT O`AHU ISLAND, HAWAI`I [TMK: (1) 4-1-008:080]

Prepared by:
Cathleen A. Dagher, B.A.
and
Robert L. Spear, Ph.D.
August 2014
DRAFT

Prepared for:
Joanne Hiramatsu
Belt Collins Hawaii. LLC
2153 King Street, Suite 200
Honolulu, Hawai'i 96819-4454



Copyright © Scientific Consultant Services, Inc. 2014. All rights reserved.

# ABSTRACT

At the request of Joanne Hiramatsu, of Belt Collins Hawaii, LLC, Scientific Consultant Services, Inc. (SCS) conducted an Archaeological Inventory Survey for the proposed Main Line Extension Waimānalo Irrigation System Project, Waimānalo, Koʻolaupoko District Oʻahu Island, Hawaiʻi [TMK: (1) 4-1-008:080]. The project area corridor extends approximately 1,800 feet (548.6 m) in length by 46 to 66 feet wide (118,800 sq. ft/36210.24 sq. m) and consists of approximately 2.8 acres. The project area is owned by the State of Hawaiʻi.

Archaeological Inventory Survey was performed in order to identify potential historic properties (non-burial and burial), to assess the significance of any newly identified historic properties, to make a project effect determination, and to propose mitigation measures to address the project effect on historic properties, pursuant to Hawaii Administrative Rules (HAR) § 13-284 and HAR § 13-276.

During the survey five exposures of the Historic Kailua Ditch (State Site 50-80-15-4042) were identified. The Historic Kailua Ditch is "...one of the three constituent subdivisions of the [over] 114-year old Waimanalo Irrigation System..." (Drolet and Sinoto 2001:19). Based on feature type, location, and archival research, all features were interpreted as associated with the Historic Plantation-Era (1890 to 1971).

The five exposures of State Site 50-80-15-4042 have been evaluated in accordance with criteria established for the Hawai'i State Register of Historic Places (HAR§13-276 and HAR§13-284) and was found to be significant under the following criteria: Criterion "a", associated with events [e.g., Plantation-Era] (that have made an important contribution to the broad pattern of Hawaiian history) and Criterion "d" (for information content). No additional architectural features were identified on the ground surface or in subsurface contexts

The Archaeological Inventory Survey has been completed with sufficient information collected from State Site 50-80-15-4042. Based on the findings of the current Archaeological InventorySurvey, no further archaeological work is recommended for the proposed undertaking.

ii

# TABLE OF CONTENTS

ABSTRACT	ii
TABLE OF CONTENTS	iii
LIST OF FIGURES	iv
INTRODUCTION	1
CLIMATE	5
SOILS	5
VEGETATION	6
TRADITIONAL SETTLEMENT PATTERNS	8
FRADITIONAL AND HISTORICAL SETTING	9
PRE-CONTACT PERIOD	
THE MĀHELE	15
HISTORIC PERIOD	
PREVIOUS ARCHAEOLOGY	
FIELDWORK EXPECTATIONS ERROR! BOOKMAN	
FIELD METHODOLOGY	
STRATIGRAPHIC TRENCH EXCAVATIONS	31
DISCUSSION AND SUMMARY	49
SIGNIFICANCE ASSESSEMENTS	49
CONCLUSION AND RECOMMENDATIONS	50
REFERENCES	51
APPENDIX A: CHI THRAL MATERIAL INVENTORY	А

# LIST OF FIGURES

Figure 1: USGS Quadrangle (Koko Head 1999) Showing Project Area Location	2
Figure 2: Tax Map Key [TMK (1) 4-1-008) Showing Project Area Location.	3
Figure 3: Google Earth Image (Aerial imagery from Google, Digital Globe dated 1/29/2013)	
Showing Project Area Location.	4
Figure 4: USDA Soil Survey Map (Foote et al. 1972: Sheet Map 67) Showing Project Area	
Location.	7
Figure 5: Ko'olaupoko District Map (Sterling and Summers 1978) Showing Project Area	
Location.	. 14
Figure 6: Hawaii Territory Survey Map of Waimanalo Farm Lots, Waimanalo, Koolaupoko,	
O'ahu, T. H. (Dunn 1954-1955: Reg. Map 4066) Showing Project Area Location	. 18
Figure 7: USGS Quadrangle (Koko Head 1999) Showing Locations of Previously Conducted	
Archaeological Projects in the Vicinity of the Current Project Area	. 21
Figure 8: Google Earth Image (Aerial Imagery from Google, Digital Globe Dated 1/29/2013)	
Showing Stratigraphic Trench Locations and State Site 50-80-15-4042 Exposures	. 24
Figure 9: Plan View Drawing of State Site 50-80-15-4042, Exposure 1	. 27
Figure 10: Photograph of State Site 50-80-15-4042, Exposure 1 Interior Showing Grating and	
Sluice Notch in the North Wall. View to East.	. 28
Figure 11: Plan View Drawing of State Site 50-80-15-4042, Exposure 2	. 29
Figure 12: Photographic Overview of State Site 50-80-15-4042, Exposure 2, West End Showi	ng
Subsurface Section of Historic Kailua Ditch and Drainage Pipe. View to East	. 30
Figure 13: Plan View Drawing of State Site 50-80-15-4042, Exposure 3	
Figure 14: Photographic Overview of State Site 50-80-15-4042, Exposure 3 with Modern Tras	sh.
View to North/Northeast	
Figure 15: Plan View Drawing of State Site 50-80-15-4042, Exposure 4	. 34
Figure 16: Photographic Overview of State Site 50-80-15-4042, Exposure 4. View to South	
Figure 17: Plan View Drawing of State Site 50-80-15-4042, Exposure 5	
Figure 18: Photographic Overview of State Site 50-80-15-4042, Exposure 4. View to North	. 37
Figure 19: Stratigraphic Trench 1, East Wall Profile.	
Figure 20: Photograph of Stratigraphic Trench 1, East Wall Profile. View to East.	
Figure 21: Stratigraphic Trench 2, North Wall Profile.	
Figure 22: Photograph of Stratigraphic Trench 2, North Wall Profile. View to Northeast	
Figure 23: Stratigraphic Trench 3, North Wall Profile.	
Figure 24: Photograph of Stratigraphic Trench 3, North Wall Profile. View to North	
Figure 25: Stratigraphic Trench 4, West Wall Profile.	
Figure 26: Photograph of Stratigraphic Trench 4. West Wall Profile. View to West	. 48

iv

Appendix A A-2

iii

# INTRODUCTION

At the request of Joanne Hiramatsu, of Belt Collins Hawaii, LLC, Scientific Consultant Services, Inc. (SCS) conducted an Archaeological Inventory Survey (AIS) for the proposed Main Line Extension Waimānalo Irrigation System Project, Waimānalo, Ko'olaupoko District O'ahu Island, Hawai'i [TMK: (1) 4-1-008:080]. The project area corridor extends approximately 1,800 feet (548.6 m) in length by 46 to 66 feet wide (118,800 sq. ft./36210.24 sq. m) and consists of approximately 2.8 acres (Figures 1 through 3). The project area is owned by the State of Hawai'i.

The AIS follows an Archaeological Field Inspection which was conducted February 13, 2014 by SCS archaeologist Guerin Tome, B.A., under the direction of Robert L. Spear, Ph.D., Principal Investigator. The field inspection was conducted in order to determine the presence/absence of historic properties. The site visit consisted of a cursory walk-through of the property and the photo-documentation of any encountered historic properties.

The Archaeological Inventory Survey fieldwork was conducted from March 19 through March 21, 2014 by SCS archaeologists Elizabeth Pestana, B.A., and Guerin Tome, B.A., under the direction of Robert L. Spear, Ph.D., Principal Investigator. The AIS was performed in order to identify and document historic properties, to gather sufficient information on these properties, to evaluate the significance of any newly identified historic properties, to determine the project effect on these properties, and to make mitigation recommendations to address possible adverse impacts to identified historic properties, pursuant to Hawaii Administrative Rules (HAR) § 13-284 and HAR § 13-276.

During the survey five exposures of the Historic Kailua Ditch (State Site 50-80-15-4042) were identified. The Historic Kailua Ditch is "...one of the three constituent subdivisions of the [over] 114-year old Waimanalo Irrigation System..." (Drolet and Sinoto 2001:19). Based on feature type, location, and archival research, the exposed portions of the Historic Kailua Ditch (State Site 50-80-15-4042) were interpreted as associated with the Plantation-Era (1890 to 1971).

OAHU

Figure 1: USGS Quadrangle (Koko Head 1999) Showing Project Area Location.

2



# **ENVIRONMENTAL SETTING**

#### PROJECT AREA LOCATION

The Main Line Extension Waimānalo Irrigation System project area is situated in the southeastern portion of the island of O'ahu and on the windward side of the Ko'olaupoko Mountain Range. The project area is located an estimated 1.5 miles (1,812.2 m) southwest of the coastline at an elevation of approximately 120 feet (6.0 to 9.8 m) above mean sea level (amsl). The project area corridor extends approximately 1,800 feet (548.6 m) in length by 46 to 66 feet wide (118,800 sq. ft./36210.24 sq. m) and consists of approximately 2.8 acres (see Figures 1through 3). The project area is owned by the State of Hawai'i.

#### CLIMATE

Temperatures within the *ahupua* 'a of Waimānalo range from the high 50s to the high 80s (degrees Fahrenheit), during the winter months. Winter rainfall ranges from 5 to 15 inches (Armstrong 1983:62, 64). During the summer months, temperatures in Waimānalo Ahupua'a range from the high 60s to the low 90s (degrees Fahrenheit). Rainfall during the summer months can range from 2 to 7 inches (*ibid*).

#### SOILS

According to Foote *et al.* (1972: 34, 63- 64, 49-50, 113; Sheet Map 66 and 67), the project area extends across five Soil Series and is specifically situated within Haleiwa silty clay (HeB) soils, Kaena clay (KaC) deposits, Kawaihapai stony clay loam (KlaB), and Pohakupu silty clay loam (PkB and PkC) soils (Figure 4).

#### Haleiwa Soil Series

Soils of the Haleiwa Series can be found on O'ahu and Moloka'i Islands on alluvial fans and drainages located in coastal areas (Foote *et al.* 1972: 33-34). The soils of the Haleiwa Series developed in alluvium derived from volcanic rock, occur at elevations ranging from sea level to 250 feet amsl in areas with rainfall ranging from 30 to 60 inches annually (*ibid*: 33). The HeB soils are present on 2 to 6 percent slopes, exhibit slow runoff and a slight erosion hazard. Soils of the HeB type are used for the cultivation of sugarcane, pineapple, and vegetables (*ibid*: 34).

#### Kaena Soil Series

Typically, soils of the Kaena Series consist of soils originating in alluvium and colluvium derived from volcanic rock occurring on the islands of O'ahu and Kaua'i Islands. Soils of the Kaena Series can be found in areas with elevations ranging from 50 to 150 feet amsl and

5

receiving between 30 to 45 inches of rainfall annually (Foote *et al* 1972: 49). The KaC soils occur on 6 to 12 percent slopes and exhibit slow runoff and a slight erosion hazard. The KaC soils are likely to be used for sugarcane cultivation and as ranchlands (*ibid*: 50).

# Kawaihapai Soil Series

In general, soils of the Kawaihapai Series are comprised of alluvial deposits that "originated from basic igneous rock" in the humid upland regions of O'ahu and Moloka'i. These well-drained soils can be found in drainage ways and on alluvial fans, in coastal areas elevations extending from sea level to 300 feet amsl (Foote *et al.* 1972:63). The KlaB soils occur on 2 to 6 percent slopes in areas receiving 30 to 50 inches of annual rainfall. Soils of the KlaB soil type contain "enough stones to hinder, but not prevent, cultivation" (*ibid*: 64). Soils of the KlaB soil type exhibit slow runoff and a slight erosion hazard (*ibid*). Typically, the KlaB soils are agricultural soils used in the cultivation of sugarcane, vegetables, and as ranchlands (*ibid*).

#### Pohakupu Soil Series

Soils of the Pahakupu Series typically originate in alluvium eroded from volcanic rock and are well-drained soils occurring on terraces and alluvial fans on O'ahu and Kaua'i Islands (Foote *et al.* 1972:113). Soils of the Pahakupu Series can be found at elevations ranging from 50 to 250 feet amsl in areas receiving 40 to 60 inches of rainfall annually. The PkB soil occurs on 0 to 8 percent slopes and exhibit moderately rapid permeability, slow runoff, and a slight erosion hazard. On O'ahu, PkB soils are used as ranchlands, the cultivation of vegetables, and residential areas (*ibid*: 113).

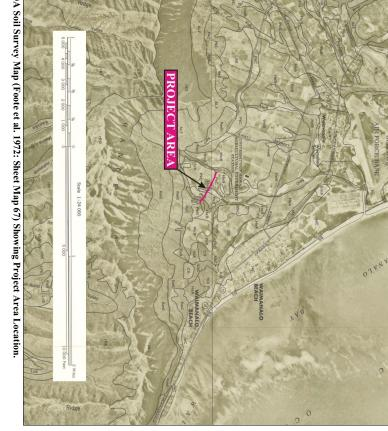
In contrast, the PkC soils occur on steeper (8 to 15 percent) slopes and exhibit slow to medium runoff and a slight to moderate erosion hazard (*ibid*). Soils of the PkC type are used as ranchlands (*ibid*).

# VEGETATION

The vegetation within the project area represents historic events and does not reflect the vegetation pattern prior to contact. The project area was heavily impacted during the Plantation Era and exhibits a landscape covered in secondary growth species. Vegetation in the project area includes Koa Haole (Leucaena leucocephala), Chinese Violet (Asystasia gangetica), White Clover (Trifolium repens), Java Plum (Syzygium cumini), Mountain Naupaka (Naupaka Kuahiwi), Taro (kalo; Colocasia esculenta), Castor bean (Ricinus Communis), medium to tall grasses, various medium to tall trees, and vines.

6

Figure 4: USDA Soil Survey Map (Foote et al. 1972: Sheet Map 67) Showing Project Area Location



# TRADITIONAL SETTLEMENT PATTERNS

Archaeological settlement pattern data suggests that initial colonization and occupation of the Hawaiian Islands first occurred on the windward shoreline areas of the main islands between A. D. 850 and 1100, with populations eventually settling in drier leeward areas during later periods (Kirch 2011). Although coastal settlement was dominant, Native Hawaiians began cultivating and living in the upland kula (plains) zones. Greater population expansion to inland areas began around the 14th century and continued through the 16th century. Large scale or intensive agriculture was implemented in association with habitation, religious, and ceremonial activities.

The Hawaiian economy was based on agricultural production and marine exploitation, as well as raising livestock, and wild plant and bird collecting. During the pre-Contact Period, there were primarily two types of agriculture, wetland and dry land, both of which were dependent upon geography and physiography. River valleys provided ideal conditions for wetland kalo (colocasia esculenta) agriculture that incorporated pond fields and irrigation canals. Other cultigens such as  $k\bar{o}$  (sugar cane, Saccharum officinaruma) and mai'a (bananas, Musa sp.) were also grown and, where appropriate, the production of such crops as 'uala (sweet potato, Ipomoea batatas) occurred. This was a typical agricultural pattern seen during the pre-Contact Period on all the Hawaiian Islands (Kirch and Sahlins Vol. 1, 1992:5, 119; Kirch 1985).

A district (moku) contained smaller land divisions (ahupua'a), which customarily stretched inland from the coast upland into the interior. Extended household groups living within the ahupua'a were therefore able to harvest resources from both the land and the sea. Ideally, this situation allowed each ahupua'a some degree of self-sufficiency by supplying requisite resources from different environmental zones (Lyons 1875:111). The 'ili 'āina or 'ili were smaller land divisions within an ahupua'a. The mo'o'āina were narrow strips of land within an 'ili. The land holding of a tenant or hoa 'āina was called a kuleana (Lucas 1995:40, 77, 61).

Land was considered the property of the king or ali'i 'ai moku. The ali'i 'ai moku was ensured rights and responsibilities to the land, but this did not confer absolute ownership. The king kept the parcels he wanted, his higher chiefs received large parcels from him and, in turn, distributed smaller parcels to lesser chiefs. The maka ainana (literally "people that attended the land) worked the individual plots of land (Pukui and Elbert 1986:224).

8

In Hawai`i, much of the economically valuable coastal lands were preferred for chiefly residence, as these areas were easily accessible resources such as offshore and onshore fish ponds, the sea. In addition, some of the most extensive wet taro lands were located in the coastal regions of the Hawaiian Islands (Kirch and Sahlins Vol. 1, 1992:19). Inland resources necessary for subsistence could easily be brought to the *ali`i* residence. The majority of farming was situated in the lower portions of stream valleys where there were broader alluvial flat lands or on bends in the streams where alluvial terraces could be modified to take advantage of the stream flow. Dry land cultivation occurred in colluvial areas at the base of gulch walls or on flat slopes (Kirch and Sahlins Vol. 2, 1992:59, Kirch 1985).

# TRADITIONAL AND HISTORICAL SETTING

On the southeast end of Kailua is the *ahupua'a* of Waimānalo, a steep sided valley containing one central perennial drainage, Puha Stream that extends to the shallow bay (Tuggle 1994). It is thought that a second drainage, known as Inoa'ole Stream was created around the 1900s by the Waimanalo Sugar Company. The earliest evidence for occupation in Waimānalo appears within the lowlands around A.D. 1000 to 1300 (*ibid.*).

Waimānalo was also ideal for irrigated taro terraces, providing agricultural resources for the support of *ali`i* and their entourage across the Anianinui Ridge in Kailua. Kahekili, the chief of Maui in the late 1700s, stated that Waimānalo was not a good place for battle but only for food and fish (Kamakau 1991). Waimānalo was watered by numerous springs. According to Charles Alona, a life-long resident of Waimānalo, at least nine of the *lo`i* (wetland taro) sections were watered by springs (Handy and Handy 1972:457).

A spring named Kupunakane (Grandfather) was located in the mountains above Waimānalo and on the flat land, was a spring named Kupunawahine (Grandmother). Mary Kawena Pukui (in Handy and Handy 1972:458) recounts a legend associated with these two springs:

The strange, strange thing about these ponds was that on calm, sunny days they begin to cry to each other. Their voices are soft and sounded very much like a woman mourning for her husband. On days that were overcast with clouds in the sky, then the water of the mountain spring changed. The water of the mountain spring became warm and when you drank water in the lowland spring it was cool...

9

Apparently taro was not the only food source produced in Waimānalo, as in the 19th century it was known for 'ulu (breadfruit), ' $\bar{o}hi$ 'a 'ai (mountain apple), kukui, niu (coconut) as well as 'uala (sweet potatoes) and  $k\bar{o}$  in the dryer sections (Tuggle 1994).

#### PRE-CONTACT PERIOD

According to oral accounts, the Waimānalo Ahupua'a was settled during the pre-Contact (pre-1778) Period with small villages, springs, *lo'i* (irrigated taro terraces), religious shrines, and other common site types (Handy and Handy 1972:458; Sterling and Summers 1978:243-255). Oral histories suggest that Kailua and Kāne'ohe Bay were economic and political centers during the later centuries of the pre-Contact period and that Waimānalo played a more minor role (Handy and Handy 1972:457; Dega *et al.* 1998).

According to Handy and Handy (1972:458):

Levi Chamberlain is quoted as reporting in 1828, the location of a small and quite poor fishing village near the beach, toward Makapu'u Point from the present Waimanalo town, just beyond which is there was a pool named Ka-wai-kupanaha where the people got their fresh water. This place has since been covered by the roadway.

Another description of the pool named Ka-waikupanaha was provided by an informant and life-long resident of Waimānalo, Charles Alona (September 22, 1939 in Sterling and Summers 1978: 246):

A spring called Wai-kupanaha was pointed out to us, (in valley mauka of Mill), surrounded by tall taro plants, banana trees and fragrant white gingers, According to Mr. Alona, the Wa i-kupanaha on the west side of Mr. Castle's place was a lele, or a part of this kuleana, so both were given the same name. The upland piece was for taro growing and the piece near the sea was for fishing. The former owners of Wai-kupanaha went inland to raise taro and then to their land by the shore to fish. Both places had water but today only the up land Wai-kupanaha has water,

This Wai-kupanaha could not be tampered with but left as nature made it. A Japanese used a pipe to draw water from here to his house and the water ceased to flow. The Alona's asked him to remove his pipe and as soon as he did so, the water flowed once

10

again in abundance. It still feeds some taro patches below as it did in former times.

Charles Alona, an informant, spoke of another village in Waimānalo (Handy and Handy 1972:458) which was:

...situated on a low hill across from Waimanalo Beach Park. This was settled by folk from Molokai, hence the name: Pu'u o Molokai. These people held themselves apart from the people of Waimanalo. If a girl born there married a Waimanalo man, she had to leave Pu'u o Molokai. But gradually the Molokai people were absorbed by Waimanalo.

Although the *ahupua* 'a of Waimānalo, which literally means potable or drinkable water, only had one stream, much of the valley once was planted in taro (Sterling and Summers 1978:243), as this area had numerous springs from which water was obtained. Handy and Handy (1972:457) note that in 1935 there was evidence of "old *lo`i*" located inland. Edward Niaupio, (a local resident) knew of nine named "...terrace sections whose water came from small streams and springs flowing out of the high mountain range (Handy 1940:100). According to Mr. Niaupio, the terraces extended for 1.5 miles "from below Puu Loa well toward Puu o Kona" and were positioned in a semi-circle at the base of the Ko`olaupoko Mountain Range (*ibid*).

According to legend, there were two named springs in Waimānalo Ahupua`a. One account printed in the *Hoku o Hawaii*, March 11, 1930 (in Handy and Handy 1972:458) states that:

The [spring] called Kupunakane [Grandfather] is way up in the mountains. The spring called Kupunawahine [Grandmother] is a spring way down on the level land. The strange, strange thing about these ponds was that on calm, sunny days they began to cry out to each other. Their voices are soft and very much like a woman mourning her husband. On days that were overcast with clouds in the sky, then the water of the mountain spring changed. The water of the mountain spring became warm and when you drank the water in the lowland spring it was cool, according to their legend.

Charles Alona, an informant, told Handy and Handy (1972:458) of two additional springs which were well-known in Waimānalo Ahupua'a:

...Wai-kupunaha was the name of a spring (*mauka* of the plantation mill) surrounded by tall taro plants, banana trees, and fragrant white gingers.

11

This was a *lele* (section of land) which had its counterparts on the seashore, where the owner of the *kuleana* [property] that included the upland and shore-side areas lived. There was fresh water also on the piece by the sea. And at Olomana above the sugar mill there was a fine old spring. This area was then thickly populated. There was another spring across the road from what is now Bellows Air Force Base. Near this is Maha'ilua, another thickly populated place.

McAllister (1933:192) noted Pahonu Pond (McAllister Site 383-A; State Site 50-80-15-1037) which was located adjacent to the E.O. [Wall] property in Waimānalo (Sterling and Summers 1978:249), near the present-day Sea Life Park. The pond was described as a "sea pond" (Handy and Handy 1972:458) measuring 500 feet in length by 50 feet wide. McAllister (1933:192) stated that "[a] line of stones, submerged at high tide, but visible at low tide, indicates its former extent. Turtles are said to have been kept in the pond for the use of the alii." This "enclosure for turtles" was described by Charles Alona, an informant, (in Sterling and Summers 1978:249) as:

Pa-honu, an enclosure for turtles that was once located back of Mrs. Wall's present home.

There was once a chief who was so fond of turtle meat that he ordered a sea wall built to keep captured turtles from escaping. Every turtle caught by a fisherman was put into this enclosure. No one else was allowed to partake of turtle meat under penalty of death. No one dared to eat turtle as long as the old chief lived.

Several *heiau* are known to have been located in Waimānalo Ahupua'a (McAllister 1933:190-195), which typically suggests a relatively substantial, resident population during the pre-Contact Period. A large structure (ca. 130 x 110 ft.) located south (*mauka*) of the current project area (Figure 5) was said to have been a *heiau* (Site 24). The possible *heiau* was reported by Mr. Murdoch, an informant on February 21, 1958 (Sterling and Summers 1978:247). According to Sterling and Summers (*ibid*):

Heavy underbrush prevented detailed inspection. Northwest wall appears to be in fairly good state of preservation. "Makai wall is badly damaged." This is the area which is on the accessible side.

12

McAllister's Site 382, located north of the current project area (see Figure 5), was a small heiau (ca. 50 x 90 ft.) situated in an area known as Pohakunui. According to McAllister (1933: 191), the heiau "...was built on the crown of a little hill, at the foot of the palis (sic) on the mountainward edge of the cane field just back of the Waimanalo mill. The site is in fairly good preservation, and the low walls which follow the contours are practically intact..."

Local resident, E.P. Kaniaupio reported a large (ca. 250 x 130 ft.) unnamed *heiau* (McAllister's Site 381) situated on the "...Waimanalo side of Olomana, on the edge of the Waimanalo cane field facing Koolau Range" (McAllister 1933: 191; see Figure 5).

Another indication of the significance of Waimānalo Ahupua'a during the pre-Contact Period was known as Haununaniho (McAllister's Site 383), a *pu'uhonua* or place of refuge, located "near the seaside of the mill" in Waimānalo (McAllister 1933:191). According to McAllister (*ibid*):

A small hill said to have been famous in older days a place of refuge (*puuhonua*). It is said that as soon as one side knew there was no hope for victory in the battle being fought, the wisest course was to flee as rapidly as possible to Haununaniho, for all the chiefs recognized the sacredness of this hill and the lives of those who reached this elevation were spared.

Several *ko'a*, or fish shrines, (Site 22) are located along the coast and on the larger adjoining islands of Waimānalo (Sterling and Summers 1978:251, 252, 255; Drolet and Sinoto 2001).

Traditional Hawaiian burials have been documented near the shore in sandy deposits at Bellows Air Force Station and at Waimānalo Bay State Recreation Park. Oral tradition also alludes to burials in caves in the Ko'olau cliffs (Sterling and Summers 1978: 250).

Figure 5: Ko`olaupoko District Map (Sterling and Summers 1978) Showing Project Area Location KOOLAUPOKO 14 0

13

# THE MĀHELE

In the 1840s, traditional land tenure shifted drastically with the introduction of private land ownership based on western law. While it is a complex issue, many scholars believe that in order to protect Hawaiian sovereignty from foreign powers, Kauikeaouli (Kamehameha III) was forced to establish laws changing the traditional Hawaiian economy to that of a market economy (Kame eleihiwa 1992:169-70, 176; Kelly 1983:45, 1998:4; Daws 1968:111; Kuykendall 1938 Vol. I: 145). The Māhele of 1848 divided Hawaiian lands between the king, the chiefs, the government, and began the process of private ownership of lands. The subsequently awarded parcels were called Land Commission Awards (LCAs). Once lands were thus made available and private ownership was instituted, the *maka 'āinana* (commoners), if they had been made aware of the procedures, were able to claim the plots on which they had been cultivating and living.

These claims did not include any previously cultivated land, 'okipū, stream fisheries, or many other resources necessary for traditional survival (Kelly 1983; Kame'eleihiwa 1992:295; Kirch and Sahlins 1992). If occupation could be established through the testimony of two witnesses, the petitioners were awarded the claimed LCA and issued a Royal Patent after which they could take possession of the property (Chinen 1961:16).

At the time of the Māhele in 1848, 147 *kuleana* were claimed in the *ahupua'a* of Waimānalo (Waihona 'Aina Database 2014). Land Commission Awards (LCAs) refer to the lands used for the cultivation of bananas, possibly sweet potato, the presence of taro fields and fish in the *lo'i* ponds. Tuggle's (1994:4) map of the *ahupua'a* of Waimānalo places the tarogrowing LCAs along the upper tributaries originating from Pu'u Lanipu, extending down towards the coast and ending where they join to form a single Puha Stream. Sweet potato was grown near Pu'u o Moloka'i (*ibid.*).

A search of the Waihona 'Aina Database (2014), and the REDI Realty Tax Map Key indicated no Land Commission Awards (LCA) were located within the project area. However, based on the location and the availability of fresh water, there is a good chance that the project area may have been under cultivation during the pre-Contact Period. The general Waimānalo Plain area was known to be a place of wet-land taro farming, and terraces and water diversion features were reported in oral history accounts (Handy 1940), especially further up the slope in

higher land south and southwest of the project area. Archaeologists have confirmed the presence of such agricultural features in the Waimānalo Ahupua'a.

# HISTORIC PERIOD

An Englishman by the name of Thomas Cummins had arrived in the islands around 1828. He married a High Chiefess, Kaumakaokane, and received an estate of Crown lands in Waimānalo (Hammatt and Shideler 2004). Twenty-two years later, Kauikeaouli (Kamehameha III) leased the entire *ahupua* a of Waimānalo to him for a period of 50 years (*ibid.*). Cummins, and his son John, developed a cattle and horse ranch named the Mauna Loke (Mt. Rosa) where Hawaiian royalty was often entertained (*ibid.*). The introduction of ranching activities brought an end to traditional agriculture in the valley, as indicated by a description of Waimānalo Ahupua'a in the year 1847 (published in the Ka Hoonanea o Ka Manawa, Kuokoa, October 26, 1906, in Sterling and Summers 1978:244) paints a vivid picture of the valley:

....filled with breadfruit, mountain apples, kukui and coconut trees. There were taro patches, with banks covered with ti and wauke plants. Grass houses occupied the dry lands, a hundred of them there and sweet potatoes and sugar cane were much grown....The whole ahupua'a of Waimanalo was leased to white men except the native kuleanas and because the cattle wandered over them... [t]he taro patches that were neatly built at the time when the chiefs ruled over the people and the land, were broken up. The sugar cane, ti, and wauke plants were destroyed. The big trees that grew in those days, died because the roots could not get moisture. The valley became a place for animals.

As the natives left the land, the Cummins Estate bought their *kuleana* in Waimānalo, gaining some 200 additional acres of land (Hammatt and Shideler 2004). Cummins allowed Chinese rice farmers use of the terraces previously growing taro. They grew not only rice, but also sugar cane which, by 1876 with the Reciprocity Treaty, had become the way of the future. John Cummins built a sugar mill and landing pier in the 1880s and sublet his land to the Waimanalo Sugar Company, the majority shares of which he owned.

William Jarrett purchased 670 acres in the upper reaches of the 'ili of Maunawili from the government in 1849, which in turn, was sold to Henry Sawyer in 1855 along with all the *kuleana* lands, to which Sawyer continued to add, eventually forming the Maunawili Ranch (Brennan 2009). The ranch was sold in 1869 to Maria Hio Adams Boyd, the granddaughter of a close advisor to Liholiho (Kamehameha II) (*ibid.*). The ranch stayed in the Boyd family until the Boyd's sold their ranch in 1893 to William Irwin, who became a partner of Claus Spreckels, the

15

16

so-called "Sugar King" (Adler 1966 in 1880 Brennan 2009). With the addition of the Boyd's ranch, Irwin and Spreckels controlled the processing of the majority of the sugar yield in Hawai'i, including Waimanalo Sugar Company (WSC) (*ibid.*). Once Irwin gained control of WSC, he developed a ditch system to divert water from Maunawili to Waimānalo for its sugar needs.

The early 1900s saw the development of a railroad for transporting cane to the pier in Waimānalo, and general expansion of the successful sugar cane venture. John Cummins sold his shares in the W.S.C. in 1894 and with his death in 1913; his estate sold the remaining lands and leases to W.S.C. (Brennan 2009).

More recently, most of the Waimānalo Plain was under commercial sugar cane production, and this would have had a dramatic effect on any traditional sites or features located on or under the ground surface. The Waimanalo Sugar Company, one of the smallest and least successful in Hawai'i, was established in 1878 and closed in 1947 (Wilcox 1996; Dorrance and Morgan 2000). Historical photographs and maps (Figure 6) indicate vast areas of inland Waimānalo under cane cultivation.

Ranching activities occurred throughout Waimānalo after sugarcane (Cowan-Smith and Stone 1988). Horse ranching continues to be popular in Waimānalo, although its effects on the landscape and on historic properties are less significant than sugar cane.

# PREVIOUS ARCHAEOLOGY

Numerous archaeological projects have been conducted along the Waimānalo shoreline, the great majority of which took place within Bellows Air Force Station/ Marine Corps Training Area Bellows (see Dega 2003). The military installation is situated about a mile to the east of the subject project area. The geomorphology and sediments of Bellows are different from the subject property, but the range and density of traditional sites are impressive. A minimum of 23 sites have been designated state site numbers at Bellows, ten of which are pre-Contact to late 19<sup>th</sup> century sites. These include habitations, burials, *heiau*, workshop areas, midden, and possible agricultural features. Another nexus of investigations has Waimānalo Bay State Recreation Park,

17

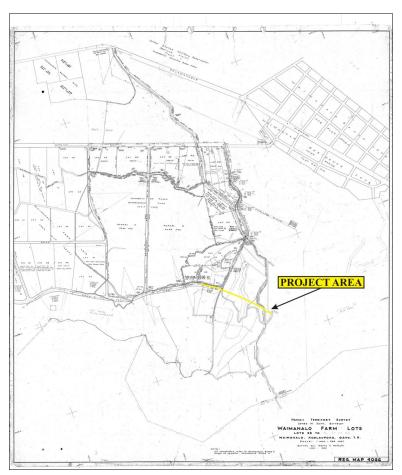


Figure 6: Hawaii Territory Survey Map of Waimanalo Farm Lots, Waimanalo, Koolaupoko, O'ahu, T. H. (Dunn 1954-1955: Reg. Map 4066) Showing Project Area Location.

18

located south of Bellows; findings included a buried traditional cultural layer (Davis 1976) and human burials (Pearson 1971). The locations of selected previously conducted archaeological projects located in the vicinity of the current project are shown in Figure 7.

A handful of studies have been conducted in Waimānalo town itself. In 1993 an archaeological assessment was made for the Job Corps Center site on Hīhīmanu Street; no cultural resources were identified (Sinoto 1993). In 1994 Archaeological Monitoring on the same parcel yielded negative findings for historic properties (Pantaleo 1994).

In 2001, Aki Sinoto Consulting, Inc. conducted an Archaeological Inventory Survey at Board of Water Supply Well III, Waimanalo, Ko'olaupoko, O'ahu [TMK: (1) 4-1-08:05, 79, & 80] (Drolet and Sinoto 2001). During the survey, two archaeological sites were identified: State Site 50-80-15-4042, which consisted of portions of the Historic Kailua Ditch, a component of the well-known Waimanalo Irrigation System; and State Site 50-80-15-5876, a possible remnant of a railroad berm and two stacked-stone structures.

In 2002, Cultural Surveys Hawai'i conducted an Archaeological Inventory Survey on a 6-acre parcel on Ahiki Street as part of improvements to the USDA Hawai'i Fruit Fly Production Facility; one historic site (the Tai-Lee Ditch, State Site 50-80-15-6427) was identified (Hammatt *et al.* 2002). In 2003, Cultural Surveys Hawai'i conducted an Archaeological Inventory Survey on a 9-acre parcel adjacent to the Hammatt *et al.* (2002) project area, no archaeological resources were identified (Hammatt *et al.* 2003).

In 2004, Cultural Surveys Hawai'i conducted a lot feasibility study on two parcels discussed in the included the above-mentioned Hammatt *et al.* (2002) and Hammatt *et al.* (2003) project areas (Monahan 2004). The Monahan (2004) feasibility study concluded that archaeological sites, if present, would be most likely to exist near water sources such as the tributary stream at the western end of the current project area. In 2006, SCS Tome *et al.* 2006) conducted an Archaeological Assessment of the parcels discussed in Hammatt *et al.* (2002), Hammatt *et al.* (2003), and Monahan (2004). The Tome *et al.* (2006) study consisted of a surface survey and subsurface testing; no cultural resources were reported.

In 2010, Cultural Surveys Hawai'i conducted Archaeological Monitoring was conducted at Waimanalo Elementary and Intermediate School during excavations for wastewater improvements; no historic sites were identified (Hunkin *et al.* 2010). In 2010, McElroy (2010) conducted archaeological monitoring for fiber optic installation along portions of Hīhīmanu

19

Street, Kaka'ina Street, Waikupunaha Street, and Mekia Street; no cultural resources were reported. In 2013, Scientific Consultant Services, Inc. conducted Archaeological Monitoring of the mechanical excavation of six trenches in the northeast end of the Department of Hawaiian Home Lands Kakaina Residential Subdivision, located in Waimānalo, Waimānalo Ahupua'a, Ko'olaupoko District, O'ahu Island (TMK: 4-1-08:010, 081, 091); no historic properties were identified (Hazlett and Spear 2013).

20

# FIELDWORK EXPECTATIONS

Based on the location of the project area and the findings of previous archaeological work in the general area, expected findings included portions of the Historic Kailua Ditch, which is a component of the well-known Waimanalo Irrigation System (State Inventory of Historic Places [SIHP] No. 50-80-15-4042) (Neller 1980), as well as historic sites and artifacts associated with the Historic Plantation -Era.

Additional potential site types that were expected to be encountered within the current project area included pre-Contact and early Historic Period habitation sites, artifacts, and (possibly) burials. Almost every additional archaeological study through the years has added new, previously unrecorded, agricultural features to the growing list of valley sites.

# METHODOLOGY

# FIELD METHODOLOGY

The AIS follows an Archaeological Field Inspection which conducted February 13, 2014 by SCS archaeologist Guerin Tome, B.A., under the direction of Robert L. Spear, Ph.D., Principal Investigator. The field inspection was conducted in order to determine the presence/absence of historic properties. The AIS was performed in order to identify and document historic properties, to gather sufficient information on these properties, to evaluate the significance of any newly identified historic properties, to determine the project effect on these properties, and to make mitigation recommendations to address possible adverse impacts to identified historic properties, pursuant to Hawaii Administrative Rules (HAR) § 13-284 and HAR § 13-276.

The AIS fieldwork was conducted from March 19through March 21, 2014, by SCS Archaeologists Elizabeth Pestana, B.A., and Guerin Tome, B.A., under the direction of Robert L. Spear, Ph.D., Principal Investigator.

Multiple field tasks were completed during the current Archaeological Inventory Survey. First, pedestrian survey was conducted in order to identify archaeological sites and assess the proposed project area geographical/physiographical features. Fieldwork was comprised of a

22

systematic pedestrian survey covering 100 percent of the project area. Transect spacing of 7 to 10 meters (23 and 33 feet) intervals, on each side of the proposed 1,800 foot long ditch line, was employed, as ground visibility was moderate. Once archaeological features were located, they were marked with biodegradable flagging tape. During the pedestrian survey, results were compiled on standard graphing paper as well as with digital photography. Each feature was given an SCS temporary feature designation (e.g., T-1) and plotted on a United States Geological Survey (USGS) map with a handheld Garmin GPS Map 60 CSx global positioning system (GPS) unit. The datum and coordinate system used for the GPS unit was NAD83 and UTM (Universal Transverse Mercator). True north compass orientation was also employed. All measurements were recorded in metric. The individual exposures of the Historic Kailua Ditch were also documented in plan-view. The site boundary was primarily determined by feature architecture boundaries. Visible exploration on the exterior of the features did not produce cultural materials and thus, each feature recorded herein was defined by their exterior architecture.

Representative plan view sketches showing the location and morphology of identified features were compiled and illustrated. Photographs were taken of all subsurface features and are presented with the associated feature in the Archaeological Inventory Survey Results section.

# EXCAVATION METHODOLOGY

To supplement the surface pedestrian survey, limited excavation was conducted during the current Archaeological Inventory Survey. Excavation efforts were not focused on surface architecture, as the surface architecture was interpreted as associated with Historic Period agriculture and excavation of the features would not have provided additional information. Excavation focused on identifying subsurface archaeological cultural materials, subsurface features, and human influence to strata. A total of four stratigraphic trenches (ST-1 through ST-4) were manually excavated at State Site 50-80-15-4042 (Figure 8). Standard excavation and recording procedures were used during the project. All excavated material was screened through 1/4" and 1/8" inch wire mesh and visually inspected for the presence of cultural material. Equipment utilized to perform these excavations included shovels, trowels, whisk brooms, and metric tape measures.

Soil stratigraphy encountered during excavation was documented utilizing metric graph paper and United States Department of Agriculture (USDA) Munsell (2000) soil color charts.

Figure 8: Google Earth Image (Aerial Imagery from Google, Digital Globe Dated 1/29/2013) Showing Stratigraphic Trench Locations and State Site 50-80-15-4042 Exposures.

24

- STATE SITE 50-80-15-404: EXPOSURE NUMBER oogle earth

23

Stratigraphic profiles were completed for ST-1 through ST-4. All stratigraphic profiles were drafted for presentation in the AIS report. The stratigraphic profiles of the four excavated stratigraphic trenches are presented in the Stratigraphic Trench Excavations section.

Identified, portable archaeological materials were collected and recorded with applicable provenience and placed in plastic and paper bags for laboratory analysis (Appendix A). It should be noted that all plastic material (*i.e.*, bags, sheets, pvc pipes, etc.) were interpreted as Modern and were not collected. Additional cultural materials were interpreted as Modern based on context, manufacturer stamps, method of construction, material, etc., and these materials were not collected.

#### CURATION

Scientific Consultant Services, Inc. will curate all collected materials until the AIS work has been completed, reviewed, and accepted by the SHPD. All materials gathered during this project (including documentation) are ultimately the property of the client, who may request their transfer subsequent to the acceptance of the final AIS report.

# INVENTORY SURVEY RESULTS

During the survey five exposures comprising one discontinuous segment of the Historic Kailua Ditch (State Site 50-80-15-4042) were identified. The Historic Kailua Ditch is "...one of the three constituent subdivisions of the [over] 114-year old Waimanalo Irrigation System (Drolet and Sinoto 2001:19). Based on feature type, location, and archival research, the exposed portions of the Historic Kailua Ditch (State Site 50-80-15-4042) were interpreted as associated with the Plantation-Era (1890 to 1971).

The Historic Kailua Ditch is located roughly perpendicular to the southwest (mauka)/northeast (makai) trending slope partially crossing the slope at the southwest end of the project area corridor. The ditch has been breached in several surface locations and the exposed concrete construction is cracked and dislocated at the road-side flume. In general, the five ditch exposures can be evaluated as in fair to poor physical condition. The five exposures of the Historic Kailua Ditch (State Site 50-80-15-4042) are individually described below.

25

#### HISTORIC KAILUA DITCH (STATE SITE 50-80-15-4042), EXPSOSURE 1 (E1)

GPS Coordinates: 633632 E/2359337 N Integrity: Altered Condition: Fair Age: Historic

Form: Subsurface Intake with Sluice Gate Function: Historic Agriculture

Historic Kailua Ditch, Exposure 1 (E1) consists of a rectangular, concrete-lined segment of the Historic Kailua Ditch. Exposure 1 consists of measures 2.6 by 2.0 by 0.60-0.82 m deep and is oriented along a northwest/southeast axis at a bearing of 100/280 degrees, Magnetic. Exposure 1 was constructed below existing surface/grade and includes a diamond plating cover. The surface portion of the E1 construction is partially buried. The exposed construction, which extends below grade, exhibits metal framing on the top edge. This structure was form-constructed in place with mortared mason slabs (Figures 9 and 10).

# HISTORIC KAILUA DITCH (STATE SITE 50-80-15-4042), EXPSOSURE 2 (E2)

GPS Coordinates: 633775 E/2359249 N Integrity: Altered Condition: Fair Age: Historic

Form: Concreted Flume Intersection Function: Historic Agriculture

Historic Kailua Ditch, Exposure 2 (E2) was constructed of mason-pour forms and brick. The walls were formed against *in situ* soils. A horizontal seam bisects the wall across the center, possibly indicating two separate pours for finished wall heights (Figures 11 and 12). Exposure 2 is oriented along a northwest/southeast axis at a bearing of 138/318 degrees, Magnetic. The exterior of E2 measures 13.0 by 1.55, with a wall thickness of 15 to 25 cm. The interior of E2 measures 3.40 by 1.0 m. This section of the Historic Kailua Ditch has been impacted by modifications including an intersecting concrete ditch. This section, also, appears to have been poorly constructed as exemplified in the exterior form of the walls and the cracks in/on the wall interior. This exposure of the ditch extends below a southeast/northwest trending paved road and continues to the south as an excavated earthen ditch. Historic materials consisting of limestone coral road bedding used in the construction of the ditch and the surrounding infrastructure were observed on the ground surface and on the interior bottom surface of the ditch. Another suggested rational for the presence of limestone in the project area is that limestone was utilized in commercial sugarcane production to lower the pH of the soils and decrease the acidity of the soils.

26

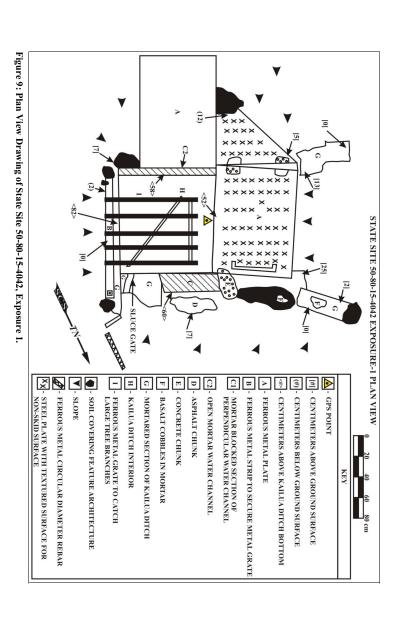




Figure 10: Photograph of State Site 50-80-15-4042, Exposure 1 Interior Showing Grating and Sluice Notch in the North Wall. View to East.

28

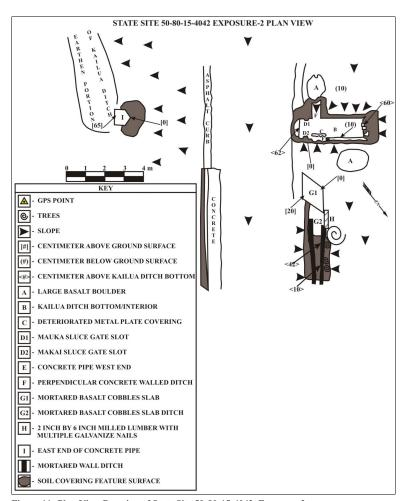


Figure 11: Plan View Drawing of State Site 50-80-15-4042, Exposure 2.



Figure 12: Photographic Overview of State Site 50-80-15-4042, Exposure 2, West End Showing Subsurface Section of Historic Kailua Ditch and Drainage Pipe. View to East.

30

Appendix A A-17

29

# HISTORIC KAILUA DITCH (STATE SITE 50-80-15-4042), EXPSOSURE 3 (E3)

GPS Coordinates: 633773 E/2359213 N Integrity: Altered Condition: Fair Age: Historic

Form: Earthen Ditch Channel Function: Historic Agriculture

Historic Kailua Ditch, Exposure 3 (E3) consists of a north/south (355/175 degrees, Magnetic) trending, linear, excavated earthen depression (4.0 x 3.0 x by 0.50 m deep) located at the base of a steep east facing embankment below the main road. A pvc pipe (10-inch diameter) was visible in a portion of this segment of the ditch (Figures 13 and 14). Scattered modern trash on the surface of the feature included aluminum cans, plastic beverage cups, glass sherds, metal fragments, and a section of corrugated metal sheeting.

# HISTORIC KAILUA DITCH (STATE SITE 50-80-15-4042), EXPSOSURE 4 (E4)

GPS Coordinates: 633956 E/2359033 N Integrity: Altered Condition: Fair to Poor Age: Historic

Form: Earthen Ditch Channel Function: Historic Agriculture

Historic Kailua Ditch, Exposure 4 (E4) consists of a northwest/southeast trending (174/354 degrees, Magnetic) excavated earthen section of the ditch located at the base if a shallow embankment (Figures 15 and 16). Exposure 4 measures 4.0 by 4.0 m with a maximum depth of 0.40 m on the east side. A pvc pipe (10-inch diameter) was visible in a portion of this segment of the ditch and breaches the ditch at multiple locations.

# HISTORIC KAILUA DITCH (STATE SITE 50-80-15-4042), EXPSOSURE 5 (E5)

GPS Coordinates: 634031 E/2358981 N Integrity: Altered Condition: Poor Age: Historic

Form: Earthen Ditch Channel Function: Historic Agriculture

Historic Kailua Ditch, Exposure 5 (E5) consists of a southwest/northeast trending excavated earthen section of the ditch. Exposure 5 was not well-defined and the area is overgrown with tall grasses, vines, and variety of shrubs forming the ground cover (Figures 17 and 18). This section of the ditch is partially level where the west bank/berm would be. In addition, a barbed wire fence extends along the interior of the east bank of the ditch.

# STRATIGRAPHIC TRENCH EXCAVATIONS

During the inventory survey four stratigraphic trenches were manually excavated utilizing pick axes, shovels, and trowels. Stratigraphic testing was not conducted of the identified features. All of the features identified during the survey were interpreted as Historic features associated with the Historic Kailua Ditch. Thus, excavation of these features would not provide

31

STATE SITE 50-80-15-4042 EXPOSURE-3 PLAN VIEW r© SLOPE A D (15-20 FEET) SLOPE SLOPE T  $\mathbf{C}$ H В o AT LEAST 30 cm DIAMETER GPS POINT @ KOA HAOLE TREES SLOPE CENTIMETER ABOVE KAILUA DITCH BOTTOM

32

Figure 13: Plan View Drawing of State Site 50-80-15-4042, Exposure 3.



Figure 14: Photographic Overview of State Site 50-80-15-4042, Exposure 3 with Modern Trash. View to North/Northeast.

33

34

Figure 15: Plan View Drawing of State Site 50-80-15-4042, Exposure 4.



Figure 16: Photographic Overview of State Site 50-80-15-4042, Exposure 4. View to South.

35

36

Figure 17: Plan View Drawing of State Site 50-80-15-4042, Exposure 5.



7.7

additional information. Tested areas consisted of areas where human activity was thought to have occurred (see Figure 8). Stratigraphic Trench 1 was placed on a modified earthen bench that suggested the presence of *lo`i* soils. Stratigraphic Trench 2 was placed in an area thought to contain historic cultural materials associated with the construction of the Historic Kailua Ditch. Stratigraphic Trench 3 was placed in a swale which suggested the presence of *lo`i* soils or habitation deposits. Stratigraphic Trench 4 was placed in a level ground surface which suggested the presence of habitation deposits.

No traditional or historic cultural materials, deposits, artifacts, or midden were identified during excavation. The identified cultural materials, which were collected from the stratigraphic trench excavations, consisted of the following non-diagnostic materials: one piece of plastic pvc pipe fragment, one sawn tree branch fragment, three pieces of basalt construction gravel, 4 pieces of limestone pebbles, charcoal flecking, six ferrous metal nails, two possible ferrous nails, 1 non-ferrous metal washer, one non-diagnostic black, hard, plastic fragment, one whiteware tile fragment, and one whiteware sherd. One diagnostic marine invertebrate, which laboratory analysis identified as Gastropoda: *Trochus intextus*, was collected (see Appendix A).

# STRATIGRAPHIC TRENCH 1 (ST-1)

Stratigraphic Trench 1 was placed on a modified earthen bench that suggested the presence of *lo'i* soils. Stratigraphic Trench 1 (ST-1) measured 1.0 m long by 0.5 m wide with a minimum depth of 25 centimeters below surface (cmbs) and a maximum depth of 34 cmbs. Stratigraphic Trench 1 was placed on level ground within a slightly undulating agricultural field and oriented along a north/south axis (186/6 degrees, Magnetic). Cultural materials consisting of coral/sandstone, basalt gravel, white plastic pvc pipe were observed within ST-1 at 8 to 10 cm bs. The white pvc pipe was collected as it was initially thought to be a possible ceramic sherd. During lab analysis the material was identified as pvc pipe (see Appendix A). No traditional or definitive historic artifacts were encountered in ST-1. Two stratigraphic layers were identified in ST-1 (Figures 19 and 20). The stratigraphic layers are described below.

Layer I (0-11/13 cmbs) consisted of dark brown (7/.5YR 3/3, moist semi-compact clay loam with micro roots and rootlets and an approximately 15 percent basalt cobble and limestone gravel content. Layer I was interpreted as an agricultural deposit as the lower boundary was fairly uniform and gradual. The following non-diagnostic cultural materials identified in Layer I: plastic pvc pipe, sawn tree branch fragment, basalt construction gravel, and limestone pebbles. No traditional or definitive historic artifacts were encountered in Layer I.

Layer II (11/13-25/34 cmbs) consisted of dark brown (7.5YR 3/3, moist) semi-compact loamy clay. Layer II was culturally sterile.

38

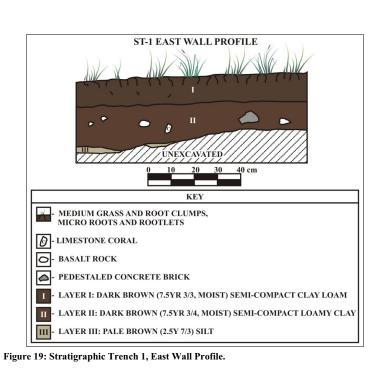


Figure 20: Photograph of Stratigraphic Trench 1, East Wall Profile. View to East.

40

39

#### STRATIGRAPHIC TRENCH 2 (ST-2)

Stratigraphic Trench 2 (ST-2) was placed on an approximately 15 to 20 degree, west to east trending downslope in close proximity of State Site 50-80-15-4042, Exposure 2, in an effort to identify historic cultural materials associated with the construction of the ditch in subsurface contexts. The northwest corner of ST-2 is located approximately 3.8 m, at a compass bearing of 260 degrees, Magnetic from State Site 50-80-15-4042, Exposure 2. Stratigraphic Trench 2 measured 1.0 m long by 0.5 m wide with a minimum depth of 60 centimeters below surface (cmbs) and a maximum depth of 70 cmbs and was oriented along a north/south axis (90/270 degrees, Magnetic). Cultural materials consisting of limestone pebbles were present in ST-2 (see Appendix A). No traditional or definitive historic artifacts were encountered in ST-2 (see Appendix A). Three stratigraphic layers were identified in ST-2 (Figures 21 and 22). The stratigraphic layers are described below.

Layer I (0-10 cmbs) consisted of semi-loose black (10 YR 2/1, moist) loam with grass roots. As the lower boundary no Layer I was diffuse, Layer I was interpreted as a natural stratum containing limestone pebbles that rolled downslope. Limestone pebbles associated with roads were observed in the project area. No traditional.

Layer II (10-40 cmbs) consisted of semi-compact, dark brown (7.5YR 3/3, moist) clayey loam containing grass and tree roots. Layer II contained limited charcoal flecking. An *in situ* sample of the charcoal flecking was collected at 42 cmbs. Due to the presence of a diffuse lower boundary, Layer II was interpreted as a natural stratum and the charcoal was interpreted as originating upslope and washing downslope. Layer II was culturally sterile.

Layer III (40-70 cmbs) consisted of compact, dark reddish (5YR 3/3, moist) clayey silt with few tree roots. Layer III was culturally sterile. Layer III was interpreted as a natural stratum, as Layers I and II were natural strata. Layer III was culturally sterile.

# STRATIGRAPHIC TRENCH 3 (ST-3)

Stratigraphic Trench 3 (ST-3) was placed at the base of a swale which was thought may yield lo  $\dot{i}$  soils or evidence of habitation. Stratigraphic Trench 3 (1.0 m long by 0.5 m wide with a maximum depth of 20 cmbs. Stratigraphic Trench 1 was placed at the north edge of a fallow agricultural field and oriented along a north/south axis (8/188 degrees, Magnetic). No cultural materials were present in ST-3. Two stratigraphic layers were identified in ST-3 (Figures 23 and 24). The stratigraphic layers are described below.

Layer I (0-7cmbs) consisted of dark brown (7/.5YR 3/3, moist semi-compact clay loam with micro roots and rootlets Layer I was interpreted as an agricultural deposit as the lower boundary was fairly uniform and gradual. Layer I was culturally sterile.

41

ST-2 NORTH WALL STRATIGRAPHIC PROFILE

III

UNEXCAVATED

O 10 20 30 40 cm

KEY

I - LAYER I: BLACK (10YR 2/I, MOIST) LOAM WITH GRASS ROOTS

II - LAYER II: DARK BROWN (7.5YR 3/3, MOIST) CLAYEY LOAM WITH GRASS

III - LAYER III: DARK REDDISH BROWN (5YR 3/3, MOIST) CLAYEY SILT

42

Figure 21: Stratigraphic Trench 2, North Wall Profile.



ST-3 NORTH WALL PROFILE

Appendix A A-24

Figure 22: Photograph of Stratigraphic Trench 2, North Wall Profile. View to Northeast.

43





Layer II (10-20 cmbs) consisted of dark brown (7.5YR 3/3, moist) semi-compact loamy clay. Layer II was culturally sterile.

#### STRATIGRAPHIC TRENCH 4 (ST-4)

Stratigraphic Trench 4 (ST-4) was placed on a level, slightly raised area (80 cm diameter) which was thought may yield evidence of habitation. Stratigraphic Trench 4 measured 1.0 m long by 0.5 m wide with a minimum depth of 37 centimeters below surface (cmbs) and a maximum depth of 40 cmbs and was oriented along a west/east axis (000/180 degrees, Magnetic). Cultural materials consisting of ferrous metal nails, possible ferrous metal nails, nonferrous metal washer, whiteware tile fragment, whiteware plate base sherd, and one diagnostic marine invertebrate, which laboratory analysis identified as Gastropoda: *Trochus intextus*, was collected (see Appendix A). No traditional or definitive historic artifacts were encountered in ST-4 (see Appendix A). Four stratigraphic layers were identified in ST-4 (Figures 25 and 26). The stratigraphic layers are described below.

Layer I (0-16 cmbs) consisted of semi-loose dark brown (7.5YR 3/3, dry) sandy loam with grass roots. The lower boundary was solid. The following non-diagnostic cultural materials were observed, not collected: basalt gravel and limestone chunks. The following non-diagnostic cultural materials were collected: ferrous metal corroded, flat, circular-head nails, and a white pvc fragment. No traditional or definitive historic artifacts were encountered in Layer I.

Layer II (16-26 cmbs) consisted of semi-compact, very dark grayish brown (7.5YR 3/2, dry) loamy clay containing few grass roots. The lower boundary was solid. The following non-diagnostic cultural materials were collected from Layer II: corroded, ferrous metal flat head circular diameter nails, a whiteware tile sherd, a whiteware plate base sherd, and a small diameter metal washer (see Appendix A). One diagnostic marine invertebrate, which laboratory analysis identified as Gastropoda: *Trochus intextus*, was collected (see Appendix A). Layer II is likely an imported material as it is located just above the arbitrarily labeled Layer III, which is also comprised of imported material.

Layer III (26-36 cmbs) consisted of semi-loose, very pale brown (10YR 7/4, dry) silty sand containing angular basalt cobbles. The lower boundary was solid. Limestone chunks were observed not collected. Layer III was culturally sterile.

Layer IV (36-46 cmbs) consisted of compact, dark brown (20YR 3/3, dry) loamy clay mottled with pockets of semi-loose dark, yellowish brown (10YR 3/6, dry) silty sand. Limestone pebbles

46

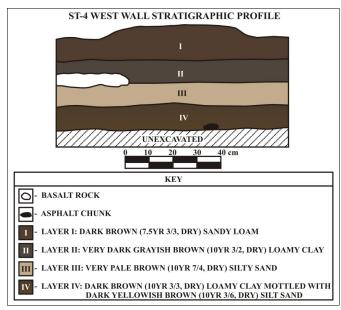


Figure 25: Stratigraphic Trench 4, West Wall Profile.

Figure 26: Photograph of Stratigraphic Trench 4, West Wall Profile. View to

47

and cobbles and asphalt chunks and dried blue paint were observed, not collected. The mottling of different matrices suggests Laver IV is imported fill material.

# DISCUSSION AND SUMMARY

Archaeological Inventory Survey of the Main Line Extension Waimānalo Irrigation System led to the identification of five previously undocumented segments of the previously identified Historic Kailua Ditch (State Site 50-80-15-4042). No additional architectural features were identified on the ground surface or in subsurface contexts. A total of 25 artifacts were collected from the stratigraphic trench excavations. The collected non-diagnostic materials consisted of: one piece of plastic pvc pipe fragment, one sawn tree branch fragment, three pieces of basalt construction gravel, 4 pieces of limestone pebbles, charcoal flecking, six ferrous metal nails, two possible ferrous nails, 1 non-ferrous metal washer, one non-diagnostic black, hard, plastic fragment, one whiteware tile fragment, and one whiteware sherd. One diagnostic marine invertebrate, which laboratory analysis identified as Gastropoda: *Trochus intextus*, was collected (see Appendix A). As none of the collected artifacts exhibited diagnostic traits, chronological context could not be established for the collected cultural material

# SIGNIFICANCE ASSESSEMENTS

Archaeological Inventory Survey of the Main Line Extension Waimānalo Irrigation System led to the identification of five previously unidentified exposures, which comprise one discontinuous segment, of the Historic Kailua Ditch (State Site 50-80-15-4042). The Historic Kailua Ditch is "...one of the three constituent subdivisions of the [over] 114-year old Waimanalo Irrigation System (Drolet and Sinoto 2001:19). Based on feature type, location, and archival research, all features were interpreted as associated with the Historic Plantation-Era (1890 to 1971).

The five previously unidentified exposures comprising one discontinuous segment of the Historic Kailua Ditch (State Site 50-80-15-4042) were evaluated for significance pursuant to HAR §13-284-6 regarding the evaluation of historic properties for projects requiring a permit on privately owned land. The administrative rules state that a historic property, to be considered significant, must possess integrity of location, design, setting, materials, workmanship, feeling, and association, and meet one or more of the following criteria:

Criterion a: Be associated with events that have made an important contribution to the broad patterns of our history;

Criterion b: Be associated with the lives of persons important in our past;

Criterion c: Embody the distinctive characteristics of a type, period, or method of construction; represent the work of a master; or possess high artistic value;

Criterion d: Have yielded, or is likely to yield, information important for research on prehistory or history; or

Criterion e: Have an important value to the native Hawaiian people or to another ethnic group of the state due to associations with cultural practices once carried out, or still carried out, at the property or due to associations with traditional beliefs, events or oral accounts – these associations being important to the group's history and cultural identify.

The five newly identified exposures of State Site 50-80-15-4042 have been evaluated in accordance with criteria established for the Hawai'i State Register of Historic Places (HAR§13-276 and HAR§13-284) and found to be significant under the following criteria: Criterion "a", associated with events [e.g., Plantation-Era] (that have made an important contribution to the broad pattern of Hawaiian history) and Criterion "d" (for information content). Based on the current findings, no further archaeological work is recommended.

#### CONCLUSION AND RECOMMENDATIONS

Archaeological Inventory Survey of the Main Line Extension Waimānalo Irrigation System led to the identification of five previously unidentified exposures, which comprise one discontinuous segment, of the Historic Kailua Ditch (State Site 50-80-15-4042). No additional architectural features were identified on the ground surface or in subsurface contexts. The Archaeological Inventory Survey has been completed with sufficient information collected from State Site 50-80-15-4042. Based on the findings of the current Archaeological Inventory Survey, no further archaeological work is recommended for the proposed undertaking.

49

50

# REFERENCES

Allen, Jane, Mary Riford, Paul Brennan, David Chaffee, Linda Scott Cummings, Carol Kawachi, Lori Liu, and Gail Murakami

2002 `Kula and Kajawai: Geoarchaeological and Historical Investigations in Middle Maunawili Valley, Kailua, Ko`olau Poko, O`ahu. Prepared for HRT, LTD. On file at the State Historic Preservation Division, Kapolei.

Armstrong, R.W. (Editor)

1983 Atlas of Hawaii, 2<sup>nd</sup> Edition. The University of Hawaii Press, Honolulu.

Brennan, Paul

2009 "Maunawili Ranch". Kailua. Kailua Historical Society.

Chinen, Jon

1961 Original Land Titles in Hawaii. Copyright 1961 Jon Jitsuzo Chinen. Library of Congress Catalogue Card No. 61-17314.

Cowan-Smith, V., and B.D. Stone

1988 Aloha Cowboy. University of Hawaii Press, Honolulu, Hawai'i.

Davis, B.

1976 Archaeological Survey and Testing at the Waimanalo Bay State Recreational Area, Ko`olau-Poko, Waimanalo, O`ahu Island. On file at the State Historic Preservation Division, Kapolei.

Daws, G.

1968 Shoal of Time: History of the Hawaiian Islands. University of Hawai'i Press, Honolulu.

Dega, M.

2003 Archaeological Monitoring and Sampling During Removal of Two Underground Storage Tanks at Sherwood Forest County Park, Waimanalo, Ko'olaupoko District, O'ahu Island, Hawai'i, for DERP/FUDS. Prepared for U.S. Army Corps of Engineers. Scientific Consultant Services, Inc., Honolulu.

Dega, M.F., K. Latinis, and R. Ogg

1998 Archaeological Monitoring and Sampling During Excavations for the Removal of Excess Land Underground Storage Tanks at Site ST-11 at Bellows Air Force Station Hawai'i, Waimanalo, Ko'olaupoko District, O'ahu Island, Hawai'i. Scientific Consultant Services, Inc., Honolulu.

Dixon, B.

1993 An Archaeological Reconnaissance of Five Board of Water Supply Wells on O'ahu, Hawaii. On file at the State Historic Preservation Division, Kapolei. Dorrance, W.H., and F.S. Morgan

2000 Sugar Islands: The 165-Year Story of Sugar in Hawai`i. Mutual Publishing, Honolulu.

Drolet, P., and A. Sinoto

2001 Archaeological Inventory Survey, BWS Waimanalo Well III, Waimanalo, Ko'olaupoko, O'ahu (TMK: 4-1-08:05, 79, & 80). Aki Sinoto Consulting, Inc., Honolulu. On file at the State Historic Preservation Division, Kapolei.

Foote, D.E., E.L. Hill, S. Nakamura, and F. Stephens

Soil Survey of Island of Kauai, Oahu, Maui, Molokai, and Lanai, State of Hawaii.
 U.S. Department of Agriculture, Soil Conservation Service, in cooperation with the University of Hawaii Agricultural Experiment Station, Washington, D.C.

Hammatt, H.H., and D. Borthwick

1988 Archaeological Reconnaissance of Mauka Portion of Phase II: Waimanalo Agricultural Park, Waimanalo, O'ahu. On file at the State Historic Preservation Division, Kapolei.

Hammatt, H.H. and D.W. Shideler

2004 Archaeological Monitoring Plan for the Proposed Wastewater System and Utilities Upgrades Kaiona Beach Park, Waimānalo Ahupua`a, Ko`olaupoko, O`ahu. Prepared for Hawai`i Waters Technology, LTD. Cultural Surveys Hawai`i, Inc., Kailua.

Hammatt, H.H., D. W. Shideler, and S. D. M. Freeman

2002 Archaeological Inventory Survey in Support of Modifications of the USDA Fruit Fly Production Facility at Waimānalo, Koʻolaupoko, Oʻahu (TMK 4-1-26:Por. 1). Cultural Surveys Hawaiʻi, Kailua.

Hammatt, H.H., D. W. Shideler, and S. D. M. Freeman

2003 Archaeological Inventory Survey in Support of Expansion of the USDA Fruit Fly Production Facility, Addendum to Archaeological Inventory Survey in Support of Modifications of the USDA Fruit Fly Production Facility at Waimānalo, Ko`olaupoko, O`ahu (TMK 4-1-26:Por 1). Cultural Surveys Hawai`i, Kailua.

Handy, E.S. Craighill

1940 The Hawaiian Planter. Bernice Pauahi Museum Press, Honolulu.

Handy, E.S. Craighill and Elizabeth Handy

1972 Native Planters in Old Hawaii. Bishop Museum Bulletin 233. Bishop Museum Press, Honolulu.

51

# Hazlett and Spear

2013 Archaeological Monitoring Report for the Department of Hawaiian Home Lands(DHHL) Kakaina Subdivision in Waimanalo, Waimanalo Ahupua`a, Ko`olaupoko District, Island of O`ahu, Hawai`i [TMK (1) 4-1-08:010, 081, and 091]. Scientific Consultant Services, Inc., Honolulu.

#### Hunkin, N., D. Borthwick, and H. H. Hammatt

2010 Final Archaeological Monitoring Report for the Reconstruction of Wastewater Systems at Waimanalo Elementary and intermediate School, Waimānalo Ahupua'a, Ko'olaupoko District, O'ahu Island TMK: [1] 4-1-09:12. Prepared for CH2M Hill and the Department of Education, state of Hawaii. Cultural Surveys Hawai'i. Kailua.

#### Kamakau, Samuel

1991 Tales and traditions of the People of Old. Bishop Museum Press, Honolulu.

#### Kame'eleihiwa, Lilikalā

1992 Native Land and Foreign Desires: Pehea La E Pono Ai? Bishop Museum Press, Honolulu.

#### Kelly, Marion

- 1983 Na Māla o Kona: Gardens of Kona. Report 83-2, Department of Anthropology, Bishop Museum. Bishop Museum Press, Honolulu.
- 1998 A Gunboat Diplomacy, Sandalwood Lust and National Debt. In Ka Wai Ola o OHA, Vol. 15, No. 4, April 1998.

#### Kirch, Patrick

- 1985 Feathered Gods and Fishhooks: An Introduction to Hawaiian Archaeology and Prehistory. University of Hawaii Press, Honolulu.
- 2011 "When Did the Polynesians Settle Hawai'i? A Review of 150 Years of Scholarly Inquiry and a Tentative Answer," in *Hawaiian Archaeology*, 12 (2011) pp. 3-26.

# Kirch, Patrick V. and Marshall Sahlins

1992 Anahulu. Vol. 1 and 2. University of Chicago Press, Chicago.

# Kuykendall, R.S.

1938 The Hawaiian Kingdom. Vol. 1. University of Hawai'i Press, Honolulu.

#### Lucas, Paul F. Nahoa

1995 A Dictionary of Hawaiian Legal Land-terms. Native Hawaiian Legal Corporation. University of Hawai'i Committee for the Preservation and Study of Hawaiian Language, Art and Culture. University of Hawai'i Press, Honolulu. Lyons, C. J.

1875 "Land Matters in Hawaii 2," The Islander, June 9, 1875. Honolulu, Hawai'i.

McAllister, J. Gilbert

1933 Archaeology of O'ahu. Bernice Pauahi Bishop Museum, Honolulu.

McElroy, W. K.

2010 Final: Archaeological Monitoring Report for the Sandwich Isles Communications Fiber Optic Duct Line Project, 'Olu'olu to Mekia St., Waimanalo Ahupua'a, Ko'olaupoko District, Island of O'ahu, Hawai'i, Portions of TMKs: (1) 4-1-08, 09, 21, 23, 24, 26, and 32. Garcia and Associates, Kailua.

Monahan, C.M.

2004 Feasibility Study of a 9.60-Acre Lot in Waimanalo for the Department of Hawaiian Homelands, Waimanalo Ahupua`a, Ko`olaupoko District, Island of O`ahu, Hawai`i [TMK: 4-1-08:11]. Prepared for Austin, Tsutsumi & Associates. Scientific Consultant Services, Inc., Honolulu, Hawai`i.

Munsell Soil Color Chart.

2000 Munsell Soil Color Charts (revised). GretagMacbeth, New Windsor, New York.

Neller, E.

1980 Waimanalo Ditch System: Photo Survey. On file at the State Historic Preservation Division, Kapolei.

Pantaleo, J.

1994 Letter Report to Tom Dye RE. Monitoring at the Hawaii Job Corps Center in Waimanalo, O'ahu. Prepared for the Hawai'i State Historic Preservation Division by Aki Sinoto Consulting, Honolulu, Hawai'i.

Pearson, R.

1971 Archaeological Reconnaissance Survey: Waimanalo Bay State Recreation Area, Waimanalo, Oahu. On file at the State Historic Preservation Division, Kapolei.

Pestana Elizabeth and Robert L. Spear

2014 Archaeological Inventory Survey of the Waimanalo Irrigation Line Project Waimānalo Ahupua`a, Ko`olaupoko District, O`ahu Island, Hawai`i [TMK: (1) 4-1-008:080] (in preparation). Scientific Consultant Services Inc., Honolulu.

Pukui, Mary Kawena, Samuel Elbert, Esther Mookini

1974 Place Names of Hawaii. University of Hawai'i Press, Honolulu.

53

54

# Sinoto, Aki

1993 Letter report to Tom Dye RE. Hawaii Job Corps Center, Waimanalo, O'ahu TMK 4-1-09:1 Lot A. Prepared for the Hawai'i State Historic Preservation Division by Aki Sinoto Consulting, Honolulu.

# State Historic Preservation Division

1998 Hawai'i Revised Statutes: Chapter 6-E Historic Preservation in Hawai'i.

2002a Hawaii Administrative Rules Title 13 DLNR, Subtitle 13 SHPD Rules Chapter 284 Rules Governing Procedures for Historic Preservation Review to Comment on Section 6-42, HRS Projects.

2002b Hawaii Administrative Rules Title 13 DLNR, Subtitle 13 SHPD Rules Chapter 276 Rules Governing Minimal Standards for Archaeological Inventory Surveys and Reports.

#### Sterling E. and C. Summers

1978 Sites of O'ahu. Bishop Museum Press, Honolulu.

# Tome, G., L. Morawski, L., and R.L. Spear

2006 Archaeological Assessment of Two Parcels Totaling 20 Acres in Waimanalo, Waimanalo Ahupua`a, Ko`olaupoko District, Island of O`ahu, Hawai`i [TMK (1) 4-1-08:011 AND (1) 4-1-23:065] and [TMK (1) 4-1-08:91, 92, 10, 81]. Scientific Consultant Services, Inc., Honolulu.

# Tuggle, David

1994 Archaeological Research of Areas Proposed for Development of Military Family
Housing and Expansion of Military Training at Bellow Air Force Station, Oahu.
International Archaeological Research Institute, Inc., Honolulu.

# United States Geological Survey

1999 Koko Head Quadrangle, Hawaii. 1:24,000. 7.5 Minute Series. Washington, D.C.

# Waihona 'Aina Database

2014 https://www.waihona.com. Accessed April 2014.

# Wilcox, C.

1996 Sugar Water: Hawaii's Plantation Ditches. University of Hawaii'i Press, Honolulu. APPENDIX A: CULTURAL MATERIAL INVENTORY

55 A

0.4 g 1 Gastropoda: Trochus intextus	Invertahrata	16-26 cmbs	-		
	Marine		II	ST-4	5
1 Exterior and interior glazed	abs Whiteware - Plate Base Sherd	16–26 cmbs	п	ST-4	5
Dorsal glazed white, ventral side not glazed profile displays upper glazed half and lower unglazed half	nbs Whiteware - Tile Fragment	16–26 cmbs	II	ST-4	5
1 Black	hbs Hard Plastic - Fragment -	16–26 cmbs	П	ST-4	5
Diameter: 1.0 cm 1 - Thickness: 0.1 cm Weight: 0.4 g	Non-Ferrous Metal Washer	16–26 cmbs	П	ST-4	5
2 Bent and severely corroded	nbs Possible - Ferrous Metal Nails -	16–26 cmbs	II	ST-4	5
2 Bent and severely corroded	abs Ferrous Metal - Nails -	16–26 cmbs	II	ST-4	5
4 Bent and severely corroded	bs Ferrous Metal - Nails	0-16 cmbs	I	ST-4	4
i.1 g	Charcoal with 6.1 Matrix	42 cmbs	111	ST-2	3
3	bs Limestone - Pebbles -	0–10 cmbs	I	ST-2	2
4 -	bs Limestone - Pebbles -	0-10 cmbs	I	ST-1	1
ω.	bs Basalt - Construction Gravel	0-10 cmbs	Ι	ST-1	_
1 -		0-10 cmbs	I	ST-1	1
1 White	bs Plastic PVC - Pipe Fragment	0-10 cmbs	I	ST-1	-
Measurements Count Remarks	Item	Берш	Level	Unit	Bag
AL INVENTORY	TION LINE CULTURAL	LO IRRIGA	2 WAIMANA	ROJECT 153	SCS F

# Appendix B

**Cultural Impact Assessment** 

SCS Project Number 1533-1 CIA

# A CULTURAL IMPACT ASSESSMENT FOR THE MAIN LINE EXTENSION WAIMĀNALO IRRIGATION SYSTEM PROJECT WAIMĀNALO AHUPUA`A, KO`OLAUPOKO DISTRICT O`AHU ISLAND, HAWAI`I [TMK: (1) 4-1-008:080]

Prepared by: Cathleen A. Dagher, B.A. and Robert L. Spear, Ph.D. July 2014 DRAFT

Prepared for:
Joanne Hiramatsu
Belt Collins Hawaii. LLC
2153 King Street, Suite 200
Honolulu, Hawaii 96819-4454

SCIENTIFIC CONSULTANT SERVICES Inc.

1347 Kapiolani Blvd., Suite 408 Honolulu, Hawai'i 96814

Copyright © Scientific Consultant Services, Inc. 2014. All rights reserved.

# TABLE OF CONTENTS

TABLE OF CONTENTS	II
LIST OF FIGURES	III
INTRODUCTION	1
METHODOLOGYARCHIVAL RESEARCHINTERVIEW METHODOLOGY	7
ENVIRONMENTAL SETTING  CLIMATE  SOILS  VEGETATION  TRADITIONAL SETTLEMENT PATTERNS	9 9
TRADITIONAL AND HISTORICAL SETTING PRE-CONTACT PERIOD. THE MÄHELE HISTORIC PERIOD	14 19
ARCHAEOLOGY	23
CONSULTATION	26
CULTURAL IMPACT ASSESSMENT INQUIRY RESPONSES	26
SUMMARY	27
CULTURAL ASSESSMENT AND RECOMMENDATIONS	27
REFERENCES	29
APPENDIX A: EXAMPLE LETTER OF INQUIRY	A
APPENDIX B: LEGAL NOTICE AND AFFIDAVIT	В
APPENDIX C: EXAMPLE FOLLOW-UP LETTER	C

ii

Appendix B B-1

# LIST OF FIGURES

Figure 1:	USGS Quadrangle (Koko Head 1999) Showing Project Area Location	2
Figure 2:	Tax Map Key [TMK (1) 4-1-008) Showing Project Area Location.	3
Figure 3:	Google Earth Image (Aerial imagery from Google, Digital Globe dated 1/29/2013)	
	Showing Project Area Location.	4
Figure 4:	USDA Soil Survey Map (Foote et al. 1972: Sheet Map 67) Showing Project Area	
	Location.	11
Figure 5:	Ko'olaupoko District Map (Sterling and Summers 1978) Showing Project Area	
	Location	18
Figure 6:	Hawaii Territory Survey Map of Waimanalo Farm Lots, Waimanalo, Koolaupoko,	
	O'ahu, T. H. (Dunn 1954-1955: Reg. Map 4066) Showing Project Area Location	22
Figure 7:	USGS Quadrangle (Koko Head 1999) Showing Locations of Previously Conducted	
	Archaeological Projects in the Vicinity of the Current Project Area.	25

# INTRODUCTION

At the request of Joanne Hiramatsu, of Belt Collins Hawaii, LLC, Scientific Consultant Services, Inc. (SCS) has prepared a Cultural Impact Assessment (CIA) for the proposed Main Line Extension Waimānalo Irrigation System Project, Waimānalo, Koʻolaupoko District Oʻahu Island, Hawaiʻi [TMK: (1) 4-1-008:080]. The project area extends approximately 1,800 feet (548.6 m) in length by 2 feet wide (0.0096 m) and consists of approximately 0.08264 acres (Figures 1 through 3). The project area is owned by the State of Hawaiʻi.

The Constitution of the State of Hawai'i clearly states the duty of the State and its agencies is to preserve, protect, and prevent interference with the traditional and customary rights of Native Hawaiians. Article XII, Section 7 (2000) requires the State to "protect all rights, customarily and traditionally exercised for subsistence, cultural and religious purposes and possessed by *ahupua* 'a tenants who are descendants of Native Hawaiians who inhabited the Hawaiian Islands prior to 1778." In spite of the establishment of the foreign concept of private ownership and western-style government, Kamehameha III (Kauikeaouli) preserved the peoples traditional right to subsistence. As a result in 1850, the Hawaiian Government confirmed the traditional access rights to Native Hawaiian *ahupua* 'a tenants to gather specific natural resources for customary uses from undeveloped private property and waterways under the Hawaiian Revised Statutes (HRS) 7-1. In 1992, the State of Hawai'i Supreme Court, reaffirmed HRS 7-1 and expanded it to include, "native Hawaiian rights...may extend beyond the *ahupua* 'a in which a Native Hawaiian resides where such rights have been customarily and traditionally exercised in this manner" (Pele Defense Fund v. Paty, 73 Haw.578, 1992).

Act 50, enacted by the Legislature of the State of Hawai'i (2000) with House Bill (HB) 2895, relating to Environmental Impact Statements, proposes that:

...there is a need to clarify that the preparation of environmental assessments or environmental impact statements should identify and address effects on Hawaii's culture, and traditional and customary rights... [H.B. NO. 2895].

Articles IX and XII of the State constitution, other state laws, and the courts of the State impose on government agencies a duty to promote and protect cultural beliefs and practices, and resources of Native Hawaiians as well as other ethnic groups. Act 50 also requires state agencies

Appendix B B-2

iii

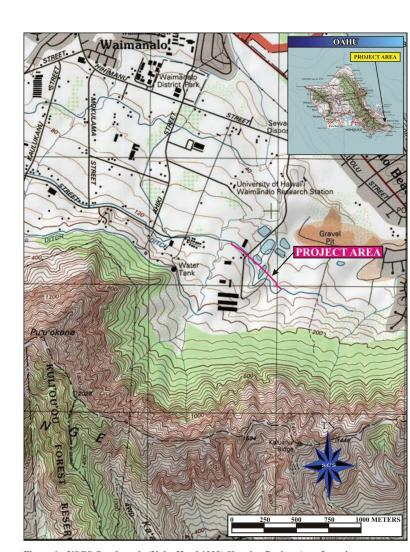
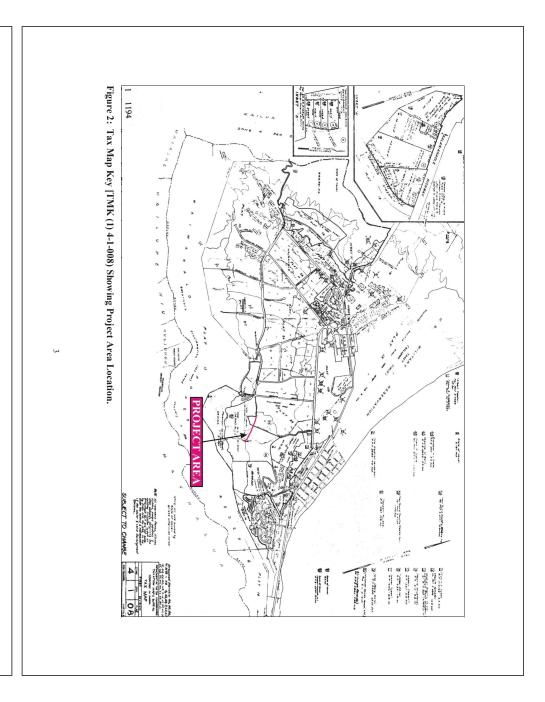



Figure 1: USGS Quadrangle (Koko Head 1999) Showing Project Area Location.

2





and other developers to assess the effects of proposed land use or shoreline developments on the "cultural practices of the community and State" as part of the HRS Chapter 343 (2001) environmental review process.

It also redefined the definition of "significant effect" to include "...the sum of effects on the quality of the environment, including actions that irrevocably commit a natural resource, curtail the range of beneficial uses of the environment, are contrary to the State's environmental policies . . . or adversely affect the economic welfare, social welfare or cultural practices of the community and State" (H.B. 2895, Act 50, 2000). Cultural resources can include a broad range of often overlapping categories, including places, behaviors, values, beliefs, objects, records, stories, etc. (H.B. 2895, Act 50, 2000).

Thus, Act 50 requires that an assessment of cultural practices and the possible impacts of a proposed action be included in Environmental Assessments and Environmental Impact Statements, and to be taken into consideration during the planning process. As defined by the Hawaii State Office of Environmental Quality Control (OEQC), the concept of geographical expansion is recognized by using, as an example, "the broad geographical area, e.g. district or ahupua'a" (OEQC 2012:12). It was decided that the process should identify 'anthropological' cultural practices, rather than 'social' cultural practices. For example, *limu* (edible seaweed) gathering would be considered an anthropological cultural practice, while a modern-day marathon would be considered a social cultural practice.

Therefore, the purpose of a CIA is to identify the possibility of ongoing cultural activities and resources within a project area, or its vicinity, and then assessing the potential for impacts on these cultural resources. The CIA is not intended to be a document of in-depth archival-historical land research, or a record of oral family histories, unless these records contain information about specific cultural resources that might be impacted by a proposed project.

According to the Guidelines for Assessing Cultural Impacts established by the Hawaii State Office of Environmental Quality Control (OEQC 2012:12):

The types of cultural practices and beliefs subject to assessment may include subsistence, commercial, residential, agricultural, access-related, recreational, and religions and spiritual customs. The types of cultural resources subject to assessment may include traditional cultural properties or other types of historic sites, both manmade and natural, which support such cultural beliefs.

5

The meaning of "traditional" was explained in National Register Bulletin:

"Traditional" in this context refers to those beliefs, customs, and practices of a living community of people that have been passed down through the generations, usually orally or through practice. The traditional cultural significance of a historic property then is significance derived from the role the property plays in a community's historically rooted beliefs, customs, and practices. . . . [Parker and King 1990:1]

# METHODOLOGY

This CIA was prepared as much as possible in accordance with the suggested methodology and content protocol in the Guidelines for Assessing Cultural Impacts (OEQC 2012:11-13). In outlining the "Cultural Impact Assessment Methodology," the OEQC (2012:11) states that:

"...information may be obtained through scoping, community meetings, ethnographic interviews and oral histories..."

This report contains archival and documentary research, as well as communications with organizations having knowledge of the project area, its cultural resources, and its practices and beliefs. An example of the letters of inquiry is presented in Appendix A. Copies of the posted legal notice, and affidavit are presented in Appendix B. An example of the follow-up letter of inquiry is presented in Appendix C. The signed information release form is presented in Appendix D. This CIA was prepared in accordance with the suggested methodology and content protocol provided in the Guidelines for Assessing Cultural Impacts (OEQC 2012:13), whenever possible. The assessment concerning cultural impacts may include, but not be limited to:

- A. A discussion of the methods applied and results of consultation with individuals and organizations identified by the preparer as being familiar with cultural practices and features associated with the project area, including any constraints or limitations which might have affected the quality of the information obtained.
- B. A description of methods adopted by the preparer to identify, locate, and select the persons interviewed, including a discussion of the level of effort undertaken.
- C. Ethnographic and oral history interview procedures, including the circumstances under which the interviews were conducted, and any constraints or limitations which might have affected the quality of the information obtained.

- D. Biographical information concerning the individuals and organizations consulted, their particular expertise, and their historical and genealogical relationship to the project area, as well as information concerning the persons submitting information or interviewed, their particular knowledge and cultural expertise, if any, and their historical and genealogical relationship to the project area.
- E. A discussion concerning historical and cultural source materials consulted, the institutions and repositories searched and the level of effort undertaken. This discussion should include, if appropriate, the particular perspective of the authors, any opposing views, and any other relevant constraints, limitations or biases.
- F. A discussion concerning the cultural resources, practices and beliefs identified, and, for resources and practices, their location within the broad geographical area in which the proposed action is located, as well as their direct or indirect significance or connection to the project site.
- G. A discussion concerning the nature of the cultural practices and beliefs, and the significance of the cultural resources within the project area affected directly or indirectly by the proposed project.
- H. An explanation of confidential information that has been withheld from public disclosure in the assessment.
- A discussion concerning any conflicting information in regard to identified cultural resources, practices and beliefs.
- J. An analysis of the potential effect of any proposed physical alteration on cultural resources, practices or beliefs; the potential of the proposed action to isolate cultural resources, practices or beliefs from their setting; and the potential of the proposed action to introduce elements which may alter the setting in which cultural practices take place.
- K. A bibliography of references, and attached records of interviews which were allowed to be disclosed.

If ongoing cultural activities and/or resources are identified within the project area, assessments of the potential effects on the cultural resources in the project area and recommendations for mitigation of these effects can be proposed.

# ARCHIVAL RESEARCH

Archival research focused on a historical documentary study involving both published and unpublished sources. These sources included legendary accounts of native and early foreign

6

Appendix B B-5

7

writers; early historical journals and narratives; historic maps; land records, such as Land Commission Awards, Royal Patent Grants, and Boundary Commission records; historic accounts; and previous archaeological reports.

#### INTERVIEW METHODOLOGY

Interviews are conducted in accordance with Federal and State laws and guidelines when knowledgeable individuals are able to identify cultural practices in, or in close proximity to, the project area. If they have knowledge of traditional stories, practices and beliefs associated with a project area or if they know of historical properties within the project area, they are sought out for additional consultation and interviews. Individuals who have particular knowledge of traditions passed down from preceding generations and a personal familiarity with the project area are invited to share their relevant information concerning particular cultural resources. Often people are recommended for their expertise, and indeed, organizations, such as Hawaiian Civic Clubs, the Island Branch of Office of Hawaiian Affairs (OHA), historical societies, Island Trail clubs, and Planning Commissions are depended upon for their recommendations of suitable informants. These groups are invited to contribute their input and suggest further avenues of inquiry, as well as specific individuals to interview. It should be stressed again that this process does not include formal or in-depth ethnographic interviews or oral histories as described in the OEQC's Guidelines for Assessing Cultural Impacts (2012). The assessments are intended to identify potential impacts to ongoing cultural practices, or resources, within a project area or in its close vicinity.

If knowledgeable individuals are identified, personal interviews are sometimes taped and then transcribed. These draft transcripts are returned to each of the participants for their review and comments. After corrections are made, each individual signs a release form, making the interview available for this study. When telephone interviews occur, a summary of the information is usually sent for correction and approval, or dictated by the informant and then incorporated into the document. If no cultural resource information is forthcoming and no knowledgeable informants are suggested for further inquiry, interviews are not conducted.

8

# **ENVIRONMENTAL SETTING**

#### PROJECT AREA LOCATION

The Main Line Extension Waimānalo Irrigation System is situated in the southeastern portion of the island of O'ahu and on the windward side of the Ko'olaupoko Mountain Range. The project area is located an estimated 1.5 miles (1,812.2 m) southwest of the coastline at an elevation of approximately 120 feet (6.0 to 9.8 m) above mean sea level (amsl). The project area extends approximately 1,800 feet (548.6 m) in length by 2 feet wide (0.0096 m) and consists of approximately 0.08264 acres. The project area is owned by the State of Hawai'i.

#### CLIMATE

Temperatures within the *ahupua* a of Waimānalo range from the high 50s to the high 80s (degrees Fahrenheit) during the winter months. Winter rainfall ranges from 5 to 15 inches (Armstrong 1983:62, 64). During the summer months, temperatures in Wamānalo Ahupua a range from the high 60s to the low 90s (degrees Fahrenheit). Rainfall during the summer months can range from 2 to 7 inches (*ibid*).

#### SOILS

According to Foote *et al.* (1972: 34, 63-64, 49-50, 113; Sheet Map 66 and 67), the project area extends across five Soil Series and is specifically situated within Haleiwa silty clay (HeB) soils, Kaena clay (KaC) deposits, Kawaihapai stony clay loam (KlaB), and Pohakupu silty clay loam (PkB and PkC) soils (Figure 4).

#### Haleiwa Soil Series

Soils of the Haleiwa Series can be found on O'ahu and Moloka'i Islands on alluvial fans and drainages located in coastal areas Foote *et al.* 1972: 33-34). The soils of the Haleiwa Series developed in alluvium derived from volcanic rock, occur at elevations ranging from sea level to 250 feet amsl in areas with rainfall ranging from 30 to 60 inches annually (*ibid*: 33). The HeB soils are present on 2 to 6 percent slopes, exhibit slow runoff and a slight erosion hazard. Soils of the HeB type are used for the cultivation of sugarcane, pineapple, and vegetables (*ibid*: 34).

#### Kaena Soil Series

Typically, soils of the Kaena Series consist of soils originating in alluvium and colluvium derived from volcanic rock occurring on the islands of O'ahu and Kaua'i Islands. Soils of the Kaena Series can be found in areas with elevations ranging from 50 to 150 feet amsl and

9

receiving between 30 to 45 inches of rainfall annually (Foote *et al* 1972: 49). The KaC soils occur on 6 to 12 percent slopes and exhibit slow runoff and a slight erosion hazard. The KaC soils are likely to be used for sugarcane cultivation and as ranchlands (*ibid*: 50).

# Kawaihapai Soil Series

In general, soils of the Kawaihapai Series are comprised of alluvial deposits that "originated from basic igneous rock" in the humid upland regions of Oʻahu and Molokaʻi. These well-drained soils can be found in drainage ways and on alluvial fans, in coastal areas elevations extending from sea level to 300 feet amsl (Foote *et al.* 1972:63). The KlaB soils occur on 2 to 6 percent slopes in areas receiving 30 to 50 inches of annual rainfall. Soils of the KlaB soil type contain "enough stones to hinder, but not prevent, cultivation" (*ibid*: 64). Soils of the KlaB soil type exhibit slow runoff and a slight erosion hazard (*ibid*). Typically, the KlaB soils are agricultural soils used in the cultivation of sugarcane, vegetables, and as ranchlands (*ibid*).

# Pohakupu Soil Series

Soils of the Pahakupu Series typically originate in alluvium eroded from volcanic rock and are well-drained soils occurring on terraces and alluvial fans on O'ahu and Kaua'i Islands (Foote *et al.* 1972:113). Soils of the Pahakupu Series can be found at elevations ranging from 50 to 250 feet amsl in areas receiving 40 to 60 inches of rainfall annually. The PkB soils occur on 0 to 8 percent slopes and exhibit moderately rapid permeability, slow runoff, and a slight erosion hazard. On O'ahu, PkB soils are used as ranchlands, the cultivation of vegetables, and residential areas (*ibid*: 113).

In contrast, the PkC soils occur on steeper (8 to 15 percent) slopes and exhibit slow to medium runoff and a slight to moderate erosion hazard (*ibid*). Soils of the PkC type are used as ranchlands (*ibid*).

#### VEGETATION

The vegetation within the project area represents historic events and does not reflect the vegetation pattern prior to contact. The project area was heavily impacted during the Plantation Era and exhibits a landscape covered in secondary growth species. Vegetation in the project area includes Koa Haole (*Leucaena leucocephala*), Chinese Violet (*Asystasia gangetica*), White Clover (*Trifolium repens*), Java Plum (*Syzygium cumini*), Mountain Naupaka (*Naupaka Kuahiwi*), Taro (*kalo*; *Colocasia esculenta*), Castor bean (*Ricinus Communis*), medium to tall grasses, various medium to tall trees, and vines.

10

**PROJECT ARE** 

Figure 4: USDA Soil Survey Map (Foote et al. 1972: Sheet Map 67) Showing Project Area Location.

11

# TRADITIONAL SETTLEMENT PATTERNS

Archaeological settlement pattern data suggests that initial colonization and occupation of the Hawaiian Islands first occurred on the windward shoreline areas of the main islands between A. D. 850 and 1100, with populations eventually settling in drier leeward areas during later periods (Kirch 2011). Although coastal settlement was dominant, Native Hawaiians began cultivating and living in the upland *kula* (plains) zones. Greater population expansion to inland areas began around the 14<sup>th</sup> century and continued through the 16<sup>th</sup> century. Large scale or intensive agriculture was implemented in association with habitation, religious, and ceremonial activities.

The Hawaiian economy was based on agricultural production and marine exploitation, as well as raising livestock, and wild plant and bird collecting. During the pre-Contact Period, there were primarily two types of agriculture, wetland and dry land, both of which were dependent upon geography and physiography. River valleys provided ideal conditions for wetland *kalo* (*colocasia esculenta*) agriculture that incorporated pond fields and irrigation canals. Other cultigens such as  $k\bar{o}$  (sugar cane, *Saccharum officinaruma*) and *mai'a* (bananas, *Musa* sp.) were also grown and, where appropriate, the production of such crops as 'uala (sweet potato, *Ipomoea batatas*) occurred. This was a typical agricultural pattern seen during the pre-Contact Period on all the Hawaiian Islands (Kirch and Sahlins Vol. 1, 1992:5, 119; Kirch 1985).

A district (*moku*) contained smaller land divisions (*ahupua* 'a), which customarily stretched inland from the coast upland into the interior. Extended household groups living within the *ahupua* 'a were therefore able to harvest resources from both the land and the sea. Ideally, this situation allowed each *ahupua* 'a some degree of self-sufficiency by supplying requisite resources from different environmental zones (Lyons 1875:111). The 'ili 'āina or 'ili were smaller land divisions within an *ahupua* 'a. The *mo* 'o 'āina' were narrow strips of land within an 'ili. The land holding of a tenant or *hoa* 'āina' was called a *kuleana* (Lucas 1995:40, 77, 61).

Land was considered the property of the king or ali'i 'ai moku. The ali'i 'ai moku was ensured rights and responsibilities to the land, but this did not confer absolute ownership. The king kept the parcels he wanted, his higher chiefs received large parcels from him and, in turn, distributed smaller parcels to lesser chiefs. The maka'āinana (literally "people that attended the land) worked the individual plots of land (Pukui and Elbert 1986:224).

12

In Hawai'i, much of the economically valuable coastal lands were preferred for chiefly residence, as these areas were easily accessible resources such as offshore and onshore fish ponds, the sea. In addition, some of the most extensive wet taro lands were located in the coastal regions of the Hawaiian Islands (Kirch and Sahlins Vol. 1, 1992:19). Inland resources necessary for subsistence could easily be brought to the *ali'i* residence. The majority of farming was situated in the lower portions of stream valleys where there were broader alluvial flat lands or on bends in the streams where alluvial terraces could be modified to take advantage of the stream flow. Dry land cultivation occurred in colluvial areas at the base of gulch walls or on flat slopes (Kirch and Sahlins Vol. 2, 1992:59, Kirch 1985).

#### TRADITIONAL AND HISTORICAL SETTING

On the southeast end of Kailua is the *ahupua'a* of Waimānalo, a steep sided valley containing one central perennial drainage, Puha Stream that extends to the shallow bay (Tuggle 1994). It is thought that a second drainage, known as Inoa'ole Stream was created around the 1900s by the Waimanalo Sugar Company. The earliest evidence for occupation in Waimānalo appears within the lowlands around A.D. 1000 to 1300 (*ibid.*).

Waimānalo was also ideal for irrigated taro terraces, providing agricultural resources for the support of *ali'i* and their entourage across the Anianinui Ridge in Kailua. Kahekili, the chief of Maui in the late 1700s, stated that Waimānalo was not a good place for battle but only for food and fish (Kamakau 1991). Waimānalo was watered by numerous springs. According to Charles Alona (in Handy and Handy 1972:457), a life-long resident of Waimānalo, at least nine of the *lo'i* (wetland taro) sections were watered by springs.

A spring named Kupunakane (Grandfather) was located in the mountains above Waimānalo and on the flat land, was a spring named Kupunawahine (Grandmother). Mary Kawena Pukui (in Handy and Handy 1972:458) recounts a legend associated with these two springs:

The strange, strange thing about these ponds was that on calm, sunny days they begin to cry to each other. Their voices are soft and sounded very much like a woman mourning for her husband. On days that were overcast with clouds in the sky, then the water of the mountain spring changed. The water of the mountain spring became warm and when you drank water in the lowland spring it was cool...

13

Apparently taro was not the only food source produced in Waimānalo, as in the 19th century it was known for 'ulu (breadfruit), ' $\bar{o}hi$ 'a 'ai (mountain apple), kukui, niu (coconut) as well as 'uala (sweet potatoes) and  $k\bar{o}$  in the dryer sections (Tuggle 1994).

#### PRE-CONTACT PERIOD

According to oral accounts, the Waimānalo Ahupua'a was settled during the pre-Contact (pre-1778) Period with small villages, springs, *lo'i* (irrigated taro terraces), religious shrines, and other common site types (Handy and Handy 1972:458; Sterling and Summers 1978:243-255). Oral histories suggest that Kailua and Kāne'ohe Bay were economic and political centers during the later centuries of the pre-Contact period and that Waimānalo played a more minor role (Handy and Handy 1972:457; Dega *et al.* 1998).

According to Handy and Handy (1972:458):

Levi Chamberlain is quoted as reporting in 1828, the location of a small and quite poor fishing village near the beach, toward Makapu'u Point from the present Waimanalo town, just beyond which is there was a pool named Ka-wai-kupanaha where the people got their fresh water. This place has since been covered by the roadway.

Another description of the pool named Ka-waikupanaha was provided by an informant and life-long resident of Waimānalo, Charles Alona (September 22, 1939 in Sterling and Summers 1978: 246):

A spring called Wai-kupanaha was pointed out to us, (in valley mauka of Mill), surrounded by tall taro plants, banana trees and fragrant white gingers, According to Mr. Alona, the Wa i-kupanaha on the west side of Mr. Castle's place was a lele, or a part of this kuleana, so both were given the same name. The upland piece was for taro growing and the piece near the sea was for fishing. The former owners of Wai-kupanaha went inland to raise taro and then to their land by the shore to fish. Both places had water but today only the up land Wai-kupanaha has water,

This Wai-kupanaha could not be tampered with but left as nature made it. A Japanese used a pipe to draw water from here to his house and the water ceased to flow. The Alona's asked him to remove his pipe and as soon as he did so, the water flowed once again in abundance. It still feeds some taro patches below as it did in former times.

Charles Alona, an informant, spoke of another village in Waimānalo (Handy and Handy 1972:458) which was:

...situated on a low hill across from Waimanalo Beach Park. This was settled by folk from Molokai, hence the name: Pu'u o Molokai. These people held themselves apart from the people of Waimanalo. If a girl born there married a Waimanalo man, she had to leave Pu'u o Molokai. But gradually the Molokai people were absorbed by Waimanalo.

Although the *ahupua* 'a of Waimānalo, which literally means potable or drinkable water, only had one stream, much of the valley once was planted in taro (Sterling and Summers 1978:243), as this area had numerous springs from which water was obtained. Handy and Handy (1972:457) note that in 1935 there was evidence of "old *lo'i*" located inland. Edward Niaupio, (a local resident) knew of nine named "...terrace sections whose water came from small streams and springs flowing out of the high mountain range (Handy 1940:100). According to Mr. Niaupio, the terraces extended for 1.5 miles "from below Puu Loa well toward Puu o Kona" and were positioned in a semi-circle at the base of the Ko'olaupoko Mountain Range (*ibid*).

According to legend, there were two named springs were in Waimānalo Ahupua'a. One account printed in the *Hoku o Hawaii*, March 11, 1930 (in Handy and Handy 1972:458) states that:

The [spring] called Kupunakane [Grandfather] is way up in the mountains. The spring called Kupunawahine [Grandmother] is a spring way down on the level land. The strange, strange thing about these ponds was that on calm, sunny days they began to cry out to each other. Their voices are soft and very much like a woman mourning her husband. On days that were overcast with clouds in the sky, then the water of the mountain spring changed. The water of the mountain spring became warm and when you drank the water in the lowland spring it was cool, according to their legend.

Charles Alona, an informant, told Handy and Handy (1972:458) of two additional springs which were well-known in Waimānalo Ahupua'a:

...Wai-kupunaha was the name of a spring (*mauka* of the plantation mill) surrounded by tall taro plants, banana trees, and fragrant white gingers.

14

Appendix B B-9

15

This was a *lele* (section of land) which had its counterparts on the seashore, where the owner of the *kuleana* [property] that included the upland and shore-side areas lived. There was fresh water also on the piece by the sea. And at Olomana above the sugar mill there was a fine old spring. This area was then thickly populated. There was another spring across the road from what is now Bellows Air Force Base. Near this is Maha'ilua, another thickly populated place.

McAllister (1933:192) noted Pahonu Pond (McAllister Site 383-A; State Site 50-80-15-1037) which was located adjacent to the E.O. [Wall] property in Waimānalo (Sterling and Summers 1978:249), near the present-day Sea Life Park. The pond was described as a "sea pond" (Handy and Handy 1972:458) measuring 500 feet in length by 50 feet wide. McAllister (1933:192) stated that "[a] line of stones, submerged at high tide, but visible at low tide, indicates its former extent. Turtles are said to have been kept in the pond for the use of the alii." This "enclosure for turtles" was described by Charles Alona, an informant, (in Sterling and Summers 1978:249) as:

Pa-honu, an enclosure for turtles that was once located back of Mrs. Wall's present home.

There was once a chief who was so fond of turtle meat that he ordered a sea wall built to keep captured turtles from escaping. Every turtle caught by a fisherman was put into this enclosure. No one else was allowed to partake of turtle meat under penalty of death. No one dared to eat turtle as long as the old chief lived.

Several *heiau* are known to have been located in Waimānalo Ahupua'a (McAllister 1933:190-195), which typically suggests a relatively substantial, resident population during the pre-Contact Period. A large structure (ca. 130 x 110 ft.) located south (*mauka*) of the current project area (Figure 5) was said to have been a *heiau* (Site 24). The possible *heiau* was reported by Mr. Murdoch, an informant on February 21, 1958 (Sterling and Summers 1978:247). According to Sterling and Summers (*ibid*):

Heavy underbrush prevented detailed inspection. Northwest wall appears to be in fairly good state of preservation. "Makai wall is badly damaged." This is the area which is on the accessible side.

16

McAllister's Site 382, located north of the current project area (see Figure 5), was a small heiau (ca. 50 x 90 ft.) situated in an area known as Pohakunui. According to McAllister (1933: 191), the heiau "...was built on the crown of a little hill, at the foot of the palis (sic) on the mountainward edge of the cane field just back of the Waimanalo mill. The site is in fairly good preservation, and the low walls which follow the contours are practically intact..."

Local resident, E.P. Kaniaupio reported a large (ca. 250 x 130 ft.) unnamed *heiau* (McAllister's Site 381) situated on the "...Waimanalo side of Olomana, on the edge of the Waimanalo cane field facing Koolau Range" (McAllister 1933: 191; see Figure 5).

Another indication of the significance of Waimānalo Ahupua'a during the pre-Contact Period was known as Haununaniho (McAllister's Site 383), a pu'uhonua or place of refuge, located "near the seaside of the mill" in Waimānalo (McAllister 1933:191). According to McAllister (ibid):

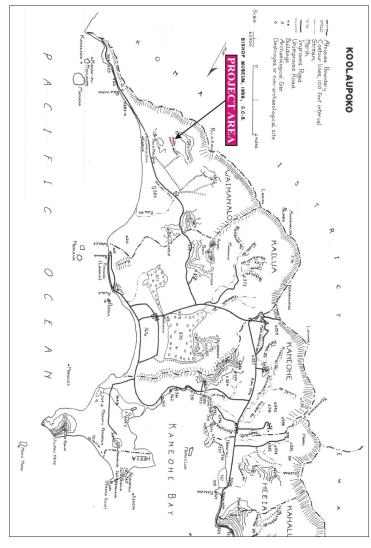
A small hill said to have been famous in older days a place of refuge (*puuhonua*). It is said that as soon as one side knew there was no hope for victory in the battle being fought, the wisest course was to flee as rapidly as possible to Haununaniho, for all the chiefs recognized the sacredness of this hill and the lives of those who reached this elevation were spared.

Several ko'a, or fish shrines, (Site 22) are located along the coast and on the larger adjoining islands of Waimānalo (Sterling and Summers 1978:251, 252, 255; Drolet and Sinoto 2000).

Traditional Hawaiian burials have been documented near the shore in sandy deposits at Bellows Air Force Station and at Waimānalo Bay State Recreation Park. Oral tradition also alludes to burials in caves in the Ko'olau cliffs (Sterling and Summers 1978: 250).

| |

18



#### THE MĀHELE

In the 1840s, traditional land tenure shifted drastically with the introduction of private land ownership based on western law. While it is a complex issue, many scholars believe that in order to protect Hawaiian sovereignty from foreign powers, Kauikeaouli (Kamehameha III) was forced to establish laws changing the traditional Hawaiian economy to that of a market economy (Kame eleihiwa 1992:169-70, 176; Kelly 1983:45, 1998:4; Daws 1968:111; Kuykendall 1938 Vol. I: 145). The Māhele of 1848 divided Hawaiian lands between the king, the chiefs, the government, and began the process of private ownership of lands. The subsequently awarded parcels were called Land Commission Awards (LCAs). Once lands were thus made available and private ownership was instituted, the *maka 'āinana* (commoners), if they had been made aware of the procedures, were able to claim the plots on which they had been cultivating and living.

These claims did not include any previously cultivated land, 'okipū, stream fisheries, or many other resources necessary for traditional survival (Kelly 1983; Kame'eleihiwa 1992:295; Kirch and Sahlins 1992). If occupation could be established through the testimony of two witnesses, the petitioners were awarded the claimed LCA and issued a Royal Patent after which they could take possession of the property (Chinen 1961:16).

At the time of the Māhele in 1848, 147 *kuleana* were claimed in the *ahupua'a* of Waimānalo (Waihona 'Aina Database 2014). Land Commission Awards (LCAs) refer to the lands used for the cultivation of bananas, possibly sweet potato, the presence of taro fields and fish in the *lo'i* ponds. Tuggle's (1994:4) map of the *ahupua'a* of Waimānalo places the taro LCAs along the upper tributaries originating from Pu'u Lanipu, extending down towards the coast and ending where they join to form a single Puha Stream. Sweet potato was grown near Pu'u o Moloka'i (*ibid.*).

A search of the Waihona 'Aina Database (2014), and the REDI Realty Tax Map Key indicated no Land Commission Awards (LCA) were located within the project area. However, based on the location and the availability of fresh water, there is a good chance that the project area may have been under cultivation during the pre-Contact Period. The general Waimānalo Plain area was known to be a place of wet-land taro farming, and terraces and water diversion features were reported in oral history accounts (Handy 1940), especially further up the slope in higher land south and southwest of the project area. Archaeologists have confirmed the presence of such agricultural features in the Waimānalo Ahupua'a.

19

#### HISTORIC PERIOD

An Englishman by the name of Thomas Cummins had arrived in the islands around 1828. He married a High Chiefess, Kaumakaokane, and received an estate of Crown lands in Waimānalo (Hammatt and Shideler 2004). Twenty-two years later, Kauikeaouli (Kamehameha III) leased the entire *ahupua* a of Waimānalo to him for a period of 50 years (*ibid.*). Cummins, and his son John, developed a cattle and horse ranch named the Mauna Loke (Mt. Rosa) where Hawaiian royalty was often entertained (*ibid.*). The introduction of ranching activities brought an end to traditional agriculture in the valley, as indicated by a description of Waimānalo Ahupua'a in the year 1847 (published in the Ka Hoonanea o Ka Manawa, Kuokoa, October 26, 1906, in Sterling and Summers 1978:244) paints a vivid picture of the valley:

...filled with breadfruit, mountain apples, kukui and coconut trees. There were taro patches, with banks covered with ti and wauke plants. Grass houses occupied the dry lands, a hundred of them there and sweet potatoes and sugar cane were much grown....The whole ahupua'a of Waimanalo was leased to white men except the native kuleanas and because the cattle wandered over them... [t]he taro patches that were neatly built at the time when the chiefs ruled over the people and the land, were broken up. The sugar cane, ti, and wauke plants were destroyed. The big trees that grew in those days, died because the roots could not get moisture. The valley became a place for animals.

As the natives left the land, the Cummins Estate bought their *kuleana* in Waimānalo, gaining some 200 additional acres of land (Hammatt and Shideler 2004). Cummins allowed Chinese rice farmers use of the terraces previously growing taro. They grew not only rice, but also sugar cane which, by 1876 with the Reciprocity Treaty, had become the way of the future. John Cummins built a sugar mill and landing pier in the 1880s and sublet his land to the Waimanalo Sugar Company, the majority shares of which he owned.

William Jarrett purchased 670 acres in the upper reaches of the 'ili of Maunawili from the government in 1849, which in turn, was sold to Henry Sawyer in 1855 along with all the *kuleana* lands, to which Sawyer continued to add, eventually forming the Maunawili Ranch (Brennan 2009). The ranch was sold in 1869 to Maria Hio Adams Boyd, the granddaughter of a close advisor to Liholiho (Kamehameha II) (*ibid.*). The ranch stayed in the Boyd family until the Boyd's sold their ranch in 1893 to William Irwin, who became a partner of Claus Spreckels, the so-called "Sugar King" (Adler 1966 in 1880 Brennan 2009). With the addition of the Boyd's

20

ranch, Irwin and Spreckels controlled the processing of the majority of the sugar yield in Hawai'i, including Waimanalo Sugar Company (WSC) (*ibid.*). Once Irwin gained control of WSC, he developed a ditch system to divert water from Maunawili to Waimānalo for its sugar needs.

The early 1900s saw the development of a railroad for transporting cane to the pier in Waimānalo, and general expansion of the successful sugar cane venture. John Cummins sold his shares in the W.S.C. in 1894 and with his death in 1913; his estate sold the remaining lands and leases to W.S.C. (Brennan 2009).

More recently, most of the Waimānalo Plain was under commercial sugar cane production, and this would have had a dramatic effect on any traditional sites or features located on or under the ground surface. The Waimanalo Sugar Company, one of the smallest and least successful in Hawai'i, was established in 1878 and closed in 1947 (Wilcox 1996; Dorrance and Morgan 2000). Historical photographs and maps (Figure 6) indicate vast areas of inland Waimānalo under cane cultivation.

21

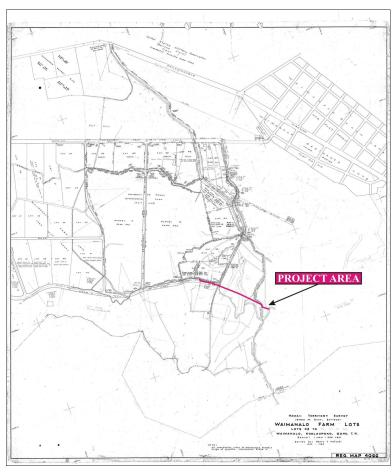


Figure 6: Hawaii Territory Survey Map of Waimanalo Farm Lots, Waimanalo, Koolaupoko, O'ahu, T. H. (Dunn 1954-1955: Reg. Map 4066) Showing Project Area Location.

Ranching activities occurred throughout Waimānalo after sugarcane (Cowan-Smith and Stone 1988). Horse ranching continues to be popular in Waimānalo, although its effects on the landscape and on historic properties are less significant than sugar cane.

# **ARCHAEOLOGY**

Numerous archaeological projects have been conducted along the Waimānalo shoreline, the great majority of which took place within Bellows Air Force Station/ Marine Corps Training Area Bellows (see Dega 2003). The military installation is situated about a mile to the east of the subject project area. The geomorphology and sediments of Bellows are different from the subject property, but the range and density of traditional sites are impressive. A minimum of 23 sites have been designated state site numbers at Bellows, ten of which are pre-Contact to late 19<sup>th</sup> century sites. These include habitations, burials, *heiau*, workshop areas, midden, and possible agricultural features. Another nexus of investigations has Waimānalo Bay State Recreation Park, located south of Bellows; findings included include Davis (1976) that reported a buried traditional cultural layer (Davis 1976) and human burials (Pearson 1971). The locations of selected previously conducted archaeological projects located in the vicinity of the current project are shown in Figure 7.

A handful of studies have been conducted in Waimānalo town itself. In 1993 an archaeological assessment was made for the Job Corps Center site on Hīhīmanu Street; no cultural resources were identified (Sinoto 1993). In 1994 Archaeological Monitoring on the same parcel yielded negative findings for historic properties (Pantaleo 1994).

In 2001, Aki Sinoto Consulting, Inc. conducted an Archaeological Inventory Survey at Board of Water Supply Well III, Waimanalo, Koʻolaupoko, Oʻahu [TMK: (1) 4-1-08:05, 79, & 80] (Drolet and Sinoto 2001). During the survey, two archaeological sites were identified: State Site 50-80-15-4042, which consisted of portions of the Historic Kailua Ditch, a component of the well-known Waimanalo Irrigation System; and State Site 50-80-15-5876, a possible remnant of a railroad berm and two stacked-stone structures.

In 2002, Cultural Surveys Hawai'i conducted an Archaeological Inventory Survey on a 6-acre parcel on Ahiki Street as part of improvements to the USDA Hawai'i Fruit Fly Production Facility; one historic site (the Tai-Lee Ditch, State Site 50-80-15-6427) was identified (Hammatt *et al.* 2002). In 2003, Cultural Surveys Hawai'i conducted an Archaeological Inventory Survey

22

23

on a 9-acre parcel adjacent to the Hammatt *et al.* (2002) project area, no archaeological resources were identified (Hammatt *et al.* 2003).

In 2004, Cultural Surveys Hawai'i conducted a lot feasibility study on two parcels discussed in the included the above-mentioned Hammatt *et al.* (2002) and Hammatt *et al.* (2003) project areas (Monahan 2004). The Monahan (2004) feasibility study concluded that archaeological sites, if present, would be most likely to exist near water sources such as the tributary stream at the western end of the current project area. In 2006, SCS Tome *et al.* 2006) conducted an Archaeological Assessment of the parcels discussed in Hammatt *et al.* (2002), Hammatt *et al.* (2003), and Monahan (2004). The Tome *et al.* (2006) study consisted of a surface survey and subsurface testing; no cultural resources were reported.

In 2010, Cultural Surveys Hawai'i conducted Archaeological Monitoring was conducted at Waimanalo Elementary and Intermediate School during excavations for wastewater improvements; no historic sites were identified (Hunkin *et al.* 2010). In 2010, McElroy (2010) conducted archaeological monitoring for fiber optic installation along portions of Hīhīmanu Street, Kaka'ina Street, Waikupunaha Street, and Mekia Street; no cultural resources were reported. In 2013, Scientific Consultant Services, Inc. conducted Archaeological Monitoring of the mechanical excavation of six trenches in the northeast end of the Department of Hawaiian Home Lands Kakaina Residential Subdivision, located in Waimānalo, Waimānalo Ahupua'a, Ko'olaupoko District, O'ahu Island (TMK: 4-1-08:010, 081, 091); no historic properties were identified (Hazlett and Spear 2013).

Scientific Consultant Services, Inc. conducted an Archaeological Inventory Survey of the subject property in March 2014 (Dagher and Spear 2014, in preparation). During the survey five exposures of the Historic Kailua Ditch were identified. The Historic Kailua Ditch is "...one of the three constituent subdivisions of the [over] 114-year old Waimanalo Irrigation System (State Site 50-80-15-4042) (Drolet and Sinoto 2001:19).

Figure 7: USGS Quadrangle (Koko Head 1999) Showing Locations of Previously Conducted Archaeological Projects in the Vicinity of the Current Project Area.

24

#### CONSULTATION

Consultation was conducted via telephone, e-mail, personal interviews, and the U.S. Postal Service. Consultation was sought from Dr. Kamana'opono M. Crabbe, Chief Executive Officer, Office of Hawaiian Affairs; Hinano Rodrigues, State Historic Preservation Division, Maui; Kailua Hawaiian Civic Club; Ko'olaupoko Hawaiian Civic Club; Aaron Mahi, former O'ahu Island Burial Council Ko'olaupoko District Representative; Ms. Nanette Napoleon, cemetery historian; Leimomi Dierks, Lanikai Canoe Club; and Mr. William Ho'ohuli, community member.

In addition, a Cultural Impact Assessment Notice was published on March 5, 6, and 9, 2014, in *The Honolulu Star-Advertiser* and the April 2014 issue of the OHA newspaper, *Ka Wai Ola* (see Appendix B). These notices requested information of cultural resources or activities in the area of the proposed project, stated the Tax Map Key (TMK) number, and where to respond with pertinent information. Based on the responses, an assessment of the potential effects on cultural resources in the project area and recommendations for mitigation of these effects can be proposed.

# **CULTURAL IMPACT ASSESSMENT INQUIRY RESPONSES**

Analysis of the potential effect of the project on cultural resources, practices or beliefs, the potential to isolate cultural resources, maintain practices or beliefs in their original setting, and the potential of the project to introduce elements that may alter the setting in which cultural practices take place is a requirement of the OEQC (2012:13). As stated earlier, this includes the cultural resources of the different groups comprising the multiethnic community of Hawai'i.

During the consultation process, SCS received one response to the inquiries pertaining to any information that individuals or organizations may have which might contribute to the knowledge of traditional cultural activities that were, or are currently, conducted in the vicinity of the proposed Waimanalo Irrigation Line. Nanette Napoleon, responded via e-mail (dated March 5, 2014) to the inquiry of SCS, stating that:

In my 30 years as a cemetery historian, I have never come across any reference, written or oral, to any historic or pre-historic burials in this location.

26

#### SUMMARY

The "level of effort undertaken" to identify potential effect by a project to cultural resources, places or beliefs (OEQC 2012) has not been officially defined and is left up to the investigator. A good faith effort can mean contacting agencies by letter, interviewing people who may be affected by the project or who know its history, researching sensitive areas and previous land use, holding meetings in which the public is invited to testify, notifying the community through the media, and other appropriate strategies based on the type of project being proposed and its impact potential. Sending inquiring letters to organizations concerning development of a piece of property that has already been totally impacted by previous activity and is located in an already developed industrial area may be a "good faith effort." However, when many factors need to be considered, such as in coastal or mountain development, a good faith effort might mean an entirely different level of research activity.

In the case of the current undertaking, letters of inquiry were sent to individuals and organizations that may have knowledge or information pertaining to the collection of cultural resources and/or practices currently, or previously, conducted in close proximity to the proposed 1,800 feet (548.6 m) long by 2 feet wide (0.0096 m) Main Line Extension Waimānalo Irrigation System Project, Waimānalo, Ko'olaupoko District O'ahu Island, Hawai'i [TMK: (1) 4-1-008:080].

Historical and cultural source materials were extensively used and can be found listed in the References Cited portion of this report. Such scholars as Samuel Kamakau, Martha Beckwith, Jon J. Chinen, Lilikalā Kame'eleihiwa, R. S. Kuykendall, Marion Kelly, E. S. C. Handy and E.G. Handy, Elspeth P. Sterling, and Mary Kawena Puku'i and Samuel H. Elbert continue to contribute to our knowledge and understanding of Hawai'i, past and present. The works of these and other authors were consulted and incorporated in this report where appropriate. Land use document research was supplied by the Waihona 'Aina Database (2014).

# CULTURAL ASSESSMENT AND RECOMMENDATIONS

Analysis of the potential effect of the project on cultural resources, practices or beliefs, its potential to isolate cultural resources, practices or beliefs from their setting, and the potential of the project to introduce elements which may alter the setting in which cultural practices take place is a suggested guideline of the OEQC (2012). Based on the response from those organizations and individuals contacted, the proposed project area has not been used for

27

traditional cultural purposes within recent times. Based on historical research and the response from those organizations and individuals contacted, it is reasonable to conclude that Hawaiian rights related to gathering, access or other customary activities within the project area will not be affected and there will be no adverse effect upon cultural practices or beliefs.

# REFERENCES

Allen, Jane, Mary Riford, Paul Brennan, David Chaffee, Linda Scott Cummings, Carol Kawachi, Lori Liu, and Gail Murakami

2002 `Kula and Kajawai: Geoarchaeological and Historical Investigations in Middle Maunawili Valley, Kailua, Ko`olau Poko, O`ahu. Prepared for HRT, LTD. On file at the State Historic Preservation Division, Kapolei.

Armstrong, R.W. (Editor)

1983 Atlas of Hawaii, 2<sup>nd</sup> Edition. The University of Hawaii Press, Honolulu.

Brennan, Paul

2009 "Maunawili Ranch". Kailua. Kailua Historical Society.

Chinen, Jon

1961 Original Land Titles in Hawaii. Copyright 1961 Jon Jitsuzo Chinen. Library of Congress Catalogue Card No. 61-17314.

Cowan-Smith, V., and B.D. Stone

1988 Aloha Cowboy. University of Hawaii Press, Honolulu, Hawai'i.

Davis, B.

1976 Archaeological Survey and Testing at the Waimanalo Bay State
Recreational Area, Ko'olau-Poko, Waimanalo, O'ahu Island. On file at
the State Historic Preservation Division, Kapolei, Hawai'i.

Daws, G.

1968 Shoal of Time: History of the Hawaiian Islands. University of Hawai'i Press, Honolulu.

Dega, M.

2003 Archaeological Monitoring and Sampling During Removal of Two Underground Storage Tanks at Sherwood Forest County Park, Waimanalo, Ko'olaupoko District, O'ahu Island, Hawai'i, for DERP/FUDS. Prepared for U.S. Army Corps of Engineers. Scientific Consultant Services, Inc., Honolulu.

Dega, M.F., K. Latinis, and R. Ogg

1998 Archaeological Monitoring and Sampling During Excavations for the Removal of Excess Land Underground Storage Tanks at Site ST-11 at Bellows Air Force Station Hawai`i, Waimanalo, Ko`olaupoko District, O`ahu Island, Hawai`i. Scientific Consultant Services, Inc., Honolulu.

29

Appendix B B-16

28

#### Dixon, B.

1993 An Archaeological Reconnaissance of Five Board of Water Supply Wells on O'ahu, Hawaii. On file at the State Historic Preservation Division, Kapolei.

#### Dorrance, W.H., and F.S. Morgan

2000 Sugar Islands: The 165-Year Story of Sugar in Hawai'i. Mutual Publishing, Honolulu.

#### Drolet, P., and A. Sinoto

2000 Archaeological Inventory Survey, BWS Waimanalo Well III, Waimanalo, Ko'olaupoko, O'ahu (TMK: 4-1-0805, 79, & 80). On file at the State Historic Preservation Division, Kapolei.

#### Foote, D.E., E.L. Hill, S. Nakamura, and F. Stephens

1972 Soil Survey of Island of Kauai, Oahu, Maui, Molokai, and Lanai, State of Hawaii. U.S. Department of Agriculture, Soil Conservation Service, in cooperation with the University of Hawaii Agricultural Experiment Station, Washington, D.C.

### Hammatt, H.H., and D. Borthwick

1988 Archaeological Reconnaissance of Mauka Portion of Phase II:
Waimanalo Agricultural Park, Waimanalo, O`ahu. On file at the State
Historic Preservation Division, Kapolei.

# Hammatt, H.H. and D.W. Shideler

2004 Archaeological Monitoring Plan for the Proposed Wastewater System and Utilities Upgrades Kaiona Beach Park, Waimānalo Ahupua`a, Ko`olaupoko, O`ahu. Prepared for Hawai`i Waters Technology, LTD. Cultural Surveys Hawai`i, Inc., Kailua.

#### Hammatt, H.H., D. W. Shideler, and S. D. M. Freeman

2002 Archaeological Inventory Survey in Support of Modifications of the USDA Fruit Fly Production Facility at Waimānalo, Ko'olaupoko, O'ahu (TMK 4-1-26:Por. 1). Cultural Surveys Hawai'i, Kailua.

### Hammatt, H.H., D. W. Shideler, and S. D. M. Freeman

2003 Archaeological Inventory Survey in Support of Expansion of the USDA Fruit Fly Production Facility, Addendum to Archaeological Inventory Survey in Support of Modifications of the USDA Fruit Fly Production Facility at Waimānalo, Ko'olaupoko, O'ahu (TMK 4-1-26: Por 1). Cultural Surveys Hawai'i, Kailua.

# Handy, E.S. Craighill

1940 The Hawaiian Planter. Bernice Pauahi Museum Press, Honolulu.

# Handy, E.S. Craighill and Elizabeth Handy

1972 Native Planters in Old Hawaii. Bishop Museum Bulletin 233. Bishop Museum Press, Honolulu.

#### Hazlett and Spear

2013 Archaeological Monitoring Report for the Department of Hawaiian Home Lands (DHHL) Kakaina Subdivision in Waimanalo, Waimanalo Ahupua'a, Ko'olaupoko District, Island of O'ahu, Hawai'i [TMK (1) 4-1-08:010, 081, and 091]. Scientific Consultant Services, Inc., Honolulu.

#### Hunkin, N., D. Borthwick, and H. H. Hammatt

2010 Final Archaeological Monitoring Report for the Reconstruction of Wastewater Systems at Waimanalo Elementary and intermediate School, Waimānalo Ahupua`a, Ko`olaupoko District, O`ahu Island TMK: [1] 4-1-09:12. Prepared for CH2M Hill and the Department of Education, state of Hawaii. Cultural Surveys Hawai`i, Kailua.

#### Kamakau, Samuel

1991 *Tales and traditions of the People of Old.* Bishop Museum Press, Honolulu.

#### Kame'eleihiwa, Lilikalā

1992 Native Land and Foreign Desires: Pehea La E Pono Ai? Bishop Museum Press Honolulu

#### Kelly, Marion

1983 Na Māla o Kona: Gardens of Kona. Report 83-2, Department of Anthropology. Bishop Museum. Bishop Museum Press, Honolulu.

1998 A Gunboat Diplomacy, Sandalwood Lust and National Debt. In Ka Wai Ola o OHA, Vol. 15, No. 4, April 1998.

#### Kirch, Patrick

1985 Feathered Gods and Fishhooks: An Introduction to Hawaiian Archaeology and Prehistory. University of Hawaii Press, Honolulu.

2011 "When Did the Polynesians Settle Hawai'i? A Review of 150 Years of Scholarly Inquiry and a Tentative Answer," in *Hawaiian Archaeology*. 12 (2011) pp. 3-26.

#### Kirch, Patrick V. and Marshall Sahlins

1992 Anahulu. Vol. 1 and 2. University of Chicago Press, Chicago.

31

30

Kuykendall, R.S.

1938 The Hawaiian Kingdom. Vol. 1. University of Hawai'i Press, Honolulu.

Lucas, Paul F. Nahoa

1995 A Dictionary of Hawaiian Legal Land-terms. Native Hawaiian Legal Corporation. University of Hawai'i Committee for the Preservation and Study of Hawaiian Language, Art and Culture. University of Hawai'i Press, Honolulu.

Lvons, C. J.

1875 "Land Matters in Hawaii 2," The Islander, June 9, 1875. Honolulu,

McAllister, J. Gilbert

1933 Archaeology of O'ahu. Bernice Pauahi Bishop Museum, Honolulu.

McElroy, W. K.

2010 Final: Archaeological Monitoring Report for the Sandwich Isles Communications Fiber Optic Duct Line Project, 'Olu'olu to Mekia St., Waimanalo Ahupua'a, Ko'olaupoko District, Island of O'ahu, Hawai'i, Portions of TMKs: (1) 4-1-08, 09, 21, 23, 24, 26, and 32. Garcia and Associates. Kailua.

Monahan, C.M.

2004 Feasibility Study of a 9.60-Acre Lot in Waimanalo for the Department of Hawaiian Homelands, Waimanalo Ahupua'a, Ko'olaupoko District, Island of O'ahu, Hawai'i [TMK: 4-1-08:11]. Prepared for Austin, Tsutsumi & Associates. Scientific Consultant Services, Inc., Honolulu, Hawai'i.

Neller, E.

1980 Waimanalo Ditch System: Photo Survey. On file at the State Historic Preservation Division, Kapolei.

Pantaleo, J.

1994 Letter Report to Tom Dye RE. Monitoring at the Hawaii Job Corps Center in Waimanalo, O'ahu. Prepared for the Hawai'i State Historic Preservation Division by Aki Sinoto Consulting, Honolulu, Hawai'i.

Parker, Patricia L., and Thomas F. King

1990 Guidelines for Evaluating and Documenting Traditional Cultural Properties. National Register Bulletin 38. Washington, D.C.: National Park Service. Pearson, R.

1971 Archaeological Reconnaissance Survey: Waimanalo Bay State Recreation Area, Waimanalo, Oahu. On file at the State Historic Preservation Division, Kapolei.

Pestana Elizabeth and Robert L. Spear

2014 Archaeological Inventory Survey of the Waimanalo Irrigation Line Project Waimānalo Ahupua`a, Ko`olaupoko District, O`ahu Island, Hawai`i [TMK: (1) 4-1-008:080] (in preparation). Scientific Consultant Services Inc., Honolulu.

Pukui, Mary Kawena, Samuel Elbert, Esther Mookini

1974 Place Names of Hawaii. University of Hawai`i Press, Honolulu.

Sinoto, A.

1993 Letter report to Tom Dye RE. Hawaii Job Corps Center, Waimanalo, O'ahu TMK 4-1-09:1 Lot A. Prepared for the Hawai'i State Historic Preservation Division by Aki Sinoto Consulting, Honolulu.

Sterling E. and C. Summers

1976 Sites of O'ahu. Bishop Museum Press, Honolulu.

Tome, G., L. Morawski, and Spear, R.L.

2006 Archaeological Assessment of Two Parcels Totaling 20 Acres in Waimanalo, Waimanalo Ahupua`a, Ko`olaupoko District, Island of O`ahu, Hawai`i [TMK (1) 4-1-08:011 AND (1) 4-1-23:065] and [TMK (1)4-1-08:91, 92, 10, 81]. Scientific Consultant Services, Inc., Honolulu.

Tuggle, David

1994 Archaeological Research of Areas Proposed for Development of Military
Family Housing and Expansion of Military Training at Bellow Air Force
Station, Oahu. International Archaeological Research Institute, Inc.,
Honolulu.

United States Geological Survey

1999 Koko Head Quadrangle, Hawaii. 1:24,000. 7.5 Minute Series. Washington, D.

Waihona 'Aina Database

2014 https://www.waihona.com. Accessed April 2014.

Wilcox, C.

1996 Sugar Water: Hawaii`s Plantation Ditches. University of Hawai`i Press, Honolulu.

32

33

#### APPENDIX A: EXAMPLE LETTER OF INQUIRY

Dear:

In compliance with the State of Hawai'i Revised Statute (HRS) Chapter 343 Environmental Impact Statements Law, and in accordance with the State of Hawai'i Department of Health's Office of Environmental Quality Control (OEQC) Guidelines for Assessing Cultural Impacts as adopted by the Environmental Council, State of Hawai'i on November 19, 1997, Scientific Consultant Services, Inc. (SCS) is in the process of preparing a Cultural Impact Assessment (CIA) pertaining to the proposed Waimanalo Irrigation Line to be located on land owned by the State of Hawai'i within Waimānalo Ahupua'a, Ko'olaupoko District, O'ahu Island [TMK: (1) 4-1-008:080] (Figures 1 through 3).

According to the *Guidelines for Assessing Cultural Impacts* (Office of Environmental Quality Control, Nov. 1997):

The types of cultural practices and beliefs subject to assessment may include subsistence, commercial, residential, agricultural, access-related, recreational, and religious and spiritual customs...The types of cultural resources subject to assessment may include traditional cultural properties or other types of historic sites, both man made and natural which support such cultural beliefs...

We are asking you for any information that you or other individuals have which might contribute to the knowledge of traditional cultural activities that were, or are currently, conducted in the vicinity of the project area. We are also asking for any information pertaining to traditional cultural activities or traditional rights which may be impacted by the proposed irrigation line. The results of the cultural impact assessment are dependent on the response and contributions made by individuals and organizations, such as XXXX.

Enclosed are maps showing the proposed project areas. Please contact me at the Scientific Consultant Services, Honolulu, office at (808) 597-1182 or via e-mail (cathy@scshawaii.com) with any information or recommendations concerning this Cultural Impact Assessment. Sincerely,

Cathleen Dagher Senior Archaeologist Enclosures (3)

Cc: Dr. Kamana`opono M. Crabbe, Chief Executive Officer, Office of Hawaiian Affairs; Hinano Rodrigues, State Historic Preservation Division, Maui; Kailua Hawaiian Civic Club; Ko`olaupoko Hawaiian Civic Club; Aaron Mahi, former O`ahu Island Burial Council Ko`olaupoko District Representative; Ms. Nanette Napoleon, community member; Leimomi Dierks, Lanikai Canoe Club; William Ho`ohuli, community member

A1

Appendix B B-19

Α

# APPENDIX B: LEGAL NOTICE AND AFFIDAVIT

AFFIDAVIT OF PUBLICATION IN THE MATTER OF SCS Proj 1533 Waimanalo Irrigation Line CIA STATE OF HAWAII City and County of Honolulu MAR 1 0 2014 # Pages:\_\_\_1 Doc. Date: Notary Name: Patricia K. Reese First Judicial Circuit Affidavit of Doc. Description: Publication NOTARY Liss Kaukani being duly sworn, deposes and says that she is a clerk, duly authorized to execute this affidavit of Ohah Publications, Inc. publisher of The Honolulu Star-Advertises and MidWeek, that said newspapers are newspapers of general circulation in the State of Hawaii, and that the attached notice is true notice as was published in the detrementioned newspapers as follows: Honolulu Star-Advertiser 3 times on: 03/05, 03/06, 03/09/2014 Midweek Wed. \_\_0\_ times on: \_\_\_\_\_ times on: And that affiant is not a partylio or in any way interested in the above entitled matter.

Liss Nablani Subscribed to and sworn before me this 1010 day NOTARY PUBLIC Ad# 0000607373

Information requested by Scientific Consultant Services, Inc. (SCS) on cultural resources or on-going cultural activities on or near the proposed Waimanalo Irrigation Line to be located on land owned by the State of Hawai'i within Waimānalo Ahupua'a, Ko'olaupoko District, O'ahu Island [TMK: (1) 4-1-008:080]. Please respond within 30 days to Cathleen Dagher at (808) 597-1182.

В1

Appendix B B-20

В

# APPENDIX C: EXAMPLE FOLLOW-UP LETTER

Dear:

This is our follow-up letter to our February 28, 2014 letter, which was in compliance with the statutory requirements of the State of Hawai'i Revised Statute (HRS) Chapter 343 Environmental Impact Statements Law, and in accordance with the State of Hawai'i Department of Health's Office of Environmental Quality Control (OEQC) Guidelines for Assessing Cultural Impacts as adopted by the Environmental Council, State of Hawai'i, on November 19, 1997.

Scientific Consultant Services, Inc. (SCS) is in the process of preparing a Cultural Impact Assessment (CIA) pertaining to the proposed Waimanalo Irrigation Line to be located on land owned by the State of Hawai'i within Waimānalo Ahupua'a, Ko'olaupoko District, O'ahu Island [TMK: (1) 4-1-008:080].

We are seeking any information that you, or other individuals, may have which might contribute to the knowledge of traditional cultural activities that were, or are currently, conducted in the vicinity of the project area. We are also asking for any information pertaining to traditional cultural activities or traditional rights which may be impacted by the proposed irrigation line. The results of the cultural impact assessment are dependent on the response and contributions made by individuals and organizations, such as XXXX.

Please contact me at the Scientific Consultant Services, Honolulu, office at (808) 597-1182 or via e-mail (cathy@scshawaii.com) with any information or recommendations concerning this Cultural Impact Assessment.

Sincerely,

Cathleen Dagher Senior Archaeologist

Cc: Dr. Kamana`opono M. Crabbe, Chief Executive Officer, Office of Hawaiian Affairs; Hinano Rodrigues, State Historic Preservation Division, Maui; Kailua Hawaiian Civic Club; Ko`olaupoko Hawaiian Civic Club; Aaron Mahi, former O`ahu Island Burial Council Ko`olaupoko District Representative; Leimomi Dierks, Lanikai Canoe Club; William Ho`ohuli, community member

C1

Appendix B B-21

C

# Appendix C

**Biological Resources Assessment** 

# Natural resources survey for a proposed irrigation line, Waimānalo, Oʻahu

May 20, 2014 rev. December 9, 2014

DRAFT

AECOS No. 1385B

Susan Burr, Eric Guinther, and Katie Laing AECOS, Inc. 45-939 Kamehameha Hwy, Suite 104 Kāne'ohe, Hawai'i 96744 Phone: (808) 234-7770 Fax: (808) 234-7775

# Introduction

Department of Hawaiian Home Lands (DHHL) is constructing a new subdivision in Waimānalo called Kaka'ina (Figure 1). To facilitate construction of the subdivision, the Wong Farm has been relocated to an adjacent parcel (TMK: 4-1-008:080; see Figure 2). Hawai'i Department of Agriculture (DOA) is proposing to extend an existing water line on College of Tropical Agriculture and Human Resources (CTAHR) land at TMK: 4-1-026:004 (C&C-DPP, 2014) to provide irrigation water to the new farm site.

This report¹ presents results from a biological resources survey undertaken along the proposed pipeline route. The primary purpose of the survey was to determine if any biological species that are currently listed, or proposed for listing under either federal or State of Hawai¹i endangered species statutes occur within or adjacent to the proposed route. Federal and state listing status follows that in the following documents: Department of Land and Natural Resources (DLNR, 1998) and U.S. Fish and Wildlife Service (USFWS, 2005a, 2005b, 2014).

AECOS Inc. [FILE: 1385B.DOC] Page | 1

Natural Resources Survey Waimānalo, Oʻahu

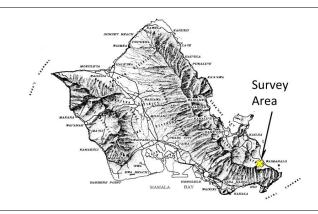


Figure 1. Location of Project area in Waimānalo, Oʻahu.

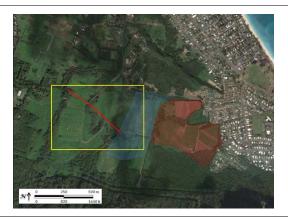


Figure 2. General project area (yellow box) with irrigation line (red line). Wong Farm relocation (blue shaded area), and planned Kaka'ina subdivision (red shaded area; after Group 70 Intl., 2011).

AECOS Inc. [FILE: 1385B.DOC] Page | 2

 $<sup>^{\</sup>rm I}$  This report has been prepared for Belt Collins and will become part of the administrative record.

# Methods

Flora and faunal surveys were conducted by Eric Guinther and Susan Burr on April 23, 2014. The surveys entailed traversing the general route of the proposed water line on foot. A handheld GNSS unit (Trimble GeoXH 6000 Series) was used to record progress of the survey (survey path) as well as any feature locations (Figure 3). Susan Burr returned to the site on November 24, 2014 to determine if hydric soils are present in former agriculture ponds in the vicinity of the proposed water line. The results of that investigation are included as Attachment A.

# **Botanical Survey**

Plants were identified in the field and those not immediately identifiable were photographed and/or a piece "collected" for identification in the laboratory. Plant names follow *Manual of the Flowering Plants of Hawai'i* (Wagner, Herbst, & Sohmer, 1999) for native and naturalized flowering plants and *A Tropical Garden Flora* (Staples & Herbst, 2005) for crop and ornamental plants. Revised plant names from various more recently published papers are as summarized in Imada (2012).

# Fauna Survey

Timed bird counts were conducted at five point count stations (Fig. 3). All birds observed during a 5 or 10 minute viewing period were recorded within a visible radius of the observer and by listening for vocalizations. Time not spent counting at point count stations was used to search the rest of the site for species and habitats not detected during the point counts. Incidental sightings were noted when encountered. Point counts and incidental observations were conducted in the morning on April  $23^{\rm rd}$  between 10:00 and 12:00. Weather conditions during the survey period were ideal, with no rain and excellent visibility. Species identifications were verified with A Photographic Guide to the Birds of Hawaii: the Main Islands and Offshore Waters (Denny, 2010). Taxonomy follows the Checklist of North and Middle American Birds by American Ornithologists' Union (AUO, 2013).

# Results

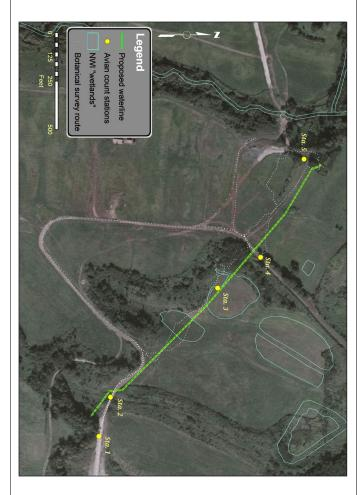
#### **Botanical Resources**

A list of all plant species encountered (flora) in the April 2014 survey is included in Table 1. A total of 39 plant taxa from 16 families was observed.

AECOS Inc. [FILE: 1385B.DOC]

Page | 3





Natural Resources Survey Waimānalo, Oʻahu

Table 1. Flora observed for a new water line at CTAHR in Waimānalo, Oʻahu.

Family Species	Common name	Status	Abund.	Notes
EL OW.	ERING PLANTS			
	COTYLEDONS			
ACANTHACEAE	OTTELDONS			
Asystasia gangetica (L.) T.	Chinese violet			
Anderson	difficate violet	Nat	0	
AMARANTHACEAE				
Alternanthera pungens Kunth	khaki weed	Nat	IJ	
ASTERACEAE (COMPOSITAE)				
Ageratum conyzoides L.	maile hohono	Nat	U1	
Calyptocarpus vialis Less.		Nat	U	
Bidens alba (L.) DC.	beggartick	Nat	A	
Emilia fosbergii Nicolson	Flora's paintbrush	Nat	U	
Sphagneticola trilobata (L.) Pruski	wedelia	Nat	U	<1>
Synedrella nodiflora (L.) Gaertn.	node weed	Nat	U	<1>
BORAGINACEAE				
Heliotropium currassavicum L.	kīpūkai	Ind	IJ	<1>
BRASSICACEAE				
Lepidium virginicum L.		Nat	U3	<1>
CONVOLVULACEAE				
Ipomoea obscura (L.) Ker-Gawl.		Nat	U	
CUCURBITACEAE				
Coccinia grandis (L.) Voigt	scarlet-fruited			
	gourd	Nat	R	
EUPHORBIACEAE	8			
Euphorbia hirta L.	garden spurge	Nat	R	
Ricinus communis L.	castor bean	Nat	U	
Phyllanthus debilis Klein ex Willd.	niruri	Nat	R	
FABACEAE				
Canavalia cathartica Thours	maunaloa	Nat	R	
Leucaena leucocephala (Lam.)	koa haole			
deWit		Nat	Α	
Macroptilium atropurpureum (DC.)				
Urb.		Nat	U	
Mimosa pudica L.	sensitive plant	Nat	U	
Neonotonia wightii (Wight &	•		-	
Arnott) Lackey	glycine vine	Nat	AA	
GOODINACEAE				
Scaevola sericea Vahl	naupaka kahakai	Nat	R	<1>
MALVACEAE	puna nananai		••	
Malvastrum coromandelianum (L.)	false mallow		_	
Garcke		Nat	С	

AECOS Inc. [FILE: 1385B.DOC] Page | 5 Natural Resources Survey WAIMĀNALO, OʻAHU

# Table 1 (continued).

MALVACEAE				
Sida ciliaris L.		Nat	03	
Sida rhombifolia L.		Nat	0	
Sida spinosa L.	prickly sida	Nat	0	<1>
MYRTACEAE				
Syzygium cuminii (L.) Skeels	Java plum	Nat	01	
PHYTOLACCACEAE	•			
Rivina humilis L.	coral berry	Nat	R	
SOLANACEAE	•			
Solanum torvum Mill.		Nat	R	
VERBENACEAE				
Citharexylum spinosum L.	fiddlewood	Nat	U	
Verbena litoralis Kunth	ōwī	Nat	R	
FLOW	VERING PLANTS			
MON	OCOTYLEDONS			
POACEAE (GRAMINEAE)				
Cenchrus purpureus (Schumach.)	-1	N - 4	D2	
Marrone	elephant grass	Nat	R3	
Chloris barbata (L.) Sw.	swollen	Nat	С	
. ,	fingergrass	Nat	C	
Chloris virgata Sw.	feather fingergrass	Nat	U	
Cynodon dactylon (L.) Pers.	Bermuda grass	Nat	U	
Eleusine indica (L.) Gaertn.	wiregrass	Nat	0	
Paspalum fimbriatum Kunth	Panama grass	Nat	R	<1>
Urochloa maxima (Jacq.) R. D.	Guinea grass	Nat	AA	
Webster		Nat	AA	
Urochloa maxima var. trichoglume	~~~~~ ~~~i~ ~~~~	Mat	AA	
(Robyns) R. D. Webster	green panic grass	Nat	AA	
Urochloa mutica (Forssk.) Nguyen	California grass	Nat	R2	

# Legend to Table 1:

#### Status = distributional status

Ind - indigenous; native to Hawai'i, but not unique to the Hawaiian Islands. Nat - naturalized, exotic, plant introduced to the Hawaiian Islands since the arrival of Cook Expedition in 1778 and well-established outside of cultivation.

 $Abundance = occurrence \ ratings \ for \ plants \ in \ survey \ area \ in \ April \ 2014.$ 

only one or two plants seen. R - Rare -

U - Uncommon - several to a dozen plants observed.

0 - Occasional - found regularly, but not abundant anywhere.
C - Common - considered an important part of the vegetation and observed numerous times.

A - Abundant - found in large numbers; may be locally dominant.

AA - Abundant - very abundant and dominant; defining vegetation type.

AECOS Inc. [FILE: 1385B.DOC] *Page* | **6** 

Natural Resources Survey Waimānalo, Oʻahu

#### Table 1 (continued).

Numbers (as in R3) offset occurrence ratings (1 – several plants; 2 – many plants; 3 – abundant in a limited area) in cases where distribution across the survey area may be limited, but individuals seen are more than indicated by the occurrence rating alone

Notes = <1> - not reported by David and Guinther (2012); see text.

We note that this area was previously surveyed for plants by David and Guinther (2012). Plant species marked with note <1> in Table 1 were not reported in the 2012 survey. All are rare or uncommon plants in the present survey that were either missed in 2012, or have appeared here since. Neither explanation is unusual. In the previous survey, a total of 6 species that are considered native or early Polynesian introductions were recorded in the field and scrub vegetation types in a survey that covered a large proportion of the CTAHR lands in Waimānalo. In the present survey, only one native— $k\bar{l}p\bar{u}kai$  ( $Heliotropium\ currassavicum$ ), a small herbaceous plant—was observed for a percentage native species of 2.6%; in the broad survey of CTAHR lands, seven species (6%) of 114 species recorded were native/Polynesian introduced. However, only one indigenous species and 6 Polynesian introduced species were recorded (David & Guinther, 2012).

The vegetation on the site comprises grassland (pasture land) and narrow, winding areas of forest/scrub that follow an old irrigation ditch. Pasture land is a mixture of grasses and other herbaceous plants, and here, grasses (Family Poaceae) are the most represented family by number of species as well as a areal coverage (Figs. 4 and 5) in our survey. Non-grasses abundant here are glycine vine (Neonotonia wightii) and a common beggartick (Bidens alba). The forest/forest scrub is mostly koa haole (Leucaena leucocephala), with some Java plum (Syzygium cuminii) and fiddlewood (Citharexylum spinosum), and is confined to areas bordering the pastures.

# **Avifaunal Resources**

A total of 25 individual birds representing eight different species were recorded during station counts (Table 2). Between 0 and 3 birds were observed at Stas. 1 through 3, while 10 and 12 birds were observed at Stas. 4 and 5, respectively. An additional 17 birds, including two additional species, were recorded as incidental sightings. All birds observed are commonly found in disturbed areas such as the area surveyed.

AECOS Inc. [FILE: 1385B.DOC] Page | 7

Natural Resources Survey Waimānalo, Oʻahu



Figure 4. Vegetation in area of count-station Sta. 3 looking northwest. A field of Guinea grass surrounded to the north and beyond by *koa haole* scrub forest.



Figure 5. Vegetation looking west towards count-station Sta. 5, with a field of Guinea grass in foreground and mixed forest beyond.

AECOS Inc. [FILE: 1385B.DOC] Page | 8

Natural Resources Survey

Waimānalo, Oʻahu

 $Table~2.~Avifauna~observed~during~survey~of~April~23, 2014~or~reported~by\\ David~and~Guinther~(2012)~from~CTAHR~lands~in~Waimānalo.$ 

Scientific Name	Status	Sta./ count	Notes
GALLIFORMES			
	es		
		1/4	
		1/4	
	_		
ruvo cristatus	А		
NUMIDIDAE - Guineafowl			
	D		
Ü			
PELECANIFORMES			
Bubulcus ibis	Α		
CHARADRIE CRAFE			
	_		
		F /1	
Piuviaiis fuiva	MI	5/1	
COLUMBRIEORMES			
	Α		
	A		
		-/-	
PASSERIFORMES			
ALAUDIDAE			
Alauda arvensis	Α		
Pycnonotus cafer	A		
Pycnonotus jocosus	Α		
-		1/3	
CETTIDAE – Cettia Warhlers & Allies	:		
	-		
. Sould dipriorie			
ZOSTEROPIDAE - White-eves			
· · · · · · · · · · · · · · · · · · ·		1/1,	
Zosterops japonicus	Α	4/2,	
		I/1	
		1/ 1	
	GALLIFORMES  Phasianinae – Pheasants & Partridg  Phasianinae – Pheasants & Allies  Francolinus pondicerianus  Gallus gallus  Phasianus colchicus  Pavo cristatus  NUMIDIDAE - Guineafowl  Numida meleagris  PELECANIFORMES  RDEIDAE – Herons, Bitterns, & Allies  Bubulcus ibis  CHARADRIIFORMES  CHARADRIIFORMES  CHARADRIIFORMES  COLUMBRIFORMES  COLUMBRIFORMES  COLUMBIDAE - Lapwings & Plover  Pluvialis fulva  COLUMBRIFORMES  COLUMBIDAE - Pigeons & Doves  Columba livia  Steptopelia chinensis  Geopelia striata  PASSERIFORMES  ALAUDIDAE  Alauda arvensis  PYCNONOTIDAE - Bulbuls  Pycnonotus cafer  Pycnonotus jocosus  CETTIDAE – Cettia Warblers & Allies  r Cettia diphone  ZOSTEROPIDAE – White-eyes	GALLIFORMES  HASIANIDAE – Pheasants & Partridges  Phasianinae – Pheasants & Allies  Francolinus pondicerianus A  Gallus gallus D  Phasianus colchicus A  Pavo cristatus A  NUMIDIDAE - Guineafowl  Numida meleagris D  PELECANIFORMES  RDEIDAE – Herons, Bitterns, & Allies  Bubulcus ibis A  CHARADRIIFORMES  CHARADRIIFORMES  CHARADRIIFORMES  COLUMBIFORMES  COLUMBIFORMES  COLUMBIFORMES  COLUMBIFORMES  COLUMBIDAE – Pigeons & Doves  Columba livia A  Steptopelia chinensis A  Geopelia striata A  PASSERIFORMES  ALAUDIDAE  Alauda arvensis A  PYCNONOTIDAE – Bulbuls  Pycnonotus cafer A  Pycnonotus cafer A  Pycnonotus jocosus A  CETTIDAE – Cettia Warblers & Allies  r Cettia diphone A  ZOSTEROPIDAE – White-eyes	GALLIFORMES  HASIANIDAE - Pheasants & Partridges  Phasianinae - Pheasants & Allies  Francolinus pondicerianus A I/4  Gallus gallus D  Phasianus colchicus A  NUMIDIDAE - Guineafowl  Numida meleagris D  PELECANIFORMES  RDEIDAE - Herons, Bitterns, & Allies  Bubulcus ibis A  CHARADRIIFORMES  CHARADRIIFORMES  CHARADRIIFORMES  COLUMBRIFORMES  COLUMBIDAE - Lapwings & Plovers  Pluvialis fulva MI 5/1  COLUMBRIFORMES  COLUMBIDAE - Pigeons & Doves  Columba livia A  Steptopelia chinensis A  Geopelia striata A 3/2  PASSERIFORMES  ALAUDIDAE  Alauda arvensis A  PYCNONOTIDAE - Bulbuls  Pycnonotus cafer A  Pycnonotus jocosus A 5/1, 1/3  CETTIDAE - Cettia Warblers & Allies  r Cettia diphone A  ZOSTEROPIDAE - White-eyes  1/1,  Zosterops japonicus A 4/2,

AECOS Inc. [FILE: 1385B.DOC] Page | 9

Natural Resources Survey Waimānalo, Oʻahu

Table 2 (continued).

Family Common Name	Scientific Name	Status	Sta./ count	Notes
	TIMALIIDAE - Babblers			
Red-billed Leiothrix	Leiothrix lutea	Α		
	TURDIDAE - Thrushes			
White-rumped Shama	Copsychus malabaricus	Α		
wince rumped ondina	copsychias malazaricas	••		
	STURNIDAE - Starlings			
Common Myna	Acridotheres tristis		4/1,	
dominion 1-1,114	11011400110100011010	Α	I/3	
			1,0	
	EMBERIZIDAE - Emberizids			
Red-crested Cardinal	Paroaraia coronata	Α		
nea crestea daramar	Turourata coronata	••		
CARI	DINALIDAE – Cardinals, Saltators & A	Allies		
Northern Cardinal	Cardinal cardinalis	Α	I/4	
			,	
FRINGILLI	DAE - Fringilline and Carduline Finch	nes & Al	lies	
	Carduelinae – Carduline Finches			
House Finch	Carpodacus mexicanus	Α	4/1	
	<u>r</u>		,	
	ESTRILDIDAE - Estrildid Finches			
	Estrilidinae - Estrilidine Finches			
Common Waxbill	Estrilda astrild	Α	I/5	
Java Sparrow	Padda oryzivora	Α		
	•			
_	onchurinae – Mannikins and Munia	-		
Chestnut Munia	Lonchura atricapilla	Α	5/10	<1>
Legend to Table 2:				
legenu to Table 2.				
tatus = distributional sta	tus			
A - Alien -	introduced to the Hawaiian Islands b			
D - Domesticated-	species not considered to be establi	shed in	the wild	on the Is
	of Oʻahu			
MI – Migrant - migra	tory bird occurring in Hawaiʻi for a port	tion of th	e year	
	of location where birds were observed			
1 - Sta. 1 -	koa haole forest at ditch			
2 - Sta. 2 -	ditch under road with Guinea grass a		ant grass	;
3 - Sta. 3 - 4 - Sta. 4 -	California grass field near end of wat koa haole forest adjacent to Waikupu		ad	
4 - Sta. 4 - 5 - Sta. 5 -	koa haole forest adjacent to Walkupt koa haole forest at start of water line		au	
5 - Sta. 5 - I – Incidental -	observed but not at a designated cou		n	
i – incidental -	not observed during April 23, 2014 s		11	
	letected per 10-minute viewing period	uivey		
	rom CTAHR survey by David and Guintl	ner (2013	2)	
Tr mot reported i		(2012	- J·	

AECOS Inc. [FILE: 1385B.DOC]

Page | **10** 

Natural Resources Survey Waimānalo, Oʻahu

Few native animal species find useful habitat in the non-native vegetation in the survey area. All avian species observed are considered alien to the Hawaiian Islands, except the Pacific golden plover or *kōlea* (*Pluvialis fulva*), a migratory species that winters in the Hawaiian Islands. This species is protected under the Migratory Bird Treaty Act (MBTA). Under the Act, taking, killing or possessing migratory birds is unlawful.

#### Other Fauna

Other fauna observed include two dragonflies and the small Asian mongoose (*Herpestes javanicus*). The small Asian mongoose is native to south and southeast Asia and was purposefully introduced into Hawai'i to aid in reduction of rat population at sugarcane plantations.

The scarlet skimmer dragonfly (*Crocothemis servilia*) was regularly observed during the survey, especially around Sta. 5. The common green darner dragonfly (*Anax junius*) was observed once or twice. The scarlet skimmer is a species of dragonfly of the Family Libellulidae native to east and southeast Asia and accidentally introduced to Hawai'i. The common green darner dragonfly is one of two native species of dragonfly in the Hawaiian Islands. All dragonfly species are aquatic for part of their lifecycle, but are far-ranging as adults and not always associated with a body of water; that is, seeing a dragonfly is not an indication that a body of water is close by.

#### Discussion

# **Botanical Resources**

The status column in Table 1 indicates native and non-native species. Only native plants (indigenous or endemic species) would have any resource value in this location. Only one indigenous species was observed, *Heliotropium currassavicum*, a small herbaceous plant that is common. The plant species present are introduced, naturalized species. A floristic composition of 3% natives is somewhat less than is typical for lowland Oʻahu, but not unusual given that the project location is in agricultural use.

#### Protected Species

No plant or animal species currently listed as endangered, threatened, or proposed for listing under either the federal or the State of Hawai'i endangered species programs (DLNR, 1998; USFWS, 2005, 2011) were recorded. However,

AECOS Inc. [FILE: 1385B.DOC] Page | 11

Natural Resources Survey WAIMĀNALO, OʻAHU

*auku'u* (a protected species under state statutes) may inhabit trees along the ditches and Pacific Golden plover are protected by the MBTA. No exceptional trees occur along the pipeline route (C&C, 2012).

#### Critical Habitat

No federally-declared critical habitat occurs in the project area. There is no equivalent statute or rule under State of Hawai'i laws or regulations.

#### Wetlands

Figure 3 (above) shows, outlined in light blue, areas of presumed streams and wetlands from the National Wetlands Inventory (NWI; USFWS, 1984). The two ponds in the immediate vicinity of the proposed pipeline are classified in the NWI as "PUBHx": excavated (man-made), permanently-flooded palustrine wetland (freshwater marsh) with an unconsolidated (mud) bottom. Features indicated on NWI maps are not necessarily jurisdictional (that is, do not necessarily come under U.S. Army Corps of Engineers authority) and, indeed, do not necessarily exist. Not all areas mapped by USFWS were field validated by the agency. However, these ponds can be seen to be open-water ponds in a 2001 U.S. Geological Survey image available through Google Earth. The ponds were related to prior use of this area as a dairy, where some or all the ponds served as receivers of runoff from dairy operations. Today, no evidence of these wetlands or aquatic features or berms surrounding them exists on the ground in the area we surveyed. Fig. 4 (above) is looking across the area of these two ponds. The ponds, berms, and dairy were no longer evident in a 2004 satellite image provided by Google Earth.

Wetland determination data forms (Attachment A) were completed in apparent low spots of the two NWI "wetlands" (see Figure 6) following guidelines issued by the U.S. Army Corps of Engineers (USACE, 1987, 2012). Hydrophytic vegetation is present at all four sampling points. Hydric soils are present at SP-1, but the sampling point does not meet any indicators of wetland hydrology and, therefore, would not be considered a jurisdictional wetland. SP-2 appears to be at a lower elevation than SP-1 and the flora is more indicative of a wetland here than at SP-1 (*Urochloa mutica* vs. *Megathyrsus maximus* at SP-1), but the soil is not hydric and the sampling point also does not meet any indicators of wetland hydrology. Two additional determination forms were completed in a low area (potentially a formerly excavated ditch or a natural swale) within the vicinity of the NWI "wetlands" and the water line. Neither of these points exhibited characteristics of hydric soils or wetland hydrology. We conclude that

AECOS Inc. [FILE: 1385B.DOC] Page | 12

Natural Resources Survey Waimānalo, Oʻahu

the two former pond areas in the vicinity of the proposed pipeline are not wetlands.

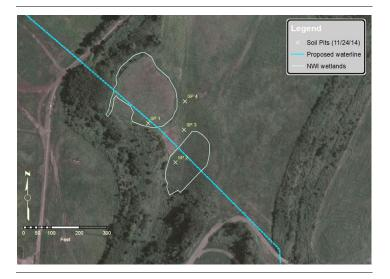


Figure 6. Location of soil test pits in relation to the proposed water line and the NWI map of "wetlands".

# References

American Ornithologists' Union (AUO). 2013. Checklist of North and Middle American Birds. 58 pp. Available online at URL: http:// checklist.aou.org/taxa/; last accessed on May 15, 2014.

City and County of Honolulu (C&C). 2012. Exceptional Tree Program (website).

Available online at URL: http://www1.honolulu.gov/parks/exceptionaltrees.

htm; last visited on February 9, 2012.

AECOS Inc. [FILE: 1385B.DOC] Page | 13

Natural Resources Survey Waimānalo, Oʻahu

- Department of Planning and Permitting (C&C-DPP). 2014. Honolulu Land Information System (website). Available online at URL: http://gis.hicentral.com/FastMaps/ParcelZoning/; last accessed May 14, 2014.

- David, R. E. and E. B. Guinther. 2012. Biological surveys conducted for the University of Hawai'i, College of Tropical Agriculture and Human Resources, Waimānalo Research Station Master Plan MGD Site, Koʻolau Poko District, Island of Oʻahu. Prep. for Kimura International, Inc. 23 pp.
- Department of Land and Natural Resources (DLNR). 1998. Indigenous Wildlife, Endangered and Threatened Wildlife and Plants, and Introduced Wild Birds. Department of Land and Natural Resources. State of Hawaii. Administrative Rule §13-134-1 through §13-134-10, dated March 02, 1998.
- Denny, J. 2010. *A Photographic Guide to the Birds of Hawai'i*. University of Hawai'i Press. Honolulu HI. 210 pp.
- Group 70 International, Inc. (Group 70 Intl.). 2011. Waimānalo Regional Plan
  Draft October 2011. Prep. for Department of Hawaiian Home Lands.
  Available online at URL: http://dhhl.hawaii.gov/2011/10/10/final-draft-waimanalo-regional-plan-2011/; last accessed May 12, 2014. 40 pp.
- Imada, Clyde T. 2012. Hawaiian Native and Naturalized Vascular Plants Checklist (December 2012 update). Bishop Museum Tech. Rept. 60. 380 pp.
- Palmer, D. D. 2003. *Hawai`i's ferns and fern allies*. University of Hawaii Press, Honolulu. 324 pp.
- Tomich, P. Q. 1986. *Mammals in Hawaii*. Bishop Museum Press. Honolulu, Hawaii. 37 pp.
- U.S. Army Corps of Engineers (USACE). 1987. Corps of Engineers Wetlands

  Delineation Manual. Tech. Rept. Y-87-1. Environmental Laboratory, Dept.

  of the Army, Waterways Experiment Station, Vicksberg.
- 2012. Regional Supplement to the Corps of Engineers Wetland Delineation Manual: Hawai'i and Pacific Islands Region Version 2.0, ed. J. F. Berkowitz, J. S. Wakeley, R. W. Lichvar, C. V. Noble, and. ERDC/EL TR-12-5. U.S. Army Engineer Research and Development Center. Vicksburg, MS. 130 pp incl. appendices.

AECOS Inc. [FILE: 1385B.DOC] Page | 14

U.S. Fish and Wildlife Service (USFWS). 1984. National Wetlands Inventory website. U.S. Department of the Interior, Fish and Wildlife Service, Washington, D.C. Available online at URL: http://www.fws.gov/wetlands/Data/Mapper.html.  U.S. Fish and Wildlife Service (USFWS). 2005. 50 CFR 17. Endangered and Threatened Wildlife and Plants. Review of Species That Are Candidates or Proposed for Listing as Endangered or Threatened; Annual Notice of Findings on Resubmitted Petition; Annual Description of Progress on Listing Actions. Federal Register, 70 (No. 90; Wednesday, May 11, 2005): 24870-24934.  ———————————————————————————————————			
U.S. Fish and Wildlife Service (USFWS). 1984. National Wetlands Inventory website. U.S. Department of the Interior, Fish and Wildlife Service, Washington, D.C. Available online at URL: http://www.fws.gov/wetlands/Data/Mapper.html.  U.S. Fish and Wildlife Service (USFWS). 2005. 50 CFR 17. Endangered and Threatened Wildlife and Plants. Review of Species That Are Candidates or Proposed for Listing as Endangered or Threatened; Annual Notice of Findings on Resubmitted Petition; Annual Description of Progress on Listing Actions. Federal Register, 70 (No. 90; Wednesday, May 11, 2005): 24870-24934.  ———————————————————————————————————			04
website. U.S. Department of the Interior, Fish and Wildlife Service, Washington, D.C. Available online at URL: http://www.fws.gov/wetlands/Data/Mapper.html.  U.S. Fish and Wildlife Service (USFWS). 2005. 50 CFR 17. Endangered and Threatened Wildlife and Plants. Review of Species That Are Candidates or Proposed for Listing as Endangered or Threatened; Annual Notice of Findings on Resubmitted Petition; Annual Description of Progress on Listing Actions. Federal Register, 70 (No. 90; Wednesday, May 11, 2005): 24870-24934.  — 2014. USFWS Threatened and Endangered Species System (TESS; website). Available online at URL: http://ecos.fws.gov/tess_public/pub/stateListingIndividual.jsp?state=HI&status=listed.  Wagner, W. L., D. R Herbst, and S. H. Sohmer. 1990. Manual of the Flowering Plants of Hawai'i. University of Hawaii Press, Honolulu, Hawaii. 2 vols. 1854 pp.  — and 1999. Supplement to the Manual of the flowering plants of Hawai'i, pp. 1855-1918. In: Wagner, W. L., D.R. Herbst, and S.H. Sohmer, Manual of the flowering plants of Hawai'i. Revised edition. 2 vols.	Natural F	Resources Survey	WAIMANALO, O'AHU
Threatened Wildlife and Plants. Review of Species That Are Candidates or Proposed for Listing as Endangered or Threatened; Annual Notice of Findings on Resubmitted Petition; Annual Description of Progress on Listing Actions. Federal Register, 70 (No. 90; Wednesday, May 11, 2005): 24870-24934.  2014. USFWS Threatened and Endangered Species System (TESS; website). Available online at URL: http://ecos.fws.gov/tess_public/pub/stateListingIndividual.jsp?state=HI&status=listed.  Wagner, W. L., D. R Herbst, and S. H. Sohmer. 1990. Manual of the Flowering Plants of Hawai'i. University of Hawaii Press, Honolulu, Hawaii. 2 vols. 1854 pp.  and 1999. Supplement to the Manual of the flowering plants of Hawai'i, pp. 1855-1918. In: Wagner, W. L., D.R. Herbst, and S.H. Sohmer, Manual of the flowering plants of Hawai'i. Revised edition. 2 vols.	U.S.	website. U.S. Department of the Washington, D.C. Available onl	ne Interior, Fish and Wildlife Service,
website). Available online at URL: http://ecos.fws.gov/tess_public/pub/stateListingIndividual.jsp?state=HI&status=listed.  Wagner, W. L., D. R Herbst, and S. H. Sohmer. 1990. Manual of the Flowering Plants of Hawai'i. University of Hawaii Press, Honolulu, Hawaii. 2 vols. 1854 pp.  and 1999. Supplement to the Manual of the flowering plants of Hawai'i, pp. 1855-1918. In: Wagner, W. L., D.R. Herbst, and S.H. Sohmer, Manual of the flowering plants of Hawai'i. Revised edition. 2 vols.	U.S.	Threatened Wildlife and Plants. or Proposed for Listing as Endal Findings on Resubmitted Petitic Listing Actions. Federal Register,	Review of Species That Are Candidates ngered or Threatened; Annual Notice of on; Annual Description of Progress on
Plants of Hawai'i. University of Hawaii Press, Honolulu, Hawaii. 2 vols. 1854 pp.  and 1999. Supplement to the Manual of the flowering plants of Hawai'i, pp. 1855-1918. In: Wagner, W. L., D.R. Herbst, and S.H. Sohmer, Manual of the flowering plants of Hawai'i. Revised edition. 2 vols.		website). Available online at	URL: http://ecos.fws.gov/tess_public/pub/
Hawai'i, pp. 1855-1918. In: Wagner, W. L., D.R. Herbst, and S.H. Sohmer, Manual of the flowering plants of Hawai'i. Revised edition. 2 vols.	Wag	Plants of Hawai'i. University of	
		Hawaiʻi, pp. 1855-1918. In: Wag Manual of the flowering plant	ner, W. L., D.R. Herbst, and S.H. Sohmer, s of Hawai'i. Revised edition. 2 vols.

Attachment A
Wetland Data Determination Forms

Appendix C C-8

Page | 15

AECOS Inc. [FILE: 1385B.DOC]

Project/Site: Waimanalo Irrigation Line		City: Waima	analo	Sampling Date: Nov 24, 2014Time: 1015
Applicant/Owner: Hawaii Department of Agricultur	e State/	Terr./Comm.:	HI	Island: Oahu Sampling Point: SP-1
Investigator(s): Susan Burr, Daniel Mench				TMK/Parcel: 4-1-026:004
Landform (hillslope, coastal plain, etc.): Coastal pla	ain		Local	relief (concave, convex, none): None
Lat: 21 deg 19 min 46.32276 sec N Long	157 deg 42	min 33.6010	6 sec W	Datum: WGS 1984 Slope (%): 0
Soil Map Unit Name: Pohakupu silty clay loam, 8 to				
Are climactic/hydrologic conditions on the site typic				No(If no, explain in Remarks)
		-		"Normal Circumstances" present? Yes ✓ No
Are Vegetation No , Soil No , or Hydrol				needed, explain any answers in Remarks.)
SUMMARY OF FINDINGS—Attach a site m				
	40	oupg		no transcoto, important routeros, ctor
/		١.		
	·		s the Sample	
	lo _ <b>▼</b>		within a Wetla	nd? Yes No ▼
Remarks: PUBHx=permanently flooded, excavated palustrine we USGS image viewed on Google earth shows two pond	tland with an unco Is existed in the vic	nsolidated bottom inity on 3/19/2001	n. I, but by 8/30/2004,	the ponds were filled and surrounding land was graded. The former depress
and surrounding berms do not exist today.				
VEGETATION—Use scientific names of pla				1
Tree Stratum (Plot size: 15 m radius)	Absolute % Cover	Dominant Species?	Indicator Status	Dominance Test worksheet:
None ,				Number of Dominant Species
2.				That Are OBL, FACW, or FAC:
3.				Total Number of Dominant
4.				Species Across All Strata:
5.				Percent of Dominant Species
	0	=Total Cover		That Are OBL, FACW, or FAC: 100 (A
Sapling/Shrub Stratum (Plot size: 15 m radius )				Prevalence Index worksheet:
1. None (see herb stratum)				Total % Cover of: Multiply by:
2				OBL species x1=
3				FACW species x2=
4	_			FAC species x3=
5				FACU species x4=
- "	0	=Total Cover		UPL species x5=
Herb Stratum (Plot size: 5 m radius		.,		Column Totals:(A)
Megathyrsus maximus	88	Yes No	FAC	Prevalence Index = B/A=
2 Ipomoea triloba	5	No	FACU	Hydrophytic Vegetation Indicators:
3. Desmanthus pernambucanus 4. Ipomoea obscura	5	No	FAC	1 - Rapid Test for Hydrophytic Vegetation
Leucaena leucocephala (shrub)	2	No	UPL	2 - Dominance Test is >50%
5. Leucaeria leucocepriaia (Siliub)		140	OI L	3 - Prevalence Index is <3.01
o				Problematic Hydrophytic Vegetation <sup>1</sup> (Explain in
7				Remarks or in the delineation report)
5	102	=Total Cov		
Noody Vine Stratum (Plot size: 5 m radius )		Total Cov	ei	<sup>1</sup> Indicators of hydric soil and wetland hydrology must present, unless disturbed or problematic.
				Hydrophytic
i None				Vegetation
1. None				Present? Yes V No

ofile De	scription: (Describe	e to the d	epth needed to o	document the in	dicator or co	onfirm the a	absence of indi	cators.)
epth	Matrix		Redox	Features				
ches)	Color (moist)	%	Color (moist)			Loc <sup>2</sup>	Texture	Remarks
7	2.5YR 4/4	78	10R 4/8	5	С	M	day	prominent redox features
			Gley 1 4/1	3	D	М		prominent redox features
			black	1	C	M M		prominent redox features
17			10YR 5/8 10YR 5/8	3	<u>c</u>	M		prominent redox features
17	Gley 1 4/1	95	5YR 5/8	2	C	M	stony clay	prominent redox features
ne. C=0	Concentration, D=De	nletion R	M=Reduced Matr	ix MS=Masked !	Sand Grains	-	2l o	cation: PL=Pore Lining, M=Matrix
	il Indicators:	piotion, re	W Troudoud Wat	in, ino madica i	Jana Oramo			ors for Problematic Hydric Soils
Histi Blac Hydi Muc Depl Thic	sols (A1) c Epipedon (A2) k Histic (A3) rogen Sulfide (A4) k Presence (A8) leted Below Dark Sur k Dark Surface (A12)	) `	_ Dark- _ Loam	y Redox (S5) -Surface (S7) ny Gleyed Matrix eted Matrix (F3) ox Dark Surface ( eted Dark Surface ox Depressions (F	F6) e (F7)	<sup>3</sup> Indicate	S R V C ors of hydrophyt	stratified Layers (A5) sandy Mucky Mineral (S1) sed Parent Material (TF2) fery Shallow Dark Surface (TF12) ther (Explain in Remarks) ic vegetation and wetland hydrolog
	dy Gleyed Matrix (S4					must be	present, unless	disturbed or problematic.
strictiv	e Layer (if observed	1):						
pe:								
pth (incl	hes):					Hydric Sc	oil Present:	Yes No
marks:								
etland F	OGY Hydrology Indicators		ired: check all tha	it apply)	ed.)		Secondary In	dicators (minimum of two required
etland F mary Ind Surfa High Satu Wate Sedi Drift Alga	Aydrology Indicators dicators (minimum of ace Water (A1) i Water Table (A2) iration (A3) er Marks (B1) iment Deposits (B2) Deposits (B3) il Mat or Crust (B4) Deposits (B5)	fone requ	ired: check all that		r (C1) s on Living R Iron (C4) i in Tiled Soil 7) (C10) (Guam	ls (C6)	Surface Sparsel Drainag Dry-Sei Salt De Stunted Geomo Shallow	dicators (minimum of two required soil Cracks (B6) ly Vegetated Concave Surface (B8) pe Patterns (B10) ason Water Table (C2) posits (C5) or Stressed Plants (D1) rphic Position (D2) v Aquitard (D3) surfal Test (D5)
imary India	lydrology Indicators dicators (minimum of ace Water (A1) I Water Table (A2) Irration (A3) er Marks (B1) Iment Deposits (B2) Deposits (B3) I Mat or Crust (B4) Deposits (B5) Indation Visible on Ae er Stained Leaves (B	f one requ	ired: check all tha	nt apply) tic Fauna (B13) ia Nests (B17) ogen Sulfide Odc zed Rhizosphere ence of Reduced int Iron Reduction Muck Surface (C er Crab Burrows	r (C1) s on Living R Iron (C4) i in Tiled Soil 7) (C10) (Guam	ls (C6)	Surface Sparsel Drainag Dry-Sei Salt De Stunted Geomo Shallow	s Soil Cracks (B6) y Vegetated Concave Surface (B8) ge Patterns (B10) ason Water Table (C2) posits (C5) or Stressed Plants (D1) rrphic Position (D2) v Aquitard (D3)
etland F mary In Surfi High Satu Vate Sedi Drift Alga Iron Innu Wate	lydrology Indicators dicators (minimum of ace Water (A1) I Water Table (A2) Iration (A3) er Marks (B1) Iment Deposits (B3) I Mat or Crust (B4) Deposits (B5) I Mat or Crust (B4) Deposits (B5) Indiation Visible on Acer Stained Leaves (B	f one requerial Image	ired: check all the	nt apply)  it apply)  ia Nests (B17)  ia Nests (B17)  ogen Sulfide Odc  zed Rhizosphere  ance of Reduced  int Iron Reduction  Muck Surface (C  er Crab Burrows  d American Same  r (Explain in Rem	r (C1) s on Living R Iron (C4) in Tiled Soil 7) (C10) (Guam a) arks)	ls (C6)	Surface Sparsel Drainag Dry-Sei Salt De Stunted Geomo Shallow	s Soil Cracks (B6) y Vegetated Concave Surface (B6) ge Patterns (B10) ason Water Table (C2) posits (C5) or Stressed Plants (D1) rrphic Position (D2) v Aquitard (D3)
etland F mary In Surfi High Satu Vate Sedi Drift Alga Iron Innu Wate	lydrology Indicators dicators (minimum of ace Water (A1) I Water Table (A2) Irration (A3) er Marks (B1) Iment Deposits (B2) Deposits (B3) I Mat or Crust (B4) Deposits (B5) Indation Visible on Ae er Stained Leaves (B	f one requ	ired: check all the Aqua Aqua Tilapi Hydra Oxidi Aqua Press Rece Thin Fiddh erry (B7) and Other Aqua Aqua Aqua Aqua Aqua Aqua Aqua Aqua	nt apply) titic Fauna (B13) ia Nests (B17) ogen Sulfide Odc zed Rhizosphere ence of Reduced nt Iron Reduction Muck Surface (C er Crab Burrows d American Same r (Explain in Rem Depth (inches):	r (C1) s on Living R Iron (C4) l in Tiled Soil 7) (C10) (Guam a) arks)	ls (C6)	Surface Sparsel Drainag Dry-Sei Salt De Stunted Geomo Shallow	s Soil Cracks (B6) y Vegetated Concave Surface (B6) ge Patterns (B10) ason Water Table (C2) posits (C5) or Stressed Plants (D1) rrphic Position (D2) v Aquitard (D3)
etland F mary In Surfa High Satu Wate Sedi Drift Alga Iron Innu Wate Mate Wate	lydrology Indicators dicators (minimum of ace Water (A1) I Water Table (A2) Iration (A3) er Marks (B1) Iment Deposits (B3) I Mat or Crust (B4) Deposits (B5) I Mat or Crust (B4) Deposits (B5) Indiation Visible on Acer Stained Leaves (B	f one requerial Image	ired: check all the Aqua Aqua Tilapi Hydra Oxidi Aqua Press Rece Thin Fiddh erry (B7) and Other Aqua Aqua Aqua Aqua Aqua Aqua Aqua Aqua	nt apply)  it apply)  ia Nests (B17)  ia Nests (B17)  ogen Sulfide Odc  zed Rhizosphere  ance of Reduced  int Iron Reduction  Muck Surface (C  er Crab Burrows  d American Same  r (Explain in Rem	r (C1) s on Living R Iron (C4) l in Tiled Soil 7) (C10) (Guam a) arks)	ls (C6)	Surface Sparsel Drainag Dry-Sei Salt De Stunted Geomo Shallow	s Soil Cracks (B6) y Vegetated Concave Surface (B6) ge Patterns (B10) ason Water Table (C2) posits (C5) or Stressed Plants (D1) rrphic Position (D2) v Aquitard (D3)
etland F mary Ind Surfi High Sutu Satu Sedi Drift Alga Iron Innu Wate High Arace W water Tab	lydrology Indicators dicators (minimum of ace Water (A1) I Water Table (A2) Iration (A3) er Marks (B1) ment Deposits (B2) Deposits (B3) Il Mat or Crust (B4) Deposits (B5) Indicator (B4) Indicator (B4) Indica	f one requerial Image	Aqua	nt apply) titic Fauna (B13) ia Nests (B17) ogen Sulfide Odc zed Rhizosphere ence of Reduced nt Iron Reduction Muck Surface (C er Crab Burrows d American Same r (Explain in Rem Depth (inches):	r (C1) s on Living R Iron (C4) in Tiled Soil 7) (C10) (Guam ia) arks)	ls (C6)	Surface Sparsel Drainag Dry-Sei Salt De Stunted Geomo Shallow	s Soil Cracks (B6) y Vegetated Concave Surface (B8 ge Patterns (B10) ason Water Table (C2) posits (C5) d or Stressed Plants (D1) rrphic Position (D2) v Aquitard (D3) eutral Test (D5)
etland F mary Ind Surfi High Satu Wate Sedi Drift Alga Iron Innu Wate eld Obse rface W ater Tab	lydrology Indicators (minimum of dicators (minimum of ace Water (A1))  I Water Table (A2)  I Water Table (A2)  I Water Table (A2)  I Water Table (B2)  I Mat or Crust (B4)  Deposits (B3)  I Mat or Crust (B4)  Deposits (B5)  I Mat or Crust (B4)  Deposits (B4)  Peposits (B4)  I Water Present?  I der Present?  Present?  Present?	erial Image (9) Yes Yes	Aqua	nt apply) iti Fance (B13) iti Fauna (B13) iti Nests (B17) ogen Sulfide Odd eard Rhizosphere ance of Reduced for Reduced Muck Surface (C er Crab Burrows of American Sam r (Explain in Rem Depth (inches):  Depth (	r (C1) s on Living R Iron (C4) in Tiled Soil 77 (C10) (Guarraya) arks)	is (C6)  n, CNMI,  Wetland Hy	Surface Sparse Drainag Drainag Dry-Se Salt De Stuntec Geomo Shallow FAC-Ne	s Soil Cracks (B6) y Vegetated Concave Surface (B8 ge Patterns (B10) ason Water Table (C2) posits (C5) d or Stressed Plants (D1) rrphic Position (D2) v Aquitard (D3) eutral Test (D5)
etland F mary Ind Surfi High Satu Wate Sedi Drift Alga Iron Innu Wate eld Obse rface W ater Tab	lydrology Indicators (inclusions (minimum of lace Water (A1)) ace Water (A1) ace Water (A1) a Water Table (A2) are Marks (B1) are Marks (B1) ment Deposits (B2) Deposits (B3) all Mat or Crust (B4) Deposits (B5) adation Visible on As are Stalined Leaves (B ervations: later Present?  Present?	erial Image (9) Yes Yes	Aqua	nt apply) iti Fance (B13) iti Fauna (B13) iti Nests (B17) ogen Sulfide Odd eard Rhizosphere ance of Reduced for Reduced Muck Surface (C er Crab Burrows of American Sam r (Explain in Rem Depth (inches):  Depth (	r (C1) s on Living R Iron (C4) in Tiled Soil 77 (C10) (Guarraya) arks)	is (C6)  n, CNMI,  Wetland Hy	Surface Sparse Drainag Drainag Dry-Se Salt De Stuntec Geomo Shallow FAC-Ne	s Soil Cracks (B6) y Vegetated Concave Surface (B8 ge Patterns (B10) ason Water Table (C2) posits (C5) d or Stressed Plants (D1) rrphic Position (D2) v Aquitard (D3) eutral Test (D5)
etland F mary Ind Surfi High Satu Wate Sedi Drift Alga Iron Innu Wate eld Obse rface W ater Tab	lydrology Indicators (minimum of dicators (minimum of ace Water (A1))  I Water Table (A2)  I Water Table (A2)  I Water Table (A2)  I Water Table (B2)  I Mat or Crust (B4)  Deposits (B3)  I Mat or Crust (B4)  Deposits (B5)  I Mat or Crust (B4)  Deposits (B4)  Peposits (B4)  I Water Present?  I der Present?  Present?  Present?	erial Image (9) Yes Yes	Aqua	nt apply) iti Fance (B13) iti Fauna (B13) iti Nests (B17) ogen Sulfide Odd eard Rhizosphere ance of Reduced for Reduced Muck Surface (C er Crab Burrows of American Sam r (Explain in Rem Depth (inches):  Depth (	r (C1) s on Living R Iron (C4) in Tiled Soil 77 (C10) (Guarraya) arks)	is (C6)  n, CNMI,  Wetland Hy	Surface Sparse Drainag Drainag Dry-Se Salt De Stuntec Geomo Shallow FAC-Ne	s Soil Cracks (B6) y Vegetated Concave Surface (B8) ge Patterns (B10) ason Water Table (C2) posits (C5) or Stressed Plants (D1) rrphic Position (D2) v Aquitard (D3) eutral Test (D5)
etland F mary Init S Satut High Satut Wate Sedi Drift Alga Innu Wate Innu Wate Scribe F marks:	lydrology Indicators (dicators (minimum of dicators (minimum of ace Water (A1))  Water Table (A2)  ration (A3)  er Marks (B1)  ment Deposits (B2)  Deposits (B3)  If Mat or Crust (B4)  Deposits (B5)  ndation Visible on Ace re Stained Leaves (Bervations)  atter Present?  de Present?  Present?  present?  apillary fringe)	erial Image 199)  Yes Yes Yes	ired: check all the Aque Aque Tilapi Hydri T	nt apply) iti craum (B13) ia Nests (B17) open Sulfide Odc ezed Rhizospher eance of Reduced int Iron Reducion Muck Surface (C er Crab Burrows d American Same r (Explain in Rem Depth (inches): peth (inches): >17  aerial photos, pre	r (C1) s on Living R Iron (C4) in Tiled Soil 7) (C10) (Guam a) arks)	ls (C6)  n, CNMI,  Wetland Hy  ttions), if ava	Surface Sparse Drainag Dry-Sei Salt De Stuntee Geome Shallow FAC-Ne	s Soil Cracks (B6) y Vegetated Concave Surface (B8) ge Patterns (B10) ason Water Table (C2) posits (C5) or Stressed Plants (D1) rrphic Position (D2) v Aquitard (D3) eutral Test (D5)

Project/Site: Waimanalo Irrigation Line		_ City: Waim	analo	Sampling Date: Nov 24, 2014	Time: 1115
Applicant/Owner: Hawaii Department of Agricult		/Terr./Comm.			ng Point: SP-2
nvestigator(s): Susan Burr, Daniel Mench				TMK/Parcel: 4-1-0	
andform (hillslope, coastal plain, etc.): Coastal p	olain		Local	relief (concave, convex, none): None	
at: 21 deg 19 min 44.917195 sec N Lor	ng: 157 deg 42	min 32.5607			(%): <u></u> 0
Soil Map Unit Name: Pohakupu silty clay loam, 8					
re climactic/hydrologic conditions on the site typ	ical for this time	e of year: Yes	s	No(If no, explain i	n Remarks)
				"Normal Circumstances" present? Yes	
				needed, explain any answers in Rema	
SUMMARY OF FINDINGS—Attach a site	map showing	sampling	point location	ons transects, important features	s, etc.
Hydrophytic Vegetation Present? Yes_ ✓ _	No	-			
Hydric Soil Present? Yes	No	_   '	ls the Sample	d Area	
Netland Hydrology Present? Yes	No _ <b>√</b> _	_   ,	within a Wetla	and? Yes No	
Remarks: PUBHx=permanently flooded, excavated palustrine USGS image viewed on Google earth shows two po and berms do not exist today.	wetland with an unconds existed in the vi	onsolidated botton cinity on 3/19/200	n. 1, but by 8/30/2004	, the ponds were filled and surrounding land was gra	aded. The former depression
/EGETATION—Use scientific names of p				7	
ree Stratum (Plot size: 15 m radius )	Absolute % Cover	Dominant Species?	Indicator Status	Dominance Test worksheet:	
None				Number of Dominant Species	
				That Are OBL, FACW, or FAC: _	(A
k <u></u>				Total Number of Dominant Species Across All Strata:	(B
l					
5	0	=Total Cove	-	Percent of Dominant Species That Are OBL, FACW, or FAC:	(A/B
Sapling/Shrub Stratum (Plot size: 15 m radius )		_= rotal Cove	r	Prevalence Index worksheet:	,
None				Total % Cover of:	Multiply by:
				OBL species x1=	
				FACW species x2=	_
				FAC species x3=	
i				FACU species x4=	
	0	_=Total Cover	r	UPL species x5=	
Herb Stratum (Plot size: 5 m radius	-	NI.	E40	Column Totals:(A)	(B
Megathyrsus maximus Urochloa mutica	5 95	No Yes	FACW	Prevalence Index = B/A=	
Orocinoa munca		163	TACW	Hydrophytic Vegetation Indicate	ors:
				✓ 1 - Rapid Test for Hydrophytic	Vegetation
	_			2 - Dominance Test is >50%	
i.				3 - Prevalence Index is ≤3.01	
·				Problematic Hydrophytic Vege	etation 1 (Explain in
L				Remarks or in the delineatio	n report)
	100	=Total Cov	/er	<sup>1</sup> Indicators of hydric soil and wetla	nd hydrology must be
Noody Vine Stratum (Plot size: 5 m radius )				present, unless disturbed or proble	
None				Hydrophytic Vegetation	$\neg$
				Present? Yes ▼ No No	
2	0	=Total Cover			<del></del> '

	Scription. (Descrit		epin necucu to	document	ine mu	icator or co	illiilli ule a	bsence of indic	cators.)	
epth	Matrix			x Features	0/	<b>-</b> 1	. 2	<b>-</b> .		
nches) - 16	Color (moist) 2.5YR 4/4	85	Color (mois	t)	7	Type 1	LOC-	stony clay	Remark:	S features
			2.5YR 3/1		5	D	М		distinct redox fe	eatures
			10YR 5/6		3	С	М	-	prominent redox	x features
									less stony than	stony clay at SP-1
ype: C=0	Concentration, D=D	epletion, R	M=Reduced Ma	atrix, MS=Ma	sked Sa	and Grains		<sup>2</sup> Loc	ation: PL=P	ore Lining, M=Matr
	il Indicators:	,								lematic Hydric So
	isols (A1)		_ Sar	ndy Redox (S	35)				tratified Laye	
	ic Epipedon (A2)		_ Dar	k-Surface (S	S7)			S	andy Mucky	Mineral (S1)
	k Histic (A3)		_ Loa	my Gleyed I	Matrix (F	-2)				aterial (TF2)
	rogen Sulfide (A4)			oleted Matrix		C)				Dark Surface (TF12
	k Presence (A8) leted Below Dark St	rfood (A11		dox Dark Sur pleted Dark S				0	tner (Explain	n in Remarks)
	k Dark Surface (A12			dox Depress			3Indicato	rs of hydronhyti	c vegetation	and wetland hydro
	dy Gleyed Matrix (S			dox Depiess	10113 (1 0	,,		present, unless		
	e Layer (if observe							p		p
	, (	-,-								
ype:				-						1 7
epth (incl	hes):			_			Hydric So	il Present:	Yes	No <b>√</b>
emarks:										
etland H	Hydrology Indicato dicators (minimum o		ired: check all th	nat apply)		d.)		Secondary Inc	dicators (min	imum of two requir
Vetland H rimary Ind Surfa High Satu Wate Sedi Drift Alga	Hydrology Indicato dicators (minimum d ace Water (A1) h Water Table (A2) uration (A3) er Marks (B1) iment Deposits (B2) Deposits (B3) al Mat or Crust (B4)		ired: check all the second sec	hat apply) Latic Fauna ( Lipia Nests (Borgen Sulfid Lidized Rhizos Lipia Recent Iron Recen	(B13) 317) de Odor spheres duced Ir duction i	(C1) on Living R ron (C4) in Tiled Soils	s (C6)	Surface Sparsely Drainag Dry-Sea Salt Dep Stunted Geomore	Soil Cracks y Vegetated e Patterns (E ison Water T posits (C5) or Stressed phic Position	(B6) Concave Surface (B10) Fable (C2) Plants (D1) n (D2)
etland H imary Ind Surfa High Satu Wate Sedi Drift Alga Iron	Hydrology Indicato dicators (minimum of ace Water (A1) in Water Table (A2) iration (A3) er Marks (B1) iment Deposits (B2) Deposits (B3) all Mat or Crust (B4) Deposits (B5)	f one requ	ired: check all the characteristic in the ch	nat apply) uatic Fauna ( upia Nests (B drogen Sulfid dized Rhizos sence of Recent Iron Rec n Muck Surfa dler Crab Bu	(B13) B17) de Odor spheres duced Ir duction i ace (C7)	(C1) on Living R ron (C4) in Tiled Soils ) C10) (Guam	s (C6)	Surface Sparsely Drainag Dry-Sea Salt Dep Stunted Geomor	Soil Cracks y Vegetated e Patterns (E ason Water T posits (C5) or Stressed phic Position Aquitard (D3	(B6) Concave Surface (B10) Fable (C2) Plants (D1) n (D2) 3)
etland H imary Ind Surfa High Satu Wate Sedi Drift Alga Iron	Hydrology Indicato dicators (minimum c ace Water (A1) I Water Table (A2) Iration (A3) er Marks (B1) Iment Deposits (B2) Deposits (B3) Il Mat or Crust (B4) Deposits (B5) Indation Visible on A	erial Image	ired: check all the check all	nat apply) uatic Fauna ( ipia Nests (B drogen Sulfid dized Rhizos sence of Re- cent Iron Rec n Muck Surfa dler Crab Bu nd American	(B13) B17) de Odor spheres duced Ir duction i ace (C7) irrows (C	(C1) on Living R ron (C4) in Tiled Soils ) C10) (Guam	s (C6)	Surface Sparsely Drainag Dry-Sea Salt Dep Stunted Geomor	Soil Cracks y Vegetated e Patterns (E ison Water T posits (C5) or Stressed phic Position	(B6) Concave Surface (B10) Fable (C2) Plants (D1) n (D2) 3)
etland H rimary Ind Surfa High Satu Wate Sedi Drift Alga Iron Wate	Hydrology Indicato dicators (minimum of ace Water (A1) in Water Table (A2) iration (A3) er Marks (B1) iment Deposits (B2) Deposits (B3) all Mat or Crust (B4) Deposits (B5)	erial Image	ired: check all the check all	nat apply) uatic Fauna ( upia Nests (B drogen Sulfid dized Rhizos sence of Recent Iron Rec n Muck Surfa dler Crab Bu	(B13) B17) de Odor spheres duced Ir duction i ace (C7) irrows (C	(C1) on Living R ron (C4) in Tiled Soils ) C10) (Guam	s (C6)	Surface Sparsely Drainag Dry-Sea Salt Dep Stunted Geomor	Soil Cracks y Vegetated e Patterns (E ason Water T posits (C5) or Stressed phic Position Aquitard (D3	(B6) Concave Surface (B10) Fable (C2) Plants (D1) n (D2) 3)
etland H imary Ind Surfa High Satu Wate Sedi Drift Alga Iron Innu Wate	Hydrology Indicato dicators (minimum or ace Water (A1) I Water Table (A2) Irration (A3) er Marks (B1) Imment Deposits (B2) Deposits (B3) Il Mat or Crust (B4) Deposits (B5) Indation Visible on A er Stained Leaves (i	erial Image	ired: check all the check all	nat apply) uatic Fauna ( ipia Nests (B drogen Sulfid dized Rhizos sence of Re- cent Iron Rec n Muck Surfa dler Crab Bu nd American	(B13) B17) de Odor spheres duced Ir duction i ace (C7) irrows (0 n Samoa in Rema	(C1) on Living R ron (C4) in Tiled Soils ) C10) (Guam a) rks)	s (C6)	Surface Sparsely Drainag Dry-Sea Salt Dep Stunted Geomor	Soil Cracks y Vegetated e Patterns (E ason Water T posits (C5) or Stressed phic Position Aquitard (D3	(B6) Concave Surface (B10) Fable (C2) Plants (D1) n (D2) 3)
etland Hrimary Indeximary Indexistration Surface Windows Index Ind	Hydrology Indicato dicators (minimum ace Water (A1) 1) Water Table (A2) Indicated (A2) Indi	erial Image	ired: check all the street of	nat apply) uatic Fauna ( pipa Nests (B drogen Sulfic dized Rhizos sence of Re- cent Iron Rec n Muck Surfa dler Crab Bu nd American er (Explain i	(B13) 817) de Odor spheres duced Ir duction i ace (C7) irrows (C n Samoa in Rema	(C1) on Living R ron (C4) in Tiled Soils ) C10) (Guam i) rks)	s (C6)	Surface Sparsely Drainag Dry-Sea Salt Dep Stunted Geomor	Soil Cracks y Vegetated e Patterns (E ason Water T posits (C5) or Stressed phic Position Aquitard (D3	(B6) Concave Surface (B10) Fable (C2) Plants (D1) n (D2) 3)
rimary Inc Surfa High High Satu Wate Sedi Drift Alga Iron Innu Wate ield Obse urface W. //ater Tab	Hydrology Indicato dicators (minimum cace Water (AT) 1 Water Table (A2) reation (A3) er Marks (B1) imment Deposits (B2) Deposits (B3) all Mat or Crust (B4) Deposits (B5) indation Visible on A er Stained Leaves (I ervations:  Vater Present?  Present?	erial Image	ired: check all the control of the c	nat apply) uatic Fauna ( ipia Nests (B drogen Sulfid dized Rhizos sence of Re- cent Iron Rec n Muck Surfa dler Crab Bu nd American ier (Explain i	(B13) str) de Odor spheres duced Ir duction i ace (C7) irrows (( n Samoa in Rema	(C1) on Living R ron (C4) in Tiled Soils ) C10) (Guam i) rks)	s (C6) , CNMI,	Surface Sparsely Drainag Dry-Sea Salt Dep Stunted Geomor	Soil Cracks y Vegetated e Patterns (E son Water T posits (C5) or Stressed phic Positior Aquitard (Di cutral Test (D	(B6) Concave Surface (B10) Fable (C2) Plants (D1) n (D2) 3)
Vetland H rimary Ine Surfe High Satu Wate Sedi Drift Alga Iron Innu Wate Vetled Obse Vater Tab Surface Water Tab	Hydrology Indicato dicators (minimum ace Water (A1) 1 Water Table (A2) Indicate	erial Image	ired: check all the control of the c	nat apply) uatic Fauna ( pija Nests (B drogen Sulfid dized Rhizos sence of Re- cent Iron Rec n Muck Surfa dler Crab Bu nd American er (Explain i  Depth (inch	(B13) str) de Odor spheres duced Ir duction i ace (C7) irrows (( n Samoa in Rema	(C1) on Living R ron (C4) in Tiled Soils ) C10) (Guam i) rks)	s (C6) , CNMI,	Surface Sparsel Drainag Dry-See Salt Deg Stunted Geomoi Shallow	Soil Cracks y Vegetated e Patterns (E son Water T posits (C5) or Stressed phic Positior Aquitard (Di cutral Test (D	(B6) Concave Surface (B10) Fable (C2) Plants (D1) n (D2) 3)
etland H imary In Surfa High High Satu Wate Sedi Drift Alga Iron Innu Wate eld Obse dater Tab	Hydrology Indicato dicators (minimum cace Water (AT) 1 Water Table (A2) reation (A3) er Marks (B1) imment Deposits (B2) Deposits (B3) all Mat or Crust (B4) Deposits (B5) indation Visible on A er Stained Leaves (I ervations:  Vater Present?  Present?	erial Image 39)  Yes  Yes  Yes	ired: check all the control of the c	nat apply)  uatic Fauna ( pia Nests (B  drogen Sulfic  dized Rhizoso  sence of Re-  cent Iron Rec  n Mucs Surfa  dler Crab Bu  ad American  er (Explain i  Depth (inch  Depth (inches	(B13) 317) de Odor spheres duced Ir duction i ace (C7) irrows (C n Samoa in Rema nes):	(C1) on Living R ron (C4) in Tiled Soils ) C10) (Guam i) rks)	s (C6) , CNMI,	Surface Sparsel Drainag Dry-See Salt Dej Stunted Geomo Shallow FAC-Ne	Soil Cracks y Vegetated e Patterns (E son Water T posits (C5) or Stressed phic Positior Aquitard (Di cutral Test (D	(B6) Concave Surface (B10) Fable (C2) Plants (D1) n (D2) 3)
etland H imary In Surfa High High Satu Wate Sedi Drift Alga Iron Innu Wate eld Obse dater Tab	Hydrology Indicato dicators (minimum cace Water (A1)  1 Water Table (A2)  1 water Table (A2)  1 water Table (A2)  1 water Table (B1)  1 water Table (B1)  1 water Table (B2)  1 water Table (B2)  1 water Deposits (B3)  1 water Crust (B4)  1 Deposits (B5)  1 peposits (B5)  1 peposits (B5)  1 peposits (B5)  1 peposits (B4)  1 peposits (B4)  1 peposits (B5)  2 persatined Leaves (incomplete in the care in	erial Image 39)  Yes  Yes  Yes	ired: check all the control of the c	nat apply)  uatic Fauna ( pia Nests (B  drogen Sulfic  dized Rhizoso  sence of Re-  cent Iron Rec  n Mucs Surfa  dler Crab Bu  ad American  er (Explain i  Depth (inch  Depth (inches	(B13) 317) de Odor spheres duced Ir duction i ace (C7) irrows (C n Samoa in Rema nes):	(C1) on Living R ron (C4) in Tiled Soils ) C10) (Guam i) rks)	s (C6) , CNMI,	Surface Sparsel Drainag Dry-See Salt Dej Stunted Geomo Shallow FAC-Ne	Soil Cracks y Vegetated e Patterns (E son Water T posits (C5) or Stressed phic Positior Aquitard (Di cutral Test (D	(B6) Concave Surface (B10) Fable (C2) Plants (D1) n (D2) 3)
etland H imary In Surfa High High Satu Wate Sedi Drift Alga Iron Innu Wate eld Obse dater Tab	Hydrology Indicato dicators (minimum cace Water (A1)  1 Water Table (A2)  1 water Table (A2)  1 water Table (A2)  1 water Table (B1)  1 water Table (B1)  1 water Table (B2)  1 water Table (B2)  1 water Deposits (B3)  1 water Crust (B4)  1 Deposits (B5)  1 peposits (B5)  1 peposits (B5)  1 peposits (B5)  1 peposits (B4)  1 peposits (B4)  1 peposits (B5)  2 persatined Leaves (incomplete in the care in	erial Image 39)  Yes  Yes  Yes	ired: check all the control of the c	nat apply)  uatic Fauna ( pia Nests (B  drogen Sulfic  dized Rhizoso  sence of Re-  cent Iron Rec  n Mucs Surfa  dler Crab Bu  ad American  er (Explain i  Depth (inch  Depth (inches	(B13) 317) de Odor spheres duced Ir duction i ace (C7) irrows (C n Samoa in Rema nes):	(C1) on Living R ron (C4) in Tiled Soils ) C10) (Guam i) rks)	s (C6) , CNMI,	Surface Sparsel Drainag Dry-See Salt Dej Stunted Geomo Shallow FAC-Ne	Soil Cracks y Vegetated e Patterns (E son Water T posits (C5) or Stressed phic Positior Aquitard (Di cutral Test (D	(B6) Concave Surface (B10) Fable (C2) Plants (D1) n (D2) 3)
etland H imary Ind Surfix Surfix Satu Satu Sedi Drift Alga Iron Innu Wate eld Obst aturation cludes c escribe F emarks:	Hydrology Indicato dicators (minimum cace Water (A1)  1 Water Table (A2)  1 water Table (A2)  1 water Table (A2)  1 water Table (B1)  1 water Table (B1)  1 water Table (B2)  1 water Table (B2)  1 water Deposits (B3)  1 water Crust (B4)  1 Deposits (B5)  1 peposits (B5)  1 peposits (B5)  1 peposits (B5)  1 peposits (B4)  1 peposits (B4)  1 peposits (B5)  2 persatined Leaves (incomplete in the care in	erial Image 39)  Yes Yes Yes am gauge,	ired: check all the second sec	nat apply) natic Fauna natic F	(B13) 117) de Odor spheres duced Ir duction i ace (C7) irrows (C n Samoa n Rema nes):	(C1) on Living R on (C4) in Tiled Soils) ) 1010 (Guam ) rks)	s (C6) CNMI, Wetland Hyu	Surface Sparsel Drainag Drainag Dry-Sea Salt Dep Stunted Geomo Shallow FAC-Ne	Soil Cracks Vegetated Patterns (E son Water T sosits (C5) or Stressed phic Position Aquitard (D: utral Test (D	(B6) Concave Surface (B10) Flable (C2) Plants (D1) (I(22) 3) No

Project/Site: Waimanalo Irrigation Line		City: Wain	nanalo	Sampling Date: Nov 24, 2014 Time: 1200
Applicant/Owner: Hawaii Department of Agricu				Island: Oahu Sampling Point: SP-3
Investigator(s): Susan Burr, Daniel Mench	otate.	Tell./Collin	l., <u></u>	TMK/Parcel: 4-1-026:004
_andform (hillslope, coastal plain, etc.): Coastal	l nlain			I relief (concave, convex, none): None
at: 21 deg 19 min 46.08317 sec N	ong: 157 deg 42	min 32 227		Datum: WGS 1984 Slope (%): 0
Soil Map Unit Name: Pohakupu silty clay loam,				
Are climactic/hydrologic conditions on the site ty				No(If no, explain in Remarks)
Are climactic/hydrologic conditions on the site ty	, , No	or year: 16		e "Normal Circumstances" present? Yes✓ No
Are Vegetation NO , Soil NO , or Hy				
· — — ,	0,			
SUMMARY OF FINDINGS—Attach a site		sampling	point locati	ons transects, important features, etc.
Hydrophytic Vegetation Present? Yes_ ▼	_ No	-		
Hydric Soil Present? Yes_	_ No _ 🗸 _	-	Is the Sample	ed Area
Wetland Hydrology Present? Yes_	_ No <b>▼</b>	.	within a Wetl	land? Yes No_▼
Remarks: PUBHx=permanently flooded, excavated palustrin 8/30/2004, the ponds were filled and surrounding	e wetland with an unco	nsolidated botto	om. USGS image vie	ewed on Google earth shows two ponds existed in the vicinity on 3/19/2001, but by ot exist today.
		-		
/EGETATION—Use scientific names of				
Free Stratum (Plot size: 15 m radius)	Absolute % Cover	Dominant Species?	Indicator Status	Dominance Test worksheet:
None				Number of Dominant Species
2.				That Are OBL, FACW, or FAC: 3 (A)
3.		-		Total Number of Dominant
1.				Species Across All Strata: 3 (B)
5				Percent of Dominant Species
	0	=Total Cove	er	That Are OBL, FACW, or FAC: 100 (A/B)
Sapling/Shrub Stratum (Plot size: 15 m radius )				Prevalence Index worksheet:
1. None				Total % Cover of: Multiply by:
2				OBL species x1=
3				FACW species x2=
1				FAC species x3=
j			-	FACU species x4=
E an andissa	0	=Total Cove	er	UPL species x5=
Herb Stratum (Plot size: 5 m radius )  Megathyrsus maximus	40	Yes	FAC	Column Totals:(A)(B)
Urochloa mutica	40	Yes	FACW	Prevalence Index = B/A=
Macroptilium atropurpureum	20	Yes	FAC	Hydrophytic Vegetation Indicators:
				1 - Rapid Test for Hydrophytic Vegetation
5.		-	-	- 2 - Dominance Test is >50%
5. 5.			-	3 - Prevalence Index is <3.01
·- 7.		-	-	Problematic Hydrophytic Vegetation <sup>1</sup> (Explain in
3.				Remarks or in the delineation report)
	100	=Total Co	over	Indicators of hydric coil and walled by dellar
Woody Vine Stratum (Plot size: 5 m radius )				<sup>1</sup> Indicators of hydric soil and wetland hydrology must be present, unless disturbed or problematic.
				Hydrophytic
1. None				- Vegetation /
1. None 2.				Present? Yes V No

	scription: (Describe	to the de	epth needed to docum	ent the ind	icator or co	onfirm the a	bsence of indic	ators.)
epth	Matrix		Redox Feature	es				
nches)	Color (moist)	%	Color (moist)	%	Type 1	Loc <sup>2</sup>	Texture	Remarks
- 18	2.5YR 3/3	85	10YR 5/8 2.5YR 5/6	- 5	C	M	day	prominent redox features distinct redox features
			10YR 4/1	5	D	M		prominent redox features
	Concentration, D=De	pletion, R	M=Reduced Matrix, MS=	=Masked S	and Grains			ation: PL=Pore Lining, M=Matrix ors for Problematic Hydric Soils
-			0 1 5 1	(05)				
	sols (A1) c Epipedon (A2)		Sandy Redo Dark-Surfac					ratified Layers (A5) andy Mucky Mineral (S1)
	k Histic (A3)		_ Loamy Gley		=2)			ed Parent Material (TF2)
	ogen Sulfide (A4)		_ Depleted Ma	atrix (F3)				ery Shallow Dark Surface (TF12)
_ DI	k Presence (A8) eted Below Dark Sur	fooo (A11	Redox Dark	Surface (F	6) (E7)		Ot	ther (Explain in Remarks)
_ Depi	k Dark Surface (A12)	iace (A i i	) _ Depleted Da Redox Depr	essions (F	(F7) 3)	3Indicate	ors of hydronhytic	vegetation and wetland hydrolog
	dy Gleyed Matrix (S4		1100001 2001	00010110 (1	-/	must be	present, unless	disturbed or problematic.
estrictive	Layer (if observed	):					•	
ype:								
epth (inch	nes):					Hydric Sc	il Present:	YesNo
emarks:						1		
Vetland H	lydrology Indicators		n observations in Remark		ed.)		Secondary Ind	ligators (minimum of two required
Primary Ind Surfa High Satu	ydrology Indicators dicators (minimum of ace Water (A1) Water Table (A2) ration (A3)		ired: check all that apply Aquatic Fau Tilapia Nest Hydrogen S	na (B13) s (B17) ulfide Odor	(C1)		Surface Sparsely Drainage	iicators (minimum of two required) Soil Cracks (B6) Vegetated Concave Surface (B8 e Patterns (B10)
Vetland H Primary Ind Surfa High Satu Wate	lydrology Indicators dicators (minimum of ace Water (A1) Water Table (A2) ration (A3) er Marks (B1)		ired: check all that apply Aquatic Fau Tilapia Nest Hydrogen S Oxidized Rh	na (B13) s (B17) ulfide Odor nizospheres	(C1) on Living R	Roots (C3)	Surface Sparsely Drainage Dry-Sea	Soil Cracks (B6)  Vegetated Concave Surface (B8 e Patterns (B10) son Water Table (C2)
Vetland H rimary Ind Surfa High Satu Wate Sedi	ydrology Indicators dicators (minimum of ace Water (A1) Water Table (A2) ration (A3)		ired: check all that apply Aquatic Fau Tilapia Nest Hydrogen S	na (B13) s (B17) ulfide Odor nizospheres Reduced I	(C1) on Living R		Surface Sparsely Drainage Dry-Sea Salt Dep	Soil Cracks (B6)  Vegetated Concave Surface (B8 Patterns (B10)
Vetland H Primary Inc Surfa High Satu Wate Sedii Drift	ydrology Indicators dicators (minimum of ace Water (A1) Water Table (A2) ration (A3) err Marks (B1) ment Deposits (B2)		ired: check all that apply Aquatic Fau Tilapia Nest Hydrogen S Oxidized Rh Presence Recent Iron Thin Muck S	nna (B13) s (B17) ulfide Odor nizospheres f Reduced I Reduction Surface (C7	(C1) on Living R ron (C4) in Tiled Soil:	ls (C6)	Surface Sparsely Drainage Dry-Sea Salt Dep Stunted	Soil Cracks (B6)  / Vegetated Concave Surface (B8 e Patterns (B10)  son Water Table (C2)  losits (C5)
Vetland H rimary Ind Surfa High Satu Wate Sedii Drift Algal	ydrology Indicators dicators (minimum of ace Water (A1) Water Table (A2) ration (A3) er Marks (B1) ment Deposits (B2) Deposits (B3) I Mat or Crust (B4) Deposits (B5)	one requi	ired: check all that apply Aquatic Fau Tilapia Nest Hydrogen S Oxidized Rh Presence of Recent Iron Thin Muck S Fiddler Crab	nna (B13) s (B17) ulfide Odor nizospheres f Reduced I Reduction Surface (C7	(C1) on Living R ron (C4) in Tiled Soil:	ls (C6)	Surface Sparsely Drainage Dry-Sea Salt Dep Stunted Geomon Shallow	Soil Cracks (B6) Vegetated Concave Surface (B8 e Patterns (B10) son Water Table (C2) soits (C5) or Stressed Plants (D1) phic Position (D2) Aquitard (D3)
Vetland H rimary Ind Surfa High Satu Wate Sedii Drift Algal	ydrology Indicators dicators (minimum of ace Water (A1) Water Table (A2) ration (A3) er Marks (B1) ment Deposits (B2) Deposits (B3) I Mat or Crust (B4) Deposits (B5) ndation Visible on Ae	one requi	red: check all that apply Aquatic Fau Tilapia Nest Hydrogen S Oxidized Rh Presence of Recent Iron Thin Muck S Fiddler Crab	na (B13) s (B17) ulfide Odor izospheres f Reduced I Reduction Surface (C7 D Burrows (I ican Samoa	(C1) on Living R ron (C4) in Tiled Soil: ) C10) (Guam	ls (C6)	Surface Sparsely Drainage Dry-Sea Salt Dep Stunted Geomon Shallow	Soil Cracks (B6) Vegetated Concave Surface (B8 P Patterns (B10) son Water Table (C2) iosits (C5) or Stressed Plants (D1) phic Position (D2)
Vetland H rimary Ind Surfa High Satu Wate Sedi Drift Alga Iron Under	ydrology Indicators dicators (minimum of ace Water (A1) Water Table (A2) ration (A3) er Marks (B1) ment Deposits (B3) Deposits (B3) I Mat or Crust (B4) Deposits (B5) andation Visible on Ae er Stained Leaves (B	one requi	ired: check all that apply Aquatic Fau Tilapia Nest Hydrogen S Oxidized Rh Presence of Recent Iron Thin Muck S Fiddler Crab	na (B13) s (B17) ulfide Odor izospheres f Reduced I Reduction Surface (C7 D Burrows (I ican Samoa	(C1) on Living R ron (C4) in Tiled Soil: ) C10) (Guam	ls (C6)	Surface Sparsely Drainage Dry-Sea Salt Dep Stunted Geomon Shallow	Soil Cracks (B6) Vegetated Concave Surface (B8 e Patterns (B10) son Water Table (C2) soits (C5) or Stressed Plants (D1) phic Position (D2) Aquitard (D3)
Vetland Hrimary Indianal India	ydrology Indicators dicators (minimum of ace Water (A1) Water Table (A2) ration (A3) er Marks (B1) ment Deposits (B3) I Mat or Crust (B4) Deposits (B5) I Mat or Crust (B4) Deposits (B5) Ordation Visible on Ae er Stained Leaves (B	one requi	red: check all that apply Aquatic Fau Tilapia Nest Hydrogen S Oxidized Rh Presence of Recent Iron Thin Muck S Fiddler Crat ery (B7) and Ameri	na (B13) na (B13) na (B17) ulfide Odor nizospheres f Reduced II Reduction Surface (C7 D Burrows (I ican Samoa ain in Rema	(C1) on Living R ron (C4) in Tiled Soil: ) C10) (Guam a) nrks)	ls (C6)	Surface Sparsely Drainage Dry-Sea Salt Dep Stunted Geomon Shallow	Soil Cracks (B6) Vegetated Concave Surface (B8 e Patterns (B10) son Water Table (C2) soits (C5) or Stressed Plants (D1) phic Position (D2) Aquitard (D3)
Vetland Hrimary Indianal India	ydrology Indicators dicators (minimum of ace Water (A1) Water Table (A2) ration (A3) er Marks (B1) ment Deposits (B3) Deposits (B3) I Mat or Crust (B4) Deposits (B5) andation Visible on Ae er Stained Leaves (B	one requi	red: check all that apply Aquatic Fau Tilapia Nest Hydrogen S Oxidized Rh Presence of Recent Iron Thin Muck S Fiddler Crat ery (B7) Other (Expla	na (B13) ina (B1	(C1) on Living R ron (C4) in Tiled Soil: ) C10) (Guam a) irks)	ls (C6)	Surface Sparsely Drainage Dry-Sea Salt Dep Stunted Geomon Shallow	Soil Cracks (B6) Vegetated Concave Surface (B8 e Patterns (B10) son Water Table (C2) soits (C5) or Stressed Plants (D1) phic Position (D2) Aquitard (D3)
Wetland H rimary Inc Surfe High Satu Wate Sedi Drift Algal Iron Innu Wate ield Obse	ydrology Indicators dicators (minimum of ace Water (A1) Water Table (A2) ration (A3) er Marks (B1) ment Deposits (B3) I Mat or Crust (B4) Deposits (B5) I Mat or Crust (B4) Deposits (B5) Ordation Visible on Ae er Stained Leaves (B	one requi	red: check all that apply Aquatic Fau Tilapia Nest Hydrogen S Oxidized Rh Presence of Recent Iron Thin Muck S Fiddler Crat ery (B7) and Ameri	na (B13) ina (B1	(C1) on Living R ron (C4) in Tiled Soil: ) C10) (Guam a) irks)	ls (C6)	Surface Sparsely Drainage Dry-Sea Salt Dep Stunted Geomon Shallow	Soil Cracks (B6) Vegetated Concave Surface (B8 e Patterns (B10) son Water Table (C2) soits (C5) or Stressed Plants (D1) phic Position (D2) Aquitard (D3)
Vetland H Primary Inc Surfa Surfa High Satu Wate Sedi Drift Algal Iron   Industrial Wate Surface Wate Surface Wate Wate Surface Wate Su	lydrology Indicators (minimum of ace Water (A1) Water Table (A2) ration (A3) or Marks (B1) ment Deposits (B2) Deposits (B3) I Mat or Crust (B4) Deposits (B5) Indation Visible on Ae or Stained Leaves (B ervations: ater Present?	one requi	red: check all that apply Aquatic Fau Tilapia Nest Hydrogen S Oxidized Rh Presence of Recent Iron Thin Muck S Fiddler Crat ery (B7) Other (Expla	y) nna (B13) s (B17) ulfide Odor nizospheres Reduced I Reduction Surface (C7 b Burrows (t ican Samoa ain in Rema (inches):	(C1) on Living R ron (C4) in Tiled Soil: ) C10) (Guam a) irks)	is (C6)	Surface Sparsely Drainage Dry-Sea Salt Dep Stunted Geomon Shallow	Soil Cracks (B6)  Vegetated Concave Surface (B8  Patterns (B10) son Water Table (C2) sosits (C5) or Stressed Plants (D1) phic Position (D2) Aquitard (D3) utral Test (D5)
Vetland H Irimary Inc Surfa Surfa High Satu Wate Sedii Drift Algal Iron Innu Wate ield Obse Surface Wi	lydrology Indicators (minimum of ace Water (A1) Water Table (A2) ration (A3) or Marks (B1) ment Deposits (B2) Deposits (B3) I Mat or Crust (B4) Deposits (B5) I Mat or Crust (B4) Deposits (B5) active (B5) I Mat or Crust (B4) Deposits (B5) I Mat or Crust (B4) Deposits (B5) I Mat or Crust (B4) Deposits (B5) Lepton (B4)	one requi	red: check all that apply Aquatic Fau Tilapia Nest Hydrogen S Oxidized Rh Presence of Recent Iron Thin Muck S Fiddler Clay Other (Exple	n) na (B13) s (B17) s (B17) ulfide Odor iulfide Odor iultide Odor iultide Odor iultide Odor iultide Odor il Reduced il Re	(C1) on Living R ron (C4) in Tiled Soile ) C10) (Guam a) rrks)	ls (C6) n, CNMI, Wetland Hy	Surface Sparsely Drainage Dry-Sea Salt Dep Stunted Geomor Shallow FAC-Net	Soil Cracks (B6)  Vegetated Concave Surface (B8  Patterns (B10) son Water Table (C2) sosits (C5) or Stressed Plants (D1) phic Position (D2) Aquitard (D3) utral Test (D5)
Vetland H Irimary Inc Surfa Surfa High Satu Wate Sedii Drift Algal Iron Innu Wate ield Obse Surface Wi	lydrology Indicators (minimum of ace Water (A1) Water Table (A2) ration (A3) or Marks (B1) ment Deposits (B2) Deposits (B3) I Mat or Crust (B4) Deposits (B5) I Mat or Crust (B4) Deposits (B5) active (B5) I Mat or Crust (B4) Deposits (B5) I Mat or Crust (B4) Deposits (B5) I Mat or Crust (B4) Deposits (B5) Lepton (B4)	one requi	red: check all that apply Aquatic Fau Tilapia Nest Hydrogen S Oxidized Rh Presence of Recent Iron Thin Muck S Fiddler Crast ery (B7) Other (Exple	n) na (B13) s (B17) s (B17) ulfide Odor iulfide Odor iultide Odor iultide Odor iultide Odor iultide Odor il Reduced il Re	(C1) on Living R ron (C4) in Tiled Soile ) C10) (Guam a) rrks)	ls (C6) n, CNMI, Wetland Hy	Surface Sparsely Drainage Dry-Sea Salt Dep Stunted Geomor Shallow FAC-Net	Soil Cracks (B6)  Vegetated Concave Surface (B8  Patterns (B10) son Water Table (C2) sosits (C5) or Stressed Plants (D1) phic Position (D2) Aquitard (D3) utral Test (D5)
Vetland H rrimary Ind Surfa Surfa High Satu Wate Sedi Drift Algai Iron Innu Wate Sedi Vater Tabl saturation ncludes c	lydrology Indicators (minimum of ace Water (A1) Water Table (A2) ration (A3) or Marks (B1) ment Deposits (B2) Deposits (B3) I Mat or Crust (B4) Deposits (B5) I Mat or Crust (B4) Deposits (B5) active (B5) I Mat or Crust (B4) Deposits (B5) I Mat or Crust (B4) Deposits (B5) I Mat or Crust (B4) Deposits (B5) Lepton (B4)	one requi	red: check all that apply Aquatic Fau Tilapia Nest Hydrogen S Oxidized Rh Presence of Recent Iron Thin Muck S Fiddler Crast ery (B7) Other (Exple	n) na (B13) s (B17) s (B17) ulfide Odor iulfide Odor iultide Odor iultide Odor iultide Odor iultide Odor il Reduced il Re	(C1) on Living R ron (C4) in Tiled Soile ) C10) (Guam a) rrks)	ls (C6) n, CNMI, Wetland Hy	Surface Sparsely Drainage Dry-Sea Salt Dep Stunted Geomor Shallow FAC-Net	Soil Cracks (B6)  Vegetated Concave Surface (B8  Patterns (B10) son Water Table (C2) sosits (C5) or Stressed Plants (D1) phic Position (D2) Aquitard (D3) utral Test (D5)
Vetland H rrimary Inc Surfa: Surfa: High Satu Wate Sedi Drift Algai Iron Innu Wate Surface W: Vater Tabl Saturation Includes c	lydrology Indicators (minimum of ace Water (A1) Water Table (A2) ration (A3) er Marks (B1) ment Deposits (B2) Deposits (B3) I Mat or Crust (B4) Deposits (B5) ndation Visible on Ae er Stained Leaves (B er Stained Leaves (B er Present? le Present? apillary fringe)	one requierial Image 9)  Yes Yes Yes m gauge,	red: check all that apply Aquatic Fau Tilapia Nest Hydrogen S Oxidized Rh Presence of Recent Iron Thin Muck S Fiddler Crab and Ameri Other (Expla	n) ina (B13) is (B17) ulfide Odin ulfide Odin izospheres i Reduced I Reduction Surface (C7 b Burrows (I cican Samos ican Samos irinches):(inches): >18 ches): >18	(C1) on Living R ron (C4) in Tield Soil: ) T210) (Guama) srks)	is (C6)  n, CNMI,  Wetland Hy  ttions), if ava	Surface Sparsely Drainage Dry-Sea Salt Dep Stunted Geomo Shallow FAC-Nei	Soil Cracks (B6)  Vegetated Concave Surface (B8  Patterns (B10) son Water Table (C2) sosits (C5) or Stressed Plants (D1) phic Position (D2) Aquitard (D3) utral Test (D5)
Vetland H rimary Inc Surfa Surfa High Satu Wate Sedi Drift Algai Iron Innu Wate Sedi Vater Tabl saturation ncludes c	lydrology Indicators (minimum of ace Water (A1) Water Table (A2) ration (A3) er Marks (B1) ment Deposits (B2) Deposits (B3) I Mat or Crust (B4) Deposits (B5) ndation Visible on Ae er Stained Leaves (B er Stained Leaves (B er Present? le Present? apillary fringe)	one requierial Image 9)  Yes Yes Yes m gauge,	red: check all that apply Aquatic Fau Tilapia Nest Hydrogen S Oxidized Rh Presence of Recent Iron Thin Muck S Fiddler Crast ery (B7) Other (Exple	n) ina (B13) is (B17) ulfide Odin ulfide Odin izospheres i Reduced I Reduction Surface (C7 b Burrows (I cican Samos ican Samos irinches):(inches): >18 ches): >18	(C1) on Living R ron (C4) in Tield Soil: ) T210) (Guama) srks)	is (C6)  n, CNMI,  Wetland Hy  ttions), if ava	Surface Sparsely Drainage Dry-Sea Salt Dep Stunted Geomo Shallow FAC-Nei	Soil Cracks (B6)  Vegetated Concave Surface (B8  Patterns (B10) son Water Table (C2) sosits (C5) or Stressed Plants (D1) phic Position (D2) Aquitard (D3) utral Test (D5)
Vetland H rrimary Inc Surfa: Surfa: High Satu Wate Sedi Drift Algai Iron Innu Wate Surface W: Vater Tabl Saturation Includes c	lydrology Indicators (minimum of ace Water (A1) Water Table (A2) ration (A3) er Marks (B1) ment Deposits (B2) Deposits (B3) I Mat or Crust (B4) Deposits (B5) ndation Visible on Ae er Stained Leaves (B er Stained Leaves (B er Present? le Present? apillary fringe)	one requierial Image 9)  Yes Yes Yes m gauge,	red: check all that apply Aquatic Fau Tilapia Nest Hydrogen S Oxidized Rh Presence of Recent Iron Thin Muck S Fiddler Crab and Ameri Other (Expla	n) ina (B13) is (B17) ulfide Odin ulfide Odin izospheres i Reduced I Reduction Surface (C7 b Burrows (I cican Samos ican Samos irinches):(inches): >18 ches): >18	(C1) on Living R ron (C4) in Tield Soil: ) T210) (Guama) srks)	is (C6)  n, CNMI,  Wetland Hy  ttions), if ava	Surface Sparsely Drainage Dry-Sea Salt Dep Stunted Geomo Shallow FAC-Nei	Soil Cracks (B6)  Vegetated Concave Surface (B8  Patterns (B10) son Water Table (C2) sosits (C5) or Stressed Plants (D1) phic Position (D2) Aquitard (D3) utral Test (D5)
Vetland H rrimary Inc Surfa: Surfa: High Satu Wate Sedi Drift Algai Iron Innu Wate Surface W: Vater Tabl Saturation Includes c	lydrology Indicators (minimum of ace Water (A1) Water Table (A2) ration (A3) er Marks (B1) ment Deposits (B2) Deposits (B3) I Mat or Crust (B4) Deposits (B5) ndation Visible on Ae er Stained Leaves (B er Stained Leaves (B er Present? le Present? apillary fringe)	one requierial Image 9)  Yes Yes Yes m gauge,	red: check all that apply Aquatic Fau Tilapia Nest Hydrogen S Oxidized Rh Presence of Recent Iron Thin Muck S Fiddler Crab and Ameri Other (Expla	n) ina (B13) is (B17) ulfide Odin ulfide Odin izospheres i Reduced I Reduction Surface (C7 b Burrows (I cican Samos ican Samos irinches):(inches): >18 ches): >18	(C1) on Living R ron (C4) in Tield Soil: ) T210) (Guama) srks)	is (C6)  n, CNMI,  Wetland Hy  ttions), if ava	Surface Sparsely Drainage Dry-Sea Salt Dep Stunted Geomo Shallow FAC-Nei	Soil Cracks (B6)  Vegetated Concave Surface (B8  Patterns (B10) son Water Table (C2) sosits (C5) or Stressed Plants (D1) phic Position (D2) Aquitard (D3) utral Test (D5)
Vetland H rimary Inc Surfa Surfa High Satu Wate Sedi Drift Algai Iron Innu Wate Sedi Vater Tabl saturation ncludes c	lydrology Indicators (minimum of ace Water (A1) Water Table (A2) ration (A3) er Marks (B1) ment Deposits (B2) Deposits (B3) I Mat or Crust (B4) Deposits (B5) ndation Visible on Ae er Stained Leaves (B er Stained Leaves (B er Present? le Present? apillary fringe)	one requierial Image 9)  Yes Yes Yes m gauge,	red: check all that apply Aquatic Fau Tilapia Nest Hydrogen S Oxidized Rh Presence of Recent Iron Thin Muck S Fiddler Crab and Ameri Other (Expla	n) ina (B13) is (B17) ulfide Odin ulfide Odin izospheres i Reduced I Reduction Surface (C7 b Burrows (I cican Samos ican Samos irinches):(inches): >18 ches): >18	(C1) on Living R ron (C4) in Tield Soil: ) T210) (Guama) srks)	is (C6)  n, CNMI,  Wetland Hy  ttions), if ava	Surface Sparsely Drainage Dry-Sea Salt Dep Stunted Geomo Shallow FAC-Nei	Soil Cracks (B6)  Vegetated Concave Surface (B8  Patterns (B10) son Water Table (C2) sosits (C5) or Stressed Plants (D1) phic Position (D2) Aquitard (D3) utral Test (D5)

Project/Site: Waimanalo Irrigation Line		_ City: Waima	analo	Sampling Date: Nov 24, 2014 Time: 1221
Applicant/Owner: Hawaii Department of Agriculture	e State	/Terr./Comm.:	HI	
nvestigator(s): Susan Burr, Daniel Mench		, , , , , , , , , , , , , , , , , , , ,		TMK/Parcel: 4-1-026:004
andform (hillslope, coastal plain, etc.): Coastal pla	iin		Local	relief (concave, convex, none): None
at: 21 deg 19 min 47.09430 sec N Long:	157 deg 42	min 32.17599		
Soil Map Unit Name: Pohakupu silty clay loam, 8 to				
				No (If no, explain in Remarks)
				e "Normal Circumstances" present? Yes✓ No
Are Vegetation No , Soil No , or Hydrole	ogy No	naturally prob	olematic? (If	f needed, explain any answers in Remarks.)
SUMMARY OF FINDINGS—Attach a site ma				
Hydrophytic Vegetation Present? Yes N				, , , , , , , , , , , , , , , , , , , ,
Hydric Soil Present? Yes N		-	s the Sample	ed Area
Vetland Hydrology Present? Yes N	_ /	-	vithin a Wetl	
Pomarke: PUBHx=permanently flooded, excavated palustrine well	tland with an unc	onsolidated bottom		
USGS image viewed on Google earth shows two ponds and berms do not exist today.	s existed in the vi	icinity on 3/19/2001	, but by 8/30/2004	4, the ponds were filled and surrounding land was graded. The former depression
/EGETATION—Use scientific names of pla	nte			
•	Absolute	Dominant	Indicator	7
Tree Stratum (Plot size: 15 m radius )	% Cover	Species?	Status	Dominance Test worksheet:
None				Number of Dominant Species That Are OBL, FACW, or FAC: 1 (A)
<u>.                                    </u>				•
S			-	Total Number of Dominant Species Across All Strata: 1 (B)
*·				Percent of Dominant Species
<u>.                                    </u>	0	=Total Cover		That Are OBL, FACW, or FAC: 100 (A/B)
Sapling/Shrub Stratum (Plot size: 15 m radius )				Prevalence Index worksheet:
. None				Total % Cover of: Multiply by:
2				OBL species x1=
3				FACW species x2=
1	_			FAC species x3=
5				FACU species x4=
- "	0	_=Total Cover		UPL species x5=
Herb Stratum (Plot size: 5 m radius	90		FAC	Column Totals:(A)(B)
Megathyrsus maximus Ipomoea cf. indica		Yes Yes	FACU	Prevalence Index = B/A=
Leucaena leucocephala (less than 1 m tall)	_ <del>5</del>	No	UPL	Hydrophytic Vegetation Indicators:
2 Ecocacia icacocopiala (icas tilai)		- 110	01 L	1 - Rapid Test for Hydrophytic Vegetation
*·				2 - Dominance Test is >50%
j.	_			3 - Prevalence Index is <3.01
·				Problematic Hydrophytic Vegetation <sup>1</sup> (Explain in
·	_			Remarks or in the delineation report)
	100	=Total Cov	er	Indicators of hydric coil and water devices as
Noody Vine Stratum (Plot size: 5 m radius )				<sup>1</sup> Indicators of hydric soil and wetland hydrology must be present, unless disturbed or problematic.
None				Hydrophytic Vegetation
2				Present? Yes No No
	0	=Total Cover		

TOTILE DE	scription: (Describe	e to the de	epth neede	d to docume	nt the ind	icator or co	onfirm the	absence of indi	cators.)			
epth	Matrix		F	edox Feature	s							
nches)_	Color (moist) 2.5YR 3/3	%	Color (r	noist)	%	Type 1	_Loc <sup>2</sup> _		Rem			
- 18	2.5TR 3/3	85	2.5YR 5/6		5	C	M	day		redox features dox features	5	
			10YR 4/1		5	D	М			redox feature	s	
							-	·				
ype: C=0	Concentration, D=De	pletion, R	M=Reduce	Matrix, MS=I	Masked S	and Grains		<sup>2</sup> Lo	cation: PL	=Pore L	ining, M=	-Matrix
ydric Soi	il Indicators:							Indicat	ors for P	roblema	tic Hydri	ic Soils <sup>3</sup>
	sols (A1)		_	Sandy Redox					tratified L			
	c Epipedon (A2)		_	Dark-Surface					andy Muc			
	k Histic (A3) rogen Sulfide (A4)		-	Loamy Gleye Depleted Mat		-2)			ed Paren ery Shallo			(TF12)
	k Presence (A8)		_	Redox Dark	Surface (F	6)			ther (Exp			(11 12)
	eted Below Dark Su		) _	Depleted Dar	k Surface	(F7)						
Thick	k Dark Surface (A12			Redox Depre	ssions (F8	3)		ors of hydrophyt				nydrolog
	dy Gleyed Matrix (S4 e Layer (if observed						must be	present, unless	disturbed	or prob	iematic.	
		-,-										
ype:									Г	$\neg$		
epth (inch	hes):						Hydric So	oil Present:	Yes		No_	<b>✓</b>
emarks:												
etland H	lydrology Indicator dicators (minimum of			all that apply)		ed.)		Secondary Inc	dicators (r	minimum	n of two re	equired)
rimary Ind Surfa High Satu Wate Sedii Drift	Iydrology Indicator dicators (minimum of ace Water (A1) I Water Table (A2) Iration (A3) er Marks (B1) ment Deposits (B2) Deposits (B3) I Mat or Crust (B4)		red: check	all that apply) Aquatic Faun Tilapia Nests Hydrogen Su Oxidized Rhiz Presence of I Recent Iron F Thin Muck Su	la (B13) (B17) Iffide Odor zospheres Reduced I Reduction urface (C7	(C1) on Living R ron (C4) in Tiled Soils	s (C6)	Surface Sparsel Drainag Dry-Sea Salt De Stunted Geomo	Soil Crac y Vegetat le Pattern ason Wate posits (Ct or Stress rphic Posi	cks (B6) ted Cond is (B10) er Table 5) sed Plant ition (D2	cave Surf (C2) ts (D1)	
etland H imary Ind Surfa High Satu Wate Sedii Drift Algal	lydrology Indicator dicators (minimum of ace Water (A1) I Water Table (A2) ration (A3) er Marks (B1) ment Deposits (B2) Deposits (B3) I Mat or Crust (B4) Deposits (B5)	f one requi	ired: check	all that apply) Aquatic Faun Tilapia Nests Hydrogen Su Oxidized Rhiz Presence of I Recent Iron F Thin Muck Su Fiddler Crab	a (B13) (B17) Ifide Odor zospheres Reduced I Reduction urface (C7 Burrows (	(C1) on Living R ron (C4) in Tiled Soil: ) C10) (Guam	s (C6)	Surface Sparsel Drainag Dry-Sea Salt De Stunted Geomo Shallow	Soil Crac y Vegetat ge Pattern ason Wate posits (Ct or Stress rphic Posi v Aquitard	cks (B6) ted Cond is (B10) er Table 5) sed Plant ition (D2 (D3)	cave Surf (C2) ts (D1)	
Vetland H rimary Ind Surfa High Satu Wate Sedi Drift Alga Iron Under	lydrology Indicator dicators (minimum or ace Water (A1) Water Table (A2) ration (A3) er Marks (B1) ment Deposits (B3) I Mat or Crust (B4) Deposits (B5) andation Visible on Ar er Stained Leaves (E	f one requi	ired: check	all that apply) Aquatic Faun Tilapia Nests Hydrogen Su Oxidized Rhiz Presence of I Recent Iron F Thin Muck Su	a (B13) (B17) Iffide Odor zospheres Reduced Ii Reduction urface (C7 Burrows (I)	(C1) on Living R ron (C4) in Tiled Soil: ) C10) (Guam	s (C6)	Surface Sparsel Drainag Dry-Sea Salt De Stunted Geomo Shallow	Soil Crac y Vegetat le Pattern ason Wate posits (Ct or Stress rphic Posi	cks (B6) ted Cond is (B10) er Table 5) sed Plant ition (D2 (D3)	cave Surf (C2) ts (D1)	
etland H rimary Ind Surfa High Satu Wate Sedi Drift Alga Iron Wate	lydrology Indicator dicators (minimum or ace Water (Ara) Water Table (A2) ration (A3) er Marks (B1) ment Deposits (B2) Deposits (B3) I Mat or Crust (B4) Deposits (B5) ndation Visible on Ara	f one requi	ery (B7)	all that apply) Aquatic Faun Tilapia Nests Hydrogen Su Oxidized Rhin Presence of I Recent Iron F Thin Muck St Fiddler Crab and Americ Other (Explai	ia (B13) (B17) Ifide Odor Zopheres Reduced Ii Reduction urface (C7 Burrows (Can Samoa in in Rema	(C1) on Living R ron (C4) in Tiled Soil: ) C10) (Guam a) nrks)	s (C6)	Surface Sparsel Drainag Dry-Sea Salt De Stunted Geomo Shallow	Soil Crac y Vegetat ge Pattern ason Wate posits (Ct or Stress rphic Posi v Aquitard	cks (B6) ted Cond is (B10) er Table 5) sed Plant ition (D2 (D3)	cave Surf (C2) ts (D1)	
Vetland Hrimary Indeximary Indexident Surface High Satu Wate Sedion Drift Algal Iron Innua Wate leld Obse	lydrology Indicator dicators (minimum or ace Water (A1) Water Table (A2) ration (A3) er Marks (B1) ment Deposits (B3) I Mat or Crust (B4) Deposits (B5) andation Visible on Ar er Stained Leaves (E	f one requi	ired: check	all that apply) Aquatic Faun Tilapia Nests Hydrogen Su Oxidized Rhi: Presence of I Recent Iron F Thin Muck St Fiddler Crab and Americ Other (Explai	ia (B13) (B17) Ifide Odor Zopheres Reduced Ii Reduction urface (C7 Burrows (Can Samoa in in Rema	(C1) on Living R ron (C4) in Tiled Soil: ) C10) (Guam a) nrks)	s (C6)	Surface Sparsel Drainag Dry-Sea Salt De Stunted Geomo Shallow	Soil Crac y Vegetat ge Pattern ason Wate posits (Ct or Stress rphic Posi v Aquitard	cks (B6) ted Cond is (B10) er Table 5) sed Plant ition (D2 (D3)	cave Surf (C2) ts (D1)	
retland Hrimary Inc Surfa High Satu Wate Sedii Drift Algal Iron Innui Wate ield Obse	lydrology Indicator dicators (minimum or or dicators (minimum or	f one requi	ery (B7)	all that apply) Aquatic Faun Tilapia Nests Hydrogen Su Oxidized Rhi: Presence of I Recent Iron F Thin Muck St Fiddler Crab and Americ Other (Explai	ia (B13) (B17) Ifide Odor Zopheres Reduced Ii Reduction urface (C7 Burrows (Can Samoa in in Rema	(C1) on Living R ron (C4) in Tiled Soil: ) C10) (Guam a)	s (C6)	Surface Sparsel Drainag Dry-Sea Salt De Stunted Geomo Shallow	Soil Crac y Vegetat ge Pattern ason Wate posits (Ct or Stress rphic Posi v Aquitard	cks (B6) ted Cond is (B10) er Table 5) sed Plant ition (D2 (D3)	cave Surf (C2) ts (D1)	
Vetland H rimary Ind Surfa Surfa High Satu Wate Sedi Drift Algal Iron Innu Wate ield Obse vurface Water Tabl aturation	lydrology Indicator dicators (minimum of acce Water (A1) Water Table (A2) ration (A3) er Marks (B1) ment Deposits (B2) Deposits (B3) Il Mat or Crust (B4) Deposits (B5) ndation Visible on Aier Stained Leaves (Bervations:	f one requi	ery (B7)  No [	all that apply) Aquatic Faun Tilapia Nests Hydrogen Su Oxidized Rhi: Presence of I Recent Iron F Thin Muck St Fiddler Crab and Americ Other (Explai	ia (B13) (B17) (B1	(C1) on Living R ron (C4) in Tiled Soil: ) C10) (Guam a) irks)	s (C6)	Surface Sparsel Drainag Dry-Sea Salt De Stunted Geomo Shallow	Soil Crac y Vegetati e Pattern ason Wate posits (C5 or Stress rphic Posi Aquitard eutral Tes	cks (B6) ted Conc is (B10) er Table 5) sed Plani ition (D2 (D3) t (D5)	cave Surf (C2) ts (D1)	
etland H rimary Inc Surfa Surfa High Satu Wate Sedii Drift Algal Iron Innu Wate eld Obse dater Tabl aturation ncludes c	lydrology Indicator of iciators (minimum of ace Water (A1) Water Table (A2) ration (A3) ar Marks (B1) ment Deposits (B2) Deposits (B3) I Mat or Crust (B4) Deposits (B5) I dation (Visible on Aier Stained Leaves (Bervations: ater Present? Itel Present? Present? Application (A1)	erial Image 199) Yes Yes	eny (B7)  No.  No.	all that apply) Aquatic Faun Tilapia Nests Hydrogen Su Oxidized Rhix Presence of IR Recent Iron F Thin Muck St Fiddler Crab and Americ Other (Explai	ia (B13) (B17) (B17) (Iffide Odor Zospheres Reduced I Reduction Inface (C7 Burrows (Can Samoo in in Remainches):  Inches): 18	(C1) on Living R ron (C4) in Tiled Soilt i) C10) (Guam a) rrks)	s (C6) , CNMI,	Surface Sparsel Drainage Drainage Dry-See Salt De Stunted Geomo Shallow FAC-Ne	Soil Crac y Vegetati e Pattern ason Wate posits (C5 or Stress rphic Posi Aquitard eutral Tes	cks (B6) ted Conc is (B10) er Table 5) sed Plani ition (D2 (D3) t (D5)	cave Surf (C2) ts (D1)	
etland H rimary Inc Surfa Surfa High Satu Wate Sedii Drift Algal Iron Innu Wate eld Obse dater Tabl aturation ncludes c	lydrology Indicator dicators (minimum of ace Water (A1) Water Table (A2) Pration (A3) or Marks (B1) ment Deposits (B2) Deposits (B3) If Mat or Crust (B4) Deposits (B5) Indation Visible on Ar estained Leaves (Bervations: ater Present?  Present?	erial Image 199) Yes Yes	eny (B7)  No.  No.	all that apply) Aquatic Faun Tilapia Nests Hydrogen Su Oxidized Rhix Presence of IR Recent Iron F Thin Muck St Fiddler Crab and Americ Other (Explai	ia (B13) (B17) (B17) Iffide Odor zospheres Reduced I Reduction urface (C7 Burrows (Can Samoo in in Rema nches):	(C1) on Living R ron (C4) in Tiled Soilt i) C10) (Guam a) rrks)	s (C6) , CNMI,	Surface Sparsel Drainage Drainage Dry-See Salt De Stunted Geomo Shallow FAC-Ne	Soil Crac y Vegetati e Pattern ason Wate posits (C5 or Stress rphic Posi Aquitard eutral Tes	cks (B6) ted Conc is (B10) er Table 5) sed Plani ition (D2 (D3) t (D5)	cave Surf (C2) ts (D1)	
Vetland H rimary Inc Surfa Surfa High Satu Wate Sedii Drift Algal Iron Innu Wate ield Obse Vater Tabl aturation ncludes c escribe R	lydrology Indicator of iciators (minimum of ace Water (A1) Water Table (A2) ration (A3) ar Marks (B1) ment Deposits (B2) Deposits (B3) I Mat or Crust (B4) Deposits (B5) I dation (Visible on Aier Stained Leaves (Bervations: ater Present? Itel Present? Present? Application (A1)	erial Image 199) Yes Yes	eny (B7)  No.  No.	all that apply) Aquatic Faun Tilapia Nests Hydrogen Su Oxidized Rhix Presence of IR Recent Iron F Thin Muck St Fiddler Crab and Americ Other (Explai	ia (B13) (B17) (B17) Iffide Odor zospheres Reduced I Reduction urface (C7 Burrows (Can Samoo in in Rema nches):	(C1) on Living R ron (C4) in Tiled Soilt i) C10) (Guam a) rrks)	s (C6) , CNMI,	Surface Sparsel Drainage Drainage Dry-See Salt De Stunted Geomo Shallow FAC-Ne	Soil Crac y Vegetati e Pattern ason Wate posits (C5 or Stress rphic Posi Aquitard eutral Tes	cks (B6) ted Conc is (B10) er Table 5) sed Plani ition (D2 (D3) t (D5)	cave Surf (C2) ts (D1)	
Jetland Hrimary Indicated Surface William Water Sedi Innu Water Sedi Innu Water Sedi Innu Water Sedi Innu Water Tabl aturation ncludes cescribe Remarks:	lydrology Indicator dicators (minimum or ace Water (A1)  Water Table (A2)  Water Table (A2)  er Marks (B1)  ment Deposits (B2)  Deposits (B3)  I Mat or Crust (B4)  Deposits (B5)  ndation Visible on Au er Stained Leaves (Bervations:  ater Present?  le Present?  present?	erial Image 39)  Yes Yes am gauge,	ery (B7)  No V  monitoring	all that apply) Aquatic Faun Aquatic Faun Tilapia Nests Hydrogen Su Oxidized Rhi: Presence of I Recent Iron F Thin Muck St Fiddler Crab and Americ Other (Explai	la (B13) (B17) (B17) (B17) (B17) (B17) (B17) (B2) (B2) (B2) (B3) (B3) (B3) (B3) (B3) (B3) (B3) (B3	(C1) on Living R ron (C4) in Tield Soil: ) T210) (Guama) srks)	s (C6) , CNMI,  Wetland Hy	Surface Sparsel Drainag Drainag Dry-Ser Salt De Stunted Geomo Shallow FAC-Ne	Soil Crac y Vegetati e Pattern ason Wate posits (C5 or Stress rphic Posi Aquitard eutral Tes	cks (B6) ted Conc is (B10) er Table 5) sed Plani ition (D2 (D3) t (D5)	cave Surf (C2) ts (D1)	
letland H rimary Inc Surfa Surfa High Satu Wate Sedi Drift Alga Iron Innu Unate Industriace Water Tabl aturation ncludes c escribe R	lydrology Indicator of iciators (minimum of ace Water (A1) Water Table (A2) ration (A3) ar Marks (B1) ment Deposits (B2) Deposits (B3) I Mat or Crust (B4) Deposits (B5) I dation (Visible on Aier Stained Leaves (Bervations: ater Present? Itel Present? Present? Application (A1)	erial Image 39)  Yes Yes am gauge,	ery (B7)  No V  monitoring	all that apply) Aquatic Faun Aquatic Faun Tilapia Nests Hydrogen Su Oxidized Rhi: Presence of I Recent Iron F Thin Muck St Fiddler Crab and Americ Other (Explai	la (B13) (B17) (B17) (B17) (B17) (B17) (B17) (B2) (B2) (B2) (B3) (B3) (B3) (B3) (B3) (B3) (B3) (B3	(C1) on Living R ron (C4) in Tield Soil: ) T210) (Guama) srks)	s (C6) , CNMI,  Wetland Hy	Surface Sparsel Drainag Drainag Dry-Ser Salt De Stunted Geomo Shallow FAC-Ne	Soil Crac y Vegetati e Pattern ason Wate posits (C5 or Stress rphic Posi Aquitard eutral Tes	cks (B6) ted Conc is (B10) er Table 5) sed Plani ition (D2 (D3) t (D5)	cave Surf (C2) ts (D1)	
etland H imary Ind Surfa Surfa Surfa High Satu Wate Sedi Drift Alga Iron Innu Unate eld Obse urface Wate daturation ncludes c escribe R	lydrology Indicator dicators (minimum or ace Water (A1)  Water Table (A2)  Water Table (A2)  er Marks (B1)  ment Deposits (B2)  Deposits (B3)  I Mat or Crust (B4)  Deposits (B5)  ndation Visible on Au er Stained Leaves (Bervations:  ater Present?  le Present?  present?	erial Image 39)  Yes Yes am gauge,	ery (B7)  No V  monitoring	all that apply) Aquatic Faun Aquatic Faun Tilapia Nests Hydrogen Su Oxidized Rhi: Presence of I Recent Iron F Thin Muck St Fiddler Crab and Americ Other (Explai	la (B13) (B17) (B17) (B17) (B17) (B17) (B17) (B2) (B2) (B2) (B3) (B3) (B3) (B3) (B3) (B3) (B3) (B3	(C1) on Living R ron (C4) in Tield Soil: ) T210) (Guama) srks)	s (C6) , CNMI,  Wetland Hy	Surface Sparsel Drainag Drainag Dry-Ser Salt De Stunted Geomo Shallow FAC-Ne	Soil Crac y Vegetati e Pattern ason Wate posits (C5 or Stress rphic Posi Aquitard eutral Tes	cks (B6) ted Conc is (B10) er Table 5) sed Plani ition (D2 (D3) t (D5)	cave Surf (C2) ts (D1)	
letland H rimary Inc Surfa Surfa High Satu Wate Sedi Drift Alga Iron Innu Unate Industriace Water Tabl aturation ncludes c escribe R	lydrology Indicator dicators (minimum or ace Water (A1)  Water Table (A2)  Water Table (A2)  er Marks (B1)  ment Deposits (B2)  Deposits (B3)  I Mat or Crust (B4)  Deposits (B5)  ndation Visible on Au er Stained Leaves (Bervations:  ater Present?  le Present?  present?	erial Image 39)  Yes Yes am gauge,	ery (B7)  No V  monitoring	all that apply) Aquatic Faun Aquatic Faun Tilapia Nests Hydrogen Su Oxidized Rhi: Presence of I Recent Iron F Thin Muck St Fiddler Crab and Americ Other (Explai	la (B13) (B17) (B17) (B17) (B17) (B17) (B17) (B2) (B2) (B2) (B3) (B3) (B3) (B3) (B3) (B3) (B3) (B3	(C1) on Living R ron (C4) in Tield Soil: ) T210) (Guama) srks)	s (C6) , CNMI,  Wetland Hy	Surface Sparsel Drainag Drainag Dry-Ser Salt De Stunted Geomo Shallow FAC-Ne	Soil Crac y Vegetati e Pattern ason Wate posits (C5 or Stress rphic Posi Aquitard eutral Tes	cks (B6) ted Conc is (B10) er Table 5) sed Plani ition (D2 (D3) t (D5)	cave Surf (C2) ts (D1)	
letland H rimary Inc Surfa Surfa High Satu Wate Sedi Drift Alga Iron Innu Unate Industriace Water Tabl aturation ncludes c escribe R	lydrology Indicator dicators (minimum or ace Water (A1)  Water Table (A2)  Water Table (A2)  er Marks (B1)  ment Deposits (B2)  Deposits (B3)  I Mat or Crust (B4)  Deposits (B5)  ndation Visible on Au er Stained Leaves (Bervations:  ater Present?  le Present?  present?	erial Image 39)  Yes Yes am gauge,	ery (B7)  No V  monitoring	all that apply) Aquatic Faun Aquatic Faun Tilapia Nests Hydrogen Su Oxidized Rhi: Presence of I Recent Iron F Thin Muck St Fiddler Crab and Americ Other (Explai	la (B13) (B17) (B17) (B17) (B17) (B17) (B17) (B2) (B2) (B2) (B3) (B3) (B3) (B3) (B3) (B3) (B3) (B3	(C1) on Living R ron (C4) in Tield Soil: ) T210) (Guama) srks)	s (C6) , CNMI,  Wetland Hy	Surface Sparsel Drainag Drainag Dry-Ser Salt De Stunted Geomo Shallow FAC-Ne	Soil Crac y Vegetati e Pattern ason Wate posits (C5 or Stress rphic Posi Aquitard eutral Tes	cks (B6) ted Conc is (B10) er Table 5) sed Plani ition (D2 (D3) t (D5)	cave Surf (C2) ts (D1)	

# Appendix D

**Early Consultation Letters** 



## United States Department of the Interior



FISH AND WILDLIFE SERVICE
Pacific Islands Fish and Wildlife Office 301, INS HAWAII
300 Ala Moana Boulevard, Room 3-122
Honolulu, Hawaii 96850

In Reply Refer To: 2014-TA-0292

JUL 0 1 2014

Ms. Joanne Hiramatsu Director of Planning Belt Collins Hawaii LLC 2153 North King Street, Suite 200 Honolulu, Hawai'i 96819-4554

Subject:

Technical assistance regarding the preparation of a draft environmental assessment to address the Department of Agriculture's proposed Waimānalo Irrigation System project, O'ahu.

Dear Ms. Hiramatsu:

The U.S. Fish and Wildlife Service (Service) received your letter, dated May 27, 2014, in which you requested our comments on the preparation of a draft environmental assessment (DEA) for the proposed Waimānalo Irrigation System project, on the island of O'ahu. These comments are provided in accordance with the National Environmental Policy Act of 1969 [42 U.S.C. 4321 et seq.; 83 Stat. 852] (NEPA);]; and other authorities mandating Federal oversight of environmental resources including the Fish and Wildlife Coordination Act of 1934 [16 U.S.C. 661 et seq.; 48 Stat. 401], as amended (FWCA); the Federal Clean Water Act [33 U.S.C. 1251 et seq.; 62 Stat. 1155], as amended (CWA); and the Endangered Species Act of 1973 [16 U.S.c. 1531 et seq.; 87 Stat. 884], as amended (ESA). This response is in accordance with sect 7 of the Endangered Species Act (ESA) of 1973, as amended [16 U.S.C. 1531 et seq.] and the Migratory Bird Treaty Act of 1918 (16 U.S.C. 703-712), as amended (MBTA).

The proposed project involves the installation of approximately 1,800 feet of irrigation pipe to upgrade a section of the distribution system. The proposed project will extend the irrigation system to replace one section of the old irrigation system. The purpose of the proposed project is to improve the reliability of the irrigation system and reduce the water loss currently occurring in this portion of the system. Additional information on the proposed project, such as staging areas, was not provided.

We have reviewed the information you provided and pertinent information in our files, including data compiled by the Hawaii Biodiversity Mapping Program. There is no designated or proposed critical habitat under the ESA, or National Wildlife Refuges, wilderness areas, or wildlife preserves in the vicinity of the proposed project. However, our records indicate the



Appendix D D-1

Ms. Hiramatsu 2

federally endangered Hawaiian hoary bat (Lasiurus cinereus semotus) may be present in the vicinity. Additionally, the wedge-tailed shearwater (Puffinus pacificus) protected under the MBTA, may fly over the project area when traversing between the ocean and mountainous breeding colonies. Our records also indicate that three federally endangered waterbirds may occur in the project area: the Hawaiian common moorhen (Gallinula chloropus sandvicensis), the Hawaiian stilt (Himantopus mexicanus knudseni), and the Hawaiian coot (Fulica alai). Further, there may be native stream fauna and native plants in the proposed project area and we recommend to the extent practical, you avoid and minimize impacts to all native habitats in the project vicinity. We offer the following recommendations to assist you in the preparation of the environmental analysis:

#### Hawaiian Hoary Bat

The Hawaiian hoary bat roosts in both exotic and native woody vegetation and, while foraging, will leave young unattended in "nursery" trees and shrubs when they forage. If trees or shrubs suitable for bat roosting are cleared during the breeding season, there is a risk that young bats could inadvertently be harmed or killed. To minimize impacts to the endangered Hawaiian hoary bat, woody plants greater than 15–ft tall should not be disturbed, removed, or trimmed during the bat birthing and pup rearing season (June 1 through September 15). Site clearing should be timed to avoid disturbance to Hawaiian hoary bats in the project area.

#### Seabirds

Seabirds, including the wedge-tailed shearwater fly at night and are attracted to artificially-lighted areas resulting in disorientation and subsequent fallout due to exhaustion. Seabirds are also susceptible to collision with objects that protrude above the vegetation layer, such as utility lines, guy-wires, and communication towers. Additionally, once grounded, they are vulnerable to predators and are often struck by vehicles along roadways. To reduce potential impacts to seabirds, we recommend the following minimization measures be incorporated into your final EA:

- Construction activities should only occur during daylight hours. Any increase in the use
  of nighttime lighting, particularly during peak fallout period (September 15 through
  December 15), could result in additional seabird injury or mortality.
- If housing development lights cannot be eliminated due to safety or security concerns, then they should be positioned low to the ground, be motion-triggered, and be shielded and/or full cut-off. Effective light shields should be completely opaque, sufficiently large, and positioned so that the bulb is only visible from below.

#### Waterbirds

The endangered Hawaiian stilt, Hawaiian gallinule, Hawaiian coot, and Hawaiian duck (collectively referred to as Hawaiian waterbirds) are known to occur within the project areas. We recommend you incorporate the following measures into your project description to avoid and minimize impacts to Hawaiian waterbirds:

A biological monitor should conduct Hawaiian waterbird and nest surveys at the proposed project site prior to project initiation. A 100-ft buffer should be established and maintained around all active nests and broods until the chicks/ducklings have fledged. No potentially

Ms. Hiramatsu 3

disruptive activities or habitat alteration should occur within this buffer. A biological monitor should be present on the project site during all construction or earth moving activities to ensure that Hawaiian waterbirds and nests are not adversely impacted.

If a listed Hawaiian waterbird is observed within the project site, or flies into the site while activities are occurring (within 100–ft), all potentially disruptive activities (including human activity, mechanical or construction disturbance) will be stopped until the animal(s) voluntarily leave the area.

Your letter reported that a flora and fauna survey of the area was conducted for incorporation into your DEA, and that no endangered plants or animals were found in the project area; and that no ponds or wetlands were observed along the pipeline alignment. To better assist you, we suggest attaching relevant surveys and other project related documents to future requests for guidance. For example, it would be helpful to know the time of day and time of year in which the survey took place since this may impact the species observed. We suggest incorporating the species mentioned above, and all related avoidance and mitigation measures pertaining to each species, into your DEA.

In accordance with the Clean Water Act, we recommend that the proposed project be altered to avoid passing through the excavated ponds. Even though it was reported in your May 27, 2014 letter that these two ponds contained no water, they may fill with water during the rainy season and attract Hawaiian waterbirds. Your letter did not include what time of year, or how frequently, the ponds were evaluated. Because there are other potential water resources within the proposed project vicinity or nearby adjacent areas, and the proposed activities may cause soil erosion and sedimentation into these adjacent aquatic environments, we are attaching the Service's recommended Best Management Practices regarding sedimentation and erosion in aquatic environments. We encourage you to incorporate the relevant practices into your project design.

We appreciate your efforts to conserve endangered species. If you have any questions concerning these recommendations please contact Carrie Harrington, Fish and Wildlife Biologist (phone: 808-792-9400; fax: 808-792-9581).

Sincerely.

Vickie Caraway

Acting Assistant Field Supervisor: Oahu, Kauai, NWHI, Am. Samoa

Enclosure

Appendix D D-2

#### U.S. Fish and Wildlife Service Recommended Standard Best Management Practices

The U.S. Fish and Wildlife Service (USFWS) recommends the following measures to be incorporated into project planning to avoid or minimize impacts to fish and wildlife resources. Best Management Practices (BMPs) include the incorporation of procedures or materials that may be used to reduce either direct or indirect negative impacts to aquatic habitats that result from project construction-related activities. These BMPs are recommended in addition to, and do not over-ride any terms, conditions, or other recommendations prepared by the USFWS, other federal, state or local agencies. If you have questions concerning these BMPs, please contact the USFWS Aquatic Ecosystems Conservation Program at 808-792-9400.

- Authorized dredging and filling-related activities that may result in the temporary or permanent loss of aquatic habitats should be designed to avoid indirect, negative impacts to aquatic habitats beyond the planned project area.
- 2. Dredging/filling in the marine environment should be scheduled to avoid coral spawning and recruitment periods, and sea turtle nesting and hatching periods. Because these periods are variable throughout the Pacific islands, we recommend contacting the relevant local, state, or federal fish and wildlife resource agency for site specific guidance.
- 3. Turbidity and siltation from project-related work should be minimized and contained within the project area by silt containment devices and curtailing work during flooding or adverse tidal and weather conditions. BMPs should be maintained for the life of the construction period until turbidity and siltation within the project area is stabilized. All project construction-related debris and sediment containment devices should be removed and disposed of at an approved site.
- 4. All project construction-related materials and equipment (dredges, vessels, backhoes, silt curtains, etc.) to be placed in an aquatic environment should be inspected for pollutants including, but not limited to; marine fouling organisms, grease, oil, etc., and cleaned to remove pollutants prior to use. Project related activities should not result in any debris disposal, non-native species introductions, or attraction of non-native pests to the affected or adjacent aquatic or terrestrial habitats. Implementing both a litter-control plan and a Hazard Analysis and Critical Control Point plan (HACCP see <a href="http://www.haccp-nrm.org/Wizard/default.asp">http://www.haccp-nrm.org/Wizard/default.asp</a>) can help to prevent attraction and introduction of non-native species.
- 5. Project construction-related materials (fill, revetment rock, pipe, etc.) should not be stockpiled in, or in close proximity to aquatic habitats and should be protected from erosion (e.g., with filter fabric, etc.), to prevent materials from being carried into waters by wind, rain, or high surf.
- 6. Fueling of project-related vehicles and equipment should take place away from the aquatic environment and a contingency plan to control petroleum products accidentally spilled during the project should be developed. The plan should be retained on site with the person responsible for compliance with the plan. Absorbent pads and containment booms should be stored on-site to facilitate the clean-up of accidental petroleum releases.
- 7. All deliberately exposed soil or under-layer materials used in the project near water should be protected from erosion and stabilized as soon as possible with geotextile, filter fabric or native or noninvasive vegetation matting, hydro-seeding, etc.





Ms. Vickie Caraway, Acting Assistant Field Supervisor Pacific Islands Fish and Wildlife Office Fish and Wildlife Service United States Department of Interior 300 Ala Moana Boulevard, Room 3-122 Honolulu, HI 96850

Dear Ms. Caraway:

Response to Comments Environmental Assessment Early Consultation Main Line Extension, Waimānalo Irrigation System Tax Map Key: 4-1-008:080, 4-1-026:004 Koʻolaupoko District, Oʻahu, Hawaiʻi

Thank you for your July 1, 2014 comments on the Environmental Assessment early consultation for the proposed Waimānalo Irrigation System Main Line Extension (reference number 2014-TA-0292). Your response indicates a range of concerns. Your comment letter will be included in the Draft Environmental Assessment (DEA) for the project, to be published in the Office of Environmental and Quality Control, *The Environmental Notice*.

The federally-listed endangered Hawaiian hoary bat (Lasiurus cinereus semotus), Hawaiian common moorhen (Gallinula chloropus sandvicensis), Hawaiian stilt (Himantopus mexicanus knudseni), and Hawaiian coot (Fulica alai) will be included in the DEA as species that may occur in the project area. Additionally, the wedge-tailed shearwater protected under the Migratory Bird Treaty Act will be discussed in the DEA. The investigation of the project area for the Biological Resource Assessment did not observe any of the aforementioned species.

Per your recommendation, the proposed action will not disturb, remove, or trim woody plants greater than 15 feet tall during the Hawaiian hoary bat birthing and pup rearing season (June 1 through September 15).

Regarding nighttime light impacts to seabirds, the proposed action will not involve the installation of any outdoor lighting or any night-time construction.

For the Hawaiian waterbirds, the proposed action will implement mitigation measures as agreed to with your staff via telephone conversation on July 15, 2014. Immediately prior to construction, a biologist will conduct a survey of project area to identify any Hawaiian waterbird nests that may be present. If a nest is present, a 100-foot buffer will be established and maintained until the chicks have fledged.

Belt Collins Hawaii LLC | 2153 North King Street, Suite 200 | Honolulu, HI 96819-4554 USA Tel: 808.538.7819 | www.beltcollins.com | honolulu@bchdesign.com Belt Collins Hawaii s an Equal Opportunity Employer

Ms. Vickie Caraway March 11, 2015 / 15P-017 Page 2

The two National Wetland Inventory-identified excavated ponds in the project area are former reservoirs that were drained and filled after dairy operations ceased on the land in 2001. As part of the Biological Resource Assessment, the location of the former reservoirs was surveyed and no evidence of wetlands or aquatic features was found. A soils analysis has confirmed that these sites are not wetlands. Survey-grade topographic maps for the project area show the site of the former reservoirs has no depression from the surrounding ground level. A request for determination was sent to the United States (U.S.) Army Corps of Engineers, to confirm that the former reservoirs are not waters of the U.S. The determination is included in the DEA as Appendix E.

If you have any questions, please feel free to call me at 521-5361, ext. 268, or you can email me at jkirkpatrick@bchdesign.com.

Very truly yours,

BELT COLLINS HAWAII LLC

John T. Kirkpatrick, Ph.D., LEED AP Senidr Socio-Economic Analyst

JTK:hp

cc: Mr. Gordon W. Chong, Department of Agriculture

NEIL ABERCROMBIE

RECEIVED

2014 JUL -3 PM 4: 00

BELT COLLINS HAWAII



STATE OF HAWAII DEPARTMENT OF HEALTH P. O. BOX 3378 HONOLULU, HI 96801-3378 LINDA ROSEN, M.D., M.P.H. DIRECTOR OF HEALTH

> in reply, please refer to EMD/CWB

06040PGH 14

000401-01

June 30, 2014

Ms. Joanne Hiramatsu Director of Planning Belt Collins Hawaii LLC 2153 North King Street, Suite 200 Honolulu, Hawaii 96819-4554

Dear Ms. Hiramatsu:

SUBJECT:

Comments on Environmental Assessment Early Consultation

Main Line Extension, Waimanalo Irrigation System

TMKs: (4) 1-008-080 and (4) 1-026:004 Koolaupoko District, Oahu, Hawaii

The Department of Health (DOH), Clean Water Branch (CWB), acknowledges receipt of your letter, dated May 27, 2014, requesting comments on your project. The DOH-CWB has reviewed the subject document and offers these comments. Please note that our review is based solely on the information provided in the subject document and its compliance with the Hawaii Administrative Rules (HAR), Chapters 11-54 and 11-55. You may be responsible for fulfilling additional requirements related to our program. We recommend that you also read our standard comments on our website at: http://health.hawaii.gov/epo/files/2013/05/CWB-standardcomment.pdf.

- 1. Any project and its potential impacts to State waters must meet the following criteria:
  - Antidegradation policy (HAR, Section 11-54-1.1), which requires that the existing
    uses and the level of water quality necessary to protect the existing uses of the
    receiving State water be maintained and protected.
  - Designated uses (HAR, Section 11-54-3), as determined by the classification of the receiving State waters.
  - c. Water quality criteria (HAR, Sections 11-54-4 through 11-54-8).
- You may be required to obtain National Pollutant Discharge Elimination System (NPDES) permit coverage for discharges of wastewater, including storm water runoff, into State surface waters (HAR, Chapter 11-55).

Appendix D D-4

Ms. Joanne Hiramatsu June 30, 2014 Page 2 06040PGH.14

For NPDES general permit coverage, a Notice of Intent (NOI) form must be submitted at least 30 calendar days before the commencement of the discharge. An application for a NPDES individual permit must be submitted at least 180 calendar days before the commencement of the discharge. To request NPDES permit coverage, you must submit the applicable form ("CWB Individual NPDES Form" or "CWB NOI Form") through the e-Permitting Portal and the hard copy certification statement with the respective filing fee (\$1000 for an individual NPDES permit or \$500 for a Notice of General Permit Coverage). Please open the e-Permitting Portal website located at: <a href="https://eha-cloud.doh.hawaii.gov/epermit/View/home.aspx">https://eha-cloud.doh.hawaii.gov/epermit/View/home.aspx</a>. You will be asked to do a one-time registration to obtain your login and password. After you register, click on the Application Finder tool and locate the appropriate form. Follow the instructions to complete and submit the form.

 If your project involves work in, over, or under waters of the United States, it is highly recommended that you contact the Army Corp of Engineers, Regulatory Branch (Tel: 438-9258) regarding their permitting requirements.

Pursuant to Federal Water Pollution Control Act [commonly known as the "Clean Water Act" (CWA)], Paragraph 401(a)(1), a Section 401 Water Quality Certification (WQC) is required for "[a]ny applicant for Federal license or permit to conduct any activity including, but not limited to, the construction or operation of facilities, which may **result** in any discharge into the navigable waters..." (Emphasis added). The term "discharge" is defined in CWA, Subsections 502(16), 502(12), and 502(6); Title 40 of the Code of Federal Regulations, Section 122.2; and HAR, Chapter 11-54.

4. Please note that all discharges related to the project construction or operation activities, whether or not NPDES permit coverage and/or Section 401 WQC are required, must comply with the State's Water Quality Standards. Noncompliance with water quality requirements contained in HAR, Chapter 11-54, and/or permitting requirements, specified in HAR, Chapter 11-55, may be subject to penalties of \$25,000 per day per violation.

If you have any questions, please visit our website at: <a href="http://health.hawaii.gov/cwb/">http://health.hawaii.gov/cwb/</a>, or contact the Engineering Section, CWB, at (808) 586-4309.

Sincerely.

ALEC WONG, P.E., CHIEF Clean Water Branch

GH:np



Mr. Alec Wong, Chief Clean Water Branch Department of Health State of Hawaii P.O. Box 3378 Honolulu, HI 96801

Dear Mr. Wong:

Response to Comments Environmental Assessment Early Consultation Main Line Extension, Waimānalo Irrigation System Tax Map Key: 4-1-008:080, 4-1-026:004 Koʻolaupoko District, Oʻahu, Hawaiʻi

Thank you for your response dated June 30, 2014 with comments on the Environmental Assessment early consultation for the proposed Waimānalo Irrigation System Main Line Extension.

With regard to the waters of the State of Hawaii (State) or the United States (U.S.), the proposed action does not involve work in, over, or under waters of either the State or the U.S. The Draft Environmental Assessment (DEA) will discuss surface water resources in the project area. Please refer to the U.S. Army Corps of Engineers letter addressing this issue in Appendix F

Your reference of permits and compliance with State Water Quality Standards is noted. We recognize the National Pollutant Discharge Elimination System (NPDES) issues, but the proposed action is not anticipated to create discharges that would be subject to a NPDES permit.

We appreciate your comments. Your letter will be included in the DEA for the project, to be published in the Office of Environmental and Quality Control, *The Environmental Notice*.

Belt Collins Hawaii LLC | 2153 North King Street, Suite 200 | Honolulu, HI 96819-4554 USA Tel: 808.538.7819 | www.beltcollins.com | honolulu@bchdesign.com Belt Collins Hawaii is an Equal Opportunity Employer

Mr. Alec Wong March 11, 2015 / 15P-009 Page 2

If you have any questions, please feel free to call me at 521-5361, ext. 268, or you can email me at jkirkpatrick@bchdesign.com.

Very truly yours,

BELT COLLINS HAWAII LLC

John T. Kirkpatrick, Ph.D., LEED AP Senior Socio-Economic Analyst

JTK:hp

cc: Mr. Gordon W. Chong, Department of Agriculture

NEIL ABERCROMBIE



RECEIVED

Dean H. Seki Comptroller

Maria E. Zi Deputy Con

### STATE OF HAWAII BELT COLLINS HAWAII

#### DEPARTMENT OF ACCOUNTING AND GENERAL SERVICES

P.O. BOX 119, HONOLULU, HAWAII 96810-0119

MAY 3 0 2014

(P)1184.4

Ms. Joanne E. Hiramatsu, Director of Planning Belt Collins Hawaii LLC 2153 North King Street, Suite 200 Honolulu, Hawaii 96819-4554

Dear Ms. Hiramatsu:

Subject:

Environmental Assessment Early Consultation Main Line Extension, Waimanalo Irrigation System Koolaupoko District, Oahu, Hawaii

TMK: (4) 1-008:080, (4) 1-026:004

Thank you for the opportunity to provide comments for the subject project. The proposed location does not impact any of the Department of Accounting and General Services' existing facilities in the area and we have no comments to offer at this time.

If you have any questions, your staff may call Mr. Alva Nakamura of the Public Works Division at 586-0488.

Sincerely,

DEAN H. SEKI Comptroller

Mr. Gordon W. Chong, Department of Agriculture

**BELT** COLLINS

April 7, 2015 2013.70.0100 / 15P-007

Mr. Dean H. Seki, Comptroller Department of Accounting and General Services State of Hawaii P.O. Box 119 Honolulu, HI 96822

Dear Mr. Seki:

Response to Comments
Environmental Assessment Early Consultation
Main Line Extension, Waimānalo Irrigation System
Tax Map Key: 4-1-008:080, 4-1-026:004
Koʻolaupoko District, Oʻahu, Hawaiʻi

Thank you for your May 30, 2014 comments on the Environmental Assessment early consultation for the proposed Waimānalo Irrigation System Main Line Extension. Your response indicates that there no Department of Accounting and General Services facilities in the vicinity of the project which may be impacted and that you have no additional comments to offer at this time.

We appreciate your comments. If you have any questions, please feel free to call me at 521-5361, ext. 268, or you can email me at <a href="mailto:ikikhedesign.com">ikikhedesign.com</a>.

Very truly yours,

BELT COLLINS HAWAII LLC

John T. Kirkpatrick, Ph.D., LEED AP Seniar Socio-Economic Analyst

JTK:ajk

cc: Mr. Gordon W. Chong, Department of Agriculture

Belt Collins Hawaii LLC | 2153 North King Street, Suite 200 | Honolulu, HI 96819-4554 USA Tel: 808.521.5361 | Fax: 808.538.7819 | www.beltcollins.com | honolulu@bchdesign.com
Belt Collins Hawaii is an Equal Opportunity Employer

NEIL ABERCROMBIE



RECEIVED LINDA ROSEN, M.D., M.P.H.

2015 JUN 23 PM 3: 04

STATE OF HAWAII

DEPARTMENT OF HEALTH
P.O. BOX 3378

HONOLULU, HI 96801-3378

In reply, please refer to: File:

EPO 14-110

June 19, 2014

Ms. Joanne E. Hiramatsu Belt Collins Hawaii LLC 2153 North King Street, Suite 200 Honolulu, Hawaii 96819-4554

Dear Ms. Hiramatsu:

SUBJECT:

Environmental Assessment Early Consultation Main Line Extension, Waimanalo Irrigation System TMK: (4) 1-088-080, (4) 1-026: 004, Koolaupoko, Oahu, Hawaii

The Department of Health (DOH), Environmental Planning Office (EPO), acknowledges receipt of your letter dated May 27, 2014. Thank you for allowing us to review and comment on the subject document. The document was routed to the relevant Environmental Health divisions, branches, and offices. They will provide specific comments to you if necessary. EPO recommends that you review the standard comments at: <a href="http://health.hawaii.gov/epo/home/landuse-planning-review-program/">http://health.hawaii.gov/epo/home/landuse-planning-review-program/</a>. You are required to adhere to all applicable standard comments, including any that apply to obtaining a National Pollutant Discharge Elimination System (NPDES) permit from DOH's Clean Water Branch.

You may also wish to review the recently revised Water Quality Standards Maps that have been updated for all islands. The new Water Quality Standards Maps (2013) can be found at: <a href="http://health.hawaii.gov/cwb/site-map/clean-water-branch-home-page/water-quality-standards/">http://health.hawaii.gov/cwb/site-map/clean-water-branch-home-page/water-quality-standards/</a>.

The EPO suggests that you examine the many sources available on strategies to support the sustainable and healthy design of communities and buildings, including the:

State of Hawaii, Office of Planning: www.planning.hawaii.gov and the 2013 ORMP;

U.H., School of Ocean and Earth Science and Technology: www.soest.hawaii.edu;

2014 National Climate Change Report - Highlights for Hawaii:

http://ipcc-wg2.gov/AR5/images/uploads/WGIIAR5-Chap29\_FGDall.pdf;

U.S. Health and Human Services: www.hhs.gov/about/sustainability;

U.S. Environmental Protection Agency's sustainability programs: <a href="www.epa.gov/sustainability">www.epa.gov/sustainability</a>; and Intergovernmental Panel on Climate Change (IPCC):

http://ipcc-wg2.gov/AR5/images/uploads/WGIIAR5-Chap29 FGDall.pdf

The DOH encourages everyone to apply these sustainability strategies and principles early in the planning and review of projects. We also request that for future projects you consider conducting a Health Impact Assessment (HIA). More information is available at: <a href="www.cdc.gov/healthyplaces/hia.htm">www.cdc.gov/healthyplaces/hia.htm</a> and <a href="www.cdc.gov/research/healthscience/health-impact-assessment.htm">www.cdc.gov/research/healthscience/health-impact-assessment.htm</a>.

We request you share all of this information with others to increase community awareness on sustainable, innovative, inspirational, and healthy community design.

Mahalo

Laura Leialoha Phillips McIntyre, AICP

Program Manager, Environmental Planning Office

Alec Wong, Clean Water Branch



April 7, 2015 2013.70.0100/15P-010

Ms. Laura Leialoha Phillips McIntyre, Program Manager Environmental Planning Office Department of Health State of Hawaii P.O. Box 3378 Honolulu, HI 96801

Dear Ms. McIntyre:

Response to Comments
Environmental Assessment Early Consultation
Main Line Extension, Waimānalo Irrigation System
Tax Map Key: 4-1-008:080, 4-1-026:004
Koʻolaupoko District, Oʻahu, Hawaiʻi

Thank you for your June 19, 2014 comments on the Environmental Assessment early consultation for the proposed Waimānalo Irrigation System Main Line Extension. Your comment letter will be included in the Draft Environmental Assessment (DEA) for the project, to be published in the Office of Environmental and Ouality Control. The Environmental Notice.

With regard to the Standard Comments, these will be reviewed and integrated into the Draft Environmental Assessment (DEA) where appropriate.

The Water Quality Standards Maps will be reviewed and integrated in the DEA where appropriate. The DEA will discuss water resources and appropriate mitigation measures, if any are needed.

In response to sustainability strategies and Health Impact Assessment, these will be reviewed and integrated into the DEA where appropriate. The DEA will discuss public health and appropriate mitigation measures, if any are needed.

Belt Collins Hawaii LLC | 2153 North King Street, Suite 200 | Honolulu, HI 96819-4554 USA Tel: 808.521.536 | Fax: 808.538.7819 | www.beltcollins.com | honolulu@bchdesign.com Belt Collins Hawaii is an Equal Opportunity Employer

Ms. Laura Leialoha Phillips McIntyre March 11, 2015/15P-010 Page 2

If you have any questions, please feel free to call me at 521-5361, ext. 268, or you can email me at jkirkpatrick@bchdesign.com.

Very truly yours,

BELT COLLINS HAWAII LLC

John T. Kirkpatrick, Ph.D., LEED AP Senior Socio-Economic Analyst

JTK:hp

cc: Mr. Gordon W. Chong, Department of Agriculture

Appendix D D-8

NEIL ABERCROMBIE GOVERNOR OF HAWAI'I





#### STATE OF HAWAI'I DEPARTMENT OF LAND AND NATURAL RESOURCES

OFFICE OF CONSERVATION AND COASTAL LANDS
POST OFFICE BOX 621
HONOLULU, HAWAI'1 96809

CHAIRPERSON BOARD OF LAND AND NATURAL RESGURCES

N ON WATER RESOURCE MANAGE

WILLIAM M. TAM DEPUTY DIRECTOR - WATER

AQUATIC RESOURCES
BOATING AND OCEAN RECREATION
BUREAU OF CONVEYANCES
MMISSION ON WATER RESOURCE MANAGEMEN
CONSERVATION AND COASTAL LANDS
UNSERVATION AND RESOURCES EMPOREMENT

PROBEERING
FORESTRY AND WILDLIFE
HISTORIC PRESERVATION
CAHO-OLAWE ISLAND RESERVE COMMISSION
LAND

REF:OCCL:LY

Correspondence: OA 14-211

MAY 3 0 2014

Ms. Joanne E. Hiramatsu, Director of Planning Belt Collins Hawaii LLC 2153 North King Street, Suite 200 Honolulu, HI 96819-4554

SUBJECT:

Environmental Assessment Early Consultation Main Line Extension, Waimānalo Irrigation System

Koʻolaupoko, Oʻahu, Hawaiʻi

Tax Map Kevs (TMKs): (1) 4-1-8: 080 and (1) 4-1-026:004

Dear Ms. Hiramatsu:

The Office of Conservation and Coastal Lands (OCCL) is in receipt of your inquiry regarding the subject matter. According to your information, the Department of Agriculture (DOA) is proposing to extend the main irrigation line of the Waimānalo Irrigation System. The project involves the installation of approximately 1,800 square feet of irrigation pipe to upgrade a section of the distribution system.

The OCCL notes that the subject parcels appear to lie outside of the Conservation District and is, therefore, not in our jurisdiction.

Should you have any questions regarding this correspondence, contact Lauren Yasaka of our Office at (808) 587-0386.

Sincerely

Samuel J. Lemmo, Administrator
Office of Conservation and Coastal Lands

: ODLO

City & County of Honolulu, DPP



Mr. Samuel J. Lemmo, Administrator Office of Conservation and Coastal Land Department of Land and Natural Resources State of Hawaii P.O. Box 621 Honolulu, HI 96809

Dear Mr. Lemmo:

Response to Comments Environmental Assessment Early Consultation Main Line Extension, Waimānalo Irrigation System Tax Map Key: 4-1-008:080, 4-1-026:004 Koʻolaupoko District, Oʻahu, Hawaiʻi

Thank you for your May 30, 2014 comments on the Environmental Assessment early consultation for the proposed Waimānalo Irrigation System Main Line Extension. Your response indicates that the project area lies outside of the State Conservation District and is therefore not in your jurisdiction.

If you have any questions, please feel free to call me at 521-5361, ext. 268, or you can email me at jkirkpatrick@bchdesign.com.

Very truly yours,

BELT COLLINS HAWAII LLC

John T. Kirkpatrick, Ph.D., LEED AP Senior Socio-Economic Analyst

JTK:hp

: Mr. Gordon W. Chong, Department of Agriculture

Belt Collins Hawaii LLC | 2153 North King Street, Suite 200 | Honolulu, HI 968 | 9-4554 USA Tel: 808.538.7819 | www.beltcollins.com | honolulu@bchdesign.com Belt Collins Hawaii s an Equal Opportunity Employer

Appendix D D-9

PHONE (808) 594-1888



## RECEIVED FAX (808) 594-1865

2014 AUG 1 1 PM 12: 00

## STATE OF HAWAI'I BELT COLLINS HAWAII OFFICE OF HAWAIIAN AFFAIRS

737 IWILEI ROAD, SUITE 200 HONOLULU, HAWAI'I 96817

HRD 14-7078 B

July 31, 2014

Joanne E. Hiramatsu Director of Planning Belt Collins Hawaii LLC 2153 N. King St., Suite 200 Honolulu, HI 96819

Re: Environmental Assessment Early Consultation Main Line Extension, Waimānalo Irrigation System Tax Map Key: (4) 1-008-080, (4) 1-026:004 Koʻolaupoko District, Oʻahu, Hawaiʻi

Dear Mrs. Hiramatsu:

The Office of Hawaiian Affairs (OHA) is in receipt of your May 27, 2014 letter informing OHA that the Department of Agriculture wishes to extend the main irrigation line of the Waimānalo Irrigation System and reduce the water loss currently experienced by the system.

OHA does not have any preliminary comments as to the Environmental Assessment (EA) preparation. We look forward to participating in the consultation process for the Cultural Impact Assessment and the Archeological Inventory Survey, as well as an opportunity to review the completed draft EA.

As always, we request assurances that should iwi kūpuna or Native Hawaiian cultural deposits be identified during any other ground altering activities, all work will immediately cease and the appropriate agencies, including OHA, will be contacted pursuant to applicable law.

Should you have any questions, please contact Jeannin Jeremiah at 594-1790 or by email at jeanninj@oha.org.

'O wan iho nō

Kamana opono M. Crabbe, Ph.D. Ka Pouhana, Chief Executive Officer

KMC:jj



Dr. Kamana'opono M. Crabbe, Ph.D. Ka Pouhana, Chief Executive Officer Office of Hawaiian Affairs State of Hawai'i 737 Iwilei Road, Suite 200 Honolulu, HI 96817

Dear Dr. Crabbe:

Response to Comments Environmental Assessment Early Consultation Main Line Extension, Waimānalo Irrigation System Tax Map Key: 4-1-008:080, 4-1-026:004 Koʻolaupoko District, Oʻahu, Hawaiʻi

Thank you for your June 26, 2014 comments on the Environmental Assessment early consultation for the proposed Waimānalo Irrigation System Main Line Extension. Your response indicates that you have no comments at this time.

You request assurances that, should iwi kūpuna or Native Hawaiian cultural deposits be identified in the course of ground-altering activities, work will cease and the appropriate agencies will be contacted pursuant to applicable law. The Department of Agriculture will follow the applicable law.

If you have any questions, please feel free to call me at 521-5361, ext. 268, or you can email me at jkirkpatrick@bchdesign.com.

Very truly yours,

BELT COLLINS HAWAII LLC

John T. Kirkpatrick, Ph.D., LEED AP Sen or Socio-Economic Analyst

JTK:hp

c: Mr. Gordon W. Chong, Department of Agriculture

Belt Collins Hawaii LLC | 2153 North King Street, Suite 200 | Honolulu, HI 968 | 9-4554 USA Tel: 808.538.7819 | www.beltcollins.com | honolulu@bchdesign.com Belt Collins Hawaii s an Equal Operuraity Employer

Appendix D D-10



RECEIVED

NEIL ABERCROMBIE

LEO R. ASUNCION ACTING DIRECTOR OFFICE OF PLANNING

5Telephone: Fax:

(808) 587-2846 (808) 587-2824 http://planning.hawaii.gov/

Ref. No. P-14429

June 24, 2014

Ms. Joanne E. Hiramatsu Belt Collins Hawaii, LLC 2153 North King Street, Suite 200 Honolulu, Hawaii 96819-4554

Dear Ms. Hiramatsu:

Subject: Environmental Assessment Early Consultation Main Line Extension,

Waimanalo Irrigation System; TMK: (1) 4-1-008:080, (1) 4-1-026:004,

Koolaupoko District, Oahu, Hawaii

Thank you for the opportunity to provide comments on the proposed extension of the main irrigation line at the Waimanalo Irrigation System. We have reviewed the documents submitted by letter dated May 27, 2014, and have the following comments to offer:

- 1. OP is the lead agency for the Hawaii Coastal Zone Management (CZM) Program. The coastal zone management area is defined as "all lands of the State and the area extending seaward from the shoreline to the limit of the State's police power and management authority, including the U.S. territorial sea" see HRS § 205A-1 (definition of "coastal zone management area"). The Draft EA should include a discussion of the proposed project's ability to meet all of the objectives and policies set forth in HRS § 205A-2. These objectives and policies include: recreational resources, historic resources, scenic and open space resources, coastal ecosystems, economic uses, coastal hazards, managing development, public participation, and marine resources. The Draft EA should include the Coastal Zone Management Act, HRS Chapter 205A, in a list of "relationships to land use plans, policies, and controls."
- In the Draft EA, please provide a list of any federal, state, or county permits required for this project. A listing of required permits will allow OP to better evaluate this project and determine such things as whether a Coastal Zone Management Federal Consistency evaluation is necessary.
- 3. Because of the frequent rainy weather patterns for Windward, Oahu, and the close proximity of the project site to Waimanalo Bay, this project may have nonpoint pollution implications on coastal waters. Any trenching work or ground disturbance due to the extension or improvement to the irrigation line and/or grading and clearing

Ms. Joanne E. Hiramatsu June 24, 2014 Page 2

work for may result in erosion and sediment loss and have a negative environmental impact. Please review the <u>Hawaii Watershed Guidance</u>, which provides a summary and links to management measures that may be implemented to minimize coastal nonpoint pollution impact. Specifically, please examine page 122 (Site Development Management Measure for urban runoff). The Watershed Guidance can be viewed or downloaded from the Office of Planning website at <a href="http://files.hawaii.gov/dbedt/op/czm/initiative/nonpoint/HI Watershed Guidance Final.pdf">http://files.hawaii.gov/dbedt/op/czm/initiative/nonpoint/HI Watershed Guidance Final.pdf</a>

If you have any questions regarding this comment letter, please contact Josh Hekekia of our Hawaii CZM Program at 587-2845.

Sincerely.

Leo R. Asuncion Acting Director

Appendix D D-11



April 7, 2015 2013.70.0100/15P-014

Mr. Leo R. Asuncion, Acting Director Office of Planning State of Hawaii P.O. Box 2359 Honolulu, HI 96813

Dear Mr. Asuncion:

Response to Comments Environmental Assessment Early Consultation Main Line Extension, Waimānalo Irrigation System Tax Map Key: 4-1-008:080, 4-1-026:004 Koʻolaupoko District, Oʻahu, Hawaiʻi

Thank you for your June 24, 2014 comments on the Environmental Assessment early consultation for the proposed Waimānalo Irrigation System Main Line Extension. Your comments will be included in the Draft Environmental Assessment (DEA) for the project, to be published in the Office of Environmental and Quality Control, *The Environmental Notice*.

The Hawaii Coastal Zone Management Program and the project's ability to meet the objectives and policies as set forth by Hawaii Revised Statues Chapter 205A will be discussed in the DEA

With regard to any required federal, state, and county permits, a list of the required permits and approvals will be included in the DEA.

The Hawaii Watershed Guidance will be reviewed and integrated into the DEA where appropriate. The DEA will discuss hydrology, geology, and appropriate mitigation measures, if any are needed.

Belt Collins Hawaii LLC | 2153 North King Street, Suite 200 | Honolulu, HI 96819-4554 USA Tel: 808.521.5361 | Fax: 808.538.7819 | www.beltcollins.com | honolulu@bchdesign.com

Belt Collins Hawaii is an Equal Opportunity Employer

Mr. Leo Asuncion March 11, 2015 / 15P-014 Page 2

If you have any questions, please feel free to call me at 521-5361, ext. 268, or you can email me at jkirkpatrick@bchdesign.com.

Very truly yours,

BELT COLLINS HAWAII LLC

John T. Kirkpatrick, Ph.D., LEED AP Sen or Socio-Economic Analyst

JTK:hp

Mr. Gordon W. Chong, Department of Agriculture

#### Joanne Hiramatsu

Lim, Thomas [LimT@ctahr.hawaii.edu] Monday, June 23, 2014 11:31 AM From: Sent:

To: Joanne Hiramatsu

ADSC; Corrales, R; Lynn Nakamasu; Gallo, Maria; Gordon.W.Chong@hawaii.gov; Cc:

Barry.W.Cheung@hawaii.gov; Grace, K; Evensen, Carl; Kinoshita, Charles; Lepczyk, Christopher

FW: belt collins letter March 27, 2014 - EA Waimanalo (MDG) site - Irrigation water line Subject:

extension Attachments: [Untitled].pdf

Joanne, Planner, Belt Collins

E.A. Waimanalo – DOA Irrigation system - water line extension TMK: (4)1-008-080 (MGD site)

Please note the subject parcel is still pending formal transfer to the university (UH/CTAHR) as the former Meadow Gold Dairy parcel as a long term lease agreement with DLNR. CTAHR has interest to add land to its existing Waimanalo experiment research station TMK: (4)-001-026:01, 02, 21.

Official response: CTAHR has no comments to the early consultation of the Environmental Assessment (E.A.) at this time.

Mahalo Nui Loa!

Thomas Lim Director Planning & Management Systems College of Tropical Agriculture and Human Resources University of Hawaii at Manoa 3050 Maile Way Gilmore 214B Honolulu, HI 96822 808-956-7429 808-956-9105 (fax) limt@ctahr.hawaii.edu

From: Gilmore 214 Scanner [mailto:no-reply-214@ctahr.hawaii.edu]

**Sent:** Monday, June 23, 2014 11:02 AM

To: Lim, Thomas Subject: belt collins



Mr. Thomas Lim, Director Director of Planning and Management Systems College of Tropical Agriculture and Human Resources University of Hawaii at Mānoa 3050 Maile Way, Gilmore 214B Honolulu, HI 96822

Dear Mr. Lim:

Response to Comments Environmental Assessment Early Consultation Main Line Extension, Waimānalo Irrigation System Tax Map Key: 4-1-008:080, 4-1-026:004 Koʻolaupoko District, Oʻahu, Hawaiʻi

Thank you for your June 23, 2014 comments on the Environmental Assessment early consultation for the proposed Waimānalo Irrigation System Main Line Extension. Your comment letter will be included in the Draft Environmental Assessment for the project, to be published in the Office of Environmental and Quality Control, *The Environmental Notice*.

Thank you for the details on the planned transfer of Tax Map Key: 4-1-008-080 to College of Tropical Agriculture and Human Resources from the former Meadow Gold Dairy. Your response also indicates that CTAHR is interested in additional parcels in the vicinity of the project area. Please contact the appropriate person at the State Department of Agriculture, Department of Land and Natural Resources, or Department of Hawaiian Home Lands to initiate these discussions.

We appreciate your comments. If you have any questions, please feel free to call me at 521-5361, ext. 268, or you can email me at <a href="mailto:ikikhedesign.com">ikikhedesign.com</a>.

Very truly yours,

BELT COLLINS HAWAII LLC

John T. Kirkpatrick, Ph.D., LEED AP Senior Socio-Economic Analyst

JTK:ajk

cc: Mr. Gordon W. Chong, Department of Agriculture

Belt Collins Hawaii Lt.C | 2153 North King Street, Suite 200 | Honolulu, HI 968 | 9-4554 USA Tel: 808.538.7819 | www.beltcollins.com | honolulu@bchdesign.com Belt Collins Hawaii is an Equal Opportunity Employer

Appendix D D-13

#### **BOARD OF WATER SUPPLY**

CITY AND COUNTY OF HONOLULU 630 SOUTH BERETANIA STREET HONOLULU, HI 96843



KIRK CALDWELL, MAYOR

DUANE R. MIYASHIRO, Chair MAHEALANI CYPHER, Vice Chair THERESIA C. McMURDO ADAM C. WONG DAVID C. HULIHEE

ROSS S. SASAMURA, Ex-Officio FORD N. FUCHIGAMI, Ex-Officio

ERNEST Y. W. LAU, P.E. Manager and Chief Engineer

ELLEN E. KITAMURA, P.E. Deputy Manager and Chief Engineer

Ms. Joanne E. Hiramatsu, Director of Planning Belt Collins Hawaii LLC 2153 North King Street, Suite 200 Honolulu, Hawaii 96819-4554

Dear Ms. Hiramatsu:

Subject: Your Letter Dated May 27, 2014 Requesting Comments on the Environmental Assessment Early Consultation for the Main Line Extension, Waimanalo

Irrigation System - Tax Map Key: 4-1-008:080, 4-1-026:004

Thank you for the opportunity to comment on the proposed irrigation main extension project.

The construction drawings should be submitted for our review.

The construction schedule should be coordinated to minimize impact to the water system.

If you have any questions, please contact Robert Chun, Project Review Branch of our Water Resources Division at 748-5443.

Very truly yours.

Manager and Chief Engineer

Water for Life . . . Ka Wai Ola



Mr. Ernest Y. W. Lau, P.E. Manager and Chief Engineer Board of Water Supply City and County of Honolulu 630 South Beretania Street Honolulu, HI 96843

Dear Mr. Lau:

Response to Comments Environmental Assessment Early Consultation Main Line Extension, Waimānalo Irrigation System Tax Map Key: 4-1-008:080, 4-1-026:004 Koʻolaupoko District, Oʻahu, Hawaiʻi

Thank you for your June 19, 2014 comments on the Environmental Assessment early consultation for the proposed Waimānalo Irrigation System Main Line Extension. Your comment letter will be included in the Draft Environmental Assessment for the project, to be published in the Office of Environmental and Quality Control, *The Environmental Notice*.

Regarding your request to submit construction drawings of the proposed project for your review, we will submit construction drawings for your review prior to construction.

We will coordinate the construction schedule with you to minimize any impacts to the water system.

We appreciate your comments. If you have any questions, please feel free to call me at 521-5361, ext. 268, or you can email me at <a href="mailto:jkirkpatrick@bchdesign.com">jkirkpatrick@bchdesign.com</a>.

Very truly yours,

BELT COLLINS HAWAII LLC

John T. Kirkpatrick, Ph.D., LEED AF Senior Socio-Economic Analyst

JTK:ajk

c: Mr. Gordon W. Chong, Department of Agriculture

Belt Collins Hawaii LLC | 2153 North King Street, Suite 200 | Honolulu, HI 968 | 9-4554 USA Tel: 808.538.7819 | www.beltcollins.com | honolulu@bchdesign.com Belt Collins Hawaii s an Equal Operuraity Employer

Appendix D D-14

## DEPARTMENT OF DESIGN AND CONSTRUCTION CITY AND COUNTY OF HONOLULU

850 SOUTH KING STREET, 11<sup>™</sup> FLOOR HONOLULU, HAWAII 96813 Phone: (808) 768-8480 • Fax: (808) 768-4567 Web site: <u>www.honolulu.gov</u> KECEIVED

2019 JUN 1 | PM 12: 4 |

BELMARK YONAMINESP.ETAWATI

GERALD HAMADA, P.E. ACTING DEPUTY DIRECTOR

KIRK CALDWELL

June 10, 2014

Belt Collins Hawaii LLC 2153 North King Street, Suite 200 Honolulu. Hawaii 96819-4554

Attn: Joanne Hiramatsu

Dear Ms. Hiramatsu:

Subject: Environmental Assessment Early Consultation Main Line Extension,

Waimanalo Irrigation System Tax Map Key: (4) 1-008-080, (4) 1-026:004

Koolaupoko District, Oahu, Hawaii

The Department of Design and Construction does not have comments to offer on the environmental assessment early consultation.

Thank you for the opportunity to review and comment. Should there be any questions, please contact me at 768-8480.

Sincerely

Mark Yonamine, P.I Acting Director

CTT: cf (564504)



Mr. Mark Yonamine, Director Department of Design and Construction City and County of Honolulu 650 South King Street, 11th Floor Honolulu, HI 96813

Dear Mr. Yonamine:

Response to Comments **Environmental Assessment Early Consultation** Main Line Extension, Waimānalo Irrigation System Tax Map Key: 4-1-008:080, 4-1-026:004 Koʻolaupoko District, Oʻahu, Hawaiʻi

Thank you for your June 10, 2014 comments on the Environmental Assessment early consultation for the proposed Waimānalo Irrigation System Main Line Extension. Your response indicates that you have no comments at this time.

We appreciate your comments. If you have any questions, please feel free to call me at 521-5361, ext. 268, or you can email me at ikirkpatrick@bchdesign.com.

Very truly yours,

BELT COLLINS HAWAII LLC

John T. Kirkpatrick, Ph.D., LEED AP Seniar Socio-Economic Analyst

JTK:hp

cc: Mr. Gordon W. Chong, Department of Agriculture

Belt Collins Hawaii LLC | 2153 North King Street, Suite 200 | Honolulu, HI 96819-4554 USA Tel: 808.521.5361 | Fax: 808.538.7819 | www.beltcollins.com | honolulu@bchdesign.com Belt Collins Hawaii is an Equal Opportunity Employer

Appendix D D-15

#### DEPARTMENT OF PLANNING AND PERMITTING

# CITY AND COUNTY OF HONOLULU RECEIVED

650 SOUTH KING STREET, 7<sup>TM</sup> FLOOR • HONOLULU, HAWAII 96813
PHONE: (808) 768-8000 • FAX: (808) 768-8041

DEPT. WEB SITE: <u>www.honoluludpp.org</u> • CITY WEB SITE: <u>www.honolulu.go</u>/

2014 JUL - 7 PM 3: 44

KIRK CALDWELL



BELT COLEDRACIONAL FAICH

ARTHUR D. CHALLACOMBE DEPUTY DIRECTOR

2014/ELOG-962 (mh)

June 27, 2014

Ms. Joanne E. Hiramatsu Director of Planning Belt Collins Hawaii LLC 2153 North King Street, Suite 200 Honolulu, Hawaii 96819-4554

Dear Ms. Hiramatsu:

This is in response to your letter of May 27, 2014, regarding an Environmental Assessment Early Consultation for the proposed Main Line Extension of the Waimanalo Irrigation System. We offer the following comments:

- The Draft Environmental Assessment (DEA) should include a discussion of how the proposed project is consistent with Objective B Policy 2 of Section V Transportation and Utilities in the City and County of Honolulu's General Plan to develop and maintain an adequate supply of water for agricultural needs.
- New or maintenance of agricultural infrastructure is supported under the current Koolau Poko Sustainable Communities Plan.
- The proposed Main Line Extension is under the category of Utility Installations, Type A, which is a permitted use within the AG-1 Restricted Agricultural District.
- The DEA should include a site plan (drawn to scale) showing the property lines, and identifying the existing and proposed structures. The site plan should also identify the required yard setbacks, easements, landscaping, and site access.
- Provide information on the Flood Insurance Rate Map (FIRM) flood districts and base flood elevations. On a map of the site, show the floodway boundaries and actual heights above mean sea level.
- Provide information on grading, describing the area and volume of excavation or

Ms. Joanne E. Hiramatsu June 27, 2014 Page 2

- 7. The DEA should include a complete listing of required permits and approvals.
- 8. Please show the entire Waimānalo Irrigation-System, its source, and service area.

Should you have any questions, please call Matt Higashida of our staff at 768-8045.

Very truly yours,

George I. Ata, FAICP

Director

GIA:bkg

Appendix D D-16



April 7, 2015 2013.70.0100/15P-011

Mr. George I. Atta, Director Department of Planning and Permitting City and County of Honolulu 650 South King Street, 7th Floor Honolulu, HI 96813

Dear Mr. Atta:

Response to Comments Environmental Assessment Early Consultation Main Line Extension, Waimānalo Irrigation System Tax Map Key: 4-1-008:080, 4-1-026:004 Koʻolaupoko District, Oʻahu, Hawaiʻi

Thank you for your June 27, 2014 comments on the Environmental Assessment early consultation for the proposed Waimānalo Irrigation System Main Line Extension. Your response indicates a range of comments. Your comment letter will be included in the Draft Environmental Assessment (DEA) for the project, to be published in the Office of Environmental and Quality Control, *The Environmental Notice*.

Thank you for the confirmation that the project is categorized as a Utility Installation Type A, which is a permitted use in the AG-1 Restricted Agricultural District.

The City and County of Honolulu's General Plan and the Koʻolau Poko Sustainable Communities Plan will be addressed in the DEA to include consistency with both plans.

With regard to the site plans, the DEA will include a detailed site plan with property lines, existing and proposed structures, setbacks, easements, and site access, as appropriate.

Flood hazards will be described in the DEA and will include information on the Flood Insurance Rate Map.

The DEA will provide an account of grading necessary for the proposed action and the project will get a grading permit prior to construction.

Required permits and approvals will be included in the DEA.

Regarding the Waimānalo Irrigation system, the DEA will describe and include a map for the existing system.

Belt Collins Hawaii LLC | 2153 North King Street, Suite 200 | Honolulu, HI 96819-4554 USA Tel: 808.521.5361 | Fax: 808.538.7819 | www.beltcollins.com | honolulu@bchdesign.com

Belt Collins Hawaii is an Equal Opportunity Employer

Mr. George Atta March 11, 2015 / 15P-011 Page 2

If you have any questions, please feel free to call me at 521-5361, ext. 268, or you can email me at jkirkpatrick@bchdesign.com.

Very truly yours,

BELT COLLINS HAWAII LLC

John T. Kirkpatrick, Ph.D., LEED AP Seniar Socio-Economic Analyst

JTK:hp

cc: Mr. Gordon W. Chong, Department of Agriculture

Appendix D D-17

#### DEPARTMENT OF PARKS & RECREATION

### CITY AND COUNTY OF HONOLULU CELVED

1000 Uluohia Street, Sulte 309, Kapolei, Hawaii 96707 Phone: (808) 768-3003 • Fax: (808) 768-3053 Website: www.honolulu.gov

KIRK CALDWELL MAYOR



LT COLLING HAMA!
MICHELE K. NEKOT

JEANNE C. ISHIKAWA DEPUTY DIRECTOR

June 16, 2014

Ms. Joanne E. Hiramatsu Director of Planning Belt Collins Hawaii LLC 2153 North King Street, Suite 200 Honolulu, Hawaii 96819-4554

Dear Ms. Hiramatsu:

MKN:jr (564591)

SUBJECT:

Environmental Assessment Early Consultation Main Line Extension, Waimanalo Irrigation System Tax Map Kay: (4) 1-008-080, (4) 1-026:004

Koolaupoko District, Oahu, Hawaii

Thank you for the opportunity to review and comment at the early consultation stage of the Environmental Assessment to extend the main irrigation line of the Waimanalo Irrigation System.

The Department of Parks and Recreation has no comment. As the proposed project will have no impact on any program or facility of the Department, you may remove us as a consulted party to the balance of the EIS process.

Should you have any questions, please contact Mr. John Reid, Planner at 768-3017.

Sincerely

Michele K. Nekota Director

Direc



Ms. Michele K. Nekota, Director Department of Parks and Recreation City and County of Honolulu 1000 Uluohia Street, Suite 309 Kapolei, HI 96707

Dear Ms. Nekota:

Response to Comments Environmental Assessment Early Consultation Main Line Extension, Waimānalo Irrigation System Tax Map Key: 4-1-008:080, 4-1-026:004 Koʻolaupoko District, Oʻahu, Hawaiʻi

Thank you for your June 16, 2014 comments on the Environmental Assessment (EA) early consultation for the proposed Waimānalo Irrigation System Main Line Extension. Your response indicates that you have no comment and that the proposed action will not impact any Department of Parks and Recreation facilities or programs. Per your request, we will remove you from future EA consultation for this project.

If you have any questions, please feel free to call me at 521-5361, ext. 268, or you can email me at jkirkpatrick@bchdesign.com.

Very truly yours,

BELT COLLINS HAWAII LLC

John T. Kirkpatrick, Ph.D., LEED AP Senior Socio-Economic Analyst

JTK:hp

cc: Mr. Gordon W. Chong, Department of Agriculture

Belt Collins Hawaii LLC | 2153 North King Street, Suite 200 | Honolulu, HI 968 | 9-4554 USA Tel: 808.538.7819 | www.beltcollins.com | honolulu@bchdesign.com Belt Collins Hawaii is an Equal Operunity Employer

Appendix D D-18

## DEPARTMENT OF TRANSPORTATION SERVICES CITY AND COUNTY OF HONOLULU

650 SOUTH KING STREET, 3RD FLOOR VED HONOLULU, HAWAII 96813
Phone: (808) 768-8305 • Fax: (808) 768-4730 • Internet: www.honolulu.gov

KIRK CALDWELL MAYOR



MICHAEL D. FORMBY DIRECTOR

MARK N. GARRITY, AICP DEPUTY DIRECTOR

TP5/14-564582R

June 26, 2014

Ms. Joanne E. Hiramatsu Director of Planning Belt Collins Hawaii LLC 2153 North King Street, Suite 200 Honolulu. Hawaii 96819-4554

Dear Ms. Hiramatsu:

SUBJECT: Pre-Consultation for Draft Environmental Assessment (DEA) Main Line Extension-Waimanalo Irrigation System; Tax Map Key: (4) 1-008-080, (4) 1-026:004; Koolaupoko, Oahu, Hawaii

In response to your letter dated May 27, 2014, we have no comments to offer at this time, but we reserve further comment pending the submission of the DEA.

Thank you for the opportunity to review this matter. Should you have any further questions, please contact Michael Murphy of my staff at 768-8359.

Very truly yours,

Michael D. Formb

Director

cc: Mr. Gordon W. Chong

State of Hawaii, Department of Agriculture



Mr. Michael D. Formby, Director Department of Transportation Services City and County of Honolulu 650 South King Street, 3rd Floor Honolulu, HI 96813

Dear Mr. Formby:

Response to Comments Environmental Assessment Early Consultation Main Line Extension, Waimānalo Irrigation System Tax Map Key: 4-1-008:080, 4-1-026:004 Koʻolaupoko District, Oʻahu, Hawaiʻi

Thank you for your June 26, 2014 comments on the Environmental Assessment early consultation for the proposed Waimānalo Irrigation System Main Line Extension. Your response indicates that you have no comments at this time.

If you have any questions, please feel free to call me at 521-5361, ext. 268, or you can email me at jkirkpatrick@bchdesign.com.

Very truly yours,

BELT COLLINS HAWAII LLC

John T. Kirkpatrick, Ph.D., LEED AP Senior Socio-Economic Analyst

JTK:hp

cc: Mr. Gordon W. Chong, Department of Agriculture

Belt: Collins Hawaii LLC | 2153 North King Street, Suite 200 | Honolulu, HI 96819-4554 USA Tel: 808.521.5361 | Fax: 808.538.7819 | www.beltcollins.com | honolulu@bchdesign.com

# Appendix E

**Wetland Determination Correspondence** 

Attachment A

Wetland Data Determination Forms

Appendix E E-1

Project/Site: Waimanalo Irrigation Line	City: Waimanalo			Sampling Date: Nov 24, 2014 Time: 1015		
Applicant/Owner: Hawaii Department of Agriculture				Island: Oahu Sampling Point: SP-1		
Investigator(s): Susan Burr, Daniel Mench	Otato	1011./00111111		TMK/Parcel: 4-1-026:004		
Landform (hillslope, coastal plain, etc.): Coastal plain			l and ro	lief (concave, convex, none): None		
Lat: 21 deg 19 min 46.32276 sec N Long: 1						
Soil Map Unit Name: Pohakupu silty clay loam, 8 to 1						
Are climactic/hydrologic conditions on the site typical						
, , ,		•		Normal Circumstances" present? Yes_ ✓ No		
Are Vegetation No , Soil No , or Hydrolog						
SUMMARY OF FINDINGS—Attach a site map						
Hydrophytic Vegetation Present? Yes_ V _ No		<u> </u>		- u.a		
Hydric Soil Present? Yes No			s the Sampled	Area		
Wetland Hydrology Present? Yes No			vithin a Wetland			
Remarks: PUBHx=permanently flooded, excavated palustrine wetlan	nd with an unco					
USGS image viewed on Google earth shows two ponds e and surrounding berms do not exist today.	xisted in the vici	nity on 3/19/2001	, but by 8/30/2004, th	e ponds were filled and surrounding land was graded. The former depressions		
VEGETATION—Use scientific names of plan	ts.					
Tree Stratum (Plot size: 15 m radius)	Absolute % Cover	Dominant Species?	Indicator Status	Dominance Test worksheet:		
1 None	70 COVEL	Species:	Status	Number of Deminant Chasins		
2				Number of Dominant Species That Are OBL, FACW, or FAC: 1 (A)		
3		-		Total Number of Dominant		
4				Species Across All Strata: 1 (B)		
5				Percent of Dominant Species		
	0	=Total Cover		That Are OBL, FACW, or FAC: 100 (A/B)		
Sapling/Shrub Stratum (Plot size: 15 m radius )				Prevalence Index worksheet:		
1. None (see herb stratum)				Total % Cover of: Multiply by:		
2.				OBL species x1=		
3.				FACW species x2=		
4				FAC species x3=		
5				FACU species x4=		
	0	=Total Cover		UPL species x5=		
Herb Stratum (Plot size: 5 m radius				Column Totals:(A)(B)		
1. Megathyrsus maximus	88	Yes	FAC			
2. Ipomoea triloba	2	No	FAC	Prevalence Index = B/A=		
3. Desmanthus pernambucanus	5	No	FACU	Hydrophytic Vegetation Indicators:		
4. Ipomoea obscura	5	No	FAC	1 - Rapid Test for Hydrophytic Vegetation		
5. Leucaena leucocephala (shrub)	2	No	UPL	_ 2 - Dominance Test is >50%		
6				3 - Prevalence Index is <3.01		
7				Problematic Hydrophytic Vegetation (Explain in		
8				Remarks or in the delineation report)		
	102	_=Total Cov	er	<sup>1</sup> Indicators of hydric soil and wetland hydrology must be		
Woody Vine Stratum (Plot size: 5 m radius )				present, unless disturbed or problematic.		
1. None				Hydrophytic Vegetation		
2				Present? Yes V No No		
	0	=Total Cover				
Remarks Leucaena leucocephala trees are located up	slope of SP	1.				

Profile Description: (Describe to the depth needed to document the indicator or co	onfirm the absence of indicators.)
Depth Matrix Redox Features	
(inches) Color (moist) % Color (moist) % Type 1	
0-7 2.5YR 4/4 78 10R 4/8 5 C D	M clay prominent redox features  M prominent redox features
Gley 1 4/1 3 D	M prominent redox features  M prominent redox features
10YR 5/8 3 C	M prominent redox features
7 - 17 Gley 1 4/1 95 10YR 5/8 3 C	M stony clay prominent redox features
	<u>M</u>
<sup>1</sup> Type: C=Concentration, D=Depletion, RM=Reduced Matrix, MS=Masked Sand Grains	<sup>2</sup> Location: PL=Pore Lining, M=Matrix
Hydric Soil Indicators:	Indicators for Problematic Hydric Soils <sup>3</sup> :
Histisols (A1) Sandy Redox (S5) Histic Epipedon (A2) Dark-Surface (S7) Black Histic (A3) Loamy Gleyed Matrix (F2) Hydrogen Sulfide (A4)	Stratified Layers (A5) Sandy Mucky Mineral (S1) Red Parent Material (TF2) Very Shallow Dark Surface (TF12) Other (Explain in Remarks)  3Indicators of hydrophytic vegetation and wetland hydrology must be present, unless disturbed or problematic.
Depth (inches):	Hydric Soil Present: Yes ✓ No No
Remarks:	<u>I</u>
HYDROLOGY	
Wetland Hydrology Indicators: (Explain observations in Remarks, if needed.)  Primary Indicators (minimum of one required: check all that apply)  Surface Water (A1)	Salt Deposits (C5) Stunted or Stressed Plants (D1) Geomorphic Position (D2)
Surface Water Present? Yes No Depth (inches):	
Water Table Present? Yes ☐ No ✓ Depth (inches): >17	
Saturation Present? Yes No V Depth (inches): >17 No IV Depth (inches):	Wetland Hydrology Present? Yes No ✓
Describe Recorded Data (stream gauge, monitoring well, aerial photos, previous inspec	tions), if available:
Damanta	
Remarks:	
Negative alpha, alpha dipyridyl reaction throughout soil pro than 15 min after hole was dug.	file. Field observations were made more

Project/Site: Waimanalo Irrigation Line		City: Waima	analo	Sampling Date: Nov 24, 2014 Time: 1115		
Applicant/Owner: Hawaii Department of Agriculture		Terr./Comm.:		Island: Oahu Sampling Point: SP-2		
Investigator(s): Susan Burr, Daniel Mench	State/	Terr./Comm.:		Sampling Point: 01-22 TMK/Parcel: 4-1-026:004		
5 ( <i>/</i>						
Landform (hillslope, coastal plain, etc.): Coastal plain				elief (concave, convex, none): None		
Lat: 21 deg 19 min 44.917195 sec N Long: 1				Datum: WGS 1984 Slope (%): 0		
Soil Map Unit Name: Pohakupu silty clay loam, 8 to 1						
Are climactic/hydrologic conditions on the site typical		•		No(If no, explain in Remarks)		
Are Vegetation NO , Soil NO , or Hydrology NO significantly disturbed? Are "Normal Circumstances" present? Yes ✓ No						
SUMMARY OF FINDINGS—Attach a site map		sampling p	point location	is transects, important features, etc.		
Hydrophytic Vegetation Present? Yes_ ✔ _ No						
Hydric Soil Present? Yes_ No	/-		s the Sampled			
Wetland Hydrology Present? Yes_ No	<b>v</b>		vithin a Wetlan	d? Yes No_ <b>IV</b>		
Remarks: PUBHx=permanently flooded, excavated palustrine wetlan USGS image viewed on Google earth shows two ponds e and berms do not exist today.	nd with an unco xisted in the vic	nsolidated bottom inity on 3/19/2001	, but by 8/30/2004, th	ne ponds were filled and surrounding land was graded. The former depressions		
VEGETATION—Use scientific names of plan	ts.					
Tree Stratum (Plot size: 15 m radius )	Absolute % Cover	Dominant Species?	Indicator Status	Dominance Test worksheet:		
None	70 COVEL	<u>opedies:</u>	Status	Number of Dominant Species		
2				That Are OBL, FACW, or FAC:(A)		
3.				Total Number of Dominant		
4.				Species Across All Strata:(B)		
5				Percent of Dominant Species		
	0	=Total Cover		That Are OBL, FACW, or FAC:(A/B)		
Sapling/Shrub Stratum (Plot size: 15 m radius )				Prevalence Index worksheet:		
1. None				Total % Cover of: Multiply by:		
2				OBL species x1=		
3				FACW species x2=		
4				FAC species x3=		
5	0	·		FACU species x4=		
5 m radius	<u> </u>	=Total Cover	,	UPL species x5=		
Herb Stratum (Plot size: 5 m radius  1 Megathyrsus maximus	5	No	FAC	Column Totals:(A)(B)		
2. Urochloa mutica	95	Yes	FACW	Prevalence Index = B/A=		
3.				Hydrophytic Vegetation Indicators:		
4				1 - Rapid Test for Hydrophytic Vegetation		
5				2 - Dominance Test is >50%		
6				3 - Prevalence Index is <3.01		
7				Problematic Hydrophytic Vegetation <sup>1</sup> (Explain in		
8				Remarks or in the delineation report)		
	100	=Total Cov	er	<sup>1</sup> Indicators of hydric soil and wetland hydrology must be		
Woody Vine Stratum (Plot size: 5 m radius )				present, unless disturbed or problematic.		
1. None				Hydrophytic Vegetation		
2				Present? Yes No No		
	0	=Total Cover				
Remarks Leucaena leucocephala trees are located up	oslope of SF	2.				

US Army Corps of Engineers

Profile Description: (Describe to the	depth needed to docume	nt the indicator	or confirm the	absence of indi	cators.)
Depth Matrix	Redox Features	3			
(inches) Color (moist) %	Color (moist)		pe <sup>1</sup> Loc <sup>2</sup>	Texture	Remarks
0 - 16 2.5YR 4/4 85	10YR 5/8	7 C	<u>M</u>	stony clay	prominent redox features
	2.5YR 3/1 10YR 5/6	5 D C	M		distinct redox features
<del></del>	10 Y R 5/6	3 <u>C</u>	M	<del>-</del>	prominent redox features  less stony than stony clay at SP-1
				_	loop story than story stay at or
1				2.	
<sup>1</sup> Type: C=Concentration, D=Depletion, Hydric Soil Indicators:	RM=Reduced Matrix, MS=N	Masked Sand G	rains		cation: PL=Pore Lining, M=Matrix ors for Problematic Hydric Soils <sup>3</sup> :
Histisols (A1)	Sandy Redox	(\$5)		S	tratified Layers (A5)
Histic Epipedon (A2)	Dark-Surface				andy Mucky Mineral (S1)
Black Histic (A3)	_ Loamy Gleye				ed Parent Material (TF2)
Hydrogen Sulfide (A4)	_ Depleted Mat				ery Shallow Dark Surface (TF12)
Muck Presence (A8)	_ Redox Dark S			C	ther (Explain in Remarks)
<ul> <li>Depleted Below Dark Surface (A Thick Dark Surface (A12)</li> </ul>	Redox Depre	k Surface (F7)	<sup>3</sup> Indicat	ors of hydronhyt	ic vegetation and wetland hydrology
Sandy Gleyed Matrix (S4)	Nedox Depre	3310113 (1 0)			disturbed or problematic.
Restrictive Layer (if observed):				,	,
Type:					
Type:					
Depth (inches):			Hydric So	oil Present:	Yes No ¥
Remarks:			1		
HYDROLOGY					
Wetland Hydrology Indicators: (Expl	ain observations in Remarks	s, if needed.)			
Primary Indicators (minimum of one re-	quired: check all that apply)	,		Secondary Inc	dicators (minimum of two required)
Surface Water (A1)	Aquatic Faun				Soil Cracks (B6)
High Water Table (A2)	Tilapia Nests				y Vegetated Concave Surface (B8)
Saturation (A3) Water Marks (B1)		fide Odor (C1) cospheres on Liv	ring Poots (C3)		le Patterns (B10) ason Water Table (C2)
Sediment Deposits (B2)		Reduced Iron (C			posits (C5)
Drift Deposits (B3)		Reduction in Tile			or Stressed Plants (D1)
Algal Mat or Crust (B4)	Thin Muck Su	ırface (C7)		Geomo	rphic Position (D2)
Iron Deposits (B5)		Burrows (C10) (	Guam, CNMI,		Aguitard (D3)
Innundation Visible on Aerial Ima	<del></del>	an Samoa)	, ,		eutral Test (D5)
Water Stained Leaves (B9)	Other (Explain				7 dan da 1
Field Observations:	, ,	,			
Surface Water Present? Yes_[	No_✓ Depth (in	iches):			
Water Table Present?					
Water Table Present? Yes_	No✓_ Depth (ir				
Saturation Present? Yes_ (includes capillary fringe)	No / Depth (inch	nes): <u>&gt;16</u>	_   Wetland Hy	drology Presei	nt? Yes No V
(s.sass sapinar) iiiigo)					
Describe Recorded Data (stream gaug	e, monitoring well, aerial ph	otos, previous ir	nspections), if ava	ailable:	
, , ,		•			
Remarks:					
Negative alpha, alpha' dip	yridyl reaction thro	ughout soil	profile. Fie	ld observat	ions were made more
than 15 min after hole was	dug.				
	5				

Project/Site: Waimanalo Irrigation Line		City: Waima	analo	Sampling Date: Nov 24, 2014 Time: 1200		
Applicant/Owner: Hawaii Department of Agriculture			HI			
Investigator(s): Susan Burr, Daniel Mench						
Landform (hillslope, coastal plain, etc.): Coastal plain			Localin	TMK/Parcel: 4-1-026:004 elief (concave, convex, none): None		
Lat: 21 deg 19 min 46.08317 sec N Long: 1						
Soil Map Unit Name: Pohakupu silty clay loam, 8 to 1						
•						
Are climactic/hydrologic conditions on the site typical						
Are Vegetation No , Soil NO , or Hydrolog	No.	significantly o	disturbed? Are '	"Normal Circumstances" present? Yes ✓ No		
Are Vegetation No , Soil No , or Hydrolog						
SUMMARY OF FINDINGS—Attach a site map		sampling <sub>I</sub>	point location	ns transects, important features, etc.		
Hydrophytic Vegetation Present? Yes _ No	- ,-					
Hydric Soil Present? Yes_ No		.   1	s the Sampled	Area		
Wetland Hydrology Present? Yes No		v	within a Wetlar	nd? Yes No		
Remarks: PUBHx=permanently flooded, excavated palustrine wetlan 8/30/2004, the ponds were filled and surrounding land wa	nd with an unco	nsolidated bottom	n. USGS image views	ed on Google earth shows two ponds existed in the vicinity on 3/19/2001, but by exist today.		
occized i, the period field and darker lang land the		or dopression.		onat teaty.		
VEGETATION—Use scientific names of plan	ts.					
Tree Stratum (Plot size: 15 m radius )	Absolute % Cover	Dominant Species?	Indicator Status	Dominance Test worksheet:		
None	76 COVEL	Species:	Status	Number of Device at Consider		
1				Number of Dominant Species That Are OBL, FACW, or FAC: 3 (A)		
2	-			Total Number of Deminant		
4				Total Number of Dominant Species Across All Strata: 3 (B)		
4	-			Percent of Dominant Species		
5	0	=Total Cover		That Are OBL, FACW, or FAC: 100 (A/B)		
Sapling/Shrub Stratum (Plot size: 15 m radius )		- Total Cover		Prevalence Index worksheet:		
None				Total % Cover of: Multiply by:		
3	-			OBL species x1=		
3		<u> </u>		FACW species x2=		
4						
5				FAC species x3=		
<u> </u>	0	=Total Cover		FACU species x4=		
Herb Stratum (Plot size: 5 m radius )		Total Gover		UPL species x5=		
1 Megathyrsus maximus	40	Yes	FAC	Column Totals:(A)(B)		
2 Urochloa mutica	40	Yes	FACW	Prevalence Index = B/A=		
3. Macroptilium atropurpureum	20	Yes	FAC	Hydrophytic Vegetation Indicators:		
4.				1 - Rapid Test for Hydrophytic Vegetation		
5				_ ✓ 2 - Dominance Test is >50%		
6				3 - Prevalence Index is <3.01		
7				Problematic Hydrophytic Vegetation <sup>1</sup> (Explain in		
8.				Remarks or in the delineation report)		
	100	=Total Cov	er	The distance of the other collections at the destruction of the		
Woody Vine Stratum (Plot size: 5 m radius )		_		<sup>1</sup> Indicators of hydric soil and wetland hydrology must be present, unless disturbed or problematic.		
1. None				Hydrophytic		
2				Vegetation Present? Yes No No		
		=Total Cover	•			
Remarks		-				

US Army Corps of Engineers

Profile Description: (Describe to the depth i	needed to document	the indicator or c	onfirm the a	bsence of indi	cators.)
Depth Matrix	Redox Features				
(inches) Color (moist) % C	olor (moist)			<u>Texture</u>	
0 - 18 2.5YR 3/3 85 10YR 2.5YH		5 C	M	clay	
	R 5/6	5 C	M		distinct redox features  prominent redox features
		<u> </u>			promising ready realisted
<sup>1</sup> Type: C=Concentration, D=Depletion, RM=Re	oduced Matrix MS-Ma	acked Sand Grains		<sup>2</sup> l o	cation: PL=Pore Lining, M=Matrix
Hydric Soil Indicators:	duced Matrix, MO-Me	asked Sand Grains			ors for Problematic Hydric Soils <sup>3</sup> :
	O and a Dardon (	05)			·
Histic Epipedon (A2)	_ Sandy Redox (\$ Dark-Surface (\$				tratified Layers (A5) andy Mucky Mineral (S1)
Black Histic (A3)	_ Loamy Gleyed				Red Parent Material (TF2)
Hydrogen Sulfide (A4)	_ Depleted Matrix				'ery Shallow Dark Surface (TF12)
_ Muck Presence (A8)	_ Redox Dark Su			C	ther (Explain in Remarks)
_ Depleted Below Dark Surface (A11)	_ Depleted Dark		3,		
Thick Dark Surface (A12) Sandy Gleyed Matrix (S4)	Redox Depress	sions (F8)			ic vegetation and wetland hydrology sidisturbed or problematic.
Restrictive Layer (if observed):			Thust be	present, unless	disturbed or problematic.
Restrictive Layer (ii observed).					
Type:					
			1		
Depth (inches):			Hydric So	il Present:	Yes No V
Remarks:					
Tromano.					
HYDROLOGY					
Wetland Hydrology Indicators: (Explain obse	ervations in Remarks	if needed )			
Primary Indicators (minimum of one required: of		ii iiccaca.)		Secondary Inc	dicators (minimum of two required)
Surface Water (A1)	Aquatic Fauna	(B13)			Soil Cracks (B6)
High Water Table (A2)	Tilapia Nests (E	317) <sup>′</sup>		Sparse	y Vegetated Concave Surface (B8)
Saturation (A3)	Hydrogen Sulfic	de Odor (C1)		Drainag	ge Patterns (B10)
Water Marks (B1)	Oxidized Rhizo	spheres on Living F	Roots (C3)		ason Water Table (C2)
Sediment Deposits (B2) Drift Deposits (B3)	Presence of Re	duction in Tiled Soi	ile (C6)		posits (C5) l or Stressed Plants (D1)
	Thin Muck Surf		iis (CO)	·	rphic Position (D2)
Algal Mat or Crust (B4)		` '	~ CNMI		. ,
Iron Deposits (B5)		urrows (C10) (Guar	II, CINIVII,		Aquitard (D3)
Innundation Visible on Aerial Imagery (B Water Stained Leaves (B9)	7) and Americar Other (Explain i			FAC-Ne	eutral Test (D5)
Field Observations:	Other (Explain)	in Remarks)			
i leid Observations.					
Surface Water Present? Yes	No V Depth (incl	hes):			
	🔽				
Water Table Present? Yes	No✓ Depth (incl	hes): <u>&gt;18</u>			
Saturation Present? Yes N	o Depth (inche	ss)· >18	Wetland Hy	drology Prese	nt? Yes  No ✓
(includes capillary fringe)	o <u>r</u> Bopan (mono		rrottana my	arology ricco.	100 <u></u> 110 <u></u>
		·			
Describe Recorded Data (stream gauge, monit	toring well, aerial phot	os, previous inspec	ctions), if ava	lable:	
Remarks:					
Field observations were made r	more than 15 m	nin after hole	was dug	J.	

Project/Site: Waimanalo Irrigation Line	City: Waimanalo			Sampling Date: Nov 24, 2014 Time: 1221
Applicant/Owner: Hawaii Department of Agriculture				Ochu SD 4
Investigator(s): Susan Burr, Daniel Mench	TMK/Parcel: 4-1-026:004			
Landform (hillslope, coastal plain, etc.): Coastal plain			l ocal re	elief (concave, convex, none): None
Lat: 21 deg 19 min 47.09430 sec N Long: 1				Datum: WGS 1984 Slope (%): 0
Soil Map Unit Name: Pohakupu silty clay loam, 8 to 1				
Are climactic/hydrologic conditions on the site typical				
Are Vegetation , Soil NO , or Hydrolog	No.	significantly o	listurbed? Are "	"Normal Circumstances" present? Yes No
Are Vegetation No , Soil NO , or Hydrolog SUMMARY OF FINDINGS—Attach a site map				
Hydrophytic Vegetation Present? Yes_ No			Joint location	is transcots, important reatures, etc.
Hydric Soil Present? Yes No		1	s the Sampled	Area
Wetland Hydrology Present? Yes No			vithin a Wetlar	
Remarks: PUBHx=permanently flooded, excavated palustrine wetlan	ad with an upon			id: Tes, NOV
USGS image viewed on Google earth shows two ponds e and berms do not exist today.	xisted in the vici	nity on 3/19/2001	, but by 8/30/2004, t	the ponds were filled and surrounding land was graded. The former depressions
VEGETATION—Use scientific names of plan	ts.			
Tree Stratum (Plot size: 15 m radius)	Absolute % Cover	Dominant Species?	Indicator Status	Dominance Test worksheet:
None	76 COVEL	<u>Species?</u>	Status	Number of Descious Consider
2				Number of Dominant Species That Are OBL, FACW, or FAC: 1 (A)
3				Total Number of Dominant
4				Species Across All Strata: 1 (B)
5.				Percent of Dominant Species
<u>.</u>	0	=Total Cover		That Are OBL, FACW, or FAC: 100 (A/B)
Sapling/Shrub Stratum (Plot size: 15 m radius )				Prevalence Index worksheet:
1. None				Total % Cover of: Multiply by:
2.				OBL species x1=
3.				FACW species x2=
4.				FAC species x3=
5				FACU species x4=
	0	=Total Cover		UPL species x5=
Herb Stratum (Plot size: 5 m radius				
1. Megathyrsus maximus	90	Yes	FAC	
2. Ipomoea cf. indica	5	Yes	FACU	Prevalence Index = B/A=
3. Leucaena leucocephala (less than 1 m tall)	5	No	UPL	Hydrophytic Vegetation Indicators:
4				1 - Rapid Test for Hydrophytic Vegetation
5				2 - Dominance Test is >50%
6				3 - Prevalence Index is <3.01
7				Problematic Hydrophytic Vegetation <sup>1</sup> (Explain in
8				Remarks or in the delineation report)
	100	_=Total Cov	er	<sup>1</sup> Indicators of hydric soil and wetland hydrology must be
Woody Vine Stratum (Plot size: 5 m radius )				present, unless disturbed or problematic.
1. None				Hydrophytic Vegetation
2				Present? Yes No No
	0	=Total Cover		
Remarks				

Profile Description: (Describe to the depth needs	ed to document the ind	icator or co	onfirm the ab	sence of indic	ators.)
Depth Matrix F	Redox Features				
(inches) Color (moist) % Color (inches)	moist) %	Type <sup>1</sup>	Loc <sup>2</sup>	Texture	Remarks
0 - 18 2.5YR 3/3 85 10YR 5/8 2.5YR 5/6	5 5	C	M	clay	prominent redox features distinct redox features
2.5YR 5/6 10YR 4/1		D	M M	·	prominent redox features
					profilmibilit rodox rodicios
<sup>1</sup> Type: C=Concentration, D=Depletion, RM=Reduce	d Matrix MS=Macked Sa	and Grains		<sup>2</sup> l oc	ation: PL=Pore Lining, M=Matrix
Hydric Soil Indicators:	u Matrix, MO-Maskeu O	and Oranis			ors for Problematic Hydric Soils <sup>3</sup> :
Histisols (A1)	Sandy Redox (S5)			C+	ratified Layers (A5)
Histic Epipedon (A2)	Dark-Surface (S7)				andy Mucky Mineral (S1)
Black Histic (A3)	Loamy Gleyed Matrix (F	<del>-</del> 2)			ed Parent Material (TF2)
Hydrogen Sulfide (A4)	Depleted Matrix (F3)				ery Shallow Dark Surface (TF12)
Muck Presence (A8) Depleted Below Dark Surface (A11)	Redox Dark Surface (For Depleted Dark Surface)			Ot	her (Explain in Remarks)
Thick Dark Surface (A12)	Redox Depressions (F8		3Indicator	s of hydronhytic	vegetation and wetland hydrology
Sandy Gleyed Matrix (S4)	rtodox Boprocciono (i c	′)			disturbed or problematic.
Restrictive Layer (if observed):					·
Typo					
Type:					
Depth (inches):			Hydric Soi	I Present:	Yes No
Remarks:			I		
HYDROLOGY					
Wetland Hydrology Indicators: (Explain observation Primary Indicators (minimum of one required: check		d.)		Cocondon, Ind	icators (minimum of two required)
Surface Water (A1)	Aquatic Fauna (B13)		<del></del>		icators (minimum of two required) Soil Cracks (B6)
High Water Table (A2)	Tilapia Nests (B17)				Vegetated Concave Surface (B8)
Saturation (A3)	Hydrogen Sulfide Ódor			Drainage	e Patterns (B10)
Water Marks (B1)	Oxidized Rhizospheres		oots (C3)		son Water Table (C2)
Sediment Deposits (B2)	Presence of Reduced In Recent Iron Reduction i		. (C6)		osits (C5) or Stressed Plants (D1)
Drift Deposits (B3) Algal Mat or Crust (B4)	Thin Muck Surface (C7)		s (C0)		phic Position (D2)
Iron Deposits (B5)	Fiddler Crab Burrows (	,	CNMI		Aquitard (D3)
Innundation Visible on Aerial Imagery (B7)	and American Samoa	, (			utral Test (D5)
Water Stained Leaves (B9)	Other (Explain in Rema			FAC-Ne	utrai Test (D5)
Field Observations:	Other (Explain in Rema				
	71 5 4 6 1 3				
Surface Water Present? Yes No	· · · /				
Water Table Present? Yes No	✓ Depth (inches): >18				
	Depth (inches): >18	\	Netland Hyd	lrology Presen	t? Yes No
(includes capillary fringe)					
Describe Described Data (attracts according to the control of the			:\ :f:1	-bl-:	
Describe Recorded Data (stream gauge, monitoring	well, aerial photos, previ	ious inspect	ions), if avail	able:	
Remarks:					
Field observations were made more	e than 15 min aft	er hole	was dua		
l loid obool valions word made more	Januar 10 min an	.51 11010	ac aag	•	



#### DEPARTMENT OF THE ARMY

#### HONOLULU DISTRICT, U.S. ARMY CORPS OF ENGINEERS FORT SHAFTER, HAWAII 96858-5440

March 4, 2015

SUBJECT: Approved Jurisdictional Determination for the Waimanalo Irrigation System, Waimanalo, Island of Oahu, Hawaii, Department of the Army File No. POH-2015-00014

Belt Collins Hawaii, LLC Attention: Joanne Hiramatsu 2153 North King Street, Suite 200 Honolulu, Hawaii 96819-4554

Dear Ms. Hiramatsu:

This is in response to your letter dated December 10, 2014 requesting a determination of permitting requirements for the Water Main Line Extension of the Waimanalo Irrigation System in Waimanalo, Island of Oahu, Hawaii. We have completed review of your submitted documents and assigned your project Department of the Army file number **POH-2015-00014**. Please reference this number in all future correspondence with this office concerning this project.

Based on your submitted documents and available resources, the U.S. Army Corps of Engineers (Corps) concurs with the conclusions of your wetland data sheets that the wetlands identified on the NWI map do not meet the Corps definition of a 'wetland' per the 1987 Wetland Delineation Manual, and the 2012 Hawaii and Pacific Island Regional Supplement. This office has determined that there are no waterways, wetlands or other areas considered "waters of the United States" under Corps jurisdiction within the review area provided in your submittal. Therefore, a Department of the Army permit under Section 404 of the Clean Water Act (Section 404) is not required for the proposed waterline extension.

This determination covers only your project as described above within the review area provided in Figure 3 and evaluated in Attachment A of your submittal. Be advised, although this determination identifies waters not under federal jurisdiction, this determination does not extend to waters within the subject parcel and outside of the review area that may be subject to Corps jurisdiction. In accordance with Section 404, you must obtain prior approval from this office for the discharge or placement of excavated or fill material into waters of the U.S., including jurisdictional wetlands. This determination does not obviate the need to obtain any and all other federal, state or local approvals prior to commencing with the proposed work.

This determination is valid for a period of five (5) years from the date of the letter, unless new information warrants revision of the determination before the expiration date or a District Commander has identified, after public notice and comment, that specific

geographic areas with rapidly changing environmental conditions merit re-verification on a more frequent basis.

Thank you for your cooperation with the Honolulu District Regulatory Program. Should you have any questions related to this determination, please contact Ms. Jessie Paahana at 808-835-4107 or via e-mail at jessie.k.paahana@usace.army.mil. You are encouraged to provide comments on your experience with the Honolulu District Regulatory Office by accessing our web-based customer survey form at http://corpsmapu.usace.army.mil/cm\_apex/f?p=136:4:0.

Sincerely,
PAAHANA.JES
SIE.A
Digusty signed by PAAMANA\_ESSEA K.1367868755
MK.1367868755

Jessie K. Paahana Biologist, Regulatory Branch