





David Lassner President

と

11

0

П

11

February 12, 2018

Mr. Scott Glenn, Director Office of Environmental Quality Control Department of Health State of Hawai'i 235 South Beretania Street, Room 702 Honolulu, Hawai'i 96813

Subject: Environmental Impact Statement Preparation Notice for Land

Dear Director Glenn:

The University of Hawai'i (UH) has determined at the outset that it will prepare an Environmental Impact Statement (EIS) for its proposed new land authorizations for the continuation of astronomy on Maunakea.

UH will prepare the EIS in accordance with the provisions and requirements of Hawai'i Revised Statutes (HRS) Chapter 343. Pursuant to HRS Chapter 343-5(c), an Agency Publication Form and Environmental Impact Statement Preparation Notice (EISPN) are attached. The EISPN includes a description of the requested land authorization and a brief discussion of the kinds of potential environmental impacts which will be analyzed in the forthcoming EIS.

In accordance with Hawai'i Administrative Rules Chapter 11-200, we respectfully request that you publish this notice in the next available edition of *The Environmental Notice* for the public to submit comments to UH during the statutory 30-day public consultation period. If you have any further questions about this letter or its attachments, please contact Stephanie Nagata, Director, Office of Mauna Kea Management, at (808) 933-0734.

Sincerely President

Attachments OEQC Agency Publication Form (Printed and Word version on DVD) EISPN for Land Authorizations for Long-Term Continuation of Astronomy on Maunakea (2 Printed and PDF version on DVD)

> 18 - 351 2444 Dole Street, Bachman Hall Honolulu, Hawai'i 96822 Telephone: (808) 956-8207

Fax: (808) 956-5286 An Equal Opportunity/Affirmative Action Institution

AGENCY PUBLICATION FORM

Project Name:	Land Authorizations for Long-Term Continuation of Astronomy on Maunakea		
Project Short Name:	Land Authorizations UH Maunakea		
HRS §343-5 Trigger(s):	Propose the use of state or county land or the use of state or county funds		
Island(s):	Hawaiʻi		
Judicial District(s):	Hāmākua		
TMK(s):	4-4-015:009 (Mauna Kea Science Reserve), 4-4-015:012 (Halepōhaku Mid-Level Facility), and 4-4- 015:001 por. (Mauna Kea Access Road)		
Permit(s)/Approval(s):	Issuance of new land authorization(s) for a portion or all of the lands currently encumbered to UH.		
Proposing/Determining Agency:	University of Hawai'i		
Contact Name, Email, Telephone, Address	Stephanie Nagata Director, Office of Mauna Kea Management 200 W. Kawaili Street Hilo, Hawai'i 96720 (808) 933-3195 nagatas@hawaii.edu		
Accepting Authority:	Governor of the State of Hawai'i		
Contact Name, Email, Telephone, Address	415 South Beretania Street #5 Honolulu, Hawai'i 96813 (808) 586-0034		
Consultant:	Planning Solutions, Inc.		
Contact Name, Email, Telephone, Address	Jim Hayes 711 Kapi'olani Boulevard, Suite 950 Honolulu, Hawai'i 96813 (808) 550-4559 jim@psi-hi.com		
Status (select one) DEA-AFNSI	Submittal Requirements Submit 1) the proposing agency notice of determination/transmittal letter on agency letterhead, 2) this completed OEQC publication form as a Word file, 3) a hard copy of the DEA, and 4) a searchable PDF of the DEA; a 30-day comment period follows from the date of publication in the Notice.		
FEA-FONSI	Submit 1) the proposing agency notice of determination/transmittal letter on agency letterhead, 2) this completed OEQC publication form as a Word file, 3) a hard copy of the FEA, and 4) a searchable PDF of the FEA; no comment period follows from publication in the Notice.		
FEA-EISPN	Submit 1) the proposing agency notice of determination/transmittal letter on agency letterhead, 2) this completed OEQC publication form as a Word file, 3) a hard copy of the FEA, and 4) a searchable PDF of the FEA; a 30-day comment period follows from the date of publication in the Notice.		
_X Act 172-12 EISPN ("Direct to EIS")	Submit 1) the proposing agency notice of determination letter on agency letterhead and 2) this completed OEQC publication form as a Word file; no EA is required and a 30-day comment period follows from the date of publication in the Notice.		
DEIS	Submit 1) a transmittal letter to the OEQC and to the accepting authority, 2) this completed OEQC publication form as a Word file, 3) a hard copy of the DEIS, 4) a searchable PDF of the DEIS, and 5) a		
	searchable PDF of the distribution list; a 45-day comment period follows from the date of publication in the Notice.		

Office of Environmental Quality Control Agency Publication Form February 2016 Revision **FEIS Acceptance** The accepting authority simultaneously transmits to both the OEQC and the proposing agency a letter Determination of its determination of acceptance or nonacceptance (pursuant to Section 11-200-23, HAR) of the FEIS; no comment period ensues upon publication in the Notice. Timely statutory acceptance of the FEIS under Section 343-5(c), HRS, is not applicable to agency **FEIS Statutory** Acceptance actions. Supplemental EIS The accepting authority simultaneously transmits its notice to both the proposing agency and the Determination OEQC that it has reviewed (pursuant to Section 11-200-27, HAR) the previously accepted FEIS and determines that a supplemental EIS is or is not required; no EA is required and no comment period ensues upon publication in the Notice. Identify the specific document(s) to withdraw and explain in the project summary section. Withdrawal Other Contact the OEQC if your action is not one of the above items.

Project Summary

Provide a description of the proposed action and purpose and need in 200 words or less.

The University of Hawai'i (UH) leases the 11,288-acre Mauna Kea Science Reserve (MKSR) under general lease S-4191, which expires on December 31, 2033, and the 19-acre Halepōhaku mid-level facility under general lease S-5529, which expires in 2041. In addition, UH holds non-exclusive Easement S-4697 for the Mauna Kea Access Road between the two leased properties, the easement area is roughly 71 acres and the easement expires on December 31, 2033. The two leased properties plus a 400-yard wide corridor on either side of the Mauna Kea Access Road, excluding areas within the adjacent Natural Area Reserve, make up the UH Management Area on Maunakea. UH is seeking to replace its two existing leases and easement with a new land authorization well before they expire.

UH is seeking a new land authorization for two principal reasons. The first is to incorporate the new Comprehensive Management Plan objectives into the authorization. The second is to provide an adequate planning horizon for ongoing and future scientific activity, something that is increasingly difficult as the remaining term of the existing Master Lease becomes shorter.

The Environmental Impact Statement Preparation Notice (EISPN) discusses a "No Action Alternative," an action alternative under which UH receives a new authorization for a much reduced land area relative to its current encumbered area, and an action alternative under which it receives a new authorization for the same areas it currently leases or holds an easement over. These three alternatives and potentially additional alternatives advanced by stakeholders during the EISPN review period will be evaluated in the Draft Environmental Impact Statement (DEIS).

The EISPN outlines the kinds of potential adverse and beneficial impacts that are likely to result from the alternatives being considered. These potential impacts and others identified by stakeholders during the review of the EISPN will be evaluated in the DEIS.

Public open house meetings will be held where exhibits will be available for viewing and attendees will have an opportunity to talk with various resource specialists, managers, and planners. The meetings will occur as follows:

- Waimea; Monday, March 12 5:30 to 8:30 p.m.; Department of Hawaiian Homelands Kūhiō Hale, 64-756 Māmalahoa Highway
- Hilo; Tuesday, March 13 5:30 to 8:30 p.m.; 'Imiloa Astronomy Center of Hawaii Moanahoku Hall, 600 'Imiloa Place
- Honolulu; Wednesday, March 14 5:30 to 7:30 p.m.; University of Hawai'i Cancer Center, Sullivan Conference Center, 701 Ilalo Street

Environmental Impact Statement Preparation Notice (EISPN)

LAND AUTHORIZATIONS FOR LONG-TERM CONTINUATION OF ASTRONOMY ON MAUNAKEA



PROPOSING AGENCY: UNIVERSITY OF HAWAI'I

This Environmental Document was Prepared Pursuant to Chapter 343, Hawai`i Revised Statutes, and Chapter 200 of Title 11, Hawai`i Administrative Rules, Department of Health, Environmental Impact Statement Rules.

FEBRUARY 2018

TABLE OF CONTENTS

1 PURPOSE AND NEED	
	v1-1
	sement
	ter Leases and Related Easement1-5
-	ACTION
2 ALTERNATIVES CONSI	DERED2-1
	2-1
	g Term of the Existing Leases2-2
	rendered Land
	USE OF REDUCED AREA2-9
	USE OF EXISTING AREA2-14
	CTION ALTERNATIVES
	t and Infrastructure
	2-19
2.5.4 Other Uses	
	UT NOT ANALYZED IN DETAIL
	ng Areas/Continuation of Road Easement
	d Authorizations
	Location Outside Hawai'i
3 OVERVIEW OF THE EXI	STING ENVIRONMENT
	DLOGY, AND SOILS
	nic Overview
1	3-13
1 5	
	3-23
	3-34
	ner Hazards
3.6.1 Noise Metrics	
3.6.3 Existing Ambient Sound Le	

3.7.1 Islandwide	3-62
3.7.2 Maunakea Summit Region	
3.7.3 Visibility of Existing Facilities in the MKSR	
3.7.4 Halepōhaku	
3.8 CULTURAL RESOURCES	
3.8.1 Overview3.8.2 Religious Beliefs and Practices	
3.8.3 Pilgrimage, Prayer, Offerings, and Spiritual Significance of Maunakea	
3.8.4 Ahu, Kūahu and Modern Shrines	
3.8.5 Piko Beliefs and Practices	
3.8.6 Mortuary Practices	
3.8.7 Water Collection	
3.8.8 Adze Manufacturing	
3.8.9 Navigation and Astronomical Observation	
3.8.10 Hunting.	
3.9 ARCHAEOLOGICAL RESOURCES	
3.9.2 Historic Property Types	
3.9.3 The Maunakea Summit Region Historic District	
3.9.4 Site Significance Evaluation	
3.9.5 Find Spots	
3.10 TRANSPORTATION FACILITIES	3-92
3.10.1 Roads	
3.10.2 Harbors	
3.10.3 Airports	
3.11 EXISTING INFRASTRUCTURE	
3.11.1 Electricity and Communication	
3.11.2 Solid Waste Generation, Collection, and Disposal	
3.11.3 Water, Sanitary Sewer, and Communication Systems3.12 EMPLOYMENT AND ECONOMIC ACTIVITY	
3.12 EMPLOYMENT AND ECONOMIC ACTIVITY	
3.12.1 Overview of Regional Demographics and Economy	
3.13 PUBLIC SERVICES AND PUBLIC FACILITIES	
3.13.1 Public Safety	
3.13.2 Educational Facilities	
3.13.3 Recreational Facilities	3-112
3.13.4 Healthcare Services	
3.14 LAND USE PLANS, POLICIES, AND CONTROLS	3-114
4 POTENTIAL IMPACTS TO BE EXPLORED	
4.1 Physiography, Geology, and Soils	
4.1.1 Potential Mechanisms of Resource Impact	
4.1.2 Potential Effects to be Discussed	
4.2 CLIMATE AND AIR QUALITY	
4.2.1 Potential Mechanisms of Resource Impact	
4.2.2 Potential Climate and Air Quality Effects to be Discussed	4-3
4.3 Hydrologic Resources	
4.3.1 Potential Mechanisms of Resource Impact	
4.3.2 Potential Hydrologic Effects to be Discussed	
4.4 SPECIES AND HABITAT	
4.4.1 Potential Mechanisms of Resource Impact	
4.4.2 Potential Biological Effects to be Discussed	
 4.5 POTENTIAL EXPOSURE TO SPECIAL HAZARDS	
4.5.1 Potential Mechanisms of Resource Impact 4.5.2 Potential Special Hazards Exposure to be Discussed	

4.6 Sound Levels	4-8
4.6.1 Potential Mechanisms of Resource Impact	
4.6.2 Potential Noise Effects to be Discussed	4-8
4.7 VISUAL AND AESTHETIC RESOURCES	4-9
4.7.1 Potential Mechanisms of Resource Impact	
4.7.2 Potential Visual and Aesthetic Effects to be Discussed	4-9
4.8 Cultural Resources	
4.8.1 Potential Mechanisms of Resource Impact	
4.8.2 Potential Effects of the Alternatives	4-10
4.9 ARCHAEOLOGICAL, HISTORIC, AND CULTURAL RESOURCES	4-11
4.9.1 Potential Mechanisms of Resource Impact	
4.9.2 Potential Effects of the Alternatives	
4.10 TRANSPORTATION FACILITIES	4-13
4.10.1 Potential Methods of Resource Impact	
4.10.2 Potential Effects of the Alternatives	4-13
4.11 EXISTING INFRASTRUCTURE	
4.11.1 Electrical Power and Telecommunications Systems	
4.11.2 Solid Waste Generation, Collection, and Disposal	
4.12 EMPLOYMENT AND ECONOMIC ACTIVITY	4-15
4.12.1 Potential Methods of Resource Impact	
4.12.2 Potential Effects of the Alternatives	4-16
4.13 PUBLIC SERVICES AND PUBLIC FACILITIES	
4.13.1 Potential Methods of Resource Impact	
4.13.2 Potential Effects of the Alternatives	4-17
4.14 LAND USE PLANS, POLICIES, AND CONTROLS	
4.14.1 Potential Methods of Resource Impact	
4.14.2 Potential Effects of the Alternatives	4-18
5 DETERMINATION	5-1
5.1 DETERMINATION CRITERIA	5-1
5.2 Chapter 343 HRS Determination	
6 DISTRIBUTION	6-1
7 REFERENCES	7-1

LIST OF FIGURES

FIGURE 1-1	EXISTING UH LEASES AND ACCESS EASEMENT ON MAUNAKEA	
FIGURE 1-2	CURRENT "UH MANAGEMENT AREA"	
FIGURE 2-1	HALEPŌHAKU MID-LEVEL FACILITY	
FIGURE 2-2	ALTERNATIVE 2 ENTITLEMENT AREA	
FIGURE 2-3	REDUCED AREA LOT A – SUMMIT REGION	
FIGURE 2-4	REDUCED AREA LOT B – ACCESS ROAD, HALEPÕHAKU TO MKSR	2-12
FIGURE 2-5	REDUCED AREA LOT D – VLBA	2-13
FIGURE 2-6	ALTERNATIVE 3 ENTITLEMENT AREA	2-15
FIGURE 2-7	ALTERNATIVE 3 LOT E	
FIGURE 3-1:	VOLCANOES OF THE ISLAND OF HAWAI'I	3-1
FIGURE 3-2:	CINDER CONES IN SUMMIT REGION	3-3
FIGURE 3-3:	MAUNAKEA SURFACE GEOLOGY	3-4
FIGURE 3-4:	MAUNAKEA PHYSIOGRAPHIC SEGMENTS	3-7
FIGURE 3-5:	MAUNAKEA NATIONAL NATURAL LANDMARK	3-9
FIGURE 3-6	SOILS OF MAUNAKEA	3-11
FIGURE 3-7:	AVERAGE ANNUAL RAINFALL	3-14
FIGURE 3-8:	ANNUAL WIND ROSES FOR MAUNAKEA, 1982-2003 + 2007-2011	3-15
FIGURE 3-9:	MAUNAKEA WIND SPEED (M/S) ANNUAL CYCLE, 1982-2010	3-16
FIGURE 3-10	EFFECT OF DRAUGHT ON WATER LEVELS IN LAKE WAI'AU	3-20
FIGURE 3-11:	STERNS AND MACDONALD GROUNDWATER CONCEPTUAL MODEL	3-21
FIGURE 3-12:	GROUNDWATER AQUIFERS ON THE ISLAND OF HAWAI`I	3-22
FIGURE 3-13:	WĒKIU BUG POTENTIAL HABITAT FROM THE NRMP	3-41
FIGURE 3-14:	WĒKIU BUG HABITAT SUITABILITY FROM STEPHENSON ET AL. (2017)	3-41
FIGURE 3-15	PALILA CRITICAL HABITAT	3-49
FIGURE 3-16:	SEISMIC INTENSITIES AND ESTIMATED EPICENTERS OF DAMAGE CAUSING EARTHQUA	ke (1868 to
	PRESENT)	
FIGURE 3-17:	NOISE MEASUREMENT SITES	
FIGURE 3-18:	VIEWSHED OF EXISTING OBSERVATORIES ON MAUNAKEA	3-65
FIGURE 3-19:	INTERSECTION OF MAUNA KEA ACCESS ROAD WITH DANIEL K. INOUYE HIGHWAY	3-92
FIGURE 3-20:	HAWAI'I ELECTRIC LIGHT PEAK DEMAND FORECAST (GENERATION LEVEL)	3-98
FIGURE 3-21:	COUNTY OF HAWAI'I PARKS AND CAMPSITES	3-113
FIGURE 3-22:	STATE OF HAWAI'I PARKS ON HAWAI'I ISLAND	3-114

LIST OF TABLES

TABLE 1.1	SUMMARY OF RELEVANT POSITIONS FROM GOVERNOR IGE'S STATEMENT	1-7
TABLE 2.1	EXISTING FACILITIES AND DECOMMISSIONING TERMS	2-3
TABLE 3.1:	STATE AND NATIONAL AMBIENT AIR QUALITY STANDARDS	3-17
TABLE 3.2:	KNOWN OR POTENTIALLY PRESENT THREATENED AND ENDANGERED SPECIES	3-28
TABLE 3.3:	NATIVE BIRD SPECIES POTENTIALLY FOUND AT HALEPŌHAKU AND MKSR	3-44
TABLE 3.4:	NON-NATIVE BIRD SPECIES POTENTIALLY FOUND AT HALEPÕHAKU AND MKSR	3-45
TABLE 3.5:	SUMMARY DESCRIPTIONS OF FEDERALLY LISTED BIRD SPECIES	3-46
TABLE 3.6:	MAMMAL SPECIES POTENTIALLY FOUND AT HALEPÕHAKU AND MKSR	3-53
TABLE 3.7:	SUMMARY OF DAMAGE CAUSING EARTHQUAKES	3-56
TABLE 3.8:	HAWAI`I ADMINISTRATIVE RULES §11-46 NOISE LIMITS	3-59
TABLE 3.9:	NOISE MEASUREMENT RESULTS	3-61
TABLE 3.10:	EXISTING OBSERVATORY VISUAL AND AESTHETIC ATTRIBUTES	3-63
TABLE 3.11:	TESTIMONY ON THE SPIRITUAL SIGNIFICANCE OF MAUNAKEA	3-69
TABLE 3.12:	SUMMARY OF ARCHAEOLOGICAL SURVEYS AND FIELDWORK IN THE MKSR	3-79
TABLE 3.13:	HISTORIC PROPERTY TYPES RECORDED IN THE MKSR BETWEEN 1975-1999	3-79
TABLE 3.14:	FUNCTIONAL SITE TYPES IN THE MKSR	3-81
TABLE 3.15:	SUMMARY OF ARCHAEOLOGICAL INVESTIGATIONS AT HALE POHAKU	3-81
TABLE 3.16:	HISTORIC PROPERTY TYPES IN THE UH MANAGEMENT AREA	3-83
TABLE 3.17:	TRADITIONAL CULTURAL PLACES ON MAUNAKEA	3-84
TABLE 3.18:	MAUNA KEA ACCESS ROAD LENGTH AND AREA	3-92
TABLE 3.19:	HAWAI`I ELECTRIC LIGHT FUEL MIX: 2016 CALENDAR YEAR*	3-97
TABLE 3.20:	SOLID WASTE GENERATED BY EXISTING MKSR FACILITIES	3-99
TABLE 3.21:	HAZARDOUS MATERIALS USED AND STORED AT OBSERVATORIES AND HALEPÕHAKU	3-100
TABLE 3.22:	RESIDENT POPULATION OF HAWAI'I ISLAND BY DISTRICT: 2000 AND 2010	3-103
TABLE 3.23:	RESIDENT POPULATION OF HAWAI'I ISLAND CDPS WITH 2010 POPULATION GREATER TH	IAN OR
	Equal to 2,000	
TABLE 3.24:	SELECTED LABOR FORCE CHARACTERISTICS: HAWAI'I ISLAND 2011-2015	3-105
TABLE 3.25:	HAWAI'I COUNTY JOBS EXISTING & FORECAST BY SECTOR AND TYPE: 2010–2040	3-105
TABLE 3.26:	TOTAL LOCAL EXPENDITURES	3-108
TABLE 3.27:	TOTAL LOCAL EXPENDITURES BY INDUSTRY	3-110
TABLE 3.28:	HAWAI`I ISLAND PUBLIC SCHOOLS	3-112

ACRONYMS AND ABBREVIATIONS

ACRONYMS AND ABBREVIATIONS

<u>Acronyms</u>	Meaning
BLNR	Board of Land and Natural Resources
BOR	Board of Regents
BTP	Burial Treatment Plan
Caltech	California Institute of Technology
CCC	Civilian Conservation Corps
CDUP	Conservation District Use Permit
CFHT	Canada-France-Hawai`i Telescope
CFR	Code of Federal Regulations
CIA	Cultural Impact Assessment
CMP	Comprehensive Management Plan
CRMP	Cultural Resources Management Plan
CSO	Caltech Submillimeter Observatory
dB	Decibels
DLNR	Department of Land and Natural Resources (State of Hawai`i)
DOFAW	Division of Forestry and Wildlife
EA	Environmental Assessment
EIS	Environmental Impact Statement
EISPN	Environmental Impact Statement Preparation Notice
EPA	Environmental Protection Agency
ESO	European Southern Observatory
GPS	Global Positioning System
HAR	Hawai`i Administrative Rules
HDOH	State of Hawai`i Department of Health
HDOT	State of Hawai`i Department of Transportation
HELCO	Hawaiian Electric and Light Company
HIBC	Hawai`i Island Burial Council
HRS	Hawai`i Revised Statutes
HVAC	Heating, Ventilating, and Cooling
ISMP	Invasive Species Management Plan
IfA	Institute for Astronomy
IRTF	Infrared Telescope Facility
JAC	Joint Astronomy Center
JCMT	James Clerk Maxwell Telescope
kV	Kilovolt
kW	Kilowatt
LLC	Limited Liability Company
MKMB	Mauna Kea Management Board
MKSR	Mauna Kea Science Reserve
MKSS	Maunakea Observatories Support Services
MSL	Mean sea level
MW	Megawatt
NAAQS	National Ambient Air Quality Standards
NAR	Natural Area Reserve
NASA	National Aeronautics and Space Administration
NAOC	National Astronomical Observatories of the Chinese Academy of Sciences
NAOJ	National Astronomical Observatory of Japan
NRAO	National Radio Astronomy Observatory
NREL	National Renewable Energy Laboratory

ACRONYMS AND ABBREVIATIONS

NRHP	National Registry of Historic Places
NRMP	Natural Resources Management Plan
NSF	National Science Foundation
OCCL	Office of Conservation and Coastal Lands
OEQC	Office of Environmental Quality
OHA	Office of Hawaiian Affairs
OMKM	Office of Mauna Kea Management
PCSI	Pacific Consulting Services, Inc.
RCRA	Resource Conservation and Recovery Act
SIHP	State Inventory of Historic Places
SHPD	State Historic Preservation Division
SHPO	State Historic Preservation Officer
SMA	Submillimeter Array
SRHP	State Registry of Historic Places
TCP	Traditional Cultural Property
TMK	Tax Map Key
TIO	TMT International Observatory
TMT	Thirty Meter Telescope
UH	University of Hawai`i
UKIRT	United Kingdom Infrared Telescope
USFWS	United States Fish and Wildlife Service
USGS	United States Geological Survey
UST	Underground Storage Tanks
VLBA	Very Long Baseline Array
VIS	Visitor Information Station
VOG	Volcanic smog

PREFACE

In December 2014, The University of Hawai'i (UH) issued an Environmental Impact Statement Preparation Notice (EISPN) for New Master Leases for Mauna Kea Science Reserve & Related Facilities & Easements. Its availability was announced in the January 8, 2015 edition of *The Environmental Notice*. UH held three public open houses during the document's 30-day public review period (February 2, 2015, Honolulu; February 4, 2015, Waimea; and February 5, 2015, Hilo). UH received fewer than 40 comments on the EISPN.

On May 26, 2015, Governor Ige issued a policy statement intended as a framework for addressing the issues regarding astronomy on Maunakea¹ that had been raised during the consultation process. The Governor's statement outlined 10 points that he felt would help UH improve its stewardship of Maunakea. One of the points was that UH "must restart the Environmental Impact Statement (EIS) process for its lease extension." Another of the points requested that UH voluntarily relinquish control over all of the land it leases on Maunakea that is not specifically needed for astronomy. This request was similar to Alternative 3 in UH's December 2014 EISPN, which would have resulted in the return of roughly 10,408 acres (out of a total of 11,307 acres) to the Department of Land and Natural Resources (DLNR).

In order to ensure that the EIS process is fully consistent with the Governor's guidance, UH is issuing this updated EISPN for their proposed future entitlement to lands on Maunakea for astronomy. With the issuance of this new EISPN, UH provides the general public, government agencies, and other interested parties the opportunity to provide their input to UH regarding this important issue. UH will collect input regarding the alternatives and the desired content of a Draft EIS which will disclose the potential impacts associated with the implementation of the identified alternatives. All comments are welcome; however, comments on the purpose, potential alternatives, resources in the area, and scope of the EIS are especially useful.

There are several differences between this revised EISPN and the previous document. The most significant is that the alternatives being considered have been modified. An alternative that results in UH returning at least 10,000 acres of its original leased area is now Alternative 2 (Alternative 1 is "No Action"). The alternative that would result in UH retaining possession of nearly the same area as the existing leases is now Alternative 3; it has been retained in order to seek input from the broader community.

¹ Maunakea is spelled as one word in this document because it is considered the traditional Hawaiian spelling (Ka Wai Ola, Vol. 25 No. 11). Maunakea is a proper noun, therefore spelled as one word in Hawaiian. This spelling is found in original Hawaiian language newspapers dating back to the late 1800s when the Hawaiian language was the medium of communication. In more recent years Maunakea has been spelled as two words, which literally mean "white mountain." Spelled as two words it is a common noun that could refer to any white mountain verses the proper name of this particular mountain on Hawai'i Island. The common "Mauna Kea" spelling is only used in this document where Mauna Kea is used as a proper name, such as the "Mauna Kea Science Reserve."

All other place names in this document are spelled per the standards of the Hawai'i State Board on Geographic Names.

EXECUTIVE SUMMARY

The University of Hawai'i (UH) holds the following general leases for lands on Maunakea:

- General Lease S-4191, for the Mauna Kea Science Reserve (MKSR; TMK 4-4-015:009), which expires December 31, 2033. The leased area is roughly 11,288 acres. The astronomical observatories, telescopes, and antennas on Maunakea are all within this leased area.
- General Lease S-5529 for Halepōhaku, the roughly 19-acre mid-level facility (TMK 4-4-015:012) at roughly 9,200 feet above sea level, which expires in 2041. The Halepōhaku facilities include the Onizuka Center for International Astronomy, a Visitor Information Station (VIS), construction workers' cabins, and the historic stone cabin facilities.

The two leased areas are connected by Grant of Easement S-4697 to UH, a roughly 71-acre non-exclusive easement for the Mauna Kea Access Road (Access Road).

The Maunakea *Comprehensive Management Plan* (CMP), approved by the Board of Land and Natural Resources (BLNR) in April 2009, provides the management framework for the UH Management Area and addresses scientific (including astronomical), natural, and cultural resources. The UH Management Area includes the lease and easement areas discussed above plus a 400-yard wide strip on either side of the Access Road but excluding areas within the Mauna Kea Ice Age Natural Area Reserve (NAR).

Objective

In order to carry out its ongoing management responsibilities and to allow continued observation of Maunakea's astronomical resources, UH must obtain new authorization that allows it to continue to use portions of the mountain for astronomical purposes beyond the date when its present leases expire. The authorization that UH is seeking will allow the continuance of cutting edge astronomy research on Maunakea only within the areas where it has already been approved. UH will continue its existing policy of re-using existing facilities and sites, and decommissioning and restoring sites and facilities that are no longer needed.

UH has also identified the following four reasons for requesting new entitlements:

- 1. The need to address internal changes made by UH in how it manages lands on Maunakea;
- 2. The need to reflect management actions and reporting requirements adopted by the BLNR;
- 3. To assist in implementing legislation concerning the Maunakea lands managed by UH; and
- 4. To provide the basis for developing sublease agreements with current and potential future astronomy projects.

Alternatives Being Considered

This Environmental Impact Statement Preparation Notice (EISPN) describes the alternatives that UH is planning to evaluate in detail in the Environmental Impact Statement (EIS) that it will prepare in support of its request; they include:

- Alternative 1 No Action. This alternative would occur if UH's request for new authorization to use lands on Maunakea is either denied or not acted on. In this scenario, the two existing leases would remain in effect until the December 31, 2033 expiration date of General Lease S-4191 for the summit area. UH and its sublessees would decommission their facilities and restore the decommissioned sites per the terms of the master lease or subleases and of the CMP no later than the end of 2033. At that time the land would be returned to full Department of Land and Natural Resources (DLNR) jurisdiction and UH would discontinue maintenance of the access road and any remaining Halepohaku facilities. DLNR would consider proposed land uses and activities within the former UH lease area per applicable Conservation District rules.
- Alternative 2 Continued use of Reduced Area. In this alternative, UH would be • granted an entitlement to a roughly 640-acre portion of Maunakea and complete control and management of roughly 10,738 acres that UH currently leases would revert to DLNR. The 640 acres that UH retains would be contiguous and include: (a) roughly 550 acres in the current MKSR, including roadways and all astronomy facilities; (b) the roughly 71 acres currently under the road easement; and (c) the 19-acre Halepōhaku parcel. UH would be entitled to use and manage this entire 640-acre area through either: (i) a new master lease, (ii) an executive order, or (iii) other authorization. The existing master leases and the road easement would be terminated at the same time the new entitlement is executed. The present astronomical and other uses of the entitled lands would continue and be governed by applicable regulations (e.g., Conservation District Use Permits (CDUPs), the BLNR-approved CMP, Conservation District rules and regulations, administrative rules for Maunakea promulgated by UH, etc.).
- Alternative 3 Continued Use of All Existing Areas. Under this alternative UH would be granted a new entitlement to the areas it now holds via lease or easement. The land would be contiguous and include: (a) the approximately 11,288-acre MKSR; (b) the roughly 71 acres currently under the road easement between the MKSR and Halepohaku, and (c) the 19-acre Halepohaku parcel. Similar to Alternative 2, UH would be entitled to use and manage this area through either: (i) a new master lease, (ii) an executive order, or (iii) other authorization. The existing master leases and road easement would be terminated at the same time the new entitlement is granted. The use of the entitled lands during the term of the approval would be governed by the same rules and regulations as Alternative 2.

The amount of land that would be entitled to UH under Alternative 2 is less than 6 percent of the land that it currently leases, while the amount entitled to UH under Alternative 3 would be approximately 0.6 percent more than it currently leases.²

 $^{^{2}}$ This is due to the inclusion of the access road, which is presently a non-exclusive easement in favor or UH.

Foreseeable Astronomy Uses under a New UH Entitlement

The astronomical uses would be identical under both Alternative 2 and 3 and any of the entitlement options. UH's goal is to reduce the number of observatories in the summit region while maintaining Maunakea's status as the Northern Hemisphere's pre-eminent center for ground-based astronomy research and education. Either of the two Action Alternatives would allow it to achieve this goal; the "No Action Alternative" would not. Potential astronomy uses over the foreseeable future (i.e., the next 30 years) could include: (*i*) continued operation of existing observatories; (*ii*) modernization of existing facilities; and (*iii*) recycling of existing observatory sites by installing new equipment and/or replacing the existing facilities with new ones within existing sublease parcels. New agreements between UH and parties having uses within the entitled area would be required for those who wish to continue their uses beyond 2033.

Observatories would also be decommissioned periodically as their useful life or entitlements comes to an end. It is not possible to predict the future of each observatory and site over the life of a new land entitlement with certainty. However, based on the information presently available to it, the Institute for Astronomy (IfA) has provided the following estimates:

- The newer observatories, such as Thirty Meter Telescope (TMT), if constructed, Keck, Subaru, and Gemini, will continue to operate without major changes for 30 or more years (i.e., at least through 2050).
- Some older observatories, such as Canada-France-Hawai'i Telescope (CFHT), the NASA Infrared Telescope Facility, and the UH 2.2m telescope, will be modified or recycled with modern telescopes with larger optics in domes similar in size to those of the existing facilities.
- Some older observatories will be decommissioned. Prior to the TMT being operational, the California Institute of Technology (Caltech) Submillimeter Observatory (CSO), United Kingdom Infrared Telescope (UKIRT), and UH Hilo Hōkū Ke'a are expected to be decommissioned. Prior to 2033, the Very Long Baseline Array (VLBA) antenna, one of the other submillimeter observatories (James Clerk Maxwell Telescope (JCMT) or SMA), and/or potentially other observatories would be decommissioned.

Under all of the action alternatives UH will continue to maintain other infrastructure, such as the Mauna Kea Access Road and utilities, at the level required for efficient operations of the observatories and support facilities. The facilities at Halepōhaku might continue to be maintained much as they are, but improvements that would allow better vehicular access, additional parking, and expansion of the VIS are likely.

Other Uses under a New UH Entitlement

As provided for in the CMP, other uses, including cultural practices and hiking to name a few activities, would continue to be allowed within the area that the University would manage. As is the case today, UH would continue to collect input regarding the appropriate scope and management of these uses. UH values input from the Mauna Kea Management Board (MKMB), the Office of Mauna Kea Management (OMKM), Kahu Kū Mauna, and public and private stakeholders. Such input will continue to inform UH's decision making regarding administrative rules, CMP updates, and other actions. Currently the CMP, specifically the

Public Access Plan, provides a set of principles and policies to guide the University concerning public and commercial activities.³ The University would continue to provide for the public's right to access Maunakea while (*i*) protecting its natural, cultural, and scientific resources; (*ii*) managing its responsible use; and (*iii*) protecting public health and safety.

Management under a New UH Entitlement

DLNR would retain ultimate management authority over all state-owned land on Maunakea, including all areas leased by or otherwise entitled to UH. Various rules and regulations govern both UH's and DLNR's use and management of the lands, including the Conservation District rules (Hawai'i Administrative Rules (HAR) Chapter 13-5) because all of UH's historically leased lands and requested new entitlement lands are within the Conservation District, Resource Subzone. Therefore, any new or modified uses within the UH entitlement area and area returned to DLNR control, if any, would require a CDUP.

UH Entitlement Area

Within the area that UH would be entitled to under either of the action alternatives, UH would continue to perform certain management activities as provided for in the CMP or such other plans as the BLNR might subsequently specify. UH anticipates that these activities will include at a minimum, ongoing study, monitoring, and protection of resources within the entitlement area. Some other responsibilities which UH anticipates it may continue to have for the entitlement area include the monitoring of archaeological resources, monitoring and control of invasive species, and managing commercial tour access. However, it recognizes that DLNR may choose to assume certain management responsibilities consistent with its mission.

UH would enter into new agreements with third parties with uses in the UH area. The terms of those agreements would require greater annual payments than the current agreements do as well as compliance with the *Decommissioning Plan*. Under the new master lease entitlement option, BLNR would have to consent to any subleases proposed by UH. Under the executive order option the UH Board of Regents (BOR) would have final authority over the terms of agreements between UH and third parties; the BLNR would not be required to consent to such agreements.

Area Returned to DLNR under Alternative 2

DLNR would manage the formerly UH-leased lands returned to it under Alternative 2 under management standards that are anticipated to be generally consistent with the existing CMP unless/until the Department develops and BLNR approves a management plan that supersedes the CMP.

It has long been the BLNR's policy to protect the astronomical research value of Maunakea by prohibiting uses that might interfere with astronomy. Accordingly, Alternative 2 assumes that the BLNR would continue such limits on the lands that UH would no longer manage under Alternative 2. Incompatible uses which UH anticipates BLNR will exclude from the land that UH surrenders under this alternative include activities that could generate physical

³ The guiding principles of the *Public Access Plan* include preserving and protecting traditional and customary rights of Native Hawaiians and managing access based on the objective analysis of public activity data, information collected to monitor the status of resources, and the documented impacts associated with public activities.

or electromagnetic interference with observatory operations, including activities that could (*i*) generate airborne dust and aerosols, such as mining or off-road vehicle use; (*ii*) involve placement of streetlights, spotlights, or a concentration of other outdoor lights; and (*iii*) generate other sources of electromagnetic radiation, such as cellular telephone towers, microwave relay stations, or other radio equipment.

BLNR would have discretion to lease lands no longer leased to UH under Alternative 2 to other parties for allowable uses under Conservation District Use regulations and, if BLNR agrees, are not incompatible with UH's uses.

Scope of Environmental Impact Statement

Issuance of a new entitlement (whether by lease, executive order, or other authorization) would allow astronomical uses and UH's management of specified areas on Maunakea to continue for a substantially longer period than would be the case if it is not granted. Each of the three alternatives has the potential to substantially affect the economic welfare of the community. UH's and its partners uses would continue on lands that are habitat for rare species. They also affect scenic vistas and view planes identified in county or state plans. In view of this, UH has, in consultation with the DLNR, determined that the proposed action could have potentially significant impacts and that these should be evaluated and discussed by preparing an EIS.

The portions of Maunakea historically leased and/or managed by UH have been thoroughly studied and documented. Intensive investigations and research concerning historic properties, biological resources, geologic features, water resources, economic activity, and aesthetics among others have been conducted. Therefore, no new intensive field studies are planned during the preparation of the EIS. Cultural practices in the area have also been documented as part of the CMP and other previous planning efforts; the EIS will refer to those studies and a Cultural Impact Assessment (CIA) will also be conducted specifically for the proposed action. The impacts-on/associated-with each of these resources/subjects if a new entitlement is issued will be evaluated in the EIS. The impacts associated with the No Action Alternative will be discussed in the same level of detail as the Action Alternatives.

1 PURPOSE AND NEED

1.1 INTRODUCTION AND OVERVIEW

1.1.1 EXISTING UH LEASES AND EASEMENT

The Board of Land and Natural Resources (BLNR) established the Maunakea Science Reserve (MKSR; TMK 4-4-015:009) and leased it to UH in 1968 for a period of 65 years (General Lease S-4191, which expires December 31, 2033). This General Lease is referred to as a "master lease" because UH has entered into subleases with various entities for the development and operation of observatories within the MKSR with the approval of the BLNR. Since 1981, when the BLNR transferred approximately 2,033 acres out of the MKSR to form the Mauna Kea Ice Age Natural Area Reserve (NAR), UH's lease has covered 11,287.854 acres (Figure 1-1). Eight optical and/or infrared observatories are currently present in the MKSR. With the exception of the W. M. Keck observatory, which houses two telescopes, each optical/infrared observatory consists of a single telescope. The MKSR also hosts three submillimeter observatories and a radio antenna.

In addition to the master lease over the land that comprises the MKSR, UH also leases 19.261 acres of land (TMK 4-4-015:012) for what it refers to as its Halepōhaku Mid-Level Facilities (Figure 1-1). Situated at an elevation roughly 9,200 feet above sea level, the Mid-Level Facilities comprise: food and lodging facilities for astronomers, observatory staff, and construction workers (when needed); a utility and maintenance facility; and a Visitor Information Station (VIS). Within the leased area there are also two stone cabins constructed by the Civilian Conservation Corps in the 1930s. The University's lease of the land on which the mid-level facilities are located expires on February 27, 2041.

The areas under General Leases S-4191 and S-5529, the MKSR and Halepōhaku, respectively, are connected by Grant of Easement S-4697, a 70.798-acre non-exclusive road easement in favor of UH for the Mauna Kea Access Road (Figure 1-1). The portions of the existing Mauna Kea Access Road that are in the easement and in the MKSR, were improved in the late 1980's.

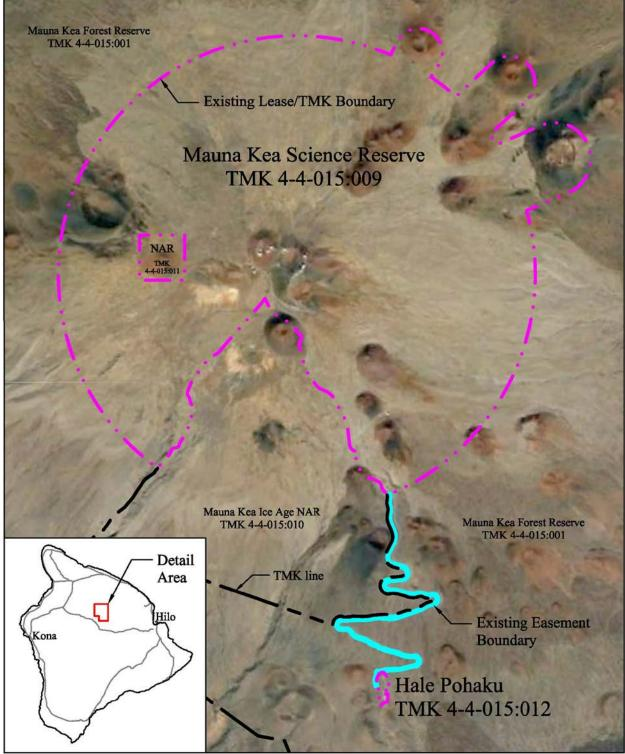
1.1.2 MAUNAKEA MANAGEMENT

Commencing with the establishment of General Lease S-4191 in 1968, UH and the Department of Land and Natural Resources (DLNR) have jointly managed the leased land. The BLNR has retained ultimate management responsibility and authority, but most day-today responsibilities are fulfilled by UH as provided in BLNR-approved plans. Over the years there have been a number of plans prepared, approved, and implemented for the management of UH's Maunakea lands. In addition, various rules and regulations govern the use and management of the lands, including the Conservation District rules (Hawai'i Administrative Rules (HAR) Chapter 13-5) because all of UH's leased lands are within the Conservation District.

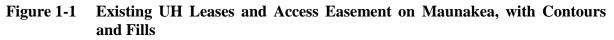
Since UH received Conservation District Use Permit (CDUP) HA-1573 in 1985, which was based on the *Mauna Kea Science Reserve: Complex Development Plan*, the "UH Management Area" has included: (*i*) the MKSR; (*ii*) Halepōhaku; (*iii*) the access road non-

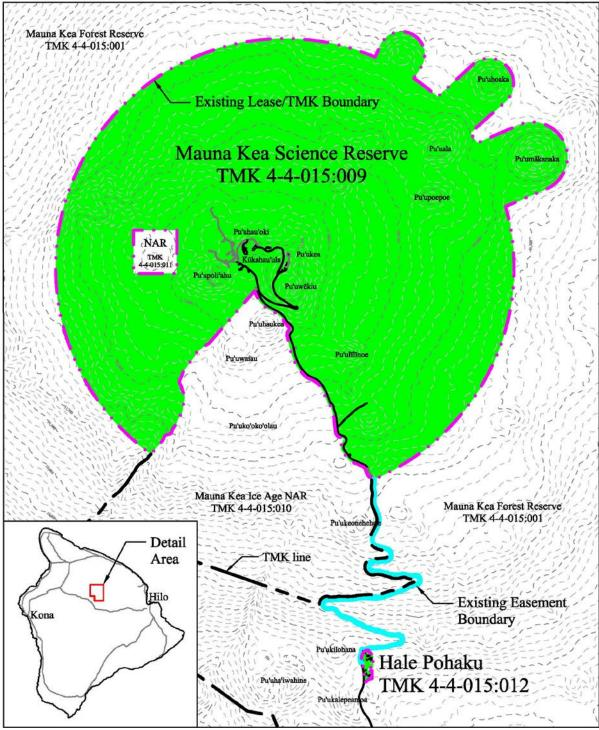
exclusive easement; and (iv) a 400-yard wide strip on either side of the access road but excluding areas within the NAR (Figure 1-2).

Figure 1-1 Existing UH Leases and Access Easement on Maunakea



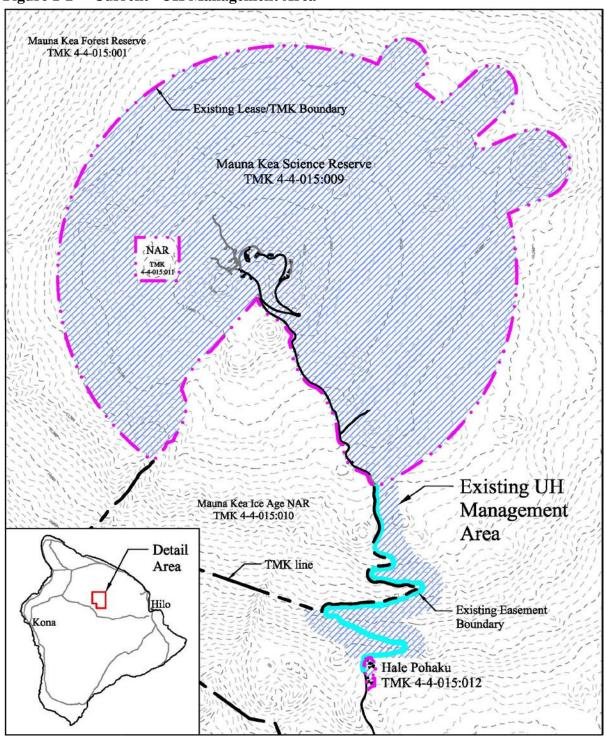
Source: University of Hawai'i and Google Earth





Source: University of Hawai'i

PURPOSE AND NEED





Source: University of Hawai`i

UH has expanded its management objectives for the UH Management Area over the years to include many factors in addition to astronomical research. The Maunakea *Comprehensive Management Plan* (CMP)⁴, approved by the BLNR in April 2009, provides the current

⁴ While ultimate authority over the management of the MKSR is retained by the BLNR, certain responsibilities are performed by UH as provided in the BLNR-approved CMP and its subplans (*Cultural Resources Management Plan*,

management framework for the UH Management Area and addresses scientific (including astronomical), natural, and cultural resources.

The current CMP calls for it to be reviewed and revised every five years, and that this process should include consultation with federal and state agencies and the local community, to inform stakeholders on program progress, and to gather input on changes or additions to management activities. This mandated review and revision of the CMP is ongoing.

UH will continue to seek input regarding its use and management of Maunakea. UH values input from the Mauna Kea Management Board (MKMB), the Office of Mauna Kea Management (OMKM), Kahu Kū Mauna, the County of Hawai'i, and other public and private stakeholders. Stakeholder input will continue to inform UH's stewardship and decision making regarding administrative rules, CMP updates, and other actions.

1.1.3 2013 REQUEST FOR NEW MASTER LEASES AND RELATED EASEMENT

UH is seeking to replace its existing leases well before they expire to ensure a stable operating environment for the observatories. In a letter dated August 22, 2013, the UH Board of Regents (BOR) requested the mutual cancellation of the existing leases for MKSR (General Lease No. S-4191) and the Halepōhaku mid-level facilities (General Lease No. S-5529), and the issuance of new 65-year leases for the premises. At the same time, it asked that Grant of Easement No. S-4697 covering the Mauna Kea Access Road be amended so that it would be coterminous with the new general lease. In that letter the BOR indicated that it has authorized UH Hilo to work with DLNR regarding the terms and conditions of the agreement but that the BOR retained decision-making authority over any agreement.

As discussed in the Preface, the situation has changed since UH made its original request in 2013 and UH released the original EISPN regarding the lease request. Consequently, the alternatives outlined in this document are substantially different from that requested in 2013 and those described in the earlier EISPN, both in terms of the area being considered (contiguous reduced area or contiguous existing area) and entitlement vehicle (lease, executive order, or other authorization).

1.2 OBJECTIVES OF THE PROPOSED ACTION

The operators of the existing observatories within the MKSR must constantly modify and upgrade the equipment within their facilities in order to continue conducting cutting-edge research. This involves making capital investment decisions that are only possible if there are assurances that the improvements can remain in place over many years. The term remaining in UH's master lease (to which sub-leases from UH to the observatory operators are tied) has now become so short (about a decade from the year in which decommissioning could have to begin in order to be completed by the end of 2033) that several have approached the University with requests to continue their subleases past the present end dates. If it is to reply positively to these requests and to allow new entities to conduct research on sites that are no longer needed by existing users, UH must obtain a new

Natural Resources Management Plan, Public Access Plan, and Decommissioning Plan. These serve as the BLNR-approved management documents for land use and activities within the MKSR. In this document the "CMP" includes the CMP document and its four subplans.

entitlement so that it can extend the term of and/or change the holders of its existing sublease agreements that allow observatories to operate on Maunakea. The same kind of authorization is needed to allow continuation of the University's own activities in facilities that are under its direct control (e.g., the UH 2.2-meter telescope). Without such an authorization, astronomical use of Maunakea may decline and eventually cease, preventing continued productive use of Maunakea's unique viewing environment.

Thus, simply stated, the primary purpose for requesting a new entitlement at this time is to allow UH to maintain a physical and administrative environment that will promote the continuance of cutting-edge astronomical research on Maunakea in areas where it has already been approved. Issuance of such an entitlement will allow continued operation and regular upgrading of some of the existing operations in the summit region of Maunakea and accommodate potential development of new facilities on sites that have been previously disturbed and are already being used for astronomical research. At the same time, the University's commitment to re-use existing facilities and sites and to decommission/ renaturalize sites that are no longer needed will fully comply with the mandates of the CMP.

The benefit anticipated by UH in requesting a new entitlement is summarized in the August 22, 2013, letter from Mr. John Holzman, then Chair of the UH Board of Regents, to BLNR in which UH identified the following four reasons for requesting new entitlements:

- 1. The need to address internal changes made by UH in how it manages lands on Maunakea;
- 2. The need to reflect management actions and reporting requirements adopted by the BLNR;
- 3. To assist in implementing legislation concerning the Maunakea lands managed by UH: and
- 4. To provide the basis for developing sublease agreements with current and any potential future telescope projects.

On May 26, 2015, Governor Ige issued a policy statement outlining a framework for addressing issues that had been raised by those protesting the construction of the Thirty Meter Telescope. The Governor's statement outlined 10 points that he felt would help improve stewardship of Maunakea. The Governor's statement (see Table 1.1) followed the publication of the original EISPN (dated December 2014) regarding a new lease. The following lists the Governor's points applicable to the proposed action, how UH has responded to date, and how UH's proposal addresses them.

	U		0
No.	May 26, 2015, Governor Ige statement	June 1, 2015, UH President Lassner and UH Hilo Chancellor Straney statement	Proposed Action Objectives
2	"The University must formally and legally bind itself to the commitment that this [the TIO site] is THE last area on the mountain where a telescope project will be contemplated or sought."	"The Thirty Meter Telescope (TMT) will be the last new observatory site developed on Maunakea. Any new observatories may only be placed on existing sites." Both of these conditions are included in the BLNR-approved CMP's Decommissioning Plan.	As stated in the original EISPN and above, the primary objective of maintaining a physical and administrative environment that will allow the continuance of cutting edge astronomy research on Maunakea can occur in harmony with UH's commitment to accommodate all potential development of new facilities on previously disturbed sites.
3	"The University must decommission as many telescopes as possible with one to begin this year and at least 25% of all telescopes gone by the time TMT is ready for operation."	"On May 28, the Caltech Submillimeter Observatory announced it will end operations in September 2015. They will be the first observatory to implement the Decommissioning Plan." "By the end of 2015 we will present an implementation plan for the removal of 25 percent of the summit observatories and the restoration of the sites by the time TMT is ready for operation."	As stated in the original EISPN and above, the primary objective of maintaining a physical and administrative environment that will allow the continuance of cutting edge astronomy research on Maunakea and UH's commitment to decommission certain facilities and restore impacted sites are complementary.
4	"The University must restart the EIS process for its lease extension including a full cultural impact assessment as part of that process."	"We will restart the Environmental Impact Statement process for our new lease, enabling us to include additional options for consideration."	This EISPN represents the restarting of the EIS process.
7	"I am asking that the University substantially reduce the length of its request for a lease extension. We need to ensure that the stewardship of the mountain is revisited in an appropriate period and we all need to take another look at activities on the mountain in mid-century."	"We will restart the EIS process for our new lease, enabling us to include additional options for consideration The requested term of the new lease will be substantially less than a 65-year extension."	The primary objective of maintaining a physical and administrative environment that will allow the continuance of cutting edge astronomy research on Maunakea can occur under an agreement within a term of less than 65 years. However, UH believes that a term measurably shorter than 50 years would not provide a planning and investment horizon sufficient to achieve the primary objective. Therefore, UH anticipates requesting a term of 60- 65 years from the inception of the new authorization, to accommodate the construction period and useful life of TMT if constructed as planned

Table 1.1 Summary of Relevant Positions from Governor Ige's Statement

PURPOSE AND NEED

No.	May 26, 2015, Governor Ige statement	June 1, 2015, UH President Lassner and UH Hilo Chancellor Straney statement	Proposed Action Objectives
10	"Finally, I am asking the University to make a good faith effort to revisit the issue of greater payments by the existing telescopes now as well as requiring it in the new lease."	"We will discuss with our sublessees the level of their investments in the operational and stewardship costs for the Mauna Kea Science Reserve as well as sublease payments under a new master lease."	As stated in the original EISPN and above, UH's purposes include "to provide the basis for developing sublease agreements with current and any potential future telescope projects."

1.3 PURPOSE OF THIS DOCUMENT

Issuing a new master lease, Executive Order, or other authorization to UH requires the BLNR to take an action that is subject to Chapter 343, Hawai'i Revised Statutes (HRS) and its implementing regulations HAR § 11-200. Chapter 343, HRS, establishes a system of environmental review intended to ensure that decision-makers consider environmental objectives in concert with the economic and technical objectives.

UH decided that it will meet its Chapter 343 obligations by preparing an EIS. UH previously issued an EISPN (dated December 2014) in accord with that decision and held three public open houses in February 2015 during the document's 30-day public review period. This document is being issued in accord with the Governor's request that UH reissue the EISPN associated with astronomical uses beyond 2033.

As stated in the Preface, since the publication of the December 2014 EISPN, the level of interest has grown and perspectives regarding continuing astronomy have changed. Based on those changes and the Governor's statement discussed in Table 1.1, UH chose to revise and reissue this EISPN to provide the general public, government agencies, and other interested parties, an additional opportunity to provide their input to UH. This updated EISPN facilitates public input by providing a detailed description of the alternatives that UH is now considering, identifying the <u>kinds</u> of environmental consequences which it believes each of these alternatives is likely to cause, and describing the specific analyses that it intends to conduct in order to be able to characterize the environmental effects of each alternative.

2 ALTERNATIVES CONSIDERED

2.1 INTRODUCTION

HAR § 11-200-17 addresses the content requirements of environmental impact statements. Subsection §11-200-17(f) states:

The draft EIS shall describe in a separate and distinct section alternatives which could attain the objectives of the action, regardless of cost, in sufficient detail to explain why they were rejected. The section shall include a rigorous exploration of the environmental impacts of all such alternative actions. Particular attention shall be given to alternatives that might enhance environmental quality or avoid, reduce, or minimize some or all of the adverse environmental effects, costs, or risks. Examples of alternatives include:

- 1. The alternative of no action;
- 2. Alternatives requiring actions of a significantly different nature which could provide similar benefits with different environmental impacts;
- 3. Alternatives related to different designs or details of the proposed action which would present different environmental impacts;
- 4. The alternative of postponing action pending further study; and
- 5. Alternative locations for the proposed project.

In order to achieve the objectives described in Chapter 1, UH needs authorization to use enough land in the summit region to accommodate the existing and approved astronomical facilities and activities. Moreover, the authorization must be of sufficient duration and contain sufficient user assurances that the University and its sublessees are confident that they will be able to operate their facilities and conduct their research activities over several decades.

In accordance with HAR § 11-200-17(f), the EIS will address the following three alternatives in detail:

- 1. <u>No Action</u>. This alternative would occur if UH's request for new authorization to use lands on Maunakea is either denied or not acted on. In this scenario, the two existing leases would remain in effect until the December 31, 2033, expiration date of the lease for the summit area. UH and its sublessees would decommission their facilities and restore the decommissioned sites per the terms of the master lease, subleases, and the CMP no later than the end of 2033. This alternative is discussed first because UH feels it provides the clearest and most compelling explanation of the need for the proposed action.
- 2. <u>Continued use of Reduced Area</u>. In this alternative, UH would be granted an entitlement to a roughly 640-acre portion of Maunakea and complete control of roughly 10,738 acres that UH currently leases would revert to DLNR. The acreage that UH would be entitled to use and manage would be contiguous and include: (a) roughly 550 acres in the current MKSR, including roadways and all astronomy facilities; (b) the roughly 71 acres currently under the road easement; and (c) the roughly 19-acre Halepōhaku parcel. UH would be entitled to use and manage this area through (i) a new master lease, (ii) an executive order, or (iii)

other authorization. The existing master leases and road easement would be terminated at the same time the new entitlement is completed.

3. <u>Continued use of Existing Area</u>. UH would be granted a new entitlement to the areas it now holds leases or easements over. The land would be contiguous and include: (a) the roughly 11,288-acre MKSR; (b) the roughly 71 acres currently under the road easement between the MKSR and Halepōhaku, and (c) the roughly 19-acre Halepōhaku parcel. Similar to Alternative 2, UH would be entitled to use and manage this area through either a new master lease, an executive order, or other authorization. The existing master leases and road easement would be terminated at the same time the new entitlement is completed.

Prior to settling on these three alternatives for detailed consideration, UH considered and rejected a number of other possibilities. Those are discussed in Section 2.6.

2.2 ALTERNATIVE 1: NO ACTION

While the No Action Alternative, i.e., denial of the University's request for a new long-term lease, would not allow it to meet any of the objectives of the proposed action described in Section 1.2, HRS Chapter 343 and HAR § 11-200 require that it be discussed in the same depth as the Action Alternatives. However, because UH feels it provides the clearest and most compelling explanation of the <u>need</u> for the proposed action, the No Action Alternative is presented first.

This section is divided into the following parts:

- Section 2.2.1 discusses the activities likely to occur on the land that UH presently leases and/or possesses easement for between now and the end of 2033.
- Section 2.2.2 describes the way in which the land that reverts to full DLNR control would be used and managed once UH is no longer responsible.

2.2.1 ACTIVITIES DURING REMAINING TERM OF THE EXISTING LEASES

2.2.1.1 The Summit Region, TMK 4-4-015:009, the MKSR

Under the No Action Alternative, the existing master lease (S-4191) of TMK 4-4-015:009, the MKSR, would continue in effect through the end of 2033. Under the existing lease terms, BLNR can terminate the agreement before that date only in the event that: (*i*) UH fails to comply with the lease terms and conditions, or (*ii*) UH abandons or fails to use the lands as a scientific complex for a period of two years. All of the present sublessees have the right to continue their activities through the end of their present agreements (December 31, 2033) unless they are fully compensated for early termination.

Under the terms of the existing master lease, all of the astronomical facilities that are present within the MKSR must be decommissioned by the date the master lease terminates. The manner in which observatories would close as the master lease and subleases draw to a close is governed by the CMP's *Decommissioning Plan* (UH, January 2010). The CMP notes that the existing subleases specify terms for the disposition of observatory facilities in the event of termination or expiration of tenancy. Sublessees are obligated to UH to comply with only their existing sublease terms (see Table 2.1); in general, those terms require that they either:

- 1. Remove the facilities and restore the property at their expense;
- 2. Sell the facilities to the University or to a third party approved by the UH BOR and the Chair of the BLNR; or
- 3. Surrender the facilities to UH upon approval of the UH BOR and the Chair of BLNR.

As described in the CMP's *Decommissioning Plan*, decommissioning entails the removal of the facility and restoration of the observatory site to either "even grade" or "original condition." The subleases do not state whether removal means complete removal of all facilities and infrastructure. However, any decommissioning obligations not fulfilled by the sublessees would remain the responsibility of the University. Hence, the impact analysis presented in the EIS for the No Action Alternative will assume that all of the existing facilities will be closed and the sites restored per the terms of the approved *Decommissioning Plan*.

Facility	Sublessee	Sublease Terms Regarding Decommissioning
UHH Hōkū Keʻa Telescope	UH owned, no sublease	Remove or dispose of by UH at the expiration or sooner termination of the lease, unless BLNR Chair approves facilities remaining in place.
UH 2.2-m Telescope	UH owned, no sublease	Same as UHH Hökū Ke'a Telescope.
United Kingdom Infrared Telescope (UKIRT)	UH owned, no sublease	Same as UHH Hōkū Ke'a Telescope.
NASA Infrared Telescope Facility (IRTF)	NASA	Surrender to UH subject to approval of UH and BLNR Chair or removal of facilities and restoration of property at expense of sub- lessee. The minimum period of advance notice for terminating sublease in writing by sublessee is not specified.
Canada-France- Hawai`i Telescope (CFHT)	Canada-France-Hawai`i Telescope Corporation	Same as NASA except that sublease has provision that allows termination by sublessee with six (6) months' notice.
W. M. Keck Observatory I	Caltech	(1) Removal of facilities and restoration of property at expense of Caltech; (2) sale to UH; (3) sale to a 3rd party, contingent upon the execution of a new Sublease and operating and site development agreement between the 3rd party and UH; (4) surrender in place. Options 2, 3, and 4 require approval of UH and DLNR. If none of these options are available, option 1 must be completed within 1 year of termination. Sublease has provision that allows termination by sublessee with two (2) years notice.
W. M. Keck Observatory II	Same as Keck I	Same as Keck 1
Subaru Telescope	National Astronomical Observatory of Japan (NAOJ).	Same as Keck 1 except NAOJ is responsible.
Gemini North Telescope	US National Science Foundation (NSF)	Same as Keck 1 except NSF is responsible.
Caltech Submillimeter Observatory (CSO)	Caltech	Same as Keck 1.
James Clerk Maxwell Telescope (JCMT)	UH owned, no sublease	Same as UH Hōkū Ke'a Telescope
Submillimeter Array (SMA)	Smithsonian Astrophysical Observatory/Taiwan	Same as Keck 1 except SAO is responsible.

Table 2.1	Existing Facilities and Decommissioning Terms
-----------	--

ALTERNATIVES CONSIDERED

Facility	Sublessee	Sublease Terms Regarding Decommissioning
Very Long Baseline Array (VLBA)	US National Radio Astronomy Observatory (NRAO) and Associated Universities Inc.	Same as Keck 1 except NRAO is responsible and sublease provision for termination by sublessee has one-year notice (instead of 2).
Thirty Meter Telescope International Observatory (TIO)	TMT International Observatory LLC	Upon termination or expiration of this Sublease, Sublessee shall, at Sublessor's sole option and at Sublessee's sole cost and expense either (a) surrender the land with all improvements to UH along with the necessary funds to decommission the facilities and restore the land in accordance with the CMP or (b) decommission and remove the facilities and restore the land in accordance with the CMP and with the approval of Lessor. The existing agreement includes financial assurance mechanisms to ensure that adequate funding will be available to meet decommissioning and restoration obligations.
Source: University of Hawai'i		

While there is no legal mandate that will force most observatories to close prior to 2033,⁵ the relatively short term remaining in the MKSR master lease is likely to forestall capital investment in entirely new facilities and discourage investment in the equipment needed to keep the existing facilities functional and competitive through the complete term of the existing lease and subleases. Hence, the absence of a new master lease is likely to cause astronomical use of the mountain to begin to decline long before the existing master lease terminates. The exact closure scenario that will be used for the purpose of the EIS in the absence of a new master lease is still being developed in coordination with the individual facility operators. However, in general it can be said that Caltech Submillimeter Telescope (CSO) and UH Hōkū Ke'a Telescope are likely to complete the decommissioning process by or soon after 2020, while the others would be decommissioned in the 2024-2033 time frame.

2.2.1.2 Mid-Level Facility, TMK 4-4-015:012, Halepōhaku

Under the No Action Alternative, the existing master lease for Halepōhaku (Figure 2-1), could remain in effect through the end of 2041. However, as the University would have no further use for the facilities that are located there if astronomical activities in the summit region were to cease, it is almost certain that UH would continue to utilize Halepōhaku only until most or all of the astronomical facilities in the summit region close. At that point the University would likely take advantage of the early termination provisions in lease S-5529 and surrender possession to the BLNR. Under the terms of the lease, the property would either be returned to the BLNR with the then-existing facilities intact or BLNR could require UH to remove some or all the improvements prior to its return. UH would maintain the facilities until the point of lease termination so that they can be used by observatory staff and by workers involved in the decommissioning process. Consequently, they would be usable up until the time of surrender.

The DLNR Land Division has indicated that as the surrender date approaches, it will determine the remaining useful life of the facilities and the opportunities for alternate uses. If it concludes that such uses are viable, the BLNR could accept the facilities. Should the Land Division conclude that no such alternate uses are likely to be viable, it would ask UH to remove the facilities.

⁵ The Conservation District Use Permit approved by the Board of Land and Natural Resources for the Thirty Meter Telescope includes a condition requiring UH to decommission three observatories earlier than 2033.

Notwithstanding this ultimate fate, it is likely that UH would make some improvements to its Halepōhaku facilities over the near term even if a new entitlement is not granted. The one that is currently foreseen is possible improvements to vehicular access and parking near the Visitor Information Station (VIS), which is discussed in the *Final Environmental Assessment: Infrastructure Improvements at Maunakea Visitor Information Station* (UH Hilo, August 2017). It is possible that additional small-scale improvements could be made as well, if needed, to address public health and safety, support ongoing programs, and/or for other mission-critical purposes, but the nature of such improvements is not known at this time and will not be addressed in the EIS.

2.2.1.3 <u>Mauna Kea Access Road and Utilities</u>

UH is responsible for maintaining the infrastructure within the UH Management Area, including the Mauna Kea Access Road within the Grant of Easement S-4697 and the MKSR (see Figure 1-1). Maunakea Observatories Support Services (MKSS) is currently responsible for maintaining the Access Road, and the University is proceeding on the assumption that will continue to be the case until astronomy uses in the MKSR cease. The County of Hawai'i maintains the access road from Daniel K. Inouye Highway to Halepōhaku. UH and the utility providers are responsible for maintaining the utilities within the easement between the Hawaiian Electric Light Company (HELCO) substation near Halepōhaku (Figure 2-1) and the distribution system in the summit area. Under the No Action Alternative, no improvements to the access road, utilities, or other related infrastructure are currently foreseen other than those disclosed as part of the TMT project.

Maintenance activities will include repairs to address normal deterioration of the roadway as well as those needed following natural events such as heavy rainfall and earthquakes. This may involve repairs to the paved road surface, improvements to combat erosion of the road shoulders, and drainage improvements but would not increase the capacity of or change the use of the access road. Once astronomical uses have ended, UH will request that the grant of easement be terminated. The analysis presented in the EIS will assume that under the No Action Alternative, the access road will be turned over to DLNR in close to its current condition. Roadway pavement, guardrails, drain systems, and most other related infrastructure would not be removed. The only decommissioning activities by UH prior to turn over to DLNR will be the removal of a few astronomy-related signs along the roadway.

ALTERNATIVES CONSIDERED

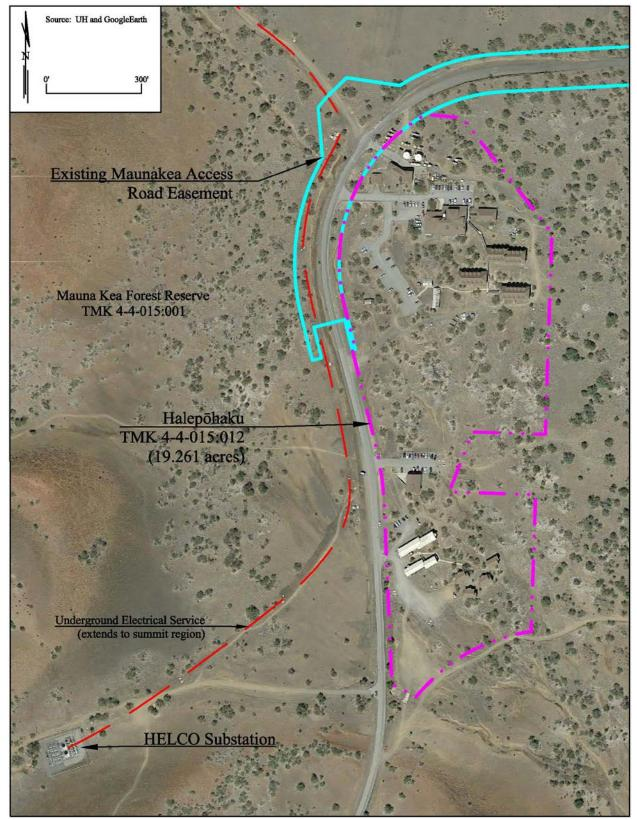


Figure 2-1 Halepōhaku Mid-Level Facility

Source: University of Hawai`i

Infrastructure utilized by multiple parties within the UH Management Area, such as utilities, will be decommissioned once it is no longer needed. The analysis presented in the EIS will assume that under the No Action Alternative, this decommissioning will include the removal of all above ground utility infrastructure within the UH Management Area, such as switch gear and transformers. Infrastructure that is buried or flush with the ground surface, such as electric power lines and conduits, and utility pull boxes, will be left in place.

2.2.1.4 <u>UH Management Area</u>

Until the end of the current master lease, UH will comply with and implement the CMP within the "UH Management Area" as depicted in Figure 1-2. That management area totals roughly 12,048 acres and consists of: (*i*) the UH lease areas; (*ii*) the UH non-exclusive easement area; and (*iii*) a strip approximately 400 yards wide on either side of the Mauna Kea Access Road but excluding areas within the NAR. Pursuant to Act 132 (SLH 2009), UH is in the process of developing administrative rules based on the principles and policies in the CMP (specifically the *Public Access Plan*). UH held public information meetings regarding the rules in June 2015 but legal issues related to contested case hearings for the TMT project and a request from the Governor's office to defer proceeding to public hearing with proposed rules have delayed completion of the process. It is not presently known when official rules will be promulgated

The EIS will assume that commercial tours will continue operating under the current permit process managed by OMKM and that fees collected from the tour operators will help offset costs associated with the CMP, the Maunakea ranger program, the VIS, road and facility infrastructure maintenance, and payments to the Office of Hawaiian Affairs (OHA) for the use of ceded land. However, it is also possible that DLNR could choose to assume certain of those management functions.

As the end of the current master leases approaches, the decommissioning of facilities will place an increasing financial burden on UH. This will occur because: (*i*) the decommissioned observatories would no longer contribute to road maintenance and snow removal; and (ii) as observatories decommission, commercial tour demand may decrease resulting in reduced income from the per-passenger fee collected. Reduced financial contributions would result in management activities scaled down to a maintenance level, rather than a proactive and dynamic management function. For instance, cost prohibitive management functions such as studies and surveys of the resources would be terminated, and resource monitoring would be reduced in scope and scale or eliminated. The ranger corps would also be trimmed, along with health and safety assistance, and monitoring as the number of workers and visitors to the summit region declines. Furthermore, capital investment in facilities related to CMP implementation would likely cease. Retaining qualified staff will also become a challenge as the end of the lease approaches because employees will look for positions elsewhere with long-term stability and opportunity.

2.2.2 DLNR MANAGEMENT OF SURRENDERED LAND

If no new entitlement is granted, all of the land within the UH Management Area will be returned to DLNR on or before December 31, 2033.⁶ The BLNR will decide a preferred management regime and/or use for the land following its return. Based on discussions with DLNR held in 2018, it appeared most likely that TMK 4-4-015:009 would be reclassified from Science Reserve to Forest Reserve soon after the termination of UH's master lease. DLNR indicated that it would follow the statutory procedures required for such a change, which would include a public hearing, and that it would manage the area in general accord with the CMP until the reclassification is complete. In its 2018 discussions with UH, DLNR indicated that once the surrendered land is again part of the Forest Reserve system, DLNR would manage the returned land similarly to the way it manages other lands within the Forest Reserve. DLNR would array its available resources to focus management on the more heavily visited portion of the mountain, particularly where historic properties exist and cultural practices occur. At present, DLNR also lacks the resources needed to conduct active management of these areas at the same level as has been possible while it is under UH's management, but the Legislature could appropriate funds for that purpose.

Although uncertain, the analysis presented in the EIS will assume the following will occur, once UH returns the properties to DLNR:

- The County of Hawai'i will continue to maintain, on a schedule commensurate with its use, the portion of the Mauna Kea Access Road between the Daniel K. Inouye Highway and Halepōhaku.
- DLNR will reduce the level of maintenance on the existing roadway between Halepōhaku and the summit to the level given to roads across other unimproved lands in Forest Reserves and other unencumbered State property. This means that it will immediately become unusable during much of the winter, will be reduced to 4-wheel drive-only use during all seasons very shortly thereafter, and impassible to all vehicles in a matter of years.⁷
- The stargazing program at the VIS will end and the future of commercial tours will become uncertain in the absence of regular summit access when snow and/or ice is present during the winter months.
- DLNR will determine the future uses of any facilities at Halepōhaku that it asks the University to leave in place and will be responsible for their operation and management.
- Examples of the kinds of management activities DLNR is likely to undertake on land that reverts to its sole control include such things as: (*i*) maintaining signage and other efforts to encourage culturally-sensitive visitation; (*ii*) periodic assessment of historic sites, particularly where cultural practices occur; (*iii*) feral ungulate eradication; (*iv*) invasive species control; (*v*) trail maintenance; (*vi*)

⁶ As discussed elsewhere in this document, while the existing mid-level facility master lease (S-5529) does not expire until 2041, the University would have no use for it following the cessation of astronomical activities and would seek to have it and related easements terminated at the same time (December 31, 2033) as the lease on the MKSR.

⁷ The analysis makes an assumption that the DLNR would erect a gate and signage prohibiting vehicular use of this portion of the roadway soon after it reverts to its control.

infrequent to no road maintenance; and (vii) efforts to preserve threatened or endangered species, such as the Maunakea Silversword.

- Many of the existing recreational uses (e.g., skiing and snow play) of the portion of Maunakea above Halepōhaku will cease or diminish greatly as a result of the reduced vehicular access, and far fewer people will use the trails.
- Cultural uses of the summit region will continue but at a much lower level than has occurred over the past decade because so many of those who presently conduct activities there would not be able to continue to do so without vehicular access.

While it is understood that DLNR will consider proposed land uses and activities within the former UH Management Area per applicable Conservation District rules, any such activities likely to have a measurable impact will require their own Conservation District Use Permit, and will, therefore, have their own Chapter 343 impact evaluation.

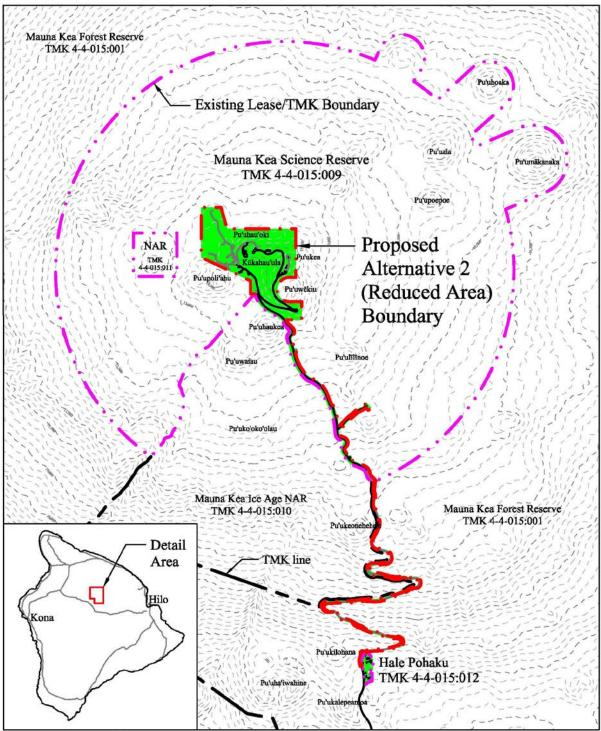
2.3 ALTERNATIVE 2: CONTINUED USE OF REDUCED AREA

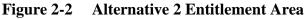
Under Alternative 2 the BLNR would terminate the existing master leases and easement per UH's request and simultaneously award a new entitlement to UH for the area described in this section (see Figure 2-2). The entitlement area would be contiguous and consist of the following:

- Roughly 550 acres within the current 11,287.854-acre MKSR (TMK 4-4-015:009).
- The 70.798-acre current roadway easement between MKSR and Halepōhaku; this area is currently within TMK 4-4-015:001.
- The 19.261-acre Halepōhaku parcel (TMK 4-4-015:012).

Under the new entitlement the roughly 640-acre contiguous area will consist of four lots:

- A. Roughly 450 acres in the summit region within which all the optical/IR and submillimeter observatories are located, as well as the batch plant staging area (Figure 2-3).
- B. Approximately 161 acres of land on which the portion of the Mauna Kea Access Road between Halepōhaku and the summit is located (Figure 2-4). This includes the roughly 71 acres currently under an easement and the portion of the roadway currently with in the MKSR.
- C. The 19.261-acre Halepōhaku mid-level facility (Figure 2-1).
- D. Ten acres on which the VLBA facility and access road are located; UH will return this land to DLNR once the VLBA ceases operation and is decommissioned, which will be no later than the end of 2033 (Figure 2-5).





Source: University of Hawai`i

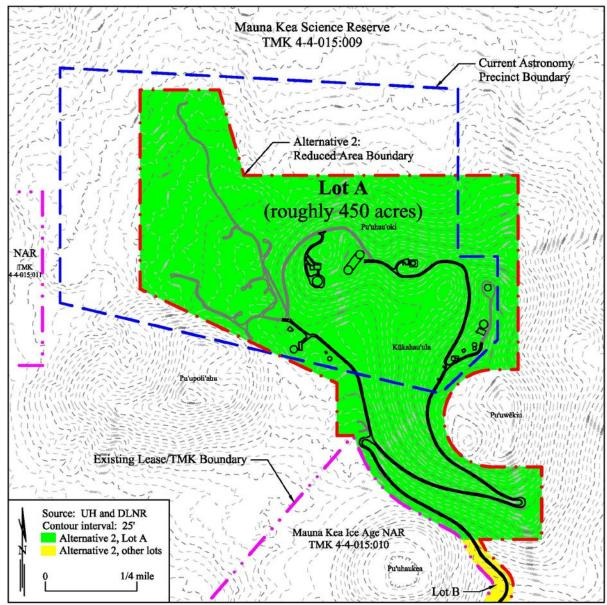


Figure 2-3 Reduced Area Lot A – Summit Region

Source: University of Hawai`i

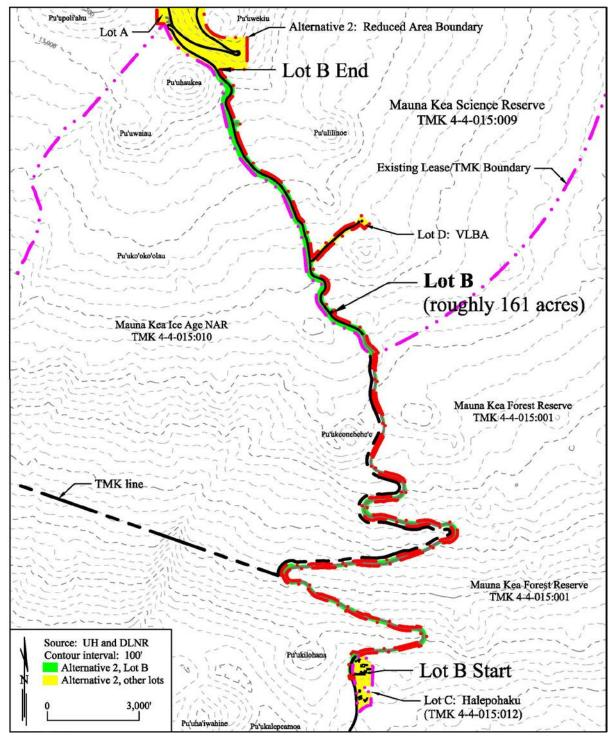


Figure 2-4 Reduced Area Lot B – Access Road, Halepōhaku to MKSR

Source: University of Hawai`i

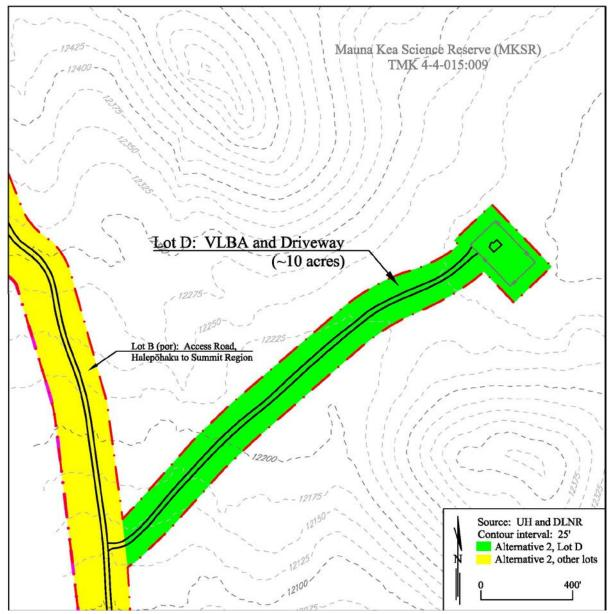


Figure 2-5 Reduced Area Lot D – VLBA

Source: University of Hawai`i

The entitlement area would total roughly 640 acres, or 5.7 percent of the area that UH now leases. Having an entitlement over the entire roadway above Halepōhaku, instead of only the portion above roughly 11,700 feet, is proposed in order to standardize the encumbrance and jurisdiction and to ensure that administrative rules being prepared by UH are applicable to the entire roadway. The types of entitlements being considered are presented in Section 2.5.1.

An approximately 10,738-acre portion of the current MKSR would not be included in the new entitlement and would be returned to DLNR upon termination of the existing master lease. UH would ask that BLNR continue to ensure that nearby uses are limited to those that would not degrade the value of the observatory sites for astronomical research. Incompatible uses which UH would hope to see excluded from the land that it would return under this

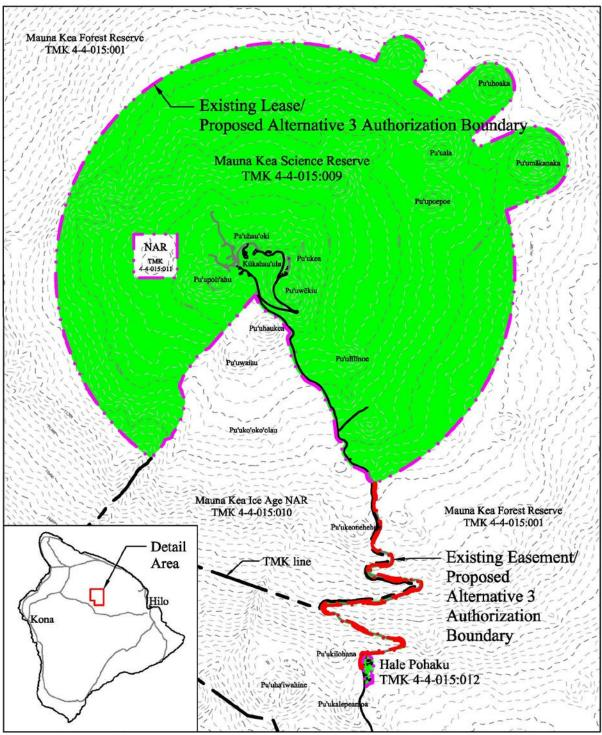
alternative include activities that could generate physical or electromagnetic interference with observatory operations. This includes activities that: (*i*) could generate airborne dust and aerosols, such as mining or off-road vehicle use; (*ii*) involve placement of street lights, spotlights, or a concentration of other outdoor lights; and (*iii*) involve other sources of electromagnetic radiation, such as cellular telephone towers, microwave relay stations, or other radio equipment.

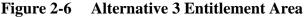
The UH Management Area would be the same as the UH entitlement area (roughly 640 acres) and would be managed in accordance with the CMP.

2.4 ALTERNATIVE 3: CONTINUED USE OF EXISTING AREA

Under Alternative 3 the BLNR would terminate the existing UH leases and easement per UH's request and simultaneously award a new entitlement to UH for all of the land that it currently leases or has an easement over. The entire entitlement area in this alternative would be contiguous and, as shown on Figure 2-6, would include:

- The entire 11,287.854-acre MKSR (TMK 4-4-015:009).
- The 70.798-acre current roadway easement between the MKSR and Halepōhaku; this area is currently within TMK 4-4-015:001.
- The 19.261-acre Halepōhaku parcel (TMK 4-4-015:012).





Source: University of Hawai`i

Under the new entitlement the roughly 11,378-acre contiguous area would consist of five lots:

A. Roughly 450 acres in the summit region within which all the optical/IR and submillimeter observatories are located, as well as the batch plant staging area. This encompasses the same area as Lot A of Alternative 2 (Figure 2-3).

- B. Approximately 161 acres of land on which the portion of the Mauna Kea Access Road between Halepōhaku and the summit is located. This includes the roughly 71 acres currently under an easement and the portion of the roadway currently with in the MKSR and is the same as Lot B of Alternative 2 (Figure 2-4).
- C. The 19.261-acre Halepōhaku mid-level facility (Figure 2-1).
- D. Ten acres on which the VLBA facility and access road are located; this area is the same as Lot D of Alternative 2 (Figure 2-5) and will be folded into Lot D once the VLBA ceases operation and is decommissioned.
- E. The remaining roughly 10,738-acre portion of the current MKSR.

Mauna Kea Forest Reserve TMK 4-4-015:001 Existing Lease/ **Proposed Authorization Boundary** Pu'nala Mauna Kea Science Reserve Pu'umākar TMK 4-4-015:009 Pu'upoepo Pu'uhau'ok Lot E NAR TMK (roughly 10.738 acres) 4-015-011 Puhiha Pu'ulti Pu'uwaiau Pu'uko'oko'olau Source: UH and DLNR Contour interval: 100' Alternative 3, Lot E Alternative 3, other lots Existing Easement/ Proposed Mauna Kea Ice Age NAR 1 mile Authorization Boundary TMK 4-4-015:010 Pn'u



Source: University of Hawai`i

Under this alternative, UH would hold an entitlement over all of the land that it presently leases or has an easement over. As with Alternative 2, having an entitlement over the entire roadway above Halepōhaku is proposed in order to standardize the encumbrance and jurisdiction plus ensure that administrative rules being prepared by UH are applicable to the entire roadway. The boundaries of the UH Management Area would remain largely

unchanged, but the 400-yard buffer along the access road would be removed. Management and use of the entitlement area would continue to be governed by the CMP, and all other management structures would remain intact. The types of entitlements being considered are presented in Section 2.5.1.

2.5 ELEMENTS COMMON TO THE ACTION ALTERNATIVES

Both of the "Action Alternatives" (Alternatives 2 and 3) described in Sections 2.3 and 2.4, respectively, have a number of common elements. Rather than repeat them in each description, they are summarized below.

2.5.1 ENTITLEMENT

Both Action Alternatives entail the BLNR either awarding a new master lease, requesting an executive order, or providing another type of authorization to UH. Any of these options would allow UH to achieve its purposes (Section 1.2).

The entitlement terms would be subject to BLNR approval and would be set in accordance with applicable law, which in some cases sets envelopes within which terms could be set.

2.5.1.1 <u>Lease</u>

Only the lease terms of interest with some level of flexibility are discussed here.

- The length of the new master leases will be set by the BLNR in accordance with applicable law. UH presently anticipates requesting a term of 60-65 years from the effective date of the new lease. The term of the existing master lease is 65 years, ending in 2033. The University believes that a term that did not enable at least 50 years of scientific operation for existing and planned observatory facilities would not provide a planning and investment horizon sufficient to foster the continuation of cutting edge astronomical research on Maunakea.
- Rent under the new master lease would be set by the BLNR in accordance with applicable law, and UH anticipates requesting that it be set at the same nominal rate being paid under the existing master lease based on UH's status as a State agency and the educational purposes of UH's use. Because UH is a State agency, no performance bond will be required.
- UH will be responsible for maintaining the infrastructure for public access and for all costs associated with implementing the CMP within the UH Management Area.

2.5.1.2 <u>Executive Order</u>

HRS § 171-11 gives the Governor the power, via Executive Order, to set aside public lands to any department or agency of the State of Hawai'i for public use or purpose subject to prior approval by the BLNR. The State agency receiving the set aside is authorized to exercise all powers vested in the BLNR in regards to leasing, easements, licenses, revocable permits, concessions, or rights of entry, as long as such dispositions are consistent with the purpose for which the land was set aside.

The Executive Order can include certain terms and conditions. UH anticipates that if this mechanism were used it would likely include conditions related to (i) periodic (on the order of every 20 years), evaluations of UH's continued management and use of the area for astronomical uses; (ii) the inclusion of representative of BLNR and/or other interested parties on management boards such as MKMB; (iii) that UH is responsible for maintaining and managing the area in such a way that provides for public access and use; and (iv) other conditions as determined by BLNR and/or the Governor.

2.5.1.3 **Other Authorization**

Another type of authorization that achieves UH's purposes may also exist or become available. Such an authorization could also require the same provisions as those listed in Section 2.5.1.2 regarding an Executive Order.

Agreements with Third Parties 2.5.1.4

It is the University's intent that the existing subleases (Table 2.1) would continue in effect through their existing term unless specifically revised by the parties or surrendered. If granted a new entitlement, UH would be able to renegotiate agreements and/or to enter into agreements with new parties. UH anticipates that as new agreements are negotiated (or old ones renegotiated), they will provide for lease rents that are higher than at present (per the TMT model). The University intends to use the funds to implement the CMP and for infrastructure maintenance.

Under the new master lease option, agreements between UH and third parties (i.e., non-profit observatory corporations) conveying possession and control of observatory sites to their operators would be subleases, which would require the consent of the BLNR. Under the executive order option such agreements would be leases and require the approval of the UH BOR.

2.5.2 Administrative Environment and Infrastructure

Over the past fifteen years the University has put in place a policy framework, management structure, and internal procedures and staff needed to assure responsible stewardship and use of the UH Management Area. That administrative environment, which would be continued under either of the Action Alternatives, consists of multiple collaborating agencies and groups that support, govern, and/or provide input on astronomy uses on Maunakea. These include UH's Institute for Astronomy (IfA); OMKM, which is overseen by MKMB and advised by Kahu Kū Mauna; MKSS; the Mauna Kea Astronomy Outreach Committee (MKAOC); Imiloa Astronomy Center of Hawai'i; and others.

Both action alternatives would also allow for the continued upkeep and operation of the physical infrastructure in the summit region and at Halepohaku such as the access road, electric and communications utilities, the Onizuka Center which provides critical support for observatory personnel, the basevard for the storage of road maintenance equipment, and the observatories themselves which include optical, infrared, submillimeter, and radio facilities. Maintenance of that physical infrastructure is critical to the continuance of cutting edge astronomy research on Maunakea.

Act 132 (SLH 2009) authorizes UH to adopt administrative rules pursuant to HRS Chapter 91 to regulate public and commercial activities in the UH Management Area. UH is presently moving through the rule-making process. One focus of the rules is the management of casual visitors, including a requirement that visitors be informed of the cultural significance and sensitivity of Maunakea via a "Hanauma Bay-like" presentation. UH also manages casual visitors through education and other means. While the provisions of final rules cannot be projected with certainty until the rulemaking process is complete (including public hearings and consideration of public comments), UH currently anticipates that visitors to the area including Halepōhaku and above will be required to: (*i*) receive training in the cultural aspects of the mountain and how to be respectful to the cultural areas; (*ii*) be on foot or in 4-wheel drive (4WD) vehicles; (*iii*) clean and/or wipe down their clothes, vehicles, and other possessions to reduce the possible introduction of invasive species to the degree possible; and (*iv*) refrain from off-road driving.

All of the activities that are now conducted and/or based at Halepōhaku would continue and potentially be modified or improved. This includes the baseyard from which road maintenance equipment operates, the staff accommodations, the VIS, and other activities. While it is not possible to know the full range of modifications and improvements that might occur at the mid-level facility over the life of a new entitlement, plans that have been discussed to date indicate that improvements to vehicular access and parking and expansion of the VIS to provide sufficient space for improved cultural and astronomical educational exhibits and other purposes.

The Mauna Kea Access Road and the existing electrical and telecommunications facilities would continue to be maintained by UH (through the user-supported MKSS) at roughly the same level they are today, with the cost of maintenance divided among the various users.

2.5.3 ASTRONOMICAL USES

UH's long-term vision is for astronomical research on Maunakea to be conducted from fewer facilities located on a subset of the existing sites in the summit region and that the research and operation be "sustainable" in all senses of the word. Specifically, "sustainable" means that the research and operations: (*i*) preserve natural and cultural resources so that ecosystems, resources, and practices are not lost; (*ii*) maintain a sufficient number and variety of astronomy facilities to maintain a world class center for education and research, with observatories working together; and (*iii*) maintain the facilities, environmental and educational programs, and supporting organizations essential to managing the use of Maunakea in accordance with the provisions of the CMP. Potential observatory use during the life of the new entitlement can be grouped into the categories below (which are those referred to in the CMP's Decommissioning Plan).⁸

• <u>Continued Operation</u>. This category covers existing observatories that would continue to operate in their current configuration. Internal modifications could be made, such as installing new instrumentation, but there would be little or no changes to the size and external characteristics of the facility. An existing observatory would be able to operate in this way until 2033 under its existing sublease and beyond 2033 if it enters a new sublease. Ultimately the operator would decommission the facility as appropriate.

⁸ These are the categories used in the CMP's *Decommissioning Plan*.

- Expansion/Modification. This category includes the expansion or modification of • an existing observatory in order to modernize or improve its capabilities that went beyond internal modifications, thus extending its useful life. The only current potential plans that fall into this category are the addition of two antennas to the Submillimeter Array (SMA) and modifications to the Canada-France-Hawai'i Telescope (CFHT) dome to accommodate the Maunakea Spectroscopic Explorer project (see below). Other observatories could make similar expansions or modifications throughout the term of their sublease. For the purposes of the analysis presented in this document the authors have assumed all ground disturbing activities would occur within the existing sublease areas and that the characteristics of the expanded or modified facilities would not be significantly different from those of the existing facilities. Each expansion or modification would be required to complete the BLNR-approved project development/review process and complete applicable environmental reviews, such as HRS Chapter 343.
- <u>Redevelopment/Recycling</u>. This category encompasses the removal of an existing facility and the construction of a new facility in its place, which would "recycle" the site. There are currently no plans that fall into this category. Such a redevelopment or recycling could be done by an existing or new observatory operator. The analysis presented in the EIS will assume that only those sites having a known or supposed potential for redevelopment or recycling would be subject to such actions during the term of the new entitlement. The analysis presented in the EIS will assume that any ground disturbing activities would be entirely within the existing sublease areas and that the characteristics of the new facilities that are constructed would not be significantly different from those of the existing facilities.

Regardless of the entitlement option, prior to implementation each expansion/modification and redevelopment/recycling project would be required to (*i*) complete the project development/review process outlined in the BLNR-approved CMP; (*ii*) complete applicable environmental reviews, such as HRS Chapter 343; and (*iii*) obtain a CDUP.

It is not possible to know for certain exactly how long existing observatories that have not indicated a closure date will continue their activities if UH is awarded a new entitlement. Perfect knowledge is also lacking about which observatories or observatory sites will fall into which of the three categories described above over the life of a new entitlement. What is certain is that, if it is granted a new entitlement, UH will see to it that astronomy facilities will be decommissioned in a timely fashion once their scientific usefulness has ended and that a substantial portion of the sites they occupy will never be redeveloped or recycled after the existing facility on them has been decommissioned. If A has provided the following preliminary estimates that will be refined following consultation with existing and prospective observatory operators:

- TMT would remain in service for at least 50 years after the beginning of scientific operation, i.e., the moment at which observations are first made for scientific research purposes rather than for testing and calibration purposes.
- Subaru and Keck are likely to continue operating without major change for 30-40 years. After that they could be modified or they might be decommissioned.

- Infrared Telescope Facility (IRTF) may continue for 20-30 years in its current form, but after that will likely either be decommissioned or undergo a major modernization. Its future depends on what priority NASA gives to having a ground-based O/IR facility to support its space mission, particularly after Hubble is gone.
- CFHT is likely to proceed with the Maunakea Spectroscopic Explorer (MSE) project, placing a 10-meter Keck-type telescope on the existing CFHT pier under a new dome. If this occurs, the facility would suspend operation sometime in the next 5-8 years and reopen about 3 years later, being operational during approximately the same time frame as is proposed for TMT.
- Gemini, similar to Subaru and Keck, is likely to continue operation in its present configuration for 30-40 years. After that it would either undergo a major renovation or be decommissioned.
- The UH 2.2-m Observatory is most likely to continue operating in more or less in its current condition for 30-40 years. However, it is possible that the site would be recycled, in which case the existing facility would be replaced with a more modern observatory of approximately the same overall size that would then operate over a period similar to TMT. Whether or not the recycling can actually occur will depend upon whether UH is able to raise the necessary funds.
- UKIRT, the UH Hilo Hōkū Ke'a Telescope, and CSO will be decommissioned by the time TMT is ready for operation. TMT's being ready for operation is defined by when it begins making observations for scientific purposes.
- For the other two submillimeter facilities, JCMT and SMA, current plans foresee one being decommissioned in 2033 and the other continuing to operate for 30 to 40 years.
- The VLBA Antenna will decommission before the end of 2033.

All of the existing observatories will be consulted about their plans and aspirations for the future during preparation of the EIS, and the information that is obtained through that process will be used in preparing the EIS.

2.5.4 OTHER USES

As provided for in the CMP, other uses, including public access for cultural practices and hiking to name a few activities, would continue to be allowed under a new UH entitlement. Currently the CMP's *Public Access Plan* provides a set of principles and policies to guide the University concerning public and commercial activities. The University would continue to provide for the public's right to access Maunakea while protecting its natural, cultural and scientific resources, managing its responsible use, and protecting public health and safety. The *Public Access Plan* contains the following "guiding principles":

- UH management kuleana on Maunakea includes a mandate to protect resources; a responsibility to manage activities and uses; and an obligation to regulate activities and uses to achieve resource protection.
- The UH Management Areas and the unique resources within them are part of the "Public Land Trust" to be managed as public resources.

- The highest management priorities for public access in the UH Management Areas are public health and safety and the conservation of natural and cultural resources.
- Traditional and customary rights of Native Hawaiians will be preserved and protected, subject to reasonable regulation of such rights as permitted by law.
- Public access management will be based on the objective analysis of public activity data, information collected to monitor the status of resources, and the documented impacts associated with public activities.
- Regulation and management of activities in the UH Management Areas will strive to be consistent with the policies and practices in effect for adjacent lands under State jurisdiction.

As discussed in Section 2.5.2, the administrative rules being drafted are likely to require some form of education for casual visitors prior to travelling beyond Halepōhaku. While the provisions of final rules cannot be projected with certainty until the rulemaking process is complete (including public hearings and consideration of public comments), UH currently anticipates a requirement that visitors be informed of the cultural significance and sensitivity of Maunakea via a "Hanauma Bay-like" presentation.

2.6 ALTERNATIVES CONSIDERED BUT NOT ANALYZED IN DETAIL

UH considered and rejected other alternatives before it decided to submit its request to the BLNR. Those alternatives, and the reasons for their elimination, are summarized below.

2.6.1 NEW ENTITLEMENT FOR EXISTING AREAS/CONTINUATION OF ROAD EASEMENT

This alternative consists of UH being awarded new entitlements for the roughly 11,288-acre MKSR and the 19-acre area on which Halepōhaku is located, and in that respect it is the same as Alternative 3. It differs from Alternative 3 in that instead of the access road right-of-way being included in the entitlement to UH, the right for UH to use the Access Road would be granted by continuing the existing road easement. This alternative appeared in the original EISPN, dated December 2014.

While it would achieve most of the same objectives as would an entitlement of the very slightly larger area described in Section 2.4 (Alternative 3), it would not be as straightforward an arrangement and would not reduce potential effects. Because of this, it will not be analyzed separately in the EIS. Should the Board ultimately decide to follow this course of action, the impacts of its decision will still have been fully analyzed and presented in the EIS.

2.6.2 DELAY REQUEST FOR NEW LAND AUTHORIZATIONS

The University fully considered and evaluated the option of postponing its request for a new authorization. There are currently slightly less than 16 years remaining on the existing S-4191 lease for the MKSR. However, given the time required to complete the EIS process and seek BLNR approval of a new entitlement, deferring commencement of this process would leave existing users unsure of their status going forward, thereby making it impossible for them to make the kinds of investments needed to ensure that existing facilities remain

operational. As this would make it impossible for UH to achieve the objectives laid out in Section 1.2, this is not a viable alternative to the proposed action.

2.6.3 ASTRONOMICAL FACILITIES IN A DIFFERENT LOCATION IN HAWAI'I

As described in Section 1.2, the primary objective for requesting a new land authorization is to maintain a physical and administrative environment that facilitates the continuance of cutting edge astronomical research on Maunakea. The summit area of Maunakea is uniquely well suited for ground-based astronomy. No other site within the State (in fact no other site in the entire Northern Hemisphere) provides the same "seeing conditions" (a combination of clear dark skies, low atmospheric turbulence, and low water vapor, physical conditions (existing infrastructure such as the roads and utilities as well as adequate land area and proximity to towns and airports), and administrative environment (the combination of IfA, OMKM, MKMB, and other organizations). Hence, other locations in Hawai'i are not viable alternatives and are not being considered.

2.6.4 ASTRONOMICAL FACILITIES IN A LOCATION OUTSIDE HAWAI'I

Few other places in the world offer observing conditions comparable to those available from within the MKSR. But competitors do exist. Conditions in the high mountains of northern Chile and in the Canary Islands off of the northwest coast of Africa are also excellent. Those areas are far from big cities and associated light pollution. However, research conducted at other locations would not facilitate the continuance of cutting edge astronomy research in Hawai`i and is not, therefore, a viable means of achieving the project objectives.

The arid climate in the Chilean Andes prevents radio signals from being absorbed by water vapor. As a result, a number of important research groups have chosen it for their facilities. A consortium of fifteen European countries (the European Southern Observatory; ESO) already operates a number of large telescopes in Chile, and ESO is working to develop the European Extremely Large Telescope on top of Cerro Armazones in the Atacama Desert of northern Chile. The design comprises a reflecting telescope with a 39.3-metre-diameter (126 foot) segmented primary mirror and a 4.2-metre-diameter secondary mirror, and will be supported by adaptive optics, six laser guide star units and multiple large science instruments. If the project developers are able to adhere to their present schedule, the facility would reach "first light" in 2024, roughly the same year as the TMT observatory facility on Maunakea.

The Chilean sites collectively can provide observing conditions comparable to those on Maunakea, but no single Chilean site provides both the superb conditions for optical/IR astronomy and also for submillimeter astronomy. The same is true for the Canary Islands: the site provides good observing conditions but does not match the full range of qualities provided by Maunakea. Furthermore, Maunakea is unique in its ability to observe the entire Northern hemisphere of the sky; Chilean observatories cannot see a large portion of the Northern sky. Relocation of existing Maunakea facilities to Chile would be prohibitively expensive, so even if this alternative were viable scientifically (which it is not), it would apply only to new facilities.

3 OVERVIEW OF THE EXISTING ENVIRONMENT

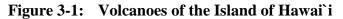
The new land authorization that UH is seeking is situated around the summit and southern face of Maunakea. This chapter provides an overview of the existing environment in the region. The discussion is organized by potentially affected resources (e.g., topography, hydrology, sound levels, etc.). It is intended to orient readers to the general characteristics of the project area, familiarizing them with the kinds of resources that are present and that will be examined in the impact analysis. More detailed information will be provided in the EIS to identify and evaluate potential impacts.

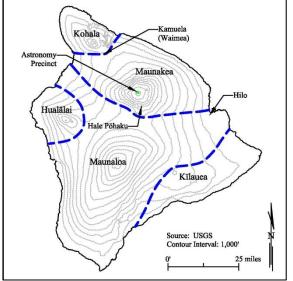
3.1 EXISTING PHYSIOGRAPHY, GEOLOGY, AND SOILS

3.1.1 GEOLOGICAL AND PHYSIOGRAPHIC OVERVIEW

3.1.1.1 Introduction

Rising to an elevation of 13,784 feet above sea level, Maunakea is the highest of the five shield volcanoes that have formed the Island of Hawai'i (see Figure 3-1) and the highest insular volcano in the world. The dome of Maunakea measures 30 miles across and is studded with cinder cones in a pattern indicating that the volcano was built over rifts extending eastward, southward, and westward.





Approximate land surface boundaries



Aerial photo showing cinder cones

The volcanic rocks of Maunakea are divided into two series. The older Hāmākua series, which originated during the shield-building stage of Maunakea's growth (the stage that Kilauea and Maunaloa are in today) is made up chiefly of primitive olivine basalts and forms the bulk of the mountain. The overlying Laupāhoehoe volcanic series consists predominantly of andesine andesites ("hawaiites") lava flows and cinder cones and forms a thin veneer over the upper part of the mountain. The Laupāhoehoe series is derived from post-shield eruptions from vents which are scattered across the mountain instead of along rift zones as occurred during the shield stage.

The Laupāhoehoe series cinder cones that are responsible for the "bumpy" appearance of Maunakea's surface formed over the last 60,000-4,000-years. The Laupāhoehoe series is the thickest in the Maunakea summit region where it filled in the summit caldera. This volcanic series is characterized by both short and long `a` \bar{a}^9 flows and bulky cinder cones (Stearns, 1966).

The most recent eruptive period, part of the Laupāhoehoe series, involved eight vents on the south flank of the volcano between Kalaieha cone (near Humu`ula) and Pu`ukole (east of Halepōhaku), while eruptions also took place on the northeast flank at Pu`ulehu and Pu`ukanakaleonui. Lava from Pu`ukanakaleonui flowed more than 20 kilometers (12 miles) northeastward, entering the sea to form Laupāhoehoe Point.

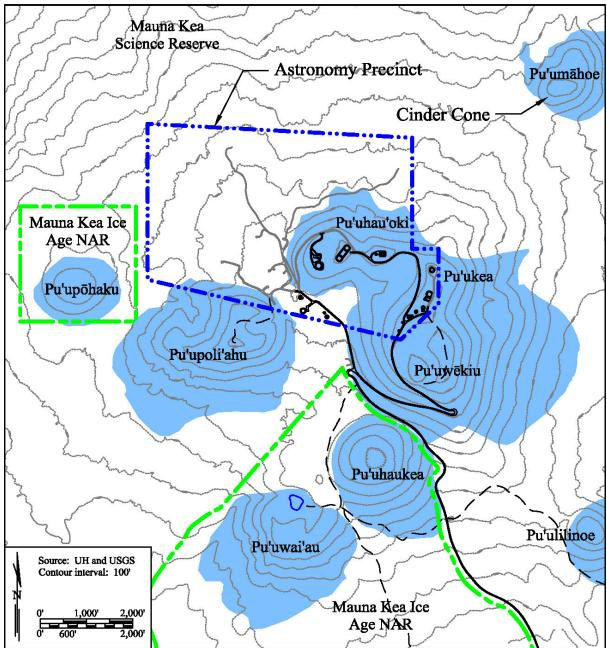
In the summit region, the most prominent Laupāhoehoe series cinder cones are Pu`upoli`ahu, Pu`uhau`oki, Pu`ukea, Pu`uwēkiu, and Pu`uhaukea (Figure 3-2). Many other cinder cones are present within the MKSR, including Pu`ulīlīnoe, Pu`upoepoe, Pu`uala, Pu`umākanaka, and Pu`uhoaka.

Because it has been at least 4,600 years since Maunakea's last eruption, geologists classify it as "dormant". However, U.S. Geological Survey (USGS) scientists believe it has erupted a dozen times within the last 10,000 years and will erupt again sometime in the future.¹⁰ The next eruption will likely produce a cinder cone and lava flow, because each eruption in the past 60,000 years has done so. The longest lava flows are expected to reach 15-25 km (9-15 miles) downslope. Most of the future lava flows will be `a`ā, but pāhoehoe¹¹ may form near vents. A prominent cinder cone would be expected to develop at each future vent.

⁹ 'A' \bar{a} is a type of lava flow that appears to be stony and rough.

¹⁰ The USGS scientists who watch the mountain most closely believe that the next eruption of Maunakea is unlikely to occur in our lifetimes, but they do not rule that out as a possibility.

¹¹ *Pāhoehoe* is a type of lava flow that appears to be smooth and/or ropey.





3.1.1.2 Overall Physiography

The overall shape and mass of Maunakea is the result of lava from innumerable volcanic eruptions. As new flows covered older flows, the mountain grew higher and broader. The morphology of the upper flanks and summit area of Maunakea was subsequently altered by the Laupāhoehoe series post-shield eruptions, which produced the pu`u that dot the landscape. This period of volcanism coincided with the presence of glaciers on the upper mountain. When the erupted lava and ejected tephra met the glacial ice, they cooled quickly. The surfaces on which the ejecta were deposited were also affected, as were the rates of glacial melting and the amount of runoff. The combination of these factors resulted in the unique and varied geomorphic features and surface geology of Maunakea (Figure 3-3).

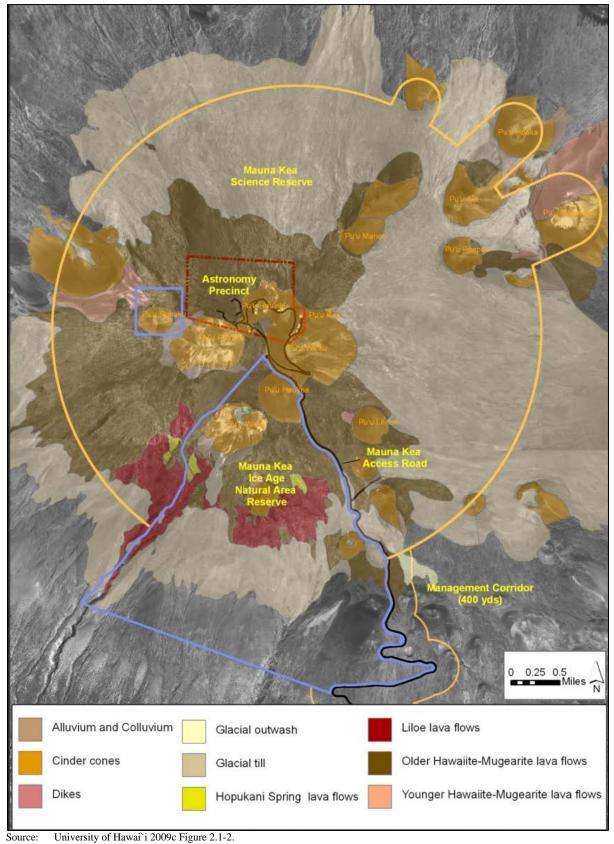


Figure 3-3: Maunakea Surface Geology

The slope of the mountain from 9,000 to 12,900 feet ranges from 5 to 20 degrees, averaging approximately 15 degrees. The summit area, which includes the area from 12,900 feet to the tops of the highest cinder cones, encompasses a large, nearly flat plateau of remnant lava flows that were subsequently sculpted by glaciers. Due in part to minimal precipitation and the porous nature of much of its surface, the gulches that have eroded into the mountain slopes are largely the result of water from melting glaciers; contemporary fluvial processes are responsible for little surface erosion of the mountain in the UH managed areas. Wind has also played a small role in creating the topography both as an agent of erosion and as the carrier of smaller-sized volcanic ejecta.

Maunakea's late stage, post-shield eruptive activity, during both the Hāmākua Stage eruptions and the younger, Laupāhoehoe eruptions, resulted in the formation of more than 300 large cinder cones all across the volcano's summit and flanks (Porter 1972b). Wolfe and others (1997) mapped 23 cinder cones within the area of the MKSR, including three within the pie-shaped parcel and one in the square-shaped parcel of the Mauna Kea Ice Age NAR.¹² These include Pu`uhau`oki, Pu`ukea, Pu`uwēkiu, Pu`uhaukea, Pu`upoli`ahu, Pu`uwai'au, Pu`upōhaku, and Pu`ulīlīnoe all within the summit area of MKSR. Others, such as Pu'ukeonehehe'e, Pu'umākanaka, Pu'upoepoe, and Pu'umahoe, are at slightly lower elevations. The largest cone, Pu`umākanaka has a basal diameter greater than 4,000 feet and is more than 600 feet (183 m) high (Macdonald et al. 1983). Most of the cones are 100 to 300 feet high and typically have steep slopes, averaging approximately 25 degrees along both their outer and inner faces (Porter 1972b). Between the cinder cones are relatively gently sloped plateaus of primarily Laupāhoehoe $a \bar{a}$ lavas. While it is clear that in some instances the lavas flowed from either the cone's base or around the cone, many of the cones appear to `sit' on top of these plateau flow units, having been deposited during later, explosive events. Glacial till, as well as both terminal and lateral moraines from the three glaciers that were present across the summit area are visible along Maunakea's flanks, delimiting the furthest extent of the glacial advances.¹³ Lava tubes and caves are rare within the MKSR, and those that have been found have only small chambers (McCoy 2009).

The morphology of some of the cinder cones has been altered by development within the UH Management Area. The development of each existing observatory required localized site work that significantly modified the preexisting terrain, and modified the geologic structures and slope stability. Pu`uhau`oki and an unnamed cinder cone to the west (where Keck and Subaru observatories are located; Figure 3-2) have undergone the most significant alterations as connecting roads were built and the tops of the cones were flattened to serve as foundations for the facilities. Most of the material that was removed was transported away for use elsewhere or placed on the floor of the pu`u crater northwest of Keck, but some material was pushed over the sides of the cones. As a result, these areas have steeper slopes than would naturally occur, and because they consist of poorly consolidated material they are more susceptible to disturbance. A few other cinder cones in the UH Management Area have also been altered, but the changes to them have been less than those made to Pu`uhau`oki.

¹² Porter (1979b) shows 25.

¹³ *Till* is any deposit, transported via the glacier and placed along broad areas either adjacent to or at the toe of the glacier, but predominantly the latter. *Moraine* is any consolidated or unconsolidated deposit of material displaced by a glacier and deposited together within a fairly discrete area. Lateral moraines are parallel to the direction of the glacier's movement while terminal moraines represent material that is deposited or at the end of the glacier's movement. Till is usually a component of moraines.

The NRMP conceptualizes Maunakea's summit landscape as four wedges or pie-shaped pieces that share a common apex located on Pu`uwēkiu, roughly at the center of the MKSR (see Figure 3-3).

- The segment between 290 degrees and 20 degrees along the arc of the MKSR boundary includes the area commonly referred to as the northern plateau. The plateau has fairly uniform slopes with only small topographic breaks and shallow gullies cut into its surface. Within this area, the elevation line of approximately 12,900 feet marks a division in surface materials, with primarily till below the line and lava flows and cinders above. The entire surface is rocky and rough, with the primary difference in the surface materials being the size and shape of the rocks.
- The segment from 20 degrees to 70 degrees is dominated by cinder cones aligned from the northeast to southwest. Slopes are steep on the cones and moderately sloped between them. Between the cones, the surface is predominately till, with some larger lava pieces around the bases of the cones. As on the northern plateau area, there is only minor incision of gullies into the land surface.
- The segment from 70 degrees to 150 degrees has relatively uniform slopes and ground cover, with the latter being dominated by till. There are only moderate gullies cut into the surface, and gulches that become well defined are further downslope, below the MKSR boundary. Several of these downslope gulches fall within the large Wailuku watershed, which extends to the coast near Hilo.
- The final segment (between 150 degrees and 290 degrees) includes both NAR parcels. Cinder cones fall along margins of this area, and as a result, slopes are steep on the cones with surfaces dominated by cinder and lava flows around the bases. The western portions of this arc are dominated by lava flows, with rough `a`ā covering most of the surface. Surfaces range from rough, broken areas with large debris to smooth areas with small particles, due in part to glaciers scraping over the lava. The area is unique, in part because of the presence of glacial moraines that were deposited along the sides and at the terminal positions of the glaciers. This piece contains the most defined drainage network in the summit area, Põhakuloa Gulch. The wedge-shaped Mauna Kea Ice Age NAR parcel contains hundreds of scattered outcrops of hawaiite formed by the interaction of glacial ice and hot volcanic ejecta.

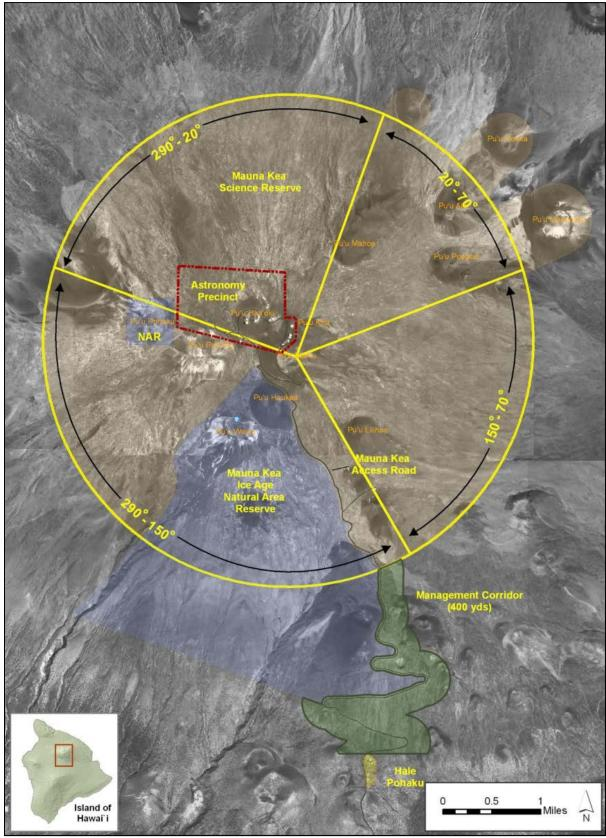


Figure 3-4: Maunakea Physiographic Segments

Source: University of Hawai`i 2009c Figure 2.1-7

3.1.1.3 Glacial Features

As reported in Macdonald and Abbott (1983: 258), Porter (1979) estimated that during the last glaciation of the Pleistocene epoch, an ice cap covered approximately 27 square miles of the summit area of Maunakea. The estimated average ice thickness in the summit region during the most recent period of glaciation was 200 feet, and the ice is believed to have been up to 350 feet thick in places. Within the limits of this glacier, which reached down to the 11,000 and even the 10,500-foot elevation, many areas were scraped bare of ash and cinder.

Areas of buried ground ice in the craters of two of the summit cinder cones were documented by Woodcock (1974); the study indicated that permafrost existed near the summit at that time, when the mean annual temperature was below freezing. In the period 2012 through 2016 researchers conducted an investigation to reassess the presence of permafrost in the summit region. Permafrost was found to remain at Pu'uwēkiu, but it had retreated both in horizontal extent and thickness relative to the conditions reported in the 1970s and is predicted to completely disappear soon (Schorghofer et al., 2017). Permafrost was also found to be present at Pu'uhaukea and is the largest known perennially frozen body in The Schorghofer investigation also looked for but found no permafrost at Hawai'i. Pu'uwai'au, Pu'upōhaku, Pu'upoli'ahu, Pu'ulīlīnoe, and north of the CFHT but no evidence of permafrost was observed despite these being the locations deemed to have the highest likelihood of permafrost due to their exposure and similarities to locations where permafrost was found (Schorghofer et al., 2017). The investigation found that Lake Wai'au is not the result of underlying permafrost but suggested that a fine-grained material is the impermeable layer that causes a perched water table (Schorghofer et al., 2017).

The glacial features found on Maunakea are unique to glaciated terrains. However, those few that are in the Astronomy Precinct are not unique on Maunakea, and better examples are widely distributed in other parts of the summit. The degree of glacial polishing is related to the thickness of the overlying ice and the length of time it was present among other factors; because the glacial ice cap in the Astronomy Precinct was less thick than at lower elevations southeast of the summit, glacial polishing and striations are poorly developed there. The last glaciers melted in the area 10,000-13,000 years ago, leaving boulders once being transported in the ice standing on high places as the ice melted. Such glacial erratics¹⁴ and other debris form extensive deposits of glacial till about a mile downslope from the Astronomy Precinct, but the glaciers were never extensive enough to form the kinds of widespread glacial moraines that are preserved on the south flank of Maunakea.

3.1.1.4 <u>National Natural Landmark Designation</u>

The U.S. Department of Interior, National Park Service administers the National Natural Landmarks Program and designated a portion of Maunakea as a National Natural Landmark (NNL) in November 1972. NNLs are natural areas that the Secretary of the U.S. Department of the Interior has determined to be one of the best examples of a type of biotic community or geologic feature in its biophysiographic providence in the nation. In making the NNL designation, the Department of the Interior referred specifically to its status as the highest insular mountain in the United States, standing more than 30,000 feet above its

¹⁴ "Glacial erratics" are stones and rocks that were transported by a glacier and then left behind after it melted. They can range in size from pebbles to large boulders.

submerged base at the bottom of the Pacific Ocean, the presence of the highest lake in the United States (Lake Wai'au), and the indisputable evidence of glaciation above the 11,000-foot level.

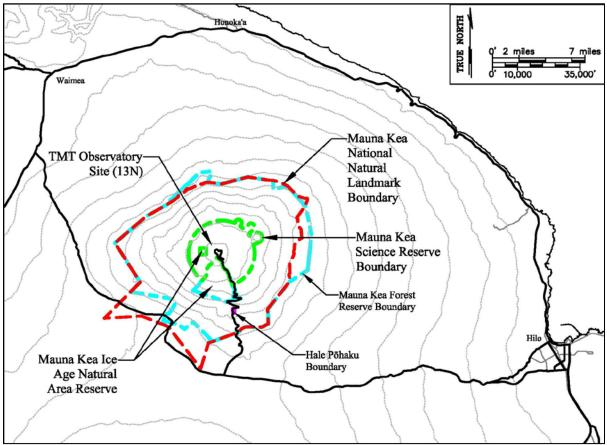


Figure 3-5: Maunakea National Natural Landmark

Source: University of Hawai'i, 2010.

3.1.2 Soils

3.1.2.1 Soils in the Mauna Kea Science Reserve

As described in the NRMP, from 9,000 feet upward Maunakea is a dry environment with much of its surface covered with rock that has been moderately altered by biogeochemical reactions. Due primarily to low rates of precipitation and a cool temperature regime, biogeochemical weathering of rocks is very slow and predominately mechanical in nature. This environmental setting is the primary reason why so much of the area does not contain soils and why disturbances to surface features remain visible for long periods.

The Natural Resources Conservation Service has classified higher elevations of the MKSR as Very Stony Land or Cinder Land composed entirely of post-shield volcanic material (see Figure 3-6).¹⁵ A combination of coarse gravel to cobble-sized pieces of cinder and lava covers the ground surface of most of the summit area. Cinder is the dominant component of the cinder cones forming the summit and it is this debris that makes up the outer slopes of the

¹⁵ See information on soils from the Natural Resources Conservation Service at: <u>http://www.hi.nrcs.usda.gov/soils.html</u>.

cones (Porter 1972b; Wood 1980; Wolfe et al. 1997). Areas that were capped by lava flows at the summit plateau are relatively flat and dark grey to black in color, with a low albedo (surface reflectivity); ` $a`\bar{a}$ flows deposited before glaciers covered the summit area later lost their original craggy surfaces when glaciers slid over them. Exposed outcrops of moraine and till from these glacial icecaps are composed of poorly sorted cobbles, rocks, and boulders (Wolfe et al. 1997). Rills and small gullies incising the flanks of Pu`upoli`ahu, Pu`uwai`au, and other cones are indicative of a naturally altered layer that is less porous and more prone to erosion than cones that contain more porous layers of ash or other material (Wolfe et al. 1997).

Lava flow outcrops are scattered throughout the MKSR, poking out from layers of cinder, till, and a slowly increasing coating of finer particles as one descends the mountain. Many of these outcrop formations are the result of lava erupting under the icecaps of the glacial periods.

3.1.2.2 Soils at Halepōhaku and Mauna Kea Access Road

The NRMP reports that the ground surface of the lower-elevation Halepōhaku facilities is covered with small particles that are several centimeters deep in some locations. The slopes of cinder cones in the vicinity of Halepōhaku are comprised of larger fragments than those of the summit and have been dusted with fine-grained particles. The lowest lying areas are littered with cinder and small lava rocks. The area around the existing Halepōhaku facilities has been extensively modified by construction around buildings, and is impacted by minor gullying, especially in the upper portions where water runoff is concentrated from parking areas and roof drainage. The undisturbed surfaces are covered with loose volcanic blocks overlying fine grained sand of volcanic origin; clumps of vegetation have trapped high mounds of wind-blown sand.

Following the construction of the Mauna Kea Access Road, erosion of materials next to the roadway has been an issue during heavy rainfall or rapid snow erosion. Past episodes have transported loose material as much as 300 feet downslope from the road, but the construction of settling basins along the roadway has largely mitigated this occurrence.

The Hawai`i Electric Light Company transformer substation is located in a natural saddle, or dip, between Pu`ukalepeamoa to the south and a cinder cone and crater associated with Kilohana to the north. The Hawai`i Electric Light Company enclosure is mostly sited on a thick layer of imported gravel fill, and has had no impact on surrounding geologic structures. The surface underlying this fill consists of unconsolidated sand and gravel that has been unaffected by surface water runoff. The adjoining cinder cone slopes are covered with debris from volcanic eruptions, consisting mostly of broken volcanic bombs.

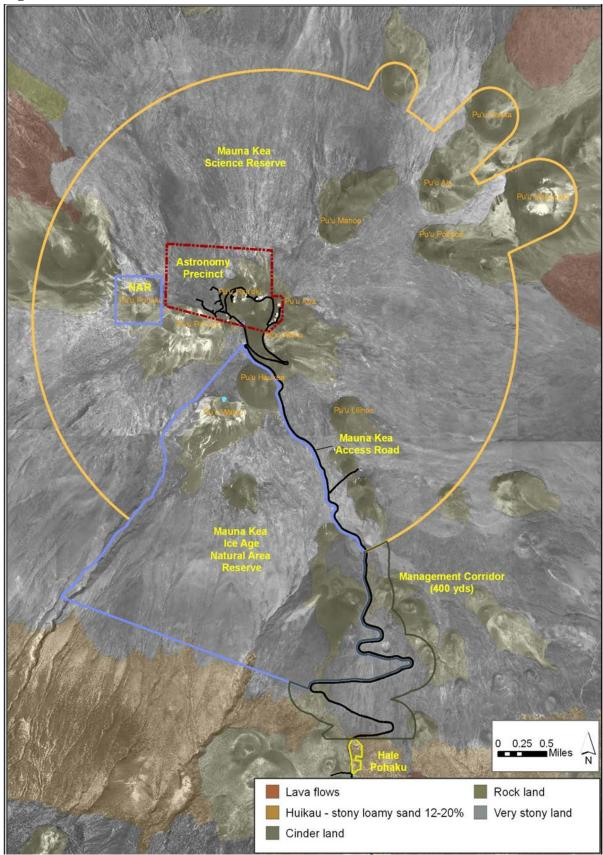


Figure 3-6 Soils of Maunakea

Source: University of Hawaii 2009c Figure 2.1-13

3.2 CLIMATE AND AIR QUALITY

3.2.1 INTRODUCTION

As discussed in the NRMP, at the upper elevations of Maunakea the prevailing conditions are dry, windy, and cool, with high visibility and low surface albedo. Ugolini (1974) classified it as semi-arid, barren alpine desert tundra. The atmospheric feature that most strongly influences its climatic regime is the North Pacific Anticyclone.¹⁶ The anticyclone is formed as warm air from the equatorial zones rises and moves north toward latitude 30° North, where the air cools and sinks back toward the earth's surface. A result of the sinking air is the trade winds that blow outward from the center of the cell, and in this case, toward the Hawaiian Islands.

As the warm air sinks and blows from the northeast, it encounters rising air from the ocean surface that cools as it rises, and at the point of contact between the two air parcels the layer of warm air overlies the cool air. This atmospheric feature is termed an inversion; in Hawai`i it is commonly called the trade wind inversion. In vertical profile, the air column around

Hawai'i under this climatic regime can be described as comprising three layers: from sea level to 2,000 feet is the marine layer, where evaporation from the ocean lifts water upwards; from 2,000 feet to 7,000 feet is the cloud layer, where water in the air parcel condenses, forming clouds; and from 7,000 feet to approximately 20,000 feet is the dry inversion zone, where the atmosphere is dry and stable. The photograph to the right illustrates a typical inversion capping of the clouds at approximately 7,500 feet.



The NRMP identifies just two meteorological seasons in Hawai'i – summer (May – September) and winter (October –April), with the trade winds blowing approximately 80 percent of the time in the summer and 50 percent of the time in the winter. Pre-contact Hawaiians recognized these two seasons as the warm (summer) season ($Ka'\bar{u}$) and the cool (winter) season (ho'oilo). Rainfall associated with the trade winds occurs when the moist air encounters the mountain slopes and is forced upwards; the lower temperature that prevails at higher elevations causes the moisture in the air to condense and form clouds which often generate rain.

The past and existing uses and activities on Maunakea have not changed the climate on the island. While emissions from internal combustion engines used in vehicles and other equipment operating on Maunakea have incrementally contributed greenhouse gases that affect global climate, their contribution is tiny relative to other sources in Hawai`i and elsewhere.

¹⁶ This semi-permanent high pressure ridge is located some 2,000 miles north and east of the Hawaiian Islands, shifting its center from latitude 30° N, longitude 130° W, in the winter, to latitude 40° N, longitude 150 W, in the summer.

3.2.2 TEMPERATURE

The NRMP reports that annual temperatures on Maunakea vary only slightly over the course of the year. According to (da Silva 2006), the mean daily temperature difference is only $7.5^{\circ}F$ at the summit of Maunakea between the coldest month and the warmest month. During winter, the mean daily minimum temperature is $32.5^{\circ}F$; during the summer, the mean daily maximum is $40^{\circ}F$.

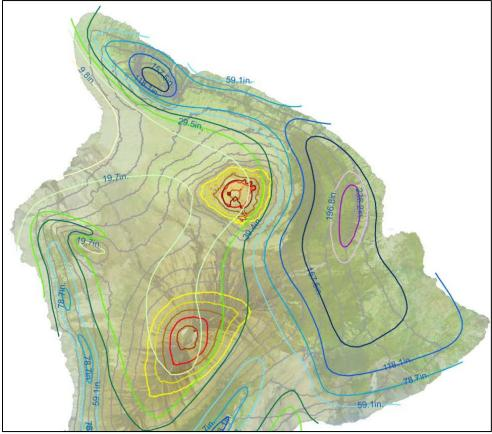
Mean monthly temperatures above the inversion layer generally range between 25°F and 33°F in January and between 38°F and 43°F in September (da Silva 2006). Even though variability between annual mean lows and highs is minimal, temperature ranges recorded at the summit area are quite large, ranging from 2°F to 61°F. Average temperatures at Halepōhaku, at 9,000 feet, range between 30°F and 40°F throughout the year (Group 70 International 1999).

3.2.3 PRECIPITATION AND HUMIDITY

3.2.3.1 <u>Precipitation</u>

The highest trade wind rainfall rates occur on the windward sides of the islands, in an elevation band of 2,500 to 7,000 feet. The trade wind inversion caps upward migration of the clouds at 7,000 feet; as a result, Maunakea remains dry from that elevation upwards when the trade wind inversion is present (da Silva 2006). As shown by the rainfall isohyetal lines depicted on Figure 3-7, average annual rainfall totals show a significant decrease from 7,000 feet to the summit. The average annual rainfall map reproduced in the NRMP indicates that precipitation within the MKSR averages less than 20 inches per year on the upper reaches of Maunakea and between 25 and 30 inches per year at Halepōhaku. However, other data reported within the report demonstrate that there is a good deal of variability.





Source: University of Hawai`i 2009, Figure 2.1-16

The longest period of record for statistical data representative of the summit area climate is from the National Weather Service (NWS) station "Mauna Kea Observatory 1", at an elevation of 13,780 feet. The data set represents a 31-year-long period, from 1969–2000. For this period, average annual precipitation is reported as 7.41 inches. The Subaru Telescope recorded precipitation data for a period of seven years from 1999 to 2005. Mean annual precipitation during that period was estimated at 15.5 inches by interpolating annual precipitation from a cumulative plot for 1999–2003 (Miyashita et al. 2004).¹⁷ Ehlmann et al. (2005) reports annual precipitation as a range of 4.7 to 17.7 inches recorded at the Very Long Baseline Array (VLBA), located below the summit area. It is obvious from these numbers that the mean precipitation is variable year to year.

The amount and duration of snow and ice covering the summit during the months of November – March is variable (Laws and Woodcock 1981). Da Silva (2006) reports that snowpack volumes fluctuate from year to year as does, most likely, the formation of ice. The authors of the NRMP were unable to locate data on average snowfall, snowpack volumes, or patterns of ice formation for the MKSR in the literature. However, based upon precipitation occurrence, associated relative humidity, and average temperatures, da Silva (2006) calculated that snowfall was more likely to occur at the MKSR in January than in any other month.

¹⁷ This value includes the contribution from snowfall, although the efficiency of snow capture by the recording instrument is unknown.

3.2.3.2 <u>Humidity</u>

Data summarized in the NRMP indicate that average monthly relative humidity on Maunakea is relatively constant. The highest average monthly value occurs during November (41 percent) and the lowest during April (30 percent). Over the course of the year, the average is approximately 36 percent (da Silva 2006). The same source reports that the dew point is also relatively consistent, having an annual mean value of 4.1° F.

3.2.3.3 <u>Wind</u>

Winds on the summit of Maunakea are most often from the east and exceed 22 miles per hour (10 meters per second) a substantial proportion of the time with the highest average winds occurring in the winter months (see Figure 3-8 and Figure 3-9).

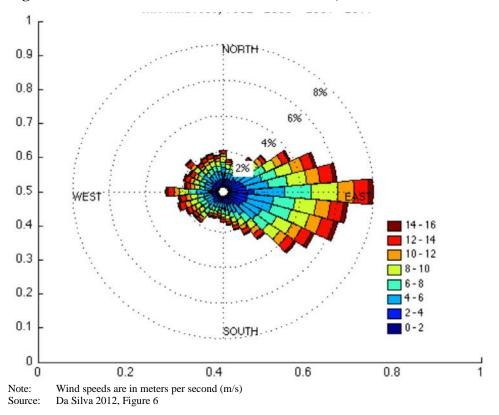
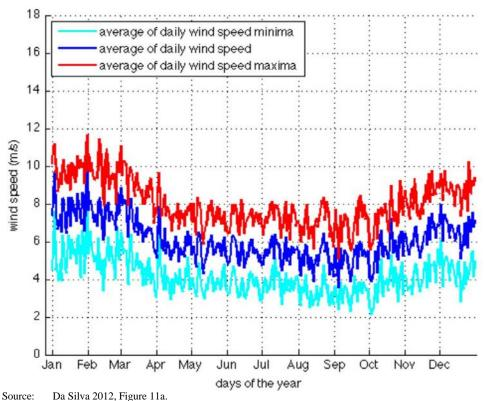


Figure 3-8: Annual Wind Roses for Maunakea, 1982-2003 + 2007-2011





3.2.4 AIR QUALITY

3.2.4.1 Applicable Air Quality Standards

The U.S. Environmental Protection Agency has set national ambient air quality standards (NAAQS) for ozone, nitrogen dioxide, carbon monoxide, sulfur dioxide, 2.5-micron and 10-micron particulate matter ($PM_{2.5}$ and PM_{10}), and airborne lead. These standards establish the maximum concentrations of pollution considered acceptable, with an adequate margin of safety, to protect the public health and welfare. The State of Hawai`i has its own ambient air quality standards, and in some cases, they are more stringent than the federal standards.

Both state and national air quality standards consist of two parts: (i) an allowable concentration of a pollutant, and (ii) an averaging time over which the concentration is measured. The allowable concentrations are based on the results of studies of the effects of the pollutants on human health, crops, and vegetation, and, in some cases, damage to paint and other materials. The averaging times are based on whether the damage caused by the pollutant is more likely to occur during exposure to a high concentration for a short time (one hour, for instance), or to a lower average concentration over a longer period (8 hours, 24 hours, or one month). For some pollutants, there is more than one air quality standard, reflecting both its short-term and long-term effects. Table 3.1 presents the state and national ambient air quality standards for selected pollutants.

	Standards		
		Federal Primary ^a	Federal Secondary ^b
Pollutant	Hawai'i State	(Health)	(Welfare)
Carbon Monoxide (CO)			
1 Hour ¹	9 ppm	35 ppm	
8 Hour ¹	4.4 ppm	9 ppm	
Nitrogen Dioxide (NO2)	•		
1 Hour		0.1 ppm	
Annual Mean		0.053 ppm	0.053 ppm
Annual Average	70 ug/m ³ (0.04 ppm)		
PM10 ^c			
24 Hour ³	150 ug/m ³	150 ug/m ³	150 ug/m ³
Annual (Arithmetic) ²	50 ug/m ³		
PM2.5 ^d			
24 Hour ⁵		35 ug/m³	35 ug/m ³
Annual (Arithmetic) ⁴		12 ug/m ³	15 ug/m ³
Ozone (O ₃)		g	
8 Hour Rolling Average	157 ug/m ³ (0.08 ppm)	0.070 ppm	0.070 ppm
Sulfur Dioxide (SO ₂)		pp	
1 Hour		0.075 ppm	
3 Hour ¹	0.5 ppm		1,300 ug/m ³ (0.5 ppm)
24 Hour Block Average	0.14 ppm	0.14 ppm	
Annual Average	80 ug/m ³ (0.03 ppm)	80 ug/m ³ (0.03 ppm)	
Lead (Pb)			
3 Months (Arithmetic)	1.5 ug/m ³	0.15 ug/m ³	0.15 ug/m ³
Hydrogen Sulfide (H ₂ S)		g,	
1 Hour	0.025 ppm		
		hch – HAR Chapter 59 and Enviro	onmental Protection Agency (EPA).
https://www.epa.gov/criteria-air-pollutants/naaqs-table			
Notes: ^a Designated to prevent against adverse effects on public health			
^b Designated to prevent against adverse effects on public welfare, including effects on comfort, visibility, vegetation, animals, aesthetic values, and soiling and deterioration of materials.			
^c Particulate matter 10 microns or less in diameter			
^d Particulate matter 2.5 microns or less in diameter.			
⁽¹⁾ Not to be exceeded more than once per year.			
⁽²⁾ Due to a lack of evidence linking health problems to long-term exposure to coarse particle pollution, the agency revoked the annual PM ₁₀ standard in 2006 (effective December 17, 2006).			
⁽³⁾ Not to be exceeded more than once per year on average over 3 years.			
⁽⁴⁾ To attain this standard, the 3-year average of the weighted annual mean PM _{2.5} concentrations from single or multiple			
community-oriented monitors must not exceed $15.0 \ \mu g/m^3$.			
⁽⁵⁾ To attain this standard, the 3-year average of the 98th percentile of 24-hour concentrations at each population-oriented			
monitor within an area must not exceed 35 μ g/m ³ (effective December 17, 2006).			

 Table 3.1:
 State and National Ambient Air Quality Standards

3.2.4.2 Existing Air Quality

The quality of the air at the summit of Maunakea is known throughout the astronomy community to be excellent for viewing. Less is known about other aspects of air quality at the summit because no regular air quality monitoring is performed there. Five Hawai'i Department of Health (HDOH) monitoring stations do exist at other locations on the island, including Hilo, Kona, and three locations in the Puna District; however, all of these monitor air quality below the trade-wind inversion layer and the data from them are not representative of conditions in the project area. Potential sources of air pollutant emissions at the summit include vehicle exhaust and fugitive dust from road grading, construction, and other activities conducted on unpaved surfaces. The volume of this activity is low, however, and scientists

do not believe that the resulting emissions are sufficient to have a measurable effect on air quality.

Although there is no active monitoring for air quality at the Maunakea summit, the NRMP reports that the National Oceanic and Atmospheric Administration (NOAA) Mauna Loa Observatory has collected air quality data for the summit of Maunaloa since its construction in 1956 (Juvik and Juvik 1998; Barnes 2008). These indicate that for the air pollutants considered by HDOH to be of greatest concern (ozone, carbon monoxide, and sulfur dioxide), the air quality at Maunaloa is excellent. Given the similarities between the two locations, the overall air quality at Maunakea is believed to be excellent as well (NASA 2005; Barnes 2008).

Early 2008 volcanic activity from Halema`uma`u Crater at Kīlauea Volcano released record amounts of sulfur dioxide, as much as 4.4 million pounds/day (2,000 tonnes/day), and ambient air concentrations were found to exceed 40 ppm along the road neighboring the Kīlauea crater's rim (U.S. Geological Survey 2008b). This far exceeds the HDOH and federal air quality standards for this pollutant, which limits sulfur dioxide concentrations to 0.14 ppm based on a 24-hour averaging period (State of Hawai'i Department of Health January 17, 2013). Because of the presence of such a major source less than 40 miles to the southeast of the Maunakea summit, the possibility that ongoing eruptions from Kīlauea volcano might contribute airborne particulates and/or sulfur dioxide to the Maunakea summit area was also evaluated during preparation of the NRMP. Using data from the NOAA Mauna Loa Observatory and elsewhere, researchers concluded that gas and ash debris emitted from Kīlauea are most likely kept below the inversion layer when it is present and that even when it is not there are no significant observable increases in high-altitude airborne particulates that can be directly associated with the new vent (Barnes 2008).

The current development and activities within the UH Management Area on Maunakea has not significantly affected air quality in the region. The activity with the greatest affect is vehicle travel in the area, particularly on unpaved roadways. Vehicle emissions include some of the pollutants listed in Table 3.1; however, the number of vehicles in the region is small and the trade winds quickly move any pollutants out of the region. Travel on unpaved roads generates dust. The visible dust is not $PM_{2.5}$ or PM_{10} , it is primarily of much larger particle size and generally settles back to the ground quickly after being kicked up. The dust is not a significant air quality human health concern but may affect certain biological resources, which is discussed in Section 3.4.

3.3 HYDROLOGY

3.3.1 SURFACE WATER

3.3.1.1 <u>Streams and Surface Water Runoff</u>

There are no regularly flowing or perennial streams in the MKSR or in the vicinity of Halepōhaku. The Wailuku River is the only river whose numerous gulches extend along the upper flanks of Maunakea, and stream flow is considered to be perennial where the gulches come together, downslope near the elevation of 10,000 feet. The only surface water regularly present in the summit region is Lake Wai'au within the adjacent Mauna Kea Ice Age NAR.

Drainage at the summit occurs by percolation of rainfall through the cinder and broken rock substrates. Runoff from paved surfaces is directed to lined channels that conduct the water to collection basins or dry wells, where it then percolates. This system assists in the prevention of surface erosion.

Only during times of heavy rainfall will a few of the normally dry channels nearby have flowing water. The drainage patterns in the UH Management Area have been minimally impacted by the development. On the cinder cones, the introduction of impervious surfaces has not resulted in surface runoff, as the cinder is so pervious that the capacity to absorb water has always been greater than the rate of precipitation. The Mauna Kea Access Road does create surface runoff and slightly alters the path of natural surface runoff. Because there are numerous points of discharge along the road and the rates of discharge at each are fairly small, the resulting erosion and deposition of materials are minor. Past rainfall events have been known to transport loose material as far as 300 feet downslope from the road, but the construction of settling basins along the roadway has largely mitigated this occurrence. Even on those infrequent occasions when surface runoff does occur, it generally does not extend below an elevation of 6,000 feet, which means that the majority of the water ultimately ends up percolating and becoming groundwater recharge with only a small amount lost to evaporation.

3.3.1.2 <u>Lakes</u>

Lake Wai'au is located at the bottom of Pu'uwai'au and is one of Hawai'i's few confined surface water bodies and one of the highest alpine lakes in the Unites States. Lake Wai'au is believed to have formed approximately 15,000 years ago following the last glacial retreat. The lake, when full, is heart-shaped, 300 feet in diameter, has a maximum depth of roughly 7.5 feet, and sits at an elevation of 13,020 feet on the southern flank of Maunakea. Its water is derived from snow melt and precipitation within the watershed; it is not nourished by relic layers of ice or permafrost within the ground.

The presence of Lake Wai'au is attributable to an impermeable layer within Pu`uwai`au that creates a perched¹⁸ aquifer, which is a limited aquifer that occurs above the regional aquifer. Evidence of an impermeable layer such as ash and its clay-rich weathering products below the lake was found during an electrical resistivity tomography investigations in the 2010s (Leopold et al., 2016). In the absence of this impermeable layer, the rainwater and snowmelt would continue its downward migration to the regional aquifer. Topography limits the lake's watershed to about 35 acres and does not include any portion of the UH Management Area.

Researchers (Woodcock A.H., 1980) have long thought that Lake Wai'au is sensitive to precipitation levels, and the ongoing drought conditions that affected the summit area from roughly 2011 to 2013 are believed to have caused the declining water levels observed during that time (Patrick and Delparte, 2014). In December 2013, scientists visiting the lake observed an unprecedented sight; Lake Wai'au measured a mere 1,240 square feet and was less than a half-foot deep (Patrick and Delparte, 2014) (see Figure 3-10 below). While the lake size was known to fluctuate over time, this dramatic reduction caused concern, given the

¹⁸ A perched aquifer is an aquifer that occurs above the regional water table, in the unsaturated zone. This occurs when there is an impermeable layer of rock or sediment (known as an aquiclude) or relatively impermeable layer (known as an aquitard) above the main aquifer but below the surface of the land.

possibility of losing a specialized ecosystem as well as a prominent feature of Hawaiian ethnogeography. USGS scientists at HVO as well as collaborators, including Idaho State University and OMKM staff, continued to study the conditions at Lake Wai'au after the December 2013 observation. As of November 2014, precipitation over the preceding twelve months had entirely restored the lake, and it has not reduced in size substantially since that The sustained recovery provides strong evidence that the previous multi-year time. shrinkage was due to drought as opposed to changes in the volcanic system.

Figure 3-10 Effect of Draught on Water Levels in Lake Wai'au



Prior to 2010, the lake area was typically 1.25-1.75 acres, with the maximum size outlined in yellow in the top left image (depth was ~10 feet). By late 2013, the lake was just 1,000-2,000 square feet (<0.05 acre) in area. Based on the National Drought Mitigation Center's data, since 2008 precipitation has been sparse at the summit of Maunakea during this period.

Photographs courtesy of OMKM, modified from Patrick and Delparte (2014). Source:

Surface water, sometimes referred to as a pond or puddle, is sometimes also present in Pu'upōhaku. The pond never exceeds a depth of roughly 3 feet and an area of roughly 15,000 square feet (0.3 acre). Similar to Lake Wai'au, the electrical resistivity tomography investigation conducted in the 2010s (Leopold et al., 2016) indicated that an impermeable layer such as ash and its clay-rich weathering products was present at a depth of roughly 8 meter (2.5 meters) below the ground surface below the pond area.

3.3.2 GROUNDWATER

The long-standing beliefs regarding groundwater in the Hawaiian Islands is based on Sterns and MacDonald's work in the 1930s and 1940s. Figure 3-11 provides an illustration of their simplified conceptual model for groundwater in Hawai'i; part "A" represents relatively uneroded islands such as Hawai'i Island and part "B" represents more eroded islands like Oʻahu.

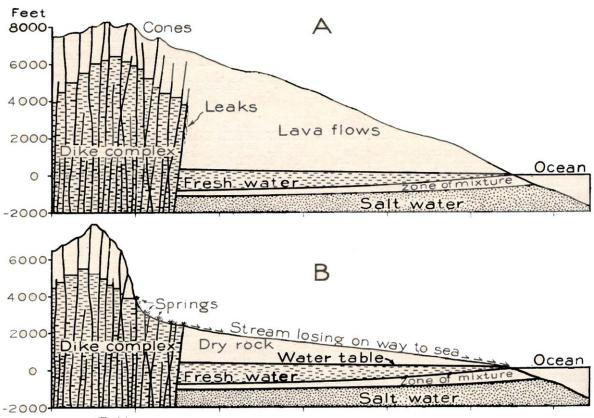


Figure 3-11: Sterns and MacDonald Groundwater Conceptual Model

Source: Sterns and MacDonald 1935.

The occurrence of groundwater beneath the summit area is either perched or high-level dike complex groundwater. Limited perched groundwater is evident where Lake Wai'au and the pond at Pu'upōhaku provide surface water evidence of perched groundwater; additional limited perched groundwater may occur in the summit area subsurface but not have surface "High-level" groundwater means that the groundwater is impounded by expression. subsurface geologic structures, such as intrusive dikes, which compartmentalize the groundwater, and are believed to be common in the summit regions of all Hawaiian shield volcanoes as illustrated in Figure 3-11. Although groundwater is the primary source of drinking water in Hawai'i, there are no wells extracting groundwater near the summit, since it is considered uneconomical to drill a well deep enough to reach the groundwater and pump it to the surface. The nearest production well is located approximately 12 miles away in Waiki'i Ranch along Saddle Road; the ground elevation at the well is 4,260 feet above mean sea level (MSL) and the static water level in the well was measured at 1,280 feet above MSL in 1988. This indicates that the Waiki'i well is also high-level dike impounded groundwater, but as there are many dikes and other high-level groundwater bodies nearer the summit have higher static water elevations, this well is surely tapping a dike compartment that does not receive any water from the summit area.

The Astronomy Precinct is located entirely above the Waimea Aquifer (Figure 3-12), which has a sustainable yield of 24 million gallons a day. Halepōhaku is located above the Onomea Aquifer system (Figure 3-12). There are no wells in the vicinity of Halepōhaku, because,

similar to the summit area, the groundwater is assumed to be at such a great depth that it is not considered economical to use it.

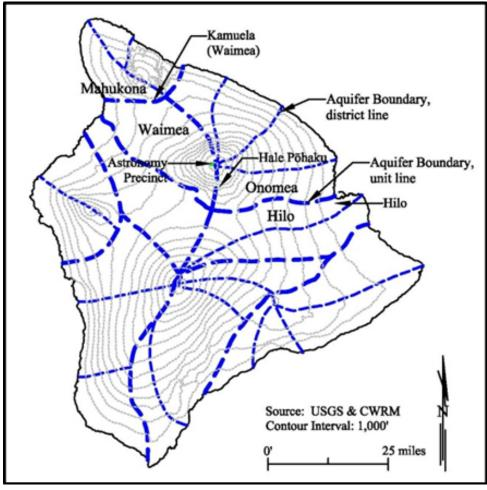


Figure 3-12: Groundwater Aquifers on the Island of Hawai`i

As evidenced by modest spring and seeps, shallow perched groundwater does exist in the mountain's flanks below the summit area. The most prominent of these springs and seeps are the series of springs found near Pōhakuloa and Waikahalulu Gulches. The gulches are on Maunakea's south flank at a distance of approximately 3.25 and 1.25 miles west of Halepōhaku, respectively, and are believed to be associated with perched groundwater in glacial deposits. Scientific dating tests of the springs' water indicate that it is recent, meaning that the water is not from the melting of ancient subsurface ice or permafrost, and analyses of the water shows it to be indicative of rainfall at the summit region. This means that at least some of the rainfall and snow melt in the summit region percolates downward to a perching layer to ultimately discharge at the ground surface as a spring or seep.

All of the areas for which UH is seeking a land authorization are situated *mauka* of the Underground Injection Control line established by HDOH and regulated under HAR Title 11, Chapter 23 (§11-23). The designation, which stems from the fact that the total dissolved solids (TDS) concentration of the groundwater is less than five thousand parts per million, means that the aquifer is an existing or potential source of drinking water.

Although the Sterns and MacDonald conceptual model has long been accepted to generally represent Hawai'i's groundwater system, more recent investigations have shown that the overall system, particularly in the island core and deeper flanks, is much more nuanced. Resistivity studies, gravity studies, and/or deep borings in the saddle between Maunakea and Maunaloa, Hilo, and Kona have suggested that (a) perched groundwater associated with ash, historic soil, or pyroclastic aquacludes are more prevalent than previously thought; (b) highlevel dike confined groundwater is likely more widespread than previously thought, with dikes extending under the saddle between Maunakea and Maunaloa and other volcanoes; and (c) distinct groundwater aquifers occur in the shield lava flows on the flanks of the mountains, separated by ash layers, historic soil layers, and other aquacludes, and these groundwater bodies can have different hydrostatic heads and water quality characteristics. These recent studies suggest that the very small quantities of water from the summit area where the observatories are located that eventually reach the high-level dike-confined aquifer under the summit area are less likely to eventually be captured in a potable water well than the Sterns and MacDonald conceptual model suggests. These more recent studies will be more thoroughly explored in the EIS.

The existing wastewater systems at Halepōhaku, and the individual wastewater systems operated by each observatory on Maunakea have all been designed to meet the HDOH permit requirements for sanitary waste systems. Domestic type wastewater is discharged into these approved systems, and there is no direct discharge into the ground. The collected solids are pumped out of the systems on a regular basis, hauled off the mountain, and disposed of in approved facilities. The natural nutrient removal that takes place over the decades-long travel time from the summit, to the groundwater aquifer, and ultimately discharged or extracted from a well (the nearest wells are the Waiki`i wells) results in no impact to the discharge due to the introduction of the domestic wastewater. The wastewater generated during mirror washing is not directed into any of these systems and instead, is fully containerized and hauled down the mountain for disposal. It has been shown that the past disposal practices of mirror washing wastewater have not had a significant impact on water quality. Developments and activities within the UH Management Area have a negligible effect on natural water quality.

3.4 **BIOTIC ENVIRONMENT¹⁹**

Ecosystems on Maunakea range from highly modified fertile lowlands to an alpine stone desert. For the NRMP, the ecosystems under consideration are those found above approximately 9,000 feet, beginning at Halepōhaku. High elevation ecosystems on Maunakea can be divided into two basic types: (i) the subalpine ecosystem (from approximately 5,600 feet to 9,800 feet elevation), and (ii) the alpine ecosystem, which occurs above 9,800 feet. The shift from subalpine to alpine ecosystems is determined by the elevation of the nocturnal ground frost line (Mueller-Dombois and Fosberg 1998). The subalpine and alpine ecosystems can be further subdivided by vegetation community, as described in Section 3.4.1.

The following sections (Sections 3.4.1 through 3.4.4) discuss the plant, invertebrate, bird, and mammal species found in the subalpine and alpine ecosystems of Maunakea, with the focus

¹⁹ Discussion is extracted/modified from the 2009 NRMP.

being on the MKSR and Halepōhaku. Each section also reviews previous research for each group (especially biological surveys) done at Halepōhaku and the MKSR, as well as information gaps, and threats to native populations of plants and animals. The remainder of this section is divided into the following parts:

Section 3.4.1 discusses the botanical resources present in and around the MKSR and related areas.

- Section 3.4.2 discusses invertebrate resources.
- Section 3.4.3 describes the avian biota that are present.
- Section 3.4.4 describes the mammals that occur in the area.

3.4.1 BOTANICAL RESOURCES

Section 2.2.1 of the NRMP contains detailed information concerning the botanical resources of the upper slopes of Maunakea, focusing on conditions at Halepōhaku (and surrounding areas), the Mauna Kea Access Road (from Halepōhaku to the summit), and the MKSR.²⁰ This section summarizes that information.²¹ Subsequent to publication of the NRMP, a botanical baseline survey was performed in 2011 and the results were published in 2013 (Gerrish 2013). The need for a baseline inventory was stated in the NRMP, noting that there had never been a comprehensive quantitative study of the plant communities of the UH Management Areas on Maunakea. Information from this survey is also included in this section, updating information found in the NRMP as appropriate.²²

As discussed in Aldrich (2005), the makeup of the high elevation plant communities differs depending on whether they are located in the subalpine or alpine ecosystems. Some plant species are found in both ecosystem types, but most flowering plants are limited to the subalpine ecosystem, which is found below the nocturnal ground frost line.²³ Halepōhaku and the lower portions of the Mauna Kea Access Road fall into the subalpine community, which can be further divided into māmane woodlands and subalpine shrublands. The MKSR and upper portions of the Mauna Kea Access Road fall within the alpine community.

²⁰ Information on the plants found in these areas was gathered primarily from botanical accounts of high elevation habitats on Mauna Kea (Hartt and Neal 1940; Smith et al. 1982; Char 1985, 1990, 1999b, a; Group 70 International 2000; Pacific Analytics 2004), two review reports (Conant et al. 2004; Aldrich 2005), general accounts on high elevation flora in the Hawaiian Islands (Gagné and Cuddihy 1990; Wagner et al. 1990; Mueller-Dombois and Fosberg 1998); and a variety of other scientific publications that provided additional information on the area. The NRMP notes that the great majority of the survey work in the MKSR has been qualitative rather than quantitative vegetation surveys and has been focused on areas considered for future telescope construction. There have been no studies of vegetation communities on Maunakea between the upper edge of Halepõhaku (9,340 feet) and 11,800 feet.

²¹ Complete listing of vascular plants occurring at Halepõhaku and the MKSR is presented in Table 2.2-3 of the NRMP. Lichen species are presented in Table 2.2-4 of the NRMP, and mosses in are listed in Table 2.2-5 of the NRMP. Threats to the subalpine and alpine plant communities of Maunakea are discussed in NRMP Section 2.2.1.3. Photos of common native species found in the subalpine and alpine zones are presented in Figure 2.2-2 of the NRMP. The NRMP presents photos of rare plants (Threatened, Endangered, Candidate, Species of Concern) in Figure 2.2-3 of the NRMP and photos of common invasive species are presented in Figure 2.2-4 of the NRMP.

²² Gerrish's 2011 survey findings differ somewhat from the zonation described in the NRMP, in part due to his survey being specific to the UH Management Areas rather than based on a treatment of Maunakea as a whole; this document uses the same zonation as the NRMP. Also, there are some species that were not necessarily observed during the 2011 survey but have been known to be present and were included in the discussions in the NRMP so they have remained in this discussion.

²³ The nocturnal ground frost line is the elevation (approximately 9,800' above sea level) above which frost often forms at night.

NRMP further divided the alpine community into alpine shrublands and alpine stone desert.²⁴ Although they are not plants, fungi and lichens are also addressed in this section, as they are often treated as plants by land managers, and many have close associations with plant communities.

3.4.1.1 Subalpine Plant Communities (Halepōhaku and Lower Mauna Kea Access Road)

Three major types of subalpine communities are present on Maunakea: (*i*) open dry forest (or woodlands), (*ii*) tussock grassland, and (*iii*) subalpine dry shrublands.²⁵ Each is described below.

3.4.1.1.1 <u>Subalpine Plant Communities</u>

Subalpine woodlands are dry most the year, with rainfall ranging from 15 to 39 inches/year most of which falls between December and March. Fog drip from clouds that form in the afternoons is an important source of moisture in this zone, and understory plants tend to be concentrated under māmane trees, where they receive fog drip. Māmane occurs in almost pure stands on the eastern, northern, and western slopes of Maunakea, and in a narrow band at tree line on the southern slope. Other tree species, such as pilo (*Coprosma montana*) are scarce, and naio (*Myoporum sandwicense*) is absent in these areas. However, naio trees are co-dominant with māmane on the southwestern slopes of the mountain. The lower elevation for the māmane-naio forest type is currently approximately 6,000 feet.

Although feral grazer abundance was greatly reduced in the area in the 1980s, and is currently low, the forest has not fully recovered, due to continued browsing and the presence of invasive plant species that inhibit māmane regeneration.²⁶ As a result, the understories of most māmane forests are now dominated by invasive grasses such as orchardgrass (*Dactylis glomerata*), common velvetgrass (*Holcus lanatus*), sweet vernalgrass (*Anthoxanthum odoratum*), Kentucky bluegrass (*Poa pratensis*) (Hess et al. 1996), as well as *Nassella*, *Bromus* spp., and *Rytidosperma*, and herbs, especially fireweed and mullein (Gerrish 2013), although native grasses can still be found in some areas (see below). The heavy growth of the invasive grasses suppresses germination of māmane seeds and increases the likelihood of fires in the dry woodland (Hess et al. 1996).

The māmane woodland supports a larger number (39) of introduced species than is found in the entire alpine ecosystem. Thirty-seven of the thirty-nine introduced plants of the UH Management Area occur in the māmane woodland (and many of them in alpine communities, as well) (Gerrish 2013). Māmane regeneration in these degraded woodlands is highest in the higher elevation areas (such as at Halepōhaku), where grass densities are low (Hess et al. 1996).

²⁴The botanical baseline survey performed in 2011 indicated that the alpine shrublands differ from the upper elevations, but found no important distinction between the alpine grasslands and the alpine stone desert in terms of plant distribution.

²⁵ Tussock grasslands were once an important, vegetation community on Maunakea, but overgrazing by feral and domesticated sheep and goats, and establishment of invasive weed species, has virtually eliminated these grasslands (Mueller-Dombois and Fosberg 1998).

²⁶ Sheep, and evidence of browsing, continues to be observed in the subalpine and alpine zones of Maunakea. A flock of approximately 60 sheep was observed in February 2008 in Pōhakuloa Gulch within the Ice Age Natural Area Reserve (Hadway 2008).

The māmane woodlands at Halepõhaku consist of clumps of māmane trees interspersed with open areas of bare soil or rocky outcroppings. Understory plants at Halepõhaku tend to be denser under and around the clumps of māmane, with groundcover plants being primarily mixed bunch grasses forming upright tussocks. The most abundant native grasses found during the 2011 survey were pili uka (Trisetum glomeratum) and Hawai'i bentgrass (Agrostis sandwicensis). The most abundant invasive grasses were needlegrass, (Nassella cernua) and wallaby grass (*Rhytidosperma semiannulare*). Common non-native grasses and herbaceous species found at Halepōhaku include ripgut grass (Bromus diandrus), orchard grass (Dactylis glomerata), hairy cats-ear or gosmore (Hypochoeris radicata), alfilaria or pin clover (Erodium cicutarium), sheep sorrel (Rumex acetosella), common groundsel (Senecio vulgaris), and common mullein (Verbascum thapsus). Char (1999a) found patches of nonnative California poppy (Eschscholzia californica) to be locally common near the cabins, but does not mention the high density of common mullein or fireweed (Senecio madagascariensis) currently found at Halepohaku, suggesting that species is a relatively recent introduction. A small grove of Eucalyptus trees is above the information station parking lot at Halepõhaku, as are a few shrubs of non-native tagasaste, or broom (Cytisus palmensis).

Native Grasses, Sedges, and Ferns in Māmane Woodlands. Native grasses and sedges found in māmane woodlands include Hawai'i bentgrass (Agrostis sandwicensis), alpine hairgrass (Deschampsia nubigena), lovegrass (Eragrostis sp.), mau'u la'ili or Hawaii blue-eyed grass (Sisyrinchium acre), pili uka (Trisetum glomeratum), two sedge species (Carex macloviana and C. wahuensis), and Hawai'i wood rush (Luzula hawaiiensis). The 2011 survey noted all of these species except lovegrass and mau'u la'ili, and according to the survey pili uka and Hawai'i bentgrass are the two most common grasses in this community. Native herbs found in the māmane woodlands include Hawai'i stinging nettle (Hesperocnide sandwicensis), `ena`ena (*Pseudognaphalium sandwicensium*), makou (*Ranunculus hawaiiensis*), an endemic buttercup that was once plentiful; and Hawai'i black snakeroot (Sanicula sandwicensis). The 2011 survey noted the native herbs in this community as `ena`ena, yellow wood sorell (Oxalis corniculata), and pua kala (Argemon glauca). Hawai`i black snakeroot is an herb in the Apiaceae family. It is restricted to subalpine woodland and shrublands on Maui and Hawai'i (Wagner et al. 1990). Little information is available about this species, it was not found during the 2011 survey, and like many other native species has been greatly reduced in abundance due to grazing by feral animals, habitat alteration, and competition with introduced plants.

In 1985 Char observed numerous indigenous ferns kalamoho (Pellaea ternifolia), 'iwa'iwa (Asplenium adiantum-nigrum), and olali'i (Asplenium trichomanes) among the rocks in the area immediately adjacent to and above the Mid-Level Facilities maintenance area, along with Hawai'i catchfly (Silene hawaiiensis), a federally listed Threatened Species. All three of these fern species were observed during the 2011 survey, along with a very small population of bracken (*Pteridium aquilinum*).

Native Shrubs and Trees in Māmane Woodlands. Native shrubs and trees found in māmane woodlands include `akoko (Chamaesyce olowaluana), `aheahea (Chenopodium oahuense), `aiakendnd (Coprosma ernodeoides); alpine mirror plant (Coprosma montana), `a`ali`i (Dodonaea viscosa), three species of na`ena`e (Dubautia arborea, D. ciliolata ciliolate, and D. scabra), nohoanu (Geranium cuneatum hololeucum), pukiawe (Leptecophylla tameiameiae), 'ulei (Osteomeles anthyllidifolia), 'akala (Rubus hawaiensis), alpine catchfly

(*Silene struthioloides*), alpine tetramolopium (*Tetramolopium humile humile*), and `Ōhelo (*Vaccinium reticulatum*). Of these, pukiawe is the most common in the higher elevation reaches of the subalpine community. Shrub species recorded at Halepōhaku include `āheahea (*Chenopodium oahuense*), pūkiawe (*Leptecophylla tameiameiae*) and nohoanu (*Geranium cuneatum*). The latter two are associated with rocky areas. `Akoko, a small tree in the family Euphorbiaceae, was once common in the subalpine forest, but has been reduced in abundance, primarily due to fire and grazing of small trees and saplings by feral ungulates (which also girdle larger trees by stripping bark from their trunks. The Maunakea dubautia is a large shrub or small tree closely related to silverswords found in subalpine and alpine communities on Maunakea.

Native vines and lianas commonly found in māmane woodlands include two species from the mint family (Lamiaceae). They are littleleaf Stenogyne (*Stenogyne microphylla*) and mā `ohi`ohi (*Stenogyne rugosa*). There is also a large climbing liana or sprawling shrub, pāwale (*Rumex giganteus*). At Halepōhaku both native vines are found climbing into the canopy of some māmane trees (Char 1999a); these same vine species were noted as being present during the 2011 survey.

Non-native species commonly found in the māmane woodlands include the invasive grass species discussed above and several herbs and shrubs including telegraph plant (*Heterotheca grandiflora*), hairy cat's ear or gosmore (*Hypochoeris radicata*), peppergrass (*Lepidium spp.*), and common mullein (*Verbascum thapsus*). Common mullein is an invasive species and is listed as a Hawai'i State Noxious Weed. Other state and federal noxious weeds found in the subalpine community include the federally listed Kikuyu grass (*Pennisetum clandestinum*), and the state listed fountain grass (*Pennisetum setaceum*) and the herb fireweed (*Senecio madagascariensis*). Common mullein and telegraph plants were very abundant in the vicinity of Halepōhaku in October 2007. In the 2011 survey the most common invasive species in the vicinity of Halepōhaku were fireweed, common mullein, and wallaby grass (*Rhytidosperma semiannulare*).

3.4.1.1.2 <u>Subalpine Fungal Communities</u>

Section 2.2.1.1 of the NRMP describes the wide variety of fungal species that inhabit the mountain's subalpine and alpine habitats. A survey of higher fungi in the māmane-naio forests between 6,000 and 9,000 feet on Maunakea found 71 species of Ascomycetes (cup fungi such as yeast, mildew, morels and truffles) and Basidiomycetes (club fungi such as mushrooms, toadstools, earthstars, stinkhorns, brackens, rusts, and smuts) (Gilbertson et al. 2001).²⁷ Desert stalked puffballs and earthstars are characteristic fungi found in higher elevation areas on Maunakea and commonly appear after rains. Some of the more common ground-dwelling species that occur in māmane-naio woodlands include the salt-and-pepper shaker earthstar (*Myriostoma coliforme*), partially-buried puffballs (such as *Disciseda anomala* and *Disciseda verrucosa*, fornicate earthstars (*Geastrum fornicatum*), hygroscopic earthstars (*Geastrum corollinum and G. campestre*), desert stalked puffballs (*Battarraea*)

²⁷ Higher fungi are those that produce complex fruiting bodies and release spores (for example, mushrooms). Lower fungi include the Zygomycotina and the Chytridiomycotina. Chytrid fungi are important saprophytes and parasites in both aquatic and terrestrial habitats and are biodegraders of materials such as chitin, keratin and cellulose. They also play a role in nutrient recycling. Chytrid fungi have been implicated in the global reduction of frog populations. Zygomycetes are mostly terrestrial fungi and live in decaying plant or animal matter. Bread mold (*Rhizopus stolonifer*) is an example of zygomycotinid fungi.

phalloides), and stalked puffball (*Tulostoma fimbriata* var. campestre). *Tulostoma fimbriata* var. campestre grow above the treeline, often in association with plants such as the silversword (*Argyroxiphium sandwicense* ssp. sandwicense). Some of the more common fungi that appear on trees and downed tree-branches include *Heliocybe sulcata* and *Hypoxylon submonticulosum*, conks such as *Phellinus robustus*, and bracket fungi such as *Gloeophyllum trabeum*. Other fungal species present include witch-broom-forming fungus (*Botryosphaeria mamane*) discovered growing on māmane trees (generally causing death of the branches it infects), and four white-rot associated fungi (*Hyphodermella maunakeaensis, Phanerochaete crescentispora*, and *Radulomyces kamaaina*, and *Radulomyces poni*).

Mycorrhizal fungi found in most Hawaiian soils form symbiotic associations with the roots of plants and are important for the functioning of many native Hawaiian ecosystems, even in high altitude areas and on young lava flows. The plants provide the fungi with carbohydrates (from photosynthesis). In return, the fungi greatly increase the surface area of the roots for better absorption of water and mineral nutrients such as phosphates, and they may also improve plant resistance to disease. Mycorrhizae are especially important to plant growth in phosphorous-poor soils, such as those on Maunakea. Many native plants in the subalpine māmane woodlands and shrublands that have been tested were found to form associations with fungi.

3.4.1.1.3 <u>Threatened and Endangered Subalpine Plant Species</u>²⁸

Section 2.2.1.1.1 of the NRMP describes the threatened and endangered plant species (federal and state) found (historically and/or currently) in the subalpine community. Since the completion of the NRMP species have been added to the lists of threatened and endangered species and new studies have been performed on Maunakea by OMKM and others. This section updates the information provided in the NRMP based on the list updates and new studies.

Endangered species include the Maunakea silversword (*Argyroxiphium sandwicense* subspecies *sandwicense*), diamond spleenwort (*Asplenium fragile* var. *insulare*), kiponapona (*Phyllostegia racemosa* var. *racemosa*), Hawaiian vetch (*Vicia menziesii*), and makou (*Ranunculus hawaiiensis*); the 2011 survey notes the presence of the Maunakea silversword and makou but none of the others. The only threatened plant species found in the subalpine community is Hawaiian catchfly (*Silene hawaiiensis*); the 2011 survey observed the alpine catchfly (*Silene struthioloides*), which is not a listed species. The Maunakea silversword is found in a DLNR-maintained enclosure near Halepōhaku, in the Access Road corridor, and in the MKSR. Diamond spleenwort, a fern, was previously found as high as 9,600 feet on Maunakea, but has not been observed at Halepōhaku or along the Maunakea access road. Māmane woodlands are critical habitat for the endangered Palila (*Loxioides bailleui*), a bird now found only in māmane woodlands on Maunakea.

Table 3.2:	Known or Potentiall	y Present Threatened	l and Endangered Species
-------------------	----------------------------	----------------------	--------------------------

Scientific Name	Common Name	Occurrence	Status
Plants			
Argyroxiphium sandwicense	`Ahinahina, Mauna kea silversword	Known in HP enclosure and MKSR	FE, SE

²⁸ and Table 3.2 contain information on all listed plant and animal species and species of concern.

Colombifie Nome	Common Mono	0.000	Chatura		
Scientific Name	Common Name	Occurrence	Status		
Asplenium fragile var. insulare	Diamond spleenwort	Potentially in subalpine	FE, SE		
Phyllostegia racemosa var.	Kiponapona	Potentially in subalpine	FE, SE		
racemosa					
Vicia menziesii	Hawaiian vetch	Potentially in subalpine	FE, SE		
Ranunculus hawaiiensis	Makou	Known in subalpine	FE, SE		
Silene hawaiiensis	Hawai`i catchfly	Potentially in subalpine	FT, ST		
Birds					
Branta sandvicensis	Nēnē (Hawaiian goose)	Potentially in subalpine	FE, SE		
Buteo solitarius	ìlo	Potentially in subalpine	FE, SE		
Hemignathus munroi	`Akiapola`au	Potentially in subalpine	FE, SE		
Loxioides bailleui	Palila	Known intermittent in subalpine	FE, SE		
Pterodroma sandwichensis	`Ua`u (Hawaiian petrel)	Potentially in subalpine and alpine	FE, SE		
Oceanodroma castro	'Ake'ake (Band-rumped Storm- Petrel)	Potentially in subalpine and alpine	FE, SE		
Puffinus newelli	'A'o (Newell's Shearwater)	Potentially in subalpine and alpine	FT, ST		
Vestiaria coccinea	`l`iwi (Scarlet Honeycreeper)	Known intermittent in subalpine	FT, ST		
Mammal					
Lasiurus cinereus semotus	`Ope`ape`a (Hawaiian hoary bat)	Potentially in subalpine	FE, SE		
 Note: Key to Legal Status: FE = Federally Endangered, FT= Federally Threatened, FP = Federal Proposed for listing, SE = State Endangered, ST = State Threatened. Sources: University of Hawaii at Hilo 2017 and PSI. Federally-listed species: https://ecos.fws.gov/ecp0/reports/ad-hoc-species-report-input (accessed 1/23/18). State-listed fluna: HRS Chapter 13-124 (https://dlnr.hawaii.gov/dlnr/dofaw/rules/ dated 11/1/14, accessed 1/23/18). State-listed flora: HRS Chapter 13-107 (http://files.hawaii.gov/dlnr/dofaw/rules/pubs/TEplant.html, accessed 1/23/18). 					

3.4.1.2 Alpine Plant Communities (Mauna Kea Access Road and MKSR)

The alpine plant communities on Maunakea (shrublands and stone desert) begin at approximately 9,500 feet, and rise to the summit. There are no sharp lines of delineation between the types; they grade into one another, beginning with the alpine shrubland at the treeline, which grades into the alpine stone desert at the summit. The two community types are both characterized by sparse vegetation situated on barren rock and cinder. Plant density decreases with increasing elevation, with the result that there are only scattered plants at the higher elevations. The alpine shrublands are inhabited mainly by low-lying shrubby species, while the upper elevations are inhabited by grasses and herbaceous species. All were decimated by heavy grazing by feral ungulates, and invasive plant species now compete with native plants for limited resources such as water and sheltered growing locations. The plant communities are described in further detail in Sections 3.4.1.2.1 and 3.4.1.2.3.

3.4.1.2.1 <u>Alpine Shrubland</u>

The alpine shrublands on Maunakea (also referred to as Leptecophylla shrublands or just shrubland) are dominated by pukiawe (*Leptecophylla tameiameiae*). Section 2.2.1.2.1 of the NRMP identifies it as the dominant plant community from the treeline at 9,500 feet to around 11,150 feet. As mentioned earlier, these shrublands are also found in the subalpine zone. The density and diversity of plant species in the Leptecophylla shrublands decreases with increasing altitude. At the upper end of its elevation range, the Leptecophylla shrublands consist mainly of scattered pukiawe shrubs and tufts of native grasses.

Native herbs and shrubs commonly found in Leptecophylla shrublands include ōhelo (Vaccinium reticulatum), alpine catchfly (Silene struthioloides), and Maunakea dubautia

(Dubautia arborea). The 2011 survey also noted a prevalence of alpine tetramolopium Native ferns found in this community include Douglas' (*Tetramolopium humile*). bladderfern (Cystopteris douglasii), kalamoho (Pellaea ternifolia), `olali`i (Asplenium trichomanes), and `iwa`iwa (bird's nest ferns, Asplenium adiantum nigrum). Douglas' bladderfern is an endemic fern found in low densities in both subalpine and alpine communities. While not recorded at Halepõhaku, Smith et al. (1982) recorded it in the alpine zone, and it is discussed later. Native grasses found in Leptecophylla shrublands include Hawaiian bentgrass (Agrostis sandwicensis), and pili uka (Trisetum glomeratum). Species historically common, but now uncommon, found in this community include `Āhinahina (the Maunakea silversword, Argyroxiphium sandwicense ssp. sandwicense), lava dubautia (Dubautia ciliolata ssp. ciliolata), `ōhelo papa (Hawaiian strawberry, Fragraria chiloensis), `ena `ena (Pseudognaphalium sanwicensium), and nohoanu (Geranium cuneatum ssp. *hololeucum*). Dubautia are closely related to silverswords (Argyroxiphium spp.), and often form hybrids with other Dubautia species and with species of Argyroxiphium. It has been adversely affected by grazing, habitat alteration, and competition with introduced plants.

Several non-native plant species have taken hold in the alpine shrublands on Maunakea. These include hairy cat's ear or gosmore (Hypochoeris radicata), sheep sorrel (Rumex acetosella), common mullein (Yerbascum thapsus), fireweed (Senecio madagascariensis), and the common dandelion (Taraxacum officinale). Historically recorded non-native herbs include big chickweed (Cerastium fontanum), bull thistle (Cirsium vulgare), hairy horseweed (Conyza bonariensis), and woodland groundsel (Senecio sylvaticus). Char (1999) did not record these during her survey of the upper slopes of the mountain, but she did not look below 12,000 feet, and it is thought that these species are likely still found in the alpine shrubland community on Maunakea. The 2011 survey didn't observe any of these species either. Non-native grasses found in the Leptecophylla shrublands include Kentucky bluegrass (*Poa pratensis*), and historically, annual bluegrass (*Poa annua*), and velvet grass (Holcus lanatus); the 2011 survey did not note the presence of annual bluegrass in this community but found small numbers of the other two species. Common mullein (Yerbascum thapsus) and sheep sorrel (Rumex acetosella) were observed to be abundant along the Mauna Kea Access Road in the lower regions of the alpine shrubland plant community in October 2007 and again during the 2011 survey. They have also been found at the summit near the observatories though that is not reflected in the results of the 2011 survey.

3.4.1.2.2 Alpine Fungal Communities

The NRMP notes that only limited information is available regarding the fungal communities in the alpine regions on Maunakea. It reports that the stalked puff-ball (Tulostoma fimbriata var. *campestre*) can be found growing above the treeline, often in association with plants such as the silversword.

3.4.1.2.3 Alpine Stone Desert

The alpine stone desert plant community is found above 11,150 feet on Maunakea. As described in Section 2.2.1.2.3 of the NRMP, the alpine stone desert consists of several species of mosses and lichens, an unknown number of species of algae, and a limited number of vascular plants, predominantly the same species found in the alpine shrublands (Section 3.4.1.2.1). Vascular plants tend to decline with higher elevation with grasses becoming much less common, particularly above 12,800 feet. Most of the species of plants found in the

region are endemic or indigenous. A few non-native plant species have also become established here, even at the summit.

High wind speeds, high solar radiation, regular freezing and thawing cycles, low precipitation, high rates of evaporation, and the porosity of the substrate all limit the development of the plant and animal communities in this zone (Aldrich 2005). Plant density is extremely low in this high elevation climate, and plant distribution is determined primarily by substrate type. Cinder cones do not provide suitable growing habitat for most plants because of the instability of the surface material, which is destructive to plant root systems, and the inability of the granular soil to hold water and nutrients. Some mosses and lichens are found in protected areas on andesite (Hawaiite-mugearite) lava flows, in pits, fissures, small caves, overhangs and shaded pockets and crevices (Char 1999b). Vascular plants are found mainly at the base of rock outcrops where there is an accumulation of soil and moisture, and some protection from wind. The aeolian and colluvial material found scattered throughout the lava flows in low-lying swale areas provide poor habitat for plants.

<u>Algae in the Alpine Stone Desert</u>. Algae species have not been extensively surveyed in the alpine stone desert on Maunakea. Massey (1978) reported several species of algae and diatoms in Lake Wai'au, one species of algae (*Haematococcus* sp.) is known to occur on snow banks, staining the snow red, and Smith et al. (1982) thought there are undoubtedly species of algae present in the soils.

Lichens in the Alpine Stone Desert. Lichens are a symbiotic relationship between a fungus (generally an Ascomycete) and a green alga, a blue green bacterium, or both. Smith et al. (1982) identified 21 species of lichens and five possible other species that could not be collected because they were crustose species imbedded in the andesite flows. Twenty-six species of lichens were recorded within the portion of the Astronomy Precinct surveyed by Smith and Berryman in 2011. Two species, Lecidea baileyi and L. maunakeansis, are endemic to the Hawaiian Islands. The remaining species are indigenous to Hawaii. Around half of the lichen species found on Maunakea are endemic, two of which (Pseudephebe pubescens and Umbilicaria pacifica) are limited to Maunakea alone. Pseudephebe pubescens, a species primarily found in high altitude and alpine regions of the world, has not been recorded anywhere else in Hawai'i or on any other tropical island. The remaining species are indigenous to Hawai'i. Lecanora polytropa is the most abundant and is found throughout the summit on all substrate types, including cinders and colluvial material on the cinder cones up to the summit of Pu'uwēkiu. Other common species on the summit are Lecidea skottsbergii and Candelariella vitellina, though Lecidea skottsbergii wasn't observed during the 2011 survey. The highest densities and diversity of lichens tends to be found on andesite rocks, in north- and west-facing protected locations, away from direct exposure to the sun. Areas to the west of the major cinder cones have a low density and diversity of lichens; Smith et al. (1982) thought this was most likely due to a rain shadow effect created by the cinder cones. The two areas of highest lichen concentration and unique assemblages identified by Smith et al. were the southern slope of Pu`uwēkiu, just below the Switchback Road, and the lava flows north of Pu`upoli`ahu. The southern slope of Pu`uwēkiu has many large rocks, and Smith et al. (1982) opined that it supports the "highest substantial colony of lichens in the state".

Based on species composition, substrate, and orientation (north-south), Char (1999b) identified four lichen communities on the summit:

- 1. Nearly vertical north-facing andesite rocks characterized by an association of *Umbilicaria hawaiiensis, Pseudephebe pubescens,* and *Lecanora muralis.*
- 2. Vertical west-facing andesite rocks characterized by a mixed association of *Acarospora depressa, Candelariella vitellina, Lecanora muralis, Lecidea skottsbergii, Lecidea vulcanica, Physcia dubia, Rhizocarpon geographicum, and Umbilicaria hawaiiensis.*
- 3. South-facing rocks characterized by an association of *Umbilicaria pacifica*, *Physcia dubia*, *Lecanora muralis*, *Candelariella vitellina*, and *Lecidea skottsbergii*.
- 4. Cinder cones, deposits of aeolian or colluvial material on lava flows, and scattered rocks and cobbles. Diversity of species was low on cinder cones and on aeolian and colluvial materials on lava flows, with only the most common lichen species present, such as *Lecanora muralis*. *Candelariella vitellina* and *Lecidea skottsbergii* are found on small rocks or cobbles scattered throughout the cinder and colluvial material.

In addition, there are numerous small caves throughout the summit region that are colonized by *Lepraria* species, which can tolerate deep shade and can be found up to three meters deep in some of the larger caves.

<u>Mosses</u> in the Alpine Stone Desert. Mosses in the alpine stone desert occur in protected places where water is more consistently available, such as under overhanging rocks and in shaded crevices or caves where snow melts slowly. Smith et al. (1982) conducted a survey of the area above 13,000 feet and found approximately a dozen species (some could not be identified with certainty to the species level), most of which are indigenous to the Hawaiian Islands. Two species, *Bryum hawaiicum* and *Pohlia mauiensis* are endemic. The most common species of moss were a previously undescribed species of *Grimmia* and *Pohlia cruda*, which are most prevalent on the north-northeast and south-southeast facing sides of rocky mounds, generally in association with runoff channels from snow melt.²⁹ Moss cover appears to be much lower in the rain-shadow region west of the summit cone, probably due to the more arid conditions, and are believed to be absent in loose cinders or on the aeolian or colluvial fields. Table 2.2-5 in the NRMP lists all of the mosses observed on the summit of Maunakea.

<u>Vascular Plants in the Alpine Stone Desert</u>. Section 2.2.1.2.3.2 of the NRMP reports very few species of vascular plants within the summit area. The most abundant native vascular plant species reported are two grass species, Hawai'i bentgrass (*Agrostis sandwicensis*) and pili uka (*Trisetum glomeratum*), and two fern species, 'iwa'iwa (*Asplenium adiantum-nigrum*) and Douglas' bladderfern (*Cystopteris douglasii*). Of these four species, the two grasses are the most common. The grasses tend to be found at the bases of large rock outcroppings where fine substrate and moisture accumulate. Char (1999b) recorded that the Hawaiian bentgrass was more abundant than pili uka, although the densities of both are very

²⁹ Grimmia are silvery-gray mosses that form clumps in run-off channels and semi-exposed rock faces; members of this genus are the mosses most often seen at the summit. Pohlia cruda is a bright green moss found in well-protected, deeply shady locations. Pohlia species are so well hidden they are unlikely to be seen by the casual observer. The remaining moss species are not as abundant and tend to occur in habitats intermediate between the somewhat exposed Grimmia habitats and the protected Pohlia habitats.

low. During the 2011 survey pili uka was more abundant along the Access Road but Hawai'i bentgrass was more prevalent in the Astronomy Precinct area. The native fern, 'iwa'iwa, is found on cinder plains and lava flows from the summit down to approximately 2,000 feet. Douglas' bladderfern is a small, endemic bladderfern that grows on weathered rocks exposed to trade winds up to 13,400 feet elevation; it is threatened by habitat alteration, invasive species, and grazing animals. Historically, the Maunakea silversword (*Argyroxiphium sandwicense* ssp. *sandwicense*), pūkiawe (*Leptecophylla tameiameiae*), ōhelo (*Vaccinium reticulatum*), and alpine catchfly (*Silene struthioloides*) have also been observed at or near the summit. Hence, while none have been seen recently, some may still be present in more remote, unsurveyed areas.

Non-native species found in the alpine stone desert include Hairy cat's ear or gosmore (*Hypochoeris radicata*) and common dandelion (*Taraxacum officinale*), both of which are temperate weed species with a world-wide distribution. Other non-native species historically observed in the alpine stone desert include annual bluegrass (*Poa annua*), Kentucky bluegrass (*Poa pratensis*), big chickweed (*Cerastium fontanum ssp. vulgare*), bull thistle (*Cirsium vulgare*), hairy horseweed (*Conyza bonariensis*), sheep sorrel (*Rumex acetosella*), and common chickweed (*Stella media*). Individuals or populations of these species may still be present. Wind-borne seeds and plant fragments from lower elevations may act as sources for invasive plant species to the alpine zone, but most lowland species will not be able to grow there due to the harsh conditions.

3.4.1.2.4 <u>Threatened and Endangered Alpine Plant Species</u>

^Ahinahina (the Maunakea silversword, *Argyroxiphium sandwicense* ssp. *sandwicense*) is the only federally endangered species found in the alpine vegetation communities on Maunakea (Table 3.2). The Maunakea silversword is a subspecies of silversword found only on Maunakea, and historically occurred at least from 8,500 feet to 12,300. Recovery efforts for the Maunakea silversword are underway and consist principally of an outcrossing program in the field, greenhouse propagation of seeds, and outplanting seedlings into five fenced outplanting exclosures in the alpine shrubland areas on Maunakea and into one naturally occurring population at Waipāhoehoe gulch. Recently, a small population of Maunakea silverswords was discovered in the MKSR.

The NRMP contains an extensive discussion of the problems that must be overcome in order to recover the species. These include overcoming the genetic bottleneck that resulted from the drastic reduction in population size, the continuing presence of feral ungulates, and the silversword's own biology.³⁰

3.4.1.3 Botanical Habitat Alteration

For Halepōhaku and the MKSR, most habitat alteration has occurred through development such as building of new telescopes and associated facilities, use of unpaved areas for parking

³⁰(1) Silverswords only flower once in their lifetime, and then die. (2) It takes from three to fifty years for the plant to reach maturity and flower. (3) If the flower bud is eaten or destroyed prior to seed dispersal, the plant dies and does not produce another flowering stalk. the silversword cannot pollinate itself, and must rely on insect pollination. (4) The abundance and diversity of pollinating insects in high elevation areas on Mauna Kea is limited; hence pollinator activity may not be sufficient to allow for enough pollen exchange to produce viable seeds. Moreover, native insect populations may be being impacted by introduced ants and yellowjackets, further reducing pollinator movement between plants.

lots, off-road vehicle use, and most importantly grazing by feral ungulates and the spread of invasive plants. The NRMP calls out several species that are of particular concern.

- Common mullein. Common mullein (Verbascum thapsus) is a Hawai'i State Noxious Weed that is native to the temperate zone of Europe, and is adapted to disturbed dry and rocky sites (Juvik and Juvik 1992). Mullein is currently abundant at Halepōhaku and is present on roadsides and remote upland areas on Maunakea along the Mauna Kea Access Road, up to 12,460 feet, suggesting that vehicles using the roadways are an important vector. Removing the entire plant before it flowers, or cutting the taproot appear to be the most effective means of control.
- <u>Telegraph weed</u>. Telegraph weed (Heterotheca grandiflora) is a weed of dry, disturbed areas that is native to California and the southwestern United States and Mexico. Telegraph weed, which was not recorded in plant surveys at Halepohaku until 1990, is now fairly abundant at Halepohaku and can be found along the roadside of the Mauna Kea Access Road. This suggests that its spread was facilitated by the presence and use of the Mauna Kea Access Road.
- Fireweed. Fireweed (Senecio madagascariensis) is a Hawai'i State Noxious • Weed that originates from South Africa and was accidentally introduced to Hawai'i in the 1980s, possibly in contaminated fodder imported from Australia. Fireweed competes with other plants for limiting resources such as nutrients and water, and is a heavy invader of pasturelands, where it is poisonous to livestock. It is now common at Halepōhaku and can be found along the Mauna Kea Access Road The Hawai'i Department of Agriculture is working on a biological control program for this weed, but no effective means of control has yet been confirmed.
- Hairy cat's ear. Hairy cat's ear (Hypochoeris radicata), which is similar in • appearance to the common dandelion, is a widely distributed weed originating from Eurasia. The taproot is a popular food item for feral pigs, which may dig up large areas looking for them, and a preferred forage item for grazing animals. It is found both at Halepohaku and in the MKSR. Because it attracts foraging feral ungulates and competes with other species for water and nutrients, it thought to have a negative impact on native plant communities, but the magnitude of the effect has not been documented.
- Common dandelion. Common dandelion (Taraxacum officinale) is a cosmopolitan weed of temperate climates that is generally found in higher elevation, wet, disturbed areas in Hawai'i. It was observed in 1982 above 13,000 feet and was observed growing on the shores of Lake Wai'au in 1940.

3.4.2 INVERTEBRATES

Invertebrates, which are animals lacking a backbone, constitute approximately 97% of all known species on earth. This group includes a wide range of terrestrial forms such as the arthropods (insects, spiders, crustaceans), mollusks (snails, bivalves, squid, octopus), and many phyla of worms (priapulid worms, flatworms, roundworms, nematodes, horsehair worms, velvet worms, and acorn worms). Invertebrate species known from the subalpine and alpine regions of Maunakea are listed in Table 2.2-6 of the NRMP, which was compiled from a variety of sources, including the review of invertebrate species found in high elevation areas of Maunakea presented in Aldrich (2005) and searches of scientific literature and databases.³¹

Because of this diversity and complexity, this plan focuses primarily on the arthropods (primarily insects and spiders) found in the upper elevations of Maunakea. A second important group of invertebrates, the land snails, are also discussed. Arthropods comprise more than 75% of the native Hawaiian biota, and include some of the world's best known species radiations (Roderick and Gillespie 1998). Discoveries about this group of animals are still being made on Maunakea (Brown 2008; Medeiros 2008). For example, the wēkiu bug, found at the summit of Maunakea, was only discovered in 1979 (Howarth and Montgomery 1980), and is still being studied. Photos of selected native invertebrates are presented in Figure 2.2-10 of the NRMP and photos of common invasive invertebrates are presented in Figure 2.2-11 of the NRMP.

3.4.2.1 <u>Subalpine Invertebrate Communities (Halepōhaku and Lower Mauna Kea Access</u> <u>Road)</u>

As discussed in Section 2.2.2.1 of the NRMP, the māmane forests on Maunakea have high arthropod diversity—more than 200 species have been collected there—and many more, perhaps thousands, are likely present. While the available research makes it impossible to determine the number of species of invertebrates present in this community, surveys aimed at describing invertebrate biodiversity at Halepōhaku, including non-native invasive invertebrates, have been ongoing since 2012 and occur four to twenty times per year. Recent surveys in the Halepōhaku area recorded 99 species on or around three native host plants ['āweoweo (*Chenopodium oahuense*), hinahina (*Geranium cuneatum*) and māmane (*Sophora chrysophylla*)] (Stever 2016). Of these, approximately 30% are native species, with the majority of those being endemic; others are either non-native or their origin is unknown. None of the species observed are listed as threatened or endangered. The more important of those species observed are described in the following subsections.

3.4.2.1.1 Lepidoptera (Moths and Butterflies)

Lepidoptera (moths and butterflies) are an important group of arthropods found in the subalpine māmane forests, including several moth species that feed on māmane (*Sophora chrysophylla*) seeds. One species of moth found in the subalpine and alpine areas is a flightless *Thyrocopa* moth that was discovered above the treeline on *Dubautia ciliolata* near Halepōhaku. This species is diurnal (most moths are nocturnal), appears to forage on dead leaves of shrubs and clumps of grass, and has lost the ability to fly. It moves around by jumping, and could easily be mistaken for a grasshopper by the casual observer. So far, it appears that this species is limited to Maunakea, but more research is needed. Other *Thyrocopa* species that can be found in the subalpine zone at Halepōhaku include *Thyrocopa indecora* and *T. adumbrata*. Other moth species found the subalpine area includes moths in the genus *Mestolobes*. These small brown moths are thought to be endemic to the Hawaiian Islands, though not much is known about them.

³¹ While the listing in the table is extensive, the NRMP authors make it clear that it does not represent a complete list of species that may be present. Because of the sheer number of species and wide diversity of forms, compiling such an inventory of invertebrates on Mauna Kea was not possible.

The māmane-feeding Lepidoptera include moths from the genus *Cydia* (of which there are at least seven species on Maunakea), *Peridroma*, and *Scotorythra*. These moths are the most important prey items for the endangered Palila (*Loxioides bailleui*), and are likely an important protein source for developing Palila chicks. It is thought that parasitic wasps may be reducing moth abundance in the māmane woodlands. Other moth species with larva that feed on māmane seeds include *Peridroma albiorbis* and an undescribed species of *Scotorythra* (Banko et al. 2002). These moths, too, are vulnerable to attacks from predatory wasps and ants and by parasitic wasps and flies.

Another native moth species, *Uresephita polygonalis virescens*, was previously reported to be a common prey item for the Palila, but is no longer observed to be part of the Palila diet. Banko et al. (2002) suggest that this species has been reduced in abundance by parasitism. Finally, the black-veined Agrotis noctuid moth (*Agrotis melanoneura*) has been observed at light traps at Halepōhaku in recent years, and is uncommon but widespread on Maunakea.

3.4.2.1.2 <u>Native Hymenoptera (Bees, Wasps, and Ants)</u>

There are no native ants (or social insects of any kind) in the Hawaiian Islands, but other members of the hymenoptera are present. The NRMP reports that native bees, such as those found in the family Colletidae, are important pollinators, while most of the native wasps are arthropod parasites, often helping to keep herbivorous insect populations in check. Native bees that have been found in the subalpine zone include the yellow-legged yellow-faced bee (*Hylaeus flavipes*), *H. difficilis*, and *H. volcanicus*. *H. ombrias* may also be present but has not been observed in recent years at Halepōhaku. The recent surveys have also collected Po'olanui gall fly (*Phaeogramma* sp.).

3.4.2.1.3 <u>True bugs (Heteroptera) and Other Arthropods</u>

A new species of plant bug, *Orthotylus sophorae*, was recently re-named in association with māmane woodlands. It is often found in association with other māmane-associated Heteroptera species, including the endemic nabid *Nabis kahavalu* and endemic lygaeid *Nesius (Icteronysius) ochriasis*. Other lygaeid bugs (relatives of the wēkiu bug) found in the subalpine region include *Neseis nitida comitans, Nysius coenosulus, Nysius palor, Nysius lichenicola,* and *Nysius terrestris,* and *Nysius blackburni,* and *Nysius delectus,* and *Nysius beardsleyi.* Other arthropod species of interest found in the subalpine region include the Hawai'i long-horned beetle (*Plagithmysus blackburni*), various *Nesosydne* leafhoppers, *Micromus* brown lacewings, and wolf spiders (*Lycosa* species). Recent surveys have also collected the endemic Po'olanui gall fly (*Phaeogramma* sp.).

3.4.2.1.4 <u>Snails</u>

The NRMP reports that close to 800 species of land snails are present in the Hawaiian Islands, many of which are endemic. The highest diversity of land snails is found in wetter forests below the subalpine zone on the Island of Hawai`i, but several species of land snail occur, or once occurred, in the subalpine māmane woodlands on Maunakea. Land snail abundance and diversity has been greatly impacted (up to 90% of the species once here are now thought to be extinct) by human-introduced predators, including rats (*Rattus rattus*), rosy wolfsnail (*Euglandina rosea*), garlic snail (*Oxychilus alliarius*), and the predatory flatworm *Platydemus manokwari*.

No surveys for snails have been conducted in the subalpine regions as high as Halepōhaku, but a survey for snails at Pu`u Lā`au Forest Reserve from 6,200 to 8,600 feet found four species of snails: two endemic (*Succinea konaensis* and *Vitrina spp.*), one of unknown origin, and one invasive species. The snail of unknown origin was an unidentified species in the genus *Striatura*. The non-native snail found was the garlic snail, *Oxychilus* alliarius. Historically, *Partulina spp.*, a tree-dwelling snail endemic to the Island of Hawai`i, was found in māmane-naio forests, but none were seen during the Pu`u Lā`au Forest Reserve survey, and it is possible that this species is now extinct.

3.4.2.1.5 <u>Threatened and Endangered Invertebrate Species</u>

There are no federal or state listed Threatened or Endangered Species of invertebrates known to be present at Halepōhaku or in the subalpine zone of Maunakea.

3.4.2.1.6 Invasive Invertebrate Species

Section 2.2.2.1.2 of the NRMP cites invasive invertebrates as a serious threat to Hawai'i.³² Invasive arthropods found in the subalpine region of Maunakea include (at a minimum) the five parasitoid wasp species and one parasitoid fly species, European earwig (*Forficula auricularia*), ants, honeybees (*Apis mellifera*) and yellowjackets (*Vespula pensylvanica*). Both ants and yellowjackets are known to have detrimental effects on native arthropod populations, which in turn can affect the native plant and bird communities.

Honeybees (*Apis mellifera*) are thought to compete with native nectarivorous insects such as native bees, but their impact on native pollinators in Hawai'i has not been fully studied. However, in areas where native pollinators are few or missing, honeybees may provide pollination services to some native plant species. Yellowjackets are known to seriously impact native arthropod communities, and they could pose a threat in the subalpine woodlands and shrublands if their densities increase above what are believed to be their currently low levels.

Surveys for non-native invertebrates are conducted quarterly at Halepōhaku in the form of perimeter searches around buildings, parking lots, and the construction staging area using baiting stations and hand searches. Of particular concern is early detection of the introduction of any aggressive competitors could become established and significantly adversely affect native insect populations in the high elevations on Maunakea, including Halepōhaku. For example, the invasive Argentine ant (*Linepithema humile*), which preys upon and displaces native insects, has become an established, difficult to control pest in the subalpine areas on Haleakalā (a similar environment on Maui) and is present in other areas on the island of Hawai'i. Establishment of the argentine ant at Halepōhaku would likely significantly affect the native invertebrate population. Procedures and prevention strategies outlined in the Maunakea Invasive Species Management Plan (ISMP) are followed in order to avoid establishment of invasive invertebrates.

³² New arrivals to Hawai'i include the little fire ant, which has a very painful sting; the Erythrina gall wasp, which is destroying native wiliwili trees; and the Varroa mite, which is harming Hawai'i's queen bee, honey, and pollination industries.

The following invasive non-native ants have been found in the subalpine and/or alpine portions of Maunakea. Only *Cardiocondyla kagutsuchi* is believed to be established within UH managed areas.

- Argentine ant (*Linepithema humile*), it has not yet been found at Halepōhaku or other UH managed lands, but it is known to occur at similar elevations on other parts of Maunakea (~9,200 feet) and is able to colonize dry upland areas. It is a serious threat to native flora and fauna because of its appetite for arthropods, seeds, and nectar.
- Ghost ant (*Tapinoma melanocephalum*), was detected at Halepōhaku in 2015 and previously at the Batch Plant within the MKSR. Rapid response actions by OMKM per the ISMP is believed to remove all ants of this species within the UH management area.
- Black house ant (*Ochetellus glaber*), was detected at Halepōhaku and the Forest Reserve across the road from the VIS in 2015. Rapid response actions by OMKM per the ISMP is believed to remove all ants of this species within the UH management and nearby areas.
- *Cardiocondyla kagutsuchi*, has been found at Halepōhaku in the vicinity of the VIS, the lower parking lot, and along the road corridor shoulder. Rapid response actions by OMKM per the ISMP are used to control this species within the UH management and nearby areas when detected.
- Carpenter ant (*Camponotus spp.*), an individual of this species was found inside the VIS in 2016. Surveys inside and outside the VIS soon after the discovery did not identify any additional ants.
- Little fire ant (*Wasmannia auropunctata*), a single ant was found in a Halepōhaku kitchen in 2016. The surrounding area was searched and traps placed around the facility. No additional individuals of this species were found. They are not believed to be able to survive outside of the buildings at Halepōhaku or higher on Maunakea.
- *Cardiocondyla venustula*, this species has been found at up to roughly 8,000 feet and has not been observed on UH managed lands.
- African big-headed ant (*Pheidole megacephala*), is not as prevalent as the others and has only been observed up to roughly 6,000 feet and therefore has not been found on UH managed lands.
- Pharaoh ant (*Monomorium pharaonis*), this species is not as prevalent as the others and has only been observed up to roughly 6,400 feet and therefore has not been found on UH managed lands.

In 2007-2008, Bishop Museum scientists observed European earwigs (*Forficula auricularia*) in high numbers around the VIS at Halepōhaku, but it appears to be restricted in elevation and had not become established above the VIS in 2009. This species is predatory, and could potentially impact native invertebrate species in the subalpine zone (Englund et al. 2009). The NRMP recommends further research on the distribution and impact of this species on native invertebrates.

The garlic snail, *Oxychilus alliarius*, is an introduced terrestrial snail that was first recorded in the Hawaiian Islands in the 1930s and can be very abundant, especially in moist ground in forested areas. It is an omnivore and opportunistic predator that Howarth (1985) judged to negatively impact native snail populations. It has been found at 8,600 feet elevation on Maunakea, but its true elevational limit is unknown.

3.4.2.2 <u>Alpine Invertebrate Communities (MKSR and Upper Mauna Kea Access Road)</u>

Alpine invertebrate communities are discussed in Section 2.2.2.2 of the NRMP. Because little information regarding invertebrate communities in the alpine shrublands of Maunakea was available to the authors of that report, they focused on the invertebrate community found on the summit area, where invertebrate communities in the alpine stone desert have received a fair amount of attention since 1980, when the wēkiu bug and other resident species were discovered. The yellow-legged yellow-faced bee (*Hylaeus flavipes*) is the only *Hylaeus* observed in the alpine portion of Maunakea, at elevations above the māmane forests. It is thought to be a potential pollinator of the Maunakea Silversword.

The arthropod community on the summit of Maunakea consists of two parts: those species that are blown up the mountain by the wind and die there in the cold (referred to as aeolian drift), and those cold-adapted species that are permanent residents and that feed on the dead and dying arthropods found in the aeolian drift or on one-another. In total, 21 resident species and 21 species of undetermined status (unknown if they are resident or aeolian) have been recorded as occurring in the alpine stone desert. The 21 resident species include 12 native species, five species of unknown origin, and four non-native species. Of the 21 species with unknown status (whether they are resident or aeolian), four are native species, seven are unknown, and ten are non-native species. These numbers are approximate because of the uncertainty of many species identifications. An additional 67 species (47 non-native, 12 native, and eight of unknown origin) have been recorded in the aeolian drift.³³

Native resident (and potential resident) species include the wēkiu bugs (*Nysius wekiuicola*), two noctuid moth species (*Agrotis* sp.), a large wolf spider (*Lycosa* sp.), two sheet web spiders (*Erigone* species), an unidentified Linyphiid sheet web spider (Family Linyphiidae), two unknown Entomobryid springtails (Family Entomobryidae), a Collembola springtail (Class Collembola, family and species unknown), two species of mites (Families Anystidae and Eupodidae), a bark louse (*Palistreptus inconstans*) and a centipede (*Lithobius* sp.). The wēkiu bug (*Nysius wekiuicola*) is the best-studied invertebrate at the summit – there is little information available regarding the habitats of most of the other summit species although this is the subject of ongoing research that UH expects to be publishing in the next few years.

The wēkiu bug is a true bug in the family *Lygaeidae* (order *Heteroptera*), and is approximately the size of a grain of rice. Wēkiu bugs reside under rocks and cinders on the summit of Maunakea, where they feed diurnally (during the day) on dead and dying insects blown up the mountain from lower elevations, using their straw-like beaks to suck the hemolymph (a fluid comparable to blood) from other insects, but do not appear to feed on healthy, living individuals of the other resident arthropod species. The wēkiu bug and its

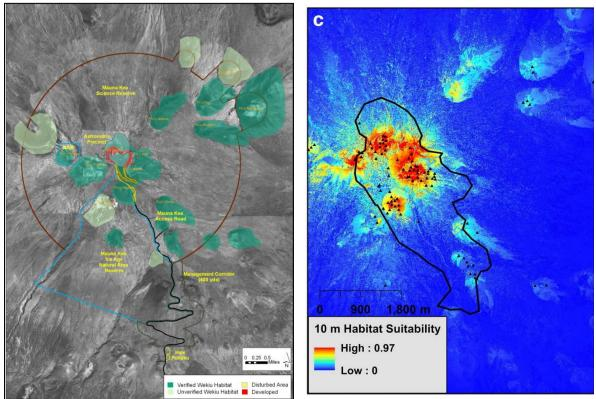
³³ Although the aeolian-drift species provide an important food source for the resident species, they are not of critical importance, because their exact species composition is probably not important to the survival of the residents so long as they continue to blow up the mountain in large numbers.

sister species, *Nysius aa*, which resides on the summit of Maunaloa, differ from other species in the genus *Nysius* in being scavengers and predators of dead and dying arthropods; all other known species in the genus are seed and/or plant consumers. Food resources alone probably do not greatly influence the distribution of wēkiu bugs, as arthropod diversity and abundance in the aeolian drift was found to be similar in areas where wēkiu bugs are found and those where they are not, although it is possible that abundance of flies and other weak-flying aeolian waifs is higher along ridge crests and in areas where wind eddies drop their particulate loads. Snowfields may chill and store insects for consumption by resident scavengers such as the wēkiu bug, and the bugs can often be seen foraging on the edge of snow banks. Permafrost was once thought to be an important source of moisture for the wēkiu bug, but recent evidence suggests that this is unlikely to be the case.

Wēkiu bugs are often abundant above about 13,450 feet on undisturbed areas on Pu`uwēkiu and Pu'uhao'oki, on stable accumulations of loose cinders and tephra rocks, where the interstitial spaces are large enough to allow the bug to migrate downwards to moisture and shelter. These habitat types are found on the ridges and craters of the cinder cones. Areas that had accumulated aeolian dust and silt, such as Pu'upoli'ahu, had fewer wekiu bugs. Studies suggest that observatory construction and other human activities have not impacted wēkiu bug distributions at the summit outside of the immediate vicinity of paved and covered areas. Porter and Englund's 2006 report found that wekiu bugs mainly reside on or near the crater rims of cinder cones that formed nunataks (ice free areas rising above the surrounding glacier) or that lay at the glacier limit during the last glaciation, and that the bug is most abundant on the north- and east-facing slopes (and on slopes shaded by local topography), where seasonal snow remains the longest. Crests of glacially overridden cones and intercone expanses of glacial till appear to lack suitable wekiu bug habitat. Wekiu bugs appear to be restricted to non-glaciated habitats. Jesse Eiben, a PhD graduate from UH, has been researching wekiu bug genetics and natural history since Fall 2005 and has discovered that wēkiu bugs are found not only on the summits of the pu'u, but also on the flanks and at the bases of the cones where cinders have accumulated to sufficient depths (Eiben 2008). Figure 3-13 shows the potential and known wekiu bug habitat in the MKSR, as determined by Eiben and included in the NRMP. Stephenson et al. (2017) employed remote sensing and other data to further evaluate wekiu bug habitat suitability. Their results show that elevation and surficial mineralogy were the strongest predictors of suitable habitat, with a lesser contribution from aspect and slope. Figure 3-14 shows the output of their 10 meter model of the summit area, which shows the strong elevation component.

EXISTING CONDITIONS

Figure 3-13: Wēkiu Bug Potential Habitat Figure 3-14: Wēkiu Bug Habitat from the NRMP Suitability from Stephenson et al. (2017)



Source: University of Hawaii 2009c, Figure 2.2-20.

Source: Stephenson et al. 2017, Figure 4.

Eiben and Rubinoff (2014) have published a comprehensive life table of the Wēkiu bug, describing growth, reproduction, and population increase modeling which will be useful in the future for understanding any potential impacts to the species. The developmental parameters they quantified were used to determine the species would not be listed as endangered or threatened.

Invertebrate surveys at the summit discovered a large (up to 2 cm body length), black wolf spider (*Lycosa* sp.). This wolf spider is thought to be endemic to the Hawaiian Islands, although its distribution elsewhere is not known; many lycosid species are capable of `hang gliding, ballooning' or long-distance dispersal by wind, and that is the most likely means of its arrival in the summit area. The wolf spider is an ambush predator, hiding under large rocks until an active prey comes within range that likely preys on any actively moving arthropod including the wēkiu bug. It is found in low but regular densities across the summit in a wider variety of areas than the wēkiu bug.

Three presumably native Linyphiid spiders (*Erigone* sp.) were collected in 1982, but were not seen in 1997–1998 surveys. One is described as being a "small, brown, sheet web spider which builds its sheet-like web across vesicles and other indentations on the undersides of rocks in the summit area; another was a single distinctive male located near 13,000 feet on the northwest slope of the surveyed area; and the third species belonged to an unknown genus in the *Linyphiidae* family, and had similar range and habitats.

A small black centipede in the genus *Lithobius*, presumed to be endemic, occurs primarily on lava flows with large outcrops of andesitic rock. The centipede burrows in the silt and aeolian debris in cracks and under rocks at the base of lava cliffs. Like many of the other species encountered on the summit, the centipede is thought to feed on aeolian drift, but few individuals of this species have been collected or observed, and little is known of its ecology.

Howarth (1999) reported finding a species of black *Agrotis* moth (originally identified as an *Archanarta* species) whose larvae feed on foliose lichens, dead arthropod remains, and even the remains of larger animals (including the skin of dehydrated sheep). These were observed from approximately 10,000 feet to the summit, but little is known of their ecology, although additional distribution information is anticipated to be published in the next few years.

Resident (and possible resident) species of uncertain origin include an unidentified rove beetle (*Staphylinidae*), an unidentified *Hydrophilid* beetle (family *Hydrophilidae*), a moth fly (*Psychoda* species), an unidentified scuttle fly (family *Phoridae*), a fungus gnat (*Sciara* sp.), an unidentified ichneumonid wasp (family *Ichneumonidae*), unidentified micro-hymenoptera, and several unknown species of mites (Families *Bdellidae*, *Laelapidae*, *Phytoseidae*, and one unknown family). No information is available regarding the distribution of these species, their abundance, or behavior at the summit.

Non-native resident (and potential resident) species include: a book louse (*Liposcelis divinatorius*), big-eyed bug (*Geocoris pallens*), a hunting spider (*Meriola arcifera*), a sheet web spider (*Lepthyphantes tenuis*), and an unidentified jumping spider (family Salticidae). One non-native species of fly, the blue bottle fly (*Calliphora vomitoria*), two predatory carabid beetle (*Agonum muelleri* and *Trechus obtusus*), and two species of diving water beetle (*Rhantus pacificus*, which is endemic to the Hawaiian Islands, and an undetermined *Hydrophilid* of unknown origin), were recorded as occurring in Lake Wai'au.

3.4.2.2.1 <u>Invertebrate Threatened and Endangered Species in the Alpine Zone</u>

There are no threatened or endangered species known to reside in the MKSR.

3.4.2.2.2 <u>Non-native and Invasive Species</u>

Two spiders, *Lepthyphantes tenuis* and *Meriola arcifera* have invaded the Science Reserve since 1982. The first (*L. tenuis*) is a sheet web spider from Europe that may compete with the native sheet web spiders; the second (*M. arcifera*) is a non-web-building, ground-hunting spider native to Argentina, Bolivia, and Chile. This species was first collected in Hawai`i in 1995 and is limited to upper elevations on the Saddle Road to the summit of Maunakea. Howarth et al. (1999) thought it possible this species may prey on or compete with the wēkiu bug and other arthropods at the summit.

Hippodamia convergens, a non-native beetle introduced in 1896 as a biological control agent of aphids, has been seen at Pu`upōhaku and Lake Wai'au in the Ice Age NAR. This species is tolerant of alpine conditions and in addition to feeding on aphids can feed on dead insects; hence it may compete directly with the wēkiu bug for food. Several other non-native beetle species known to eat dead invertebrates have been seen in the area as well, including *Aleochara verna, Creophilus maxillosus, Tachyporus nitidulus, Sphaeridium scarabaeoides, Necrobia rufipes,* and *Dermestes frischii*), and these may also compete with wēkiu bug for food, although there remains some question as to whether these species feed on isolated dead insects in a similar way to wēkiu bugs.

A study of invasive invertebrates conducted by the Bishop Museum in 2007-2008, found a non-native species of predatory carabid beetle, *Agonum muelleri*, around Lake Wai'au. A subsequent investigation by Englund *et al.* (2009) concluded that it is probably restricted to the region immediately around the lake. As this is not favorable wēkiu bug habitat, it is unlikely this species is currently impacting the wēkiu bug, though it could be feeding on other native invertebrates found in the area.

3.4.2.3 Invertebrate Habitat Alteration

Section 2.2.2.3.1 of the NRMP identifies a number of habitat changes that have affected native invertebrate communities by directly removing habitat (through development) or changing it to the extent that the invertebrates are no longer able to live there (for example, by changing host-plant abundances). At both Halepōhaku and the MKSR, habitat alteration has occurred through development of astronomy facilities and support structures (such as parking lots), everyday use, and (primarily in the subalpine zone) introduction of invasive species. A prime example of habitat loss through development has been the loss of wēkiu bug habitat on the summit through construction of telescope facilities. The NRMP estimates that since 1963, approximately 62 acres of potential arthropod habitat have been lost to astronomy-related development on the summit.³⁴ The true level of impact from dust is unknown at this time, as it has not been studied.

Grazing by introduced mammals has heavily altered habitats in the subalpine woodlands, by changing the composition of plant species in favor of invasive weed species. Native plants previously used by native invertebrates, such as Hylaeus bees, have been reduced in abundance to the point that the small and widely dispersed native plant populations are no longer able to support pollinator populations. Thus, habitat alteration through removal of plant species can seriously impact populations of pollinators and other animals that rely on the plants as source of food or shelter. The destruction of their pollinators can, in turn, can make it difficult or even impossible for these plant species to repopulate the area.

Other invasive animals, such as rats and non-native birds, can impact arthropod populations directly through predation. However, the NRMP judges invasive invertebrates as perhaps the greatest threat to native invertebrates in Hawai'i through competition, predation, habitat alteration, and parasitism. Invasive parasitoid wasps and flies are likely reducing Cydia moths and other moth species that live in the subalpine māmane woodlands; thus the parasitoid wasps not only directly affect the moths they attack but also indirectly affect predators of the moths such as the Palila.

3.4.3 BIRDS

Section 2.2.3 of the NRMP describes the birds on Maunakea (see Table 3.3). It notes that Hawai`i has an incredible diversity of birds, a great number of which are endemic species, and that these evolved from a few different species of birds that managed to colonize the islands. It also discusses the great changes that have occurred in the bird population since the arrival of humans and their associated animal species, with perhaps no more than a third of the bird species that were present before the first human settlement still surviving. A large

³⁴ Wēkiu bug habitat may also be altered by dust blown up from road grading and other construction activities. This dust can reduce surface porosity and fill pockets between cinders, inhibiting movement by arthropods and perhaps affecting wēkiu bug food sources by decreasing the accumulation of aeolian drift.

percentage of extant native bird species are endangered due to habitat loss, non-native predators (cats, rats, and mongoose), disease (avian malaria and pox), hunting and overcollection (historically for feathers, meat, or specimens), and competition with non-native birds and insects for food.

3.4.3.1 Subalpine Bird Communities (Halepōhaku and Lower Mauna Kea Access Road)

As described in Section 2.2.3.1 of the NRMP, the māmane woodlands have a fairly diverse bird community, including frugivores, nectarivores, insectivores, and two raptor species. The māmane trees themselves are the primary food source for birds in the region, providing nectar and seeds on a seasonal basis; several bird species also prey in the insects that utilize the māmane trees. Thus, the severe degradation of the māmane woodlands by non-native browsing animals (cattle, sheep, and goats) has led to a steep decline in the native bird populations that depend upon this forest type.

Native Bird Species. Native bird species found in māmane woodlands on Maunakea include the Palila (Loxioides bailleui), 'Amakihi (Hemignathus virens), 'Apapane (Himatione sandwichensis `Akiapola`au sanguinea), `Elepaio (Chasiempis sandwichensis). (Hemignathus munroi), 'Tiwi (Vestiaria coccinea), 'Io (Buteo solitarius), Kolea (Pluvialis fulva), and Pueo (Asio flammeus sandwichensis) (Scott et al. 1986). The Hawaiian Petrel or 'Ua'u (Pterodroma sandwichensis), has been observed in subalpine lava flows on Maunaloa. at 8,000–9,200, and occasionally in subalpine and alpine habitats on Maunakea. The Newell's shearwater or 'A'o (Puffinus newelli) and Band-rumped Storm-Petrel (Oceanodroma castro) are seabirds that may also have burrows and flyways in similar habitat as the Hawaiian Petrel and, therefore, may be present in the region. Of the above species only the Palila, 'Amakihi, 'Apapane and 'I'iwi have been observed at Halepõhaku in recent times.

	Elev.				
Community	(m)	Scientific Name	Common name	Origin	Status
Subalpine Dry Forest	1800-2900	Asio flammeus sandwichensis	Pueo	E	
Subalpine Dry Forest	1800-2900	Branta sandvicensis	Nēnē (Hawaiian goose)	E	End.
Subalpine Dry Forest	1800-2900	Buteo solitarius	'lo	E	End.
Subalpine Dry Forest	1800-2900	Chasiempis sandwichensis	Hawai'i 'Elepaio	E	
Subalpine Dry Forest	1800-2900	Hemignathus munroi	'Akiapola'au	E	End.
Subalpine Dry Forest	1800-2900	Hemignathus virens	'Amakihi	E	
Subalpine Dry Forest	1800-2900	Himatione sanquinea	'Apapane	E	
Subalpine Dry Forest	1800-2900	Loxioides bailleui	Palila	E	End.
Subalpine Dry Forest	1800-2900	Vestiaria coccinea	'l'iwi	E	Thr.
Subalpine & Alpine	1800-3780	Pterodroma sandwichensis	`Ua`u (Hawn. petrel)	E	End.
Subalpine & Alpine	1800-3780	Oceanodroma castro	'Ake'ake (Band- rumped Storm-Petrel)	E	End.
Subalpine & Alpine	1800-3780	Puffinus newelli	'A'o (Newell's Shearwater)	E	Thr.
Subalpine Dry Forest	1800-2900	Pluvialis fulva	Kolea (Pac. golden plover)	I	
C		enous, $X = introduced/alien$.	tened, both federal and state lis	ts	-

Table 3.3:	Native Bird Species	s Potentially found at Halepōhaku and MKSR

Status: End. = Endangered, both federal and state lists, Thr. = Threatened, both federal and state lists.

Source: University of Hawaii at Hilo 2017 and PSI.

Non-Native Bird Species. Non-native birds found in mamane and mamane-naio woodlands on Maunakea include Black Francolin (Francolinus francolinus), Erckel's Francolin (*Francolinus erckelii*), Chukar (*Alectoris chukar*), Japanese Quail (*Coturnix japonica*), Ringnecked Pheasant (*Phasianus colchicus*), Wild Turkey (*Meleagris gallopavo*), California Quail (*Callipepla californica*), Eurasian Skylark (*Alauda arvensis*), Melodious Laughingthrush (*Garrulax canorus*), Red-billed Leiothrix (*Leiothrix lutea*), Northern Mockingbird (*Mimus polyglottos*), Common Myna (*Acridotheres tristis*), Japanese White-eye (*Zosterops japonicus*), Northern Cardinal (*Cardinalis cardinalis*), House Finch (*Carpodacus mexicanus*), House Sparrow (*Passer domesticus*), Warbling Silverbill (*Lonchura malabarica*), Nutmeg Mannikin (*Lonchura punctulata*), and Yellow-fronted Canary (*Serinus mozambicus*). Of these, only eight species (Erckel's Francolin, California Quail, Eurasian Skylark, Red-billed Leiothrix, Japanese White-eye, House Finch, House Sparrow, and Yellow-fronted Canary) have been recorded as occurring at Halepōhaku during limited survey work conducted there. However, it seems likely that the most of the non-native species listed above can be found at or near that area, at least seasonally.

Table 3.4: Non-Native Bird Species Potentially found at Halepōhaku and M	IKSR
--	------

		pecies i occiniung round at ma	
Community	Elev. (m)	Scientific Name	Common name
Subalpine Dry Forest	1800-2900	Acridotheres tristis	Common myna
Subalpine Dry Forest	1800-2900	Alauda arvensis	Sky lark
Subalpine Dry Forest	1800-2900	Alectoris chukar	Chukar
Subalpine Dry Forest	1800-2900	Callipepla californica	California quail
Subalpine Dry Forest	1800-2900	Cardinalis cardinalis	Northern cardinal
Subalpine Dry Forest	1800-2900	Carpodacus mexicanus	House finch
Subalpine Dry Forest	1800-2900	Coturnix japonica	Japanese quail
Subalpine Dry Forest	1800-2900	Francolinus erckelii	Erckel's francolin
Subalpine Dry Forest	1800-2900	Francolinus francolinus	Black francolin
Subalpine Dry Forest	1800-2900	Garrulax canorus	Melodious laughing-thrush
Subalpine Dry Forest	1800-2900	Leiothrix lutea	Red-billed leiothrix
Subalpine Dry Forest	1800-2900	Lonchura malabarica	Warbling silverbill
Subalpine Dry Forest	1800-2900	Lonchura punctulata	Nutmeg mannikin
Subalpine Dry Forest	1800-2900	Meleagris gallopavo	Wild turkey
Subalpine Dry Forest	1800-2900	Mimus polyglottos	Northern mockingbird
Subalpine Dry Forest	1800-2900	Passer domesticus	House sparrow
Subalpine Dry Forest	1800-2900	Phasianus colchicus	Ring-necked pheasant
Subalpine Dry Forest	1800-2900	Serinus mozambicus	Yellow-fronted canary
Subalpine Dry Forest	1800-2900	Zosterops japonicus	Japanese white-eye
Source: University of Herro	:: 2000a Tabla 2.2	7	

Source: University of Hawaii 2009c, Table 2.2-7.

3.4.3.2 Alpine Bird Communities (MKSR and Upper Mauna Kea Access Road)

Section 2.2.3.2 of the NRMP reports that no birds are known to currently inhabit or regularly use the summit area or the alpine shrubland, though an occasional bird may be observed flying through the area, and sometimes birds are blown up the mountain during strong winds and die there. Several dehydrated Red-billed Leiothrix have been found at or near the summit, documented occasionally in OMKM Ranger Reports.

Hawaiian Petrels are known to breed on Maui at elevations of up to roughly 10,000 feet. Based on those observations and the fact that Hawaiian Petrels are known to be present on Hawai'i Island, it is possible that Hawaiian Petrels and other seabirds (Newell's Shearwaters and Band-rumped Storm-Petrels) breed and/or fly over the alpine portions of Maunakea.

3.4.3.3 Birds: Threatened and Endangered Species

As noted in Table 3.3, federally listed species that occur in māmane woodlands on Maunakea include the Palila (*Loxioides bailleui*), `l`iwi (*Vestiaria coccinea*), `Akiapola`au (*Hemignathus munroi*), `Io (*Buteo solitarius*), and Nēnē (*Branta sandvicensis*).

Three federally listed seabird species may breed and/or fly over the subalpine and alpine portions of Maunakea; they are the Hawaiian Petrel (*Pterodroma sandwichensis*)³⁵ or `Ua`u (Banks et al. 2002), Newell's shearwater or 'A'o (Puffinus newelli), and Band-rumped Storm-Petrel (Oceanodroma castro). These are pelagic seabirds that historically nested in the mountains of all main Hawaiian Islands. They nest in underground burrows or on steep, sparsely vegetated cliff faces and feed at sea. Prior to human contact the `Ua`u was abundant on the saddle area between Maunaloa and Maunakea. A breeding colony of `Ua`u is known from Hawai'i Volcanoes National Park from 8,000 feet to 9,200 feet and a few burrows have been reported at PTA, which will be further discussed in the EIS. Skeletal remains of `Ua`u have been found on Maunakea at elevations up to 12,400 feet, possibly indicating presence of the birds in the alpine zone. In 1954, Richardson and Woodside found five freshly dug `Ua`u burrows at Pu'ukole, east of Halepõhaku, and in the 1960s and 1970s there were observations of `Ua`u from Pu`ukole around the eastern flank of Maunakea to Pu`ukanakaleonui. Currently they are thought to be located on Maunaloa along the summit trail, and on Maunakea above 9,850 feet near Pu`ukanakaleonui. Conant et al. (2004) point out that Hawaiian petrels were used as food by the ancient Hawaiians, and the presence of the bones at these high elevations could represent either petrel activity or the remains of an ancient Hawaiian meal. No `Ua`u were observed during bird surveys conducted (in a rather limited area) on the summit of Maunakea in 1988.

Name	Summary
Palila	Loxioides bailleui are seed-eating finches with stout beaks and a yellow head and breast. The Palila is one of three remaining seed-eating honeycreepers in the Hawaiian archipelago, and the only one left on the main islands. They are also the only remaining species of Hawaiian bird that relies solely on dry forest for habitat. Palila feed on the green seedpods of māmane trees, eating the seeds inside and preying on caterpillars of <i>Cydia</i> and other moth species that also feed on the seeds. Palila also eat naio fruits as well as māmane flowers, buds, and young leaves. Once common in lowland dry forests on several of the Hawaiian Islands, habitat alteration, first by humans, and subsequently by grazing mammals, has decreased the Palila's range to a small band around Maunakea, in the last remaining stands of māmane woodlands. Most Palila are now found in the southwestern portion of the mountain. Given their reliance on māmane, the main threat to current Palila populations is habitat degradation and loss, caused by grazing of māmane seedlings by non-native mammals; smothering by invasive plant species (such as grasses); increased frequency and intensity of fires; and development. Availability of māmane seedpods are produced. Predation by non-native mammals is also a threat to Palila, although predators are not as abundant in the subalpine zone on Maunakea as they are in lowland areas. Invasive parasitoid wasps are also thought to impact the moth species upon whose caterpillars Palila feed, thus reducing an important food source for Palila adults and chicks. An additional threat to the Palila is the presence of avian malaria at lower elevations. Halepōhaku falls within the critical habitat
	of the Palila, which extends to 10,000 feet on Maunakea.

Table 3.5:	Summary Des	criptions of Fede	rally Listed Bird	d Species

³⁵ Although it is listed as the Dark-rumped Petrel (*Pterodroma phaeopygia sandwichensis*) under the Endangered Species Act, this species has recently undergone a name change and is referred to as the Hawaiian Petrel (*Pterodroma sandwichensis*) in recent literature.

\ Altion ala \ acc	I compare the provide a population of the potential strength of the strength o
`Akiapola`au	<u>Hemignathus munroi</u> are honeycreepers with a strongly decurved upper bill and a stout, woodpecker- like lower bill that can be used to drill holes in trees and loosen bark. The `Akiapola`au then uses its upper bill as a tool to pick out insects (primarily moth larvae and beetles) from under the bark. `Akiapola`au are primarily insectivorous, but also supplement their diet with sap from ` ō hi'a trees. Prior to disturbance by man and deforestation by introduced grazing mammals, mesic and dry forest cover was nearly continuous from eastern Maunakea to Hāmākua. During that time, `Akiapola`au were most likely common and widespread, and in the 1970s, `Akiapola`au were still found in low numbers in māmane and māmane-naio woodlands on Maunakea from 6,200 to 9,500 feet (1,900 to 2,900 m) elevation. They are now very rare in (and perhaps even extirpated from) the subalpine communities on Maunakea, and are primarily found in koa-` ō hi'a forests.
`T'iwi	<u>Vestiaria coccinea</u> , are bright vermillion (red with a touch of orange) honeycreepers with a long, strongly curved salmon-colored bill and black wings, and have a squeaky call that sounds like "a rusty hinge" and whose wings produce a distinctive whirring noise in. They feed primarily on nectar and secondarily on insects (especially butterflies and moths). They were once one of the most common forest birds in the islands, present in forests from sea level to the tree line. The breeding season coincides with peak "ôhi'a flowering, with most breeding occurring between February and June. During the non-breeding season, they can be found foraging in flocks, or may defend a territory in areas of intermediate flower density. 'Tiwi abundance in subalpine forests is tied to nectar availability, as measured by māmane flower abundance (Hess et al. 2001). Hess et al. (2001) found that while there is a small resident population of 'Tiwi in the subalpine māmane woodlands most 'Tiwi are mostly likely uncommon visitors to Halepõhaku, and are most likely to be observed there while māmane are flowering. 'Tiwi are highly susceptible to avian malaria and viable populations of these birds persist only in high elevation areas where mosquitoes are rare or absent. Japanese white-eyes compete with 'Tiwi for food, and studies have found a negative relationship between the abundance of 'Tiwi and Japanese white-eyes; non-native mammalian predators (rats and cats) are also thought to impact 'Tiwi populations.
ΪΟ	<u>Buteo solitarius</u> , or Hawaiian hawk, are territorial, monogamous raptors that feeds on birds, mammals, insects, and spiders. They occur from sea level to approximately 8,500 feet on the Island of Hawai'i and are known to utilize a broad range of forest habitats. 'Io avoid unforested areas and are most abundant in native forests. They have been observed in subalpine māmane-naio woodlands in the past, but recent survey work suggests that 'Io do not utilize māmane-naio forests much, if at all. There is no evidence that avian malaria, introduced predators, or environmental contaminants are seriously affecting the 'Io population. Survey work indicates that 'Io populations are stable, and it is currently thought that the species may be a candidate for down-listing from Endangered to Threatened, or removal from the Endangered Species list altogether.
Nēnē	<u>Branta sandvicensis</u> is the only remaining species of goose in the Hawaiian Islands from the seven or more species that existed prior to the arrival of Polynesians (Olson and James 1982). Nēnē historically inhabited grasslands, grassy shrublands, and dryland forest, from sea level to the subalpine and alpine zones. They likely inhabited high-elevation sites such as the māmane woodlands in the subalpine zone on Maunakea during the non-breeding season. Nēnē feed on leaves, buds, flowers and seeds of grasses and herbs, and the fruits of `õhelo (<i>Vaccinium reticulatum</i>), `aiakenana (<i>Coprosma ernodeoides</i>), and other plants. Nēnē are ground-nesting birds and their numbers have been greatly reduced by non-native mammalian predators. Until recently, their populations remained small/sustained by a captive breeding program, and their present distribution reflects locations of release sites of captive-bred birds. On the Island of Hawai`i, Nēnē are currently found from sea level to 7,900 feet with a number of population centers in the wild. The nearest being the Põhakuloa area. They have not been observed at Halepõhaku or above, and no evidence suggests they are currently using those areas.

EXISTING CONDITIONS

`Ua`u	<u>Pterodroma sandwichensis</u> , or Hawaiian Petrel, was formerly considered to be a Hawaiian endemic subspecies of the nominate race of the dark-rumped petrel (<i>Pterodroma phaeophygia</i>). The Hawaiian sub-species was elevated to a full species in 2002. They are roughly 15 inches long, with a wingspan of 36 inches, and weight approximately 15 ounces. The plumage is black above and white below, similar to Newell's Shearwaters. Within recent historic times, Hawaiian petrels have bred on Maui, Kaua'i, Lāna'i, and Hawai'i but are thought to be extinct on O'ahu. It is estimated roughly half of the state-wide population breeds on Kaua'i. They excavate burrows and on Kaua'i are found beneath dense vegetation along valley headwalls, particularly favoring steep slopes covered with uluhe fern (<i>Dicranopteris</i> spp.). On Maui and Hawai'i, relictual colonies are mainly found in sparsely vegetated sub-humid and sub-alpine areas on Haleakalā and Mauna Loa, respectively. Like Newell's Shearwater and Band-rumped Storm-Petrels, the Hawaiian Petrel produce only one egg per year, begin breeding at roughly 6 years of age, and are estimated to live for roughly 35 years. All three of these seabird species are at risk of predation by introduced predators (pigs, cats, rats, Barn Owls, etc.), breeding habitat modification by invasive botanical species, attraction to artificial lights, collisions with man-made structures, overfishing, and climate change.
ʻAʻo	<u>Puffinus newelli</u> , or Newell's Shearwater, is approximately 12 to 14 inches long, with a wingspan of 30 to 35 inches, and weighs approximately 14 ounces. Its plumage is glossy black above, and white below, similar to the Hawaiian Petrel. Newell's shearwaters have low maneuverability characterized by a fast, directional, and low to water flight pattern, due to high wing-loading. It belongs to a group of shearwaters known as "aquatic" shearwaters that are significantly different from other shearwaters or petrels; it dives deeper and can stay submerged longer. Observations of Newell's shearwaters transiting over land show a distinct flight pattern characterized by alternating several rapid flights between short glides, similar to flight over the ocean. It has a dark gray to brown bill that is sharply hooked at the tip. Its claws are well adapted for burrow excavation and climbing. The Newell's shearwater is believed to have colonized all of the main Hawaiian Islands, including Hawai'i, Maui, Moloka'i, O'ahu, and Kaua'i. Newell's shearwaters were thought to be extinct after 1908, due largely to habitat loss and predation, but in 1947 they were seen at sea off Kaua'i. It is estimated that the vast majority breed on Kaua'i today; but there is evidence that limited numbers breed in small colonies on other islands. They breed in mesic and wet montane forest dominated by native species to wet cliffs. Three fragmented breeding areas were identified in the Puna District on Hawai'i Island in 1993, based on nocturnal calling, visual detections of birds in flight, and two Newell's shearwater carcasses found along the highway; however no active burrows were found. A colony also exists in Waipi'o Valley.
'Akē'akē	<u>Oceanodroma castro</u> , Band-rumped Storm-Petrel, is a small seabird about 8 inches (20 centimeters) long, weighing less than 1.5 ounces (40 grams). It is an overall blackish-brown bird with an evenly-cut white rump band and uppertail-coverts. During the day, adults spend their time foraging on the ocean surface. Food consists mainly of small fish, squid, crustaceans, oily scraps of marine animal carcasses, and garbage remnants. Evidence of existing nesting populations of Band-rumped Storm-Petrels in the Hawaiian Islands are based on detection of adult birds during breeding-season surveys and by acoustic monitoring on Kaua'i, Lehua Islet, and Hawai'i. It is believed that they primarily nest in steep and barely vegetated cliffs.
Source: Unive	ersity of Hawaii 2009c and PSI

EXISTING CONDITIONS

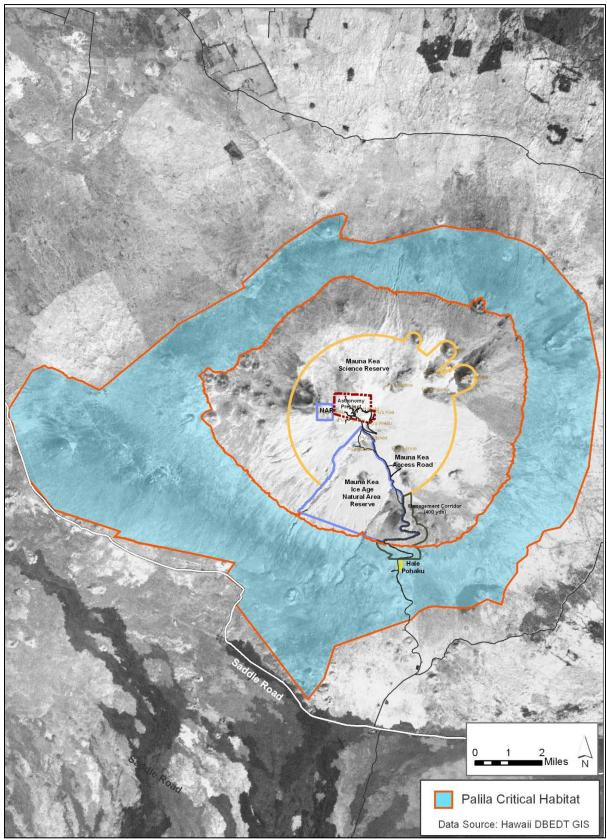


Figure 3-15 Palila Critical Habitat

Source: University of Hawai'i 2009c, Figure 2.2-23.

3.4.3.4 Invasive Bird Species

A number of introduced bird species are present in sub-alpine regions on Maunakea. They include Black Francolin (*Francolinus francolinus*), Erckel's Francolin (*Francolinus erckelii*), Chukar (*Alectoris chukar*), Japanese Quail (*Coturnix japonica*), Ring-necked Pheasant (*Phasianus colchicus*), Wild Turkey (*Meleagris gallopavo*), and California Quail (*Callipepla californica*). All are game birds that were introduced and managed for hunting in grasslands, shrublands, and open woodlands. Most of the game birds are generalists and feed on plants, invertebrates (especially insects), fruits, and seeds. As discussed in Section 2.2.3.1.3 of the NRMP, these non-native birds have both positive and negative effects on native species.

On the positive side, Chukar and Ring-necked Pheasants can at least partially fill the ecological role of extinct and rare native birds as the primary dispersers of seeds of native plants such as pukiawe (*Leptecophylla tameiameiae*), `ōhelo (*Vaccinium reticulatum*), nohoanu (*Geranium cuneatum*), `aiakendnd (*Coprosma ernodeoides*), pilo (*Coprosma montana*), and a native sedge, *Carex wahuensis*. All these species are found at Halepōhaku or in the subalpine zone on Maunakea. Pukiawe seeds are notoriously difficult to germinate without treatment, yet those found in game bird droppings had high germination rates, suggesting that these birds may play an important role in maintaining pukiawe populations in upland areas. Although māmane seeds are eaten by introduced game birds, seeds in their droppings typically do not germinate, suggesting that the birds do not aid in the regeneration of māmane through seed dispersal, and in fact, may reduce māmane regeneration if enough seeds are consumed. In addition, invasive plant parts in Chukar and Ring-necked Pheasant diets consisted mainly of flowers and leaves rather than fruits and seeds. Arthropods (primarily non-native species such as ladybugs) made up a relatively small portion of the game bird diets.

On the negative side, these birds did disperse some seeds of invasive species, including common velvetgrass (*Holcus lanatus*), hairy cats-ear (*Hypochoeris radicata*), mouse ear chickweed (*Cerastium vulgatum*), common catchfly (*Silene gallica*), and common evening primrose (*Oenothera biennis*). All these plant species, or closely related ones, are found at Halepōhaku. However, native seed germinations from Chukar and Ring-necked pheasant droppings outnumbered invasive species five to one in a study conducted on Haleakalā. Introduced game birds may well be spreading both native and invasive species at Halepōhaku, and the extent of their impacts there is unknown. Studies conducted in other locations have found that non-native birds are often the vectors of invasive plant seeds.

Other than the mummified remains of several Red-billed leiothrix found near Lake Wai'au and at the summit, no invasive bird species have been found at or near the summit (Montgomery and Howarth 1980; Nagata 2007).

3.4.3.5 Avian Habitat Alteration

Habitat alteration is one of the primary causes of extinction of native birds in Hawai`i and is primarily responsible for the current endangered status of the Palila (*Loxioides bailleui*), and the reduced population sizes of several other Hawaiian honeycreepers. Habitat alteration has occurred through the activities of man (e.g. clearing of land for ranching and limited development, such as the Halepōhaku Mid-Level Facility); grazing by introduced ungulates on māmane seedlings, saplings, and mature trees (thus preventing forest regeneration); and invasion by non-native/invasive weeds and grasses (which compete with native plants for

resources, smother native seedlings, and increase the risk of fire), plants, microbes, invertebrates, and vertebrates (including predators such as rats and cats).

<u>Invertebrates and Disease Organisms</u>. Invasive invertebrates that can affect native bird populations include parasitic worms; parasitic and blood feeding species such as mosquitoes, mites, fleas, and flies; and nectarivorous and insectivorous species that compete with birds for food, such as honeybees, yellowjackets and ants. Parasitic and blood feeding species (such as mosquitoes) not only affect the host through the taking of blood or flesh, but also by spreading diseases.

Currently there are two avian diseases that are impacting native bird populations: avian poxvirus (*Poxvirus avium*) and avian malaria (*Plasmodium relictum*). Avian pox is a virus that causes skin lesions, and in more serious cases necrotic lesions in mucous membranes of the mouth and upper respiratory tract; in most cases avian pox does not kill the bird. Highelevation dry forests such as māmane woodlands may provide native birds a refuge from the avian pox virus. Avian malaria is a disease caused by protozoan in the genus *Plasmodium*. Malaria cannot be transmitted directly between birds and requires a vector (mosquitoes) to move between hosts. The parasite uses the mosquito to reproduce and its offspring then infect a new bird host when it is bitten by the mosquito. Native forest birds are extremely susceptible to infection with *P. relictum*, and in lab experiments, 65–90% of birds die after being bitten by a single infective mosquito. In Hawai`i, malaria has historically been spread mainly by the southern house mosquito (*Culex quinquefasciatus*), which is limited in elevation because of cold intolerance, but recent evidence indicates that the mosquitoes are moving up the mountain, perhaps in response to a warming climate.

The vectors for avian malaria and pox are not found in the subalpine or alpine zones on Maunakea, and avian malaria (*P. relictum*) has a threshold temperature of around 59° F, below which it is not transmitted to birds. However, birds such as `T`iwi and `Apapane that frequently travel between lower elevation forests and the subalpine zone can be infected while in the lower elevation habitats. Protection and restoration of high elevation forests, including māmane woodlands, may allow individuals of these species to persist without being exposed to malaria, and in the face of global warming may provide the only disease free habitat for forest birds.

Invasive invertebrates with the potential to impact native bird populations include honeybees, yellowjackets, parasitoid wasps and ants. The latter three could impact bird populations by reducing native arthropod populations upon which the birds feed. Honeybees, and some ant species, may compete with native birds for nectar. Honeybees are present up to the treeline, but pollinator interactions have not been studied in māmane forests.

<u>Invasive Plants</u>. Invasive plants such as grasses and vines can impact native bird populations on Maunakea through displacement of native subalpine forest and shrublands. Invasive grasses and weeds can prevent forest recovery by smothering the seedlings of māmane and other native plants. Invasive grasses can also change the fire regime, and a large wildfire in the māmane forest would seriously reduce available habitat for the endangered Palila.

<u>Invasive Predators</u>. Invasive predators such as cats, rats, barn owls, and mongoose have a direct impact on native bird populations. Cats and mongoose eat both adult birds and chicks, while rats primarily consume eggs (and sometimes chicks). Although rats, cats, and mongoose are not abundant in māmane woodlands, they still impact Palila populations. Feral

cats (*Felis catus*) are thought to be the most serious predator of Palila, particularly at their nests. Mongooses (*Herpestes auropunctatus*) are thought to have less of an impact on Palila, because they do not climb trees (Banko et al. 2002). Although rats (*Rattus rattus*) are rare in māmane woodlands, they do depredate Palila nests, possibly out of proportion to their numbers. Barn Owls (*Tyto alba*) prey primarily on rodents, but do consume a small number of native birds and insects; their status in the māmane woodlands near Halepōhaku is unknown. Mice (*Mus musculus*) are present in māmane woodlands; they do not appear to depredate Palila nests, but they do eat seeds and seedlings of native plants and can therefore indirectly impact native bird populations by changing plant communities. Because of their toxic seed coat, māmane seeds do not seem to be a preferred food of mice (Banko et al. 2002).

<u>Invasive Birds</u>. Non-native birds can compete directly with native birds for resources such as food. Japanese White-eyes are likely to compete directly with insectivorous and nectarivorous honeycreepers for limited resources in māmane woodlands. Non-native birds also can act as a food base for predators, which will take native birds as prey in addition to the non-natives.

Effects of Human Activities on Protected Bird Species on Maunakea. There are several human uses at Maunakea that impact native bird species. The introduction and maintenance of populations of non-native mammals for hunting and ranching activities have impacted native bird species that utilize māmane forest (such as the Palila) through habitat degradation by grazing feral and domestic ungulates. Sheep, cattle, and goats damage mamane trees and prevent regeneration of the forest, while at the same time enhancing the spread and establishment of non-native plant species. Hunting and ranching do not occur at Halepõhaku, proper, but both occur close by. Because Halepõhaku is not fenced, feral ungulates may still use the site. Access to hunting and hiking areas via trails and roads passing through Halepohaku by both vehicles and hikers can also lead to introduction of invasive species and erosion. Other human uses, such as tourism and scientific research also have impacts, such as introduction of invasive plants and animals, providing food sources to invasive arthropods, mammals and birds, and (limited) trampling of forest habitat. Improperly disposed food items and water used in landscaping and cleaning activities may help sustain larger populations of invasive species than would otherwise occur in the subalpine environment.

Because birds do not occupy the summit regions, human uses in the astronomy district have not directly impact bird populations. However, astronomy support facilities at mid-elevation areas do impact bird habitat through habitat loss, limited contamination (small spills associated with such activities as vehicle maintenance), unintentional provision of food and water for invasive species, and general wear and tear. At Halepōhaku these impacts are present, but they are generally limited in scope due to the small size of the developed area.

3.4.4 MAMMALS

Hawai'i has very few native species of mammals, and most native mammals that are found in the Hawaiian Islands are marine mammals. The 'Ōpe'ape'a, or Hawaiian hoary bat (*Lasiurus cinereus semotus*) is the only native land mammal in Hawai'i. Hawai'i has many non-native species of animals that were brought to the islands by humans, beginning with the arrival of the first Polynesians. Some of these were accidental introductions, but most were purposeful, either for food, pets, or biological control.

3.4.4.1 Subalpine Mammal Communities (Halepōhaku and Lower Mauna Kea Access Road)

Mammals found in the subalpine zone on Maunakea include the Hawaiian hoary bat (*Lasiurus cinereus semotus*), feral cats (*Felis catus*), black rats (*Rattus rattus*), mice (*Mus musculus* and *Mus domesticus*), domesticated sheep (*Ovis aries*), mouflon sheep (*Ovis musimon*), feral sheep/mouflon sheep hybrids, goats (*Capra hircus*), cattle (*Bos taurus*), feral pigs (*Sus scrofa*), and mongoose (*Herpestes auropunctatus*). Table 3.6 lists mammal species known to occur in subalpine and alpine habitats on Maunakea, including Halepōhaku and the MKSR.

Community	Scientific Name	Common name	Ori gin	Le gal Sta tus	MK SR	HP	Refs
Subalpine & Alpine	Lasiurus cinereus semotus	`Ope`ape`a (Haw. Hoary bat)	E	FE	??	??	
Subalpine & Alpine	Rattus rattus	Black rat	Х	??		~	5
Subalpine & Alpine	Mus domesticus	House mouse	Х	~		~	1,4
Subalpine & Alpine	Ovis aries (also Ovis ovis)	Feral sheep	Х	~		~	2,3
Subalpine & Alpine	Ovis musimon	Mouflon sheep	Х	~		~	3
Subalpine & Alpine	Capra hircus	Feral goat	Х	~		~	1
Subalpine & Alpine	Bos taurus	Cattle	Х	Н		Н	5
Subalpine Dry Forest	Sus scrofa	Pig	Х	??		??	
Subalpine Dry Forest	Felis catus	Feral cat	Х	??		??	5
Subalpine & Alpine	Mus musculus	Mouse	Х	~		~	1,4
Subalpine Dry Forest	Herpestes auropunctatus	Mongoose	Х			??	
range ext	present are found are found at eleva ends to the summit. Hawaii 2009c, Table 2.2-8.	tions ranging from 5,900 feet to 9,50	0 feet exc	ept the H	lawaiian h	ioary bat	, whose

Table 3.6:	Mammal Species Potentially Found at Halepōhaku and MKSR
-------------------	---

3.4.4.1.1 <u>Threatened and Endangered Species, Candidate Species & Species of Concern: Subalpine Zone</u>

The federally listed Endangered `Ōpe`ape`a (*Lasiurus cinereus semotus*) was once found on all the main Hawaiian Islands, but now is thought to be limited to Hawai`i, Kaua'i, and Maui. It was listed as a federally Endangered Species in 1970. `Ōpe`ape`a have been observed up to 13,500 feet on Maunaloa, and use a variety of both native and non-native vegetation types. While the Hawaiian hoary bat typically roosts alone in foliage (as opposed to roosting in large colonies as many bats do), it has also been observed in lava tubes, manmade structures, and rock crevices. `Ōpe`ape`a are known to migrate, and their densities in high elevation areas are thought to be highest during the winter (December through March). `Ōpe`ape`a have been observed in the māmane woodlands on Maunakea. OMKM is conducting a survey as recommended in the NRMP for bats in the Halepōhaku area, but the status of the bat at Halepōhaku and environs is currently unknown.

3.4.4.1.2 <u>Invasive Mammal Species: Subalpine Zone</u>

Non-native mammals found at Halepōhaku include feral cats (*Felis catus*), black rats (*Rattus rattus*), mice (*Mus musculus* and *Mus domesticus*), mongoose (*Herpestes auropunctatus*), domesticated sheep (*Ovis aries*), mouflon sheep (*Ovis musimon*), goats (*Capra hircus*), cattle

(*Bos taurus*), and feral pigs (*Sus scrofa*). Each of these has had a role in the degradation of māmane woodlands and/or their associated animal communities on Maunakea.

Invasive mammalian predators include cats, dogs, rats, mongoose, feral pigs, and mice. Cats, rats, and mongooses all prey on bird species found in the māmane woodlands. Rats and mice eat insects, and may especially impact flightless species (of which there are several in the subalpine and alpine zones on Maunakea).

Domestic livestock were introduced to the Hawaiian Islands late in the 18th century, and feral populations of cattle, sheep, and goats (*Bos taurus, Ovis aries, Capra hircus*) soon became established in forests. Feral sheep had established in Maunakea's subalpine woodland by 1825; lacking natural predators except for wild dogs, the sheep population reached about 40,000 animals by the early 1930s. Sheep suppressed māmane and other tree reproduction over large areas, stripped bark from tree stems, and consumed herbaceous vegetation, thereby leaving the soil exposed to accelerated erosion. Because damage to the ecosystem was severe and because feral sheep competed with commercial flocks foresters subsequently built a stock-proof fence around the Maunakea Forest Reserve and reduced the population through sheep drives and hunter-guide programs. By 1950 fewer than 500 feral sheep were left; control efforts were then relaxed and unsurprisingly feral sheep populations increased. Sustained yield management for public hunting was started in 1955, with the population kept below 5,000 animals. During the 1970s, the population averaged 1,500 animals. Even at this relatively low level, vegetation continued to deteriorate where sheep concentrated, especially at tree line.

Ecosystem damage has also been caused by mouflon sheep (*Ovis musimon*), which were released in the Mauna Kea Forest Reserve starting in 1962. Food preferences, grazing and browsing behavior, and herding habits are similar to those of feral sheep, and native plants are particularly susceptible to damage by mouflon. In 1986, the largest concentrations of mouflon were on the southeastern and northwestern flanks of the mountain, and animals were moving into areas formerly occupied by feral sheep. The mouflon population in 1986 was estimated at 500 animals.

Because of continued habitat degradation and the attendant threat to the Palila, the State was ordered to remove feral sheep and feral goats completely and permanently from those portions of the māmane forest designated as critical Palila habitat. The status of mouflon sheep was not affected by the court order. The feral sheep and goat "eradication" effort was completed in 1981.

By the early 1990s it was evident that some feral sheep and goats had escaped, and small flocks (perhaps 20 animals each) of sheep can now be seen at tree line on the western side of Maunakea. There are fewer feral goats present, with only 26 observed (and shot) during semi-annual helicopter hunting efforts conducted by Division of Forestry and Wildlife (DOFAW) in the ten years ending in 2005.

The protective fence that was built around Maunakea to protect the forest reserve is nearly completely reconstructed and prevents large numbers of feral animals from entering the Mauna Kea Forest Reserve. DLNR continues to seek funding to maintain the perimeter fence in order to better protect the Mauna Kea Forest Reserve and thus the higher MKSR. Successful control, and eventually, eradication of feral ungulates found in the upper

elevations of Maunakea would protect the Mamane forests, Palila habitat, and other rare and listed species.

3.4.4.2 <u>Alpine Mammal Communities (MKSR and Upper Mauna Kea Access Road)</u>

Sheep, goats, cattle, cats and mice have all been recorded in the alpine zone of Maunakea. However, the density of mammals in the alpine zone on Maunakea is low due to limited food resources.

3.4.4.2.1 <u>Alpine Zone Threatened/ Endangered Mammal Species, Candidate Species & Species of Concern</u>

No Endangered, Threatened, or Candidate Species, or Species of Concern are known to reside in the alpine zone on Maunakea. It is possible that the federally listed endangered `Ōpe`ape`a (*Lasiurus cinereus semotus*) may occasionally use the area, although no records regarding this are available. It seems unlikely that this species would roost here given the cold climate and lack of trees.

3.4.4.2.2 <u>Invasive Mammal Species: Alpine Zone</u>

Feral sheep, goats, cattle, and a pig have been documented all the way up to the summit of Maunakea. Grazing ungulates will feed on almost any palatable plant not protected by rocky crevices or impassable topography on the summit. Prior to ungulate control efforts, feral ungulates decimated the once thriving silversword population in the subalpine and alpine zones on Maunakea and reduced abundances of other palatable native species. In 2008 a flock of 60 feral sheep was observed in Pōhakuloa Gulch, and scat was seen at Lake Wai'au in the Ice Age Natural Areas Reserve. Scat has also been reported by archaeologists conducting historic property monitoring and botanists conducting the botanical inventory surveys throughout the MKSR. Feral goats are likely to be rare or absent from MKSR, but feral sheep and mouflon are probably present.

Although densities of feral ungulates in the alpine zone on Maunakea are currently low, even a few animals can exert serious grazing pressure on the plants found in this community, and feral ungulates continue to threaten native plant communities. For example, in 2007 an isolated population of Maunakea silversword (*Argyroxiphium sandwicense sandwicense*) at approximately 12,200 feet elevation in MKSR showed signs of grazing by feral ungulates. Feral ungulates in the alpine zone are also responsible for soil/cinder compaction, addition of nutrients to nutrient poor soils, and seed dispersal.

Feral cats and rats may be present in the lower reaches of the alpine zone, at very low densities. If Hawaiian petrels utilize the alpine areas on Maunakea, mammalian predators may prey on eggs, nestlings and adult petrel. Mice have been observed within the observatories and along the road above 12,000 feet.

3.5 SPECIAL HAZARDS

The UH Management Area is not susceptible to flooding or tsunami inundation. Its exposure to volcanic activity, earthquakes, and weather-related hazards is summarized below.

3.5.1 VOLCANISM

The potential for renewed volcanic activity in this region is extremely remote and is discussed in Section 3.1.1. Maunakea last erupted about 4,600 years ago, and the volcano is considered to be dormant. In 1997, Wolfe and others mapped a dozen separate post-glacial (post-10,000 year old) eruptive vents on Maunakea's middle flanks, but none younger than 40,000 years were found in the summit area. Maunakea's summit region lies within Zone 7 of the USGS lava flow hazard map (U.S. Geological Survey 1997b). This zone is considered to have a low probability of coverage by lava flows outside of localized upwelling events, and there has been no recent evidence to support an eruption at Maunakea within the near future.

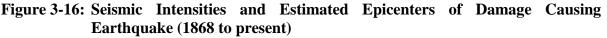
3.5.2 SEISMIC ACTIVITY

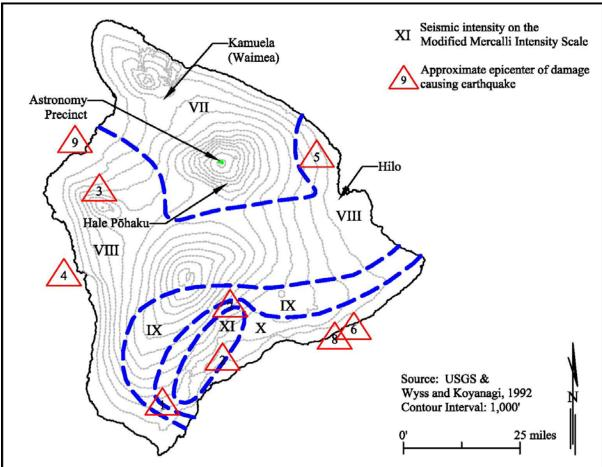
The most significant geologic hazard within the MKSR is seismic activity. Hawai'i Island is one of the most seismically active areas on Earth. Probabilistic seismic hazard maps for the Island of Hawai'i have been developed and indicate that the highest hazard is for the southeast coast with the second highest hazard location being the west/southwest Kona coast (Klein et al. 2000).

About two dozen earthquakes with magnitude 6 or greater have been documented on Hawai`i since the devastating earthquakes of 1868; those that caused damage are listed in Table 3.7. The approximate epicenter of those earthquakes and the predicted Modified Mercalli Intensity Scale seismic intensities are illustrated on Figure 3-16. The earthquake in 2006 caused minor damage to the Keck, Subaru, UH 2.2-meter, and CFHT observatories. Some auxiliary equipment was damaged, but the telescopes' mirrors and overall facility structural integrity were not affected.

			Inte	ensity				
		Epicenter	Modified		No. of		Repair	
#	Date	Location	Mercalli	Magnitude	Deaths	Damage	Cost	
1	03-28-1868	Southern Hawai`i	IX	7.0	0	Extensive-S. Hawai`i	Unknown	
2	04-02-1868	Southern Hawai`i	XII	7.9	81	>100 houses	Unknown	
						destroyed in tsunami		
3	10-05-1929	Hualālai	VIII	6.5	0	Extensive-Kona	Unknown	
4	08-21-1951	Kona	VIII	6.9	0	Extensive-Kona	Unknown	
5	04-26-1973	North of Hilo	VIII	6.2	0	Extensive-Hilo	\$5.6M	
6	11-29-1975	Kalapana	VIII	7.2	2	Extensive-Hilo	\$4.1M	
7	11-16-1983	Ka`oiki	IX	6.7	0	Extensive-S. Hawai`i	>\$6M	
8	06-25-1989	Kalapana	VII	6.2	0	Southeast Hawai`i	almost \$1M	
9	10-15-2006	Kīholo Bay	VIII	6.7&6.0	0	NW Hawai`i	>\$100M	
	Note: The approximate epicenter location is illustrated on Figure 3.11.							
Soι	Source: U.S. Geological Survey Earthquakes Hazards Program. Accessed December 12, 2014.							
	http://earthquake.usgs.gov/earthquakes/states/historical_state.php#hawaii							

 Table 3.7:
 Summary of Damage Causing Earthquakes





Potential hazards related to earthquakes within the MKSR include pu`u slope-failure and landsliding, fracturing of the confining layers of Lake Wai'au, and potential damage to manmade structures within the UH Management Area. Similar to the summit area, earthquakes have and will continue to impact Halepōhaku. The area is susceptible to seismic intensities of up to VII on the Modified Mercalli Intensity Scale.

3.5.3 HIGH WINDS, SNOW, AND OTHER HAZARDS

The summit area of Maunakea is subject to high winds, and high wind warnings are posted for the summit area a number of times per year. Weather can change very rapidly, resulting in severe conditions including winds in excess of 100 miles per hour, sub-zero temperatures, and snow and ice. "White-outs" caused by blowing snow and fog block all visibility. Road conditions can become hazardous due to deep snow drifts, freezing fog, and ice preventing vehicular passage. Severe weather conditions can last up to a week preventing immediate rescue.

The high altitude of the MKSR carries with it a number of risks. The oxygen level is greatly reduced, and this can lead to shortness of breath and/or impaired judgment. Reduced atmospheric pressure at high altitudes may cause altitude sickness or result in the development of other life threatening conditions such as pulmonary edema (fluid in the lungs) and cerebral edema (fluid on the brain). Also, because the summit is above much of

EXISTING CONDITIONS

the atmosphere that blocks the sun's damaging ultraviolet rays, there is an increased risk of serious sunburn and eye damage, especially if there is snow on the ground.

3.6 SOUND

3.6.1 NOISE METRICS

Sound levels are fluctuating air pressure waves expressed on a logarithmic scale in decibels (abbreviated as dB). A change of 10 units on a decibel scale reflects a 10-fold increase in sound energy. A 10-fold increase in sound energy roughly translates to a doubling of perceived loudness. In general, humans can rarely detect a change of 1 decibel, can usually hear a change of 3 decibels, and can easily hear a change of 5 decibels.

In evaluating human response to noise, acousticians compensate for people's varying abilities to discern frequency or pitch components of sound. While a healthy young ear may be able to hear sounds over the frequency range of 20 hertz³⁶ (Hz) to 20,000 Hz, the human ear is most sensitive to sounds in the middle frequency range used for human speech, and less sensitive to lower- and higher-pitched sounds. The "A" weighting scale is used to account for this varying sensitivity. Thus, most community noise standards are expressed in decibels on the A-weighted scale, abbreviated dBA. Zero on the decibel scale corresponds to the threshold of human hearing, while sound levels of 120 dBA and higher can be painful and cause hearing damage. For reference, human speech at 10 feet is about 60-70 dBA. Noise-sensitive uses include residences, hospitals, schools, and parks, but could also be a sensitive issue for cultural practices and nature-watching activities.

Noise levels fluctuate over time so they are often evaluated using statistical metrics. The L_{max} and L_{min} levels are the loudest and quietest instantaneous levels, respectively, measured during some time period. The L_{eq} level, or equivalent sound level, is the energy-averaged noise level over some period of time. Fluctuating noise levels can also be described by their percentile levels, abbreviated L_n . For example, the L_{10} noise level represents a less common noise level exceeded only ten percent of the time, while the L_{90} level represents more steady background noise occurring 90 percent of the time.

3.6.2 APPLICABLE NOISE LIMITS

HAR § 11-46-4) defines the maximum permissible community sound levels in dBA. These differ according to the kind of land uses that are involved (as defined by the zoning district) and time of day (daytime or nighttime). These limits are shown in Table 3.8 below. Definitions of two technical terms used in this discussion are as follows:

• <u>A-Weighted Sound Level (dBA).</u> The sound level, in decibels, read from a standard sound-level meter using the "A-weighted network". The human ear is not equally sensitive in all octave bands. The A-weighting network discriminates against the lower frequencies according to a relationship approximating the auditory sensitivity of the human ear.

³⁶ Hertz is a unit of frequency, and is defined as the number of complete cycles per second. Hertz is the high or low pitch, while decibels are the volume.

• <u>Decibel (dB)</u>. This is the unit that is used to measure the volume of a sound.³⁷ The decibel scale is logarithmic, which means that the combined sound level of 10 sources, each producing 70 dB will be 80 dB, not 700 dB. It also means that reducing the sound level from 100 dB to 97 dB requires a 50 percent reduction in the sound energy, not a 3 percent reduction. Perceptually, a source that is 10 dB louder than another source sounds about twice as loud. Most people find it difficult to perceive a change of less than 3 dB.

	Noise Limit (in dBA)	
	Daytime Nighttime	
	(7:00 a.m. to	(10:00 p.m. to
Zoning District	10:00 p.m.)	7:00 a.m.)
Class A: Areas equivalent to lands zoned residential, conservation,	55	45
preservation, public space, open space, or similar type.		
Class B: All areas equivalent to lands zoned for multi-family dwellings,	60	50
apartment, business, commercial, hotel, resort, or similar type.		
Class C: All areas equivalent to lands zoned agriculture, country, industrial, or	70	70
similar type.		
Source: HAR § 11-46 Community Noise Control		

Table 3.8: Hawai`i Administrative Rules §11-46 Noise Limits

The maximum permissible sound levels specified in HAR §11-46-4(b) apply to any excessive noise source emanating from within the specified zoning district. The sound levels are as measured at or beyond the property line of the premises from which the noise emanates. Mobile noise sources, such as construction equipment or motor vehicles are not required to meet the 70 dBA noise limit. Instead, construction noise levels above these limits are regulated using a curfew system whereby noisy construction activities are not normally permitted during the nighttime periods, on Sundays, and on holidays. Construction activities (which could typically exceed the limits established for fixed machinery) are normally allowed during the normal daytime work hours on weekdays and on Saturdays using a system involving the issuance of construction noise permit. It is also possible to seek a noise variance that allows noise in excess of the levels that would otherwise be permissible.

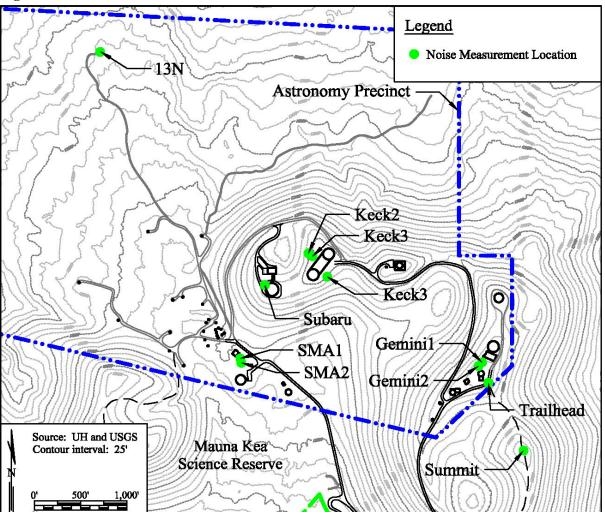
The MKSR and Halepōhaku are within a Conservation District and are, therefore, classified as a Class A district for the purpose of determining compliance with HAR §11-46. A maximum L_{10} noise level of 55 dBA during daytime hours (7 a.m. to 10 p.m.) and 45 dBA during nighttime hours (10 p.m. to 7 a.m.) is allowed as measured at the property lines of a parcel in a Class A district. Noise levels may not exceed these maximum permissible L_{10} levels within any twenty-minute period, except by permit or variance.

3.6.3 EXISTING AMBIENT SOUND LEVELS: MAUNAKEA SUMMIT AND HALEPÕHAKU

The most recent ambient sound levels were measured at various locations on Maunakea on October 21, 2009, from 10 a.m. to 3 p.m. for the Thirty-Meter Telescope Project. Ambient noise levels were measured for 15-minute periods at twelve locations (Figure 3-17).

³⁷ The sound pressure in decibels is equal to twenty times the logarithm to the base ten of the ration of the pressure of the sound measured to a reference pressure of 20 micropascals, or 0.0002 dynes per square centimeter.

EXISTING CONDITIONS





Source: University of Hawai'i 2010, Figure 3-35.

Measurements were collected to describe the existing noise environment, quantify heating, ventilation, and cooling (HVAC) system noise levels at existing observatories, and to characterize the background environmental noise levels; results are presented in Table 3.9 below. Noise measurements were collected during favorable meteorological conditions; specifically, the winds were generally light with gusts less than 5 miles per hour (mph) except at the Pu'uwēkiu/Kūkahau'ula Summit and Trailhead measurement locations, where wind speeds reached up to 14 mph. Measurement locations were selected to represent specific distances from observatories to characterize typical HVAC noise levels were measured at four existing observatories to characterize typical HVAC noise levels and multiple measurements were taken at three of these facilities, resulting in a total of eight readings related to existing facilities. All measurements were collected in areas facing HVAC system exhaust outputs where noise levels from the systems are loudest.

The Pu`uwēkiu/Kūkahau`ula Summit and Trailhead measurement locations experienced measured noise levels of 47 and 49 dBA L_{eq} , and 50 and 53 dBA L_{10} . The dominant noise source for sound levels measured at both these recreational use sites was due to a steady wind of 5 to 14 mph moving from the direction of the nearby observatories toward the

measurement locations. Winds in this range are typical for this area and generally dominate the ambient noise levels.

		Noise Level	Noise Level		
	Approximate Distance from nearest	Leq(h)	L10		
Noise Measurement Location	observatory HVAC exhaust (feet)	(dBA)	(dBA)		
Halepōhaku VIS	N/A, Parking Lot Area	52	56		
13N ¹	N/A, Ambient	36	40		
SMA1	15	77	78		
SMA2	50	60	61		
Pu`uwēkiu/Kūkahau`ula Summit ²	400	49	53		
Pu`uwēkiu/Kūkahau`ula Trailhead ²	50	47	50		
Gemini1	50	60	60		
Gemini2	80	59	60		
Subaru	50	48	49		
Keck1	15	68	69		
Keck2	20	51	54		
Keck3	50	38	40		
Notes: Leq (h) = Leq is the Equivalent Sound Level, or the steady A-weighted sound level over a specified period of time, in this case an hour, that has the same acoustic energy as the fluctuating noise during that period; it is a measure of the cumulative acoustical energy. Instrumentation. The noise measurement instrument used in this study was a Larson Davis Model 820 Sound Level Meter (LD 820). The LD 820 meets or exceeds accuracy requirements as defined by the American National Standards Institute Standard S1.4 for Type I Instrumentation.					
 Calibration. The meter was calibrated for use beforehand using a Larson Davis LD 200 portable acoustic calibrator. The LI 820 was configured to measure and record A-weighted sound pressure levels over a period of 15 minutes, and the noise data recorded by the LD 820 included Lmax, Lmin, Leq, L10, L50 and L90 levels. A three-inch foam windscreen was used to cover the microphone during data sampling in order to reduce wind interference. 1 TMT Observatory Site. 2 Recreational use area. 					
Source: University of Hawai'i at Hilo 201	0.				

The observatories are generally quiet with all operations occurring indoors during the day. However, most of the existing observatories utilize HVAC systems to keep the interior of the observatory domes in equilibrium with the outside temperature when they open in the evening, and the HVAC systems exhaust vents are the primary sources of noise from the observatories. Nothing has been documented in literature to suggest that military-related noise from the U.S. Army's Pōhakuloa Training Area or Bradshaw Army Airfield, or from local and tourist-related air travel, is an issue at the MKSR or Halepōhaku. Noise levels in the vicinities of the existing observatories were at or below 60 dBA L_{eq} beyond a distance of 50 feet from HVAC exhausts.

Ambient sound levels at Maunakea are low, with vehicle traffic and wind providing the dominant background. Observatory operations generate minimal noise, primarily related to their HVAC systems. Noise associated with a relatively small numbers of visitors (estimates by rangers in 2017 indicate an average of about 115 non-commercial visitor vehicle trips a day to the summit, most of them staying less than 30 minutes) and observatory vehicle trips (the existing observatories average about 30 vehicle trips a day) is relatively limited.

While people's sensitivity to noise vary, no one is habitually exposed to noise at the summit; the scientists and observatory staff use the Halepōhaku dormitories, and tourists and other visitors leave the summit before nightfall. While construction activities create intermittent, though sometimes significant disruptions, the existing ambient noise levels remain low and fully within the applicable noise standards of 55 dBA during daytime hours and 45 dBA during nighttime hours, except within the immediate area of certain observatory HVAC

systems and/or their exhaust. Noise measurements at various locations in the summit region indicate that although the applicable noise standards are sometimes exceeded in the vicinity of observatory HVAC systems and/or their exhaust, noise levels are unlikely to exceed the noise standards at identified noise sensitive locations.

The NRMP notes that the U.S. Army Pōhakuloa Training Area (PTA) abuts the Mauna Kea Forest Reserve at approximately 7,400 feet, along the mountain's south-southwest flank and that live fire is permitted at this installation; it also notes that navigable airspace above neighboring Bradshaw Army Airfield extends vertically to 8,700 feet. No noise from either of these sources was audible at the time of the aforementioned survey, and the authors of the NRMP found nothing in the literature to suggest that military-related noise is an issue at the MKSR or Halepōhaku.

3.7 VISUAL AND AESTHETIC RESOURCES

3.7.1 ISLANDWIDE

The Island of Hawai`i's landscape and visual resources are varied. On the northern tip, the coast is rugged, covered in dense vegetation and dotted with waterfalls and rivers. Inland, around the town of Waimea, at an elevation of 4,000 feet, the landscape is comprised of rolling pastures used for cattle ranching. The western side of the island consists of popular resorts and beaches, but lacks vegetation. The southern and southeastern portions of the island experience high rainfall and are covered with lush vegetation; Volcanoes National Park is located in this area. The eastern portion of the island consists of steep terrain with dramatic views of the rainforest and cliffs along the coast.

The Hawai'i County General Plan (County of Hawai'i, 2005) includes a chapter on Natural Beauty that recognizes the importance of preserving the island's natural and scenic beauty. The chapter includes goals, policies and standards to identify and protect scenic vistas and viewplanes. One goal is to "Protect scenic vistas and view planes from becoming obstructed." The General Plan also provides guidelines for designating sites and vistas of extraordinary natural beauty to be protected, and includes the standard "Distinctive and identifiable landforms distinguished as landmarks, e.g. Maunakea, Waipi'o Valley." Around the island of Hawai'i the following natural beauty sites have been identified that include Maunakea:

- View of Maunakea and Maunaloa from Pāhoa-Kea`au, Volcano-Kea`au Roads, and various Puna subdivisions.
- Viewpoint of Hilo Bay with Maunakea in background.
- Mauna Kea State Park area.

In addition, the South Kohala Community Development Plan (County of Hawai`i, 2008) includes a policy to preserve Waimea's sense of place. To do this, the plan recommends the strategy to "protect the pu`u of Waimea that have cultural, historical and visual importance" and which have "grand views of Mauna Kea."

3.7.2 MAUNAKEA SUMMIT REGION

In contrast to the lush coastal areas, the summit of Maunakea is an alpine ecosystem. Above the tree line, at roughly 9,500 feet, there is little more than low shrubs and above 12,800 feet vegetation consists of little more than lichens, moss, and small ferns. A small alpine lake, Lake Wai'au, is situated on the upper southern flank of the mountain. The summit of Maunakea is often obscured by vog, a volcanic smog formed when sulfur dioxide and other volcanic gases emitted by Kīlauea mix with oxygen, moisture, and sunlight. The vog has been especially thick since February 2008 when gas emissions from Kīlauea dramatically increased.

3.7.3 VISIBILITY OF EXISTING FACILITIES IN THE MKSR

There are a dozen observatories on Maunakea within the Astronomy Precinct with an additional observatory approved for construction. These observatories and the attributes that affect their visibility are listed in Table 3.10. Some of these observatories are visible or will be from locations around the island such as Hilo, Honoka`a, and Waimea; the viewshed of each observatory, the percent of the island's land area from which the observatory is potentially visible, is listed in Table 3.10. On the west coast of the island, the existing observatories appear most visible at sunset, when they are lit by the setting sun; on the east coast they appear most visible at sunrise.³⁸ Considering all existing observatories together, at least one observatory is visible from roughly 43 percent of the island's land area.

	Ground Elevation	Dome Height		Viewshed (%			
Observatory	(feet)	(feet)	Dome Color	of Island)			
Subaru	13,578	141	Metallic	20			
Keck	13,603	111	White	17			
IRTF	13,652	53	Aluminum	14			
CFHT	13,726	125	White	35			
Gemini	13,764	151	Aluminum	39			
UH 2.2 m	13,784	80	White	36			
UKIRT	13,762	61	Aluminum	26			
UHH 0.9 m	13,727	20.25	White	15			
CSO	13,362	63	Metallic	5			
JCMT	13,390	100	White	7			
SMA	13,279 – 13,400	45	NA	2			
TMT	13,100	~180	Metallic	14			
Source: University of	Source: University of Hawaii at Hilo 2010, Tables 3-4 and 3-8.						

 Table 3.10:
 Existing Observatory Visual and Aesthetic Attributes

The astronomical observatories are prominent visual elements on the summit of Maunakea. All optical/infrared observatory structures are or will be colored white or silver to minimize the difference in temperature between day and night and the associated cooling needs as much as possible. Most of the structures are rounded, but the Subaru observatory has a cylindrical paneled structure. The cylindrical panels of the Subaru observatory make it less visible during most of the day; however, at sunset, it appears bright due to the reflection of sunlight from its flat surfaces. After conducting a viewshed analysis based on topography, at least one of the existing observatories is visible from roughly 44 percent of the island.

³⁸ Some of these observatories also use laser guide stars as part of their AO system. The laser guide stars may be visible within some portions of the MKSR.

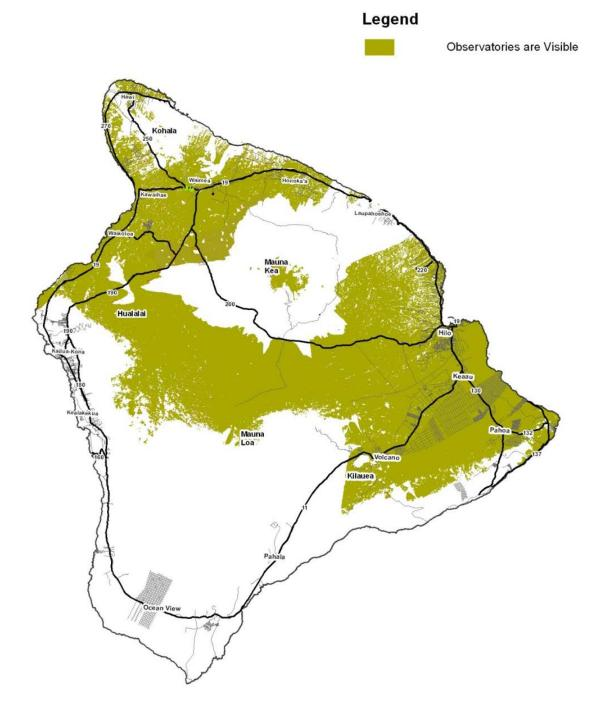
Roughly 72 percent of the County's population resides within that viewshed area. At the summit, the existing observatories obscure portions of the 360-degree panoramic view from the summit area.

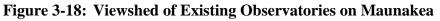
Maunakea is often veiled by clouds formed by the inversion layer and obscured by vog; this shrouds the summit from view from low elevation areas around the island, as well as the views from the summit to the island below. On a cloud-free day, some of these existing observatories are visible from locations around the island such as Hilo, Honoka`a, and Waimea. On the west coast of the island, the observatories appear most visible at sunset, when they are lit by the setting sun; on the east coast they appear most visible at sunrise.

The existing observatories on Maunakea do not block or obstruct any of the identified views in the County of Hawai`i General Plan or the South Kohala Development Plan. They are, however, visible within the viewplanes from Hilo, Waimea, and the summit.

Figure 3-18 illustrates the combined viewshed of the existing 11 observatories near the summit within the Astronomy Precinct, where the top of at least one of the existing observatories is visible. From approximately 43 percent of the island area a viewer is able to potentially see at least one existing observatory. According to 2000 U.S. Census data, 72 percent of the population of the Island of Hawai'i, or about 107,000 people reside within the viewshed of the existing observatories.

EXISTING CONDITIONS





3.7.4 HALEPŌHAKU

The existing support facilities at Halepōhaku are not visible from other locations on the island. The 2000 Master Plan provides a number of design guidelines to maintain the visual aesthetics of Halepōhaku. These guidelines aim at maintaining the proportions of developments in Halepōhaku and help them blend into the physical landscape.

Source: University of Hawai'i at Hilo 2010, Figure 3.7.

3.8 CULTURAL RESOURCES

This section describes the traditional and contemporary cultural resources, beliefs, and practices associated with the project area. The separate, but closely related, subject of archaeological sites, historic properties and the overall cultural landscape of Maunakea is presented in Section 3.9. The discussion is drawn largely from information contained in the *Cultural Resources Management Plan for the University of Hawai`i Management Areas on Mauna Kea* (CRMP).

3.8.1 OVERVIEW

Distinguishing between traditional and customary cultural practices and contemporary practices is of critical importance, as the Constitution of the State of Hawai'i affords special protections to some practices. Article XII, Section 7 of the Hawai'i Constitution states:

The State reaffirms and shall protect all rights, customarily and traditionally exercised for subsistence, cultural and religious purposes and possessed by ahupua`a tenants who are descendants of native Hawaiians who inhabited the Hawaiian Islands prior to 1778, subject to the right of the State to regulate such rights.

The Hawai`i Supreme Court has provided guidance in determining if a cultural practice is traditional or customary:

To establish the existence of a traditional or customary native Hawaiian practice, we hold that there must be an adequate foundation in the record connecting the claimed right to a firmly rooted traditional or customary native Hawaiian practice (State v. Hanapi, 1974).

Although contemporary cultural practices are not afforded special protection under the Hawai'i constitution, HRS § 343-2 requires the evaluation of the environmental effects of a proposed action on cultural practices, without distinguishing between traditional and customary practices and contemporary practices. In addition, guidelines for assessing cultural impacts of proposed actions adopted by the Hawai'i Environmental Council recommend that Cultural Impact Assessments (CIA) also include the identification of cultural beliefs associated with an area, along with an assessment of the effects of the proposed action on those beliefs.

Given the constitutional protection afforded traditional and customary cultural practices, the discussion that follows seeks to distinguish those practices that can be considered traditional and customary from other contemporary cultural practices.

Cultural practices and beliefs involving Maunakea have been changing since the arrival of the earliest Polynesian settlers, an evolutionary process that continues today. Absent a written language, Hawaiian practices and beliefs were originally recorded in chants and oral histories that were passed on from generation to generation for 1,000 years or more. The earliest written records of native Hawaiian beliefs and practices were created by European explorers and settlers in the late 18th century.

The arrival of European and Asian settlers also marked the beginning of wide-spread changes in cultural practices and beliefs throughout much of the Hawaiian Islands. Because of the evolutionary nature of cultures and beliefs, current cultural practices and beliefs involving Maunakea are diverse. Over the last 200 years, many practices have been modified or abandoned altogether as non-Hawaiian religious and cultural practices were introduced to the islands.

Traditional and customary cultural practices are defined as "those beliefs, customs, and practices of a living community of people that have been passed down through generations, usually orally or through practice" (Parker and King 1998:1, PHRI 1999:1). Traditional and customary practices and beliefs contribute to the maintenance of a community's cultural identity and demonstrate historical continuity through the present. This is established through practice or historical documentation of a practice or belief, including both written and oral historical sources (Parker and King 1998:1; PHRI 1999:2).

3.8.2 **RELIGIOUS BELIEFS AND PRACTICES**

At the time of contact, Hawaiian cultural and religious practices were inseparably intertwined, as were many other activities. When describing the organization, structure, and lifeways of traditional societies, it is important to remember that the terms used today, such as religion, economics, and politics, are modern analytical constructs. Another factor which can complicate the discussion is the change over time in the meaning and usage of Hawaiian words. *Kapu* and *noa*, for example, are commonly translated as sacred and profane, but according to Bradd Shore these terms refer more precisely to the relations possible between the divine and the human, with *kapu* "being a state of contact with the divine" and *noa*, "an unbounded state of separation from the divine (Shore 1989:164-165).

Ranging from Euro-American explorers' and missionaries' journal accounts to early native Hawaiian historians like David Malo, Kepelino, and S.M. KamaKa`ū, and to later 19th and 20th century ethnologists, there is rich documentation of religious ceremonial and ritual life throughout the islands (Valeri 1985:37-44). Indeed, prior to and following significant undertakings, such as battles, voyaging, and the planting and harvesting of crops and fish, rites marked by offerings or sacrifices occurred. Offerings of appeasement were made to `aumakua and akua to avert disasters like famines, volcanic eruptions, and disease, or to ensure the coming of rain, success in crop fertility, bountiful fish harvests, or victory in battle.

Following European contact, increasing numbers of Hawaiians converted to Christianity, while restrictions were placed upon traditional religious observances. As a result, traditional oral histories and written documentation of historic religious practices and any associated beliefs regarding Maunakea remain virtually non-existent. Because Queen Regent Ka`ahumanu abolished the *kapu* system in 1819 and imposed restrictions on certain traditional Hawaiian religious practices in the post-contact period (KamaKa`ū 1961:307, 322), it is likely that the voices of those practitioners were silenced, or at least muted, with traditional knowledge being passed on covertly. It is possible that close proximity to missionary settlements and Christian-converted chiefs may have, to a greater degree, influenced decline in traditional practice. In areas further removed from Christian centers, where new religious teachings had less appeal, traditional religious practices may have continued (Barrere et al. 1980:34).

Aside from Ka`ahumanu's restrictions, it has also been suggested that it may be culturally inappropriate for practitioners to speak aloud of their ceremonial or ritual practices and beliefs. As Jess Hannah points out when asked about the presence of heiau or burials upon Maunakea:

"those days...if they know about them....they don't talk about `em. Even Alex [Bell], he knew `em all, they had something here and there, but they would never pin `em down. You couldn't pin point it. Something about how they were brought up or raised, it was bad luck or hard luck to talk" (Maly and Maly 2006:A-437, 438).

Likewise, when Johnny Ah San was asked about burial locations on Maunakea, he observed that "you take those Hawaiians, they were superstitious, and they hardly want to talk about that" (Maly 1999:A-75).

Nevertheless, modern day oral history interviewees explain their knowledge, as well as an unfortunate lack thereof, concerning the cultural practices and beliefs associated with Maunakea, including (*i*) pilgrimage, offerings and prayer; (*ii*) erecting $k\bar{u}ahu$ or family shrines; (*iii*) human burials and the scattering of cremated remains; (*iv*) *piko* deposition in Wai'au; (*v*) collecting water; (*vi*) adze manufacturing; (*vii*) navigation and astronomical observation; and (*viii*) hunting.

3.8.3 PILGRIMAGE, PRAYER, OFFERINGS, AND SPIRITUAL SIGNIFICANCE OF MAUNAKEA

In public testimony before the Mauna Kea Advisory Committee, Ed Stevens ascribed Maunakea's spiritual significance to the fact that it is the highest point in Polynesia. Stevens states that the mountain is significant "because it was considered to be the gateway to heaven. When the ancient $k\bar{a}ula$ [priest, prophets] made their treks to the summit, it was to be nearest to *akua* where prayers could be offered in the highest reverence" (Maly 1999:C-10).

Instances of the cultural importance attached to Maunakea are related in several pilgrimages made to the mountains by royalty to partake in ceremonial practices in the post-contact period. During the reign of Kamehameha I, fearing dissension amongst some of his chiefs, in the company of Kekuhaupi'o, the king is reported to have traveled to Maunakea to make a ceremonial offering close to Lake Wai'au (Desha 2000:94 in Maly and Maly 2005:50). In 1881 or 1882, Queen Emma ascended Maunakea and at Lake Wai'au, she swam across the lake, riding on the back of Wai'aulima (de Silva and de Silva 2006; McCoy and Nees 2008; Maly and Maly 2005:158; Maly 1999:A-4, -5, -387). Queen Emma's swim across Lake Wai'au was a cleansing ceremony initiated in an effort to prove her genealogical connection to Wākea and Papa (Kanahele and Kanahele 1997:9 in Maly 1999:D-21).

In addition, some oral history interviewees have noted seeing offerings left on Maunakea in recent times. Libert Landgraf recalls seeing a *pu`olo* (offerings) left at Lake Wai'au and on the summit of Maunakea, which he describes as a gift or something wrapped in *ti* leaves. "My feeling of that is it has cultural, I don't want to go out on a limb and say religious, but it has a significant cultural significance...someone is taking a gift or presentation to a particular area" (Orr 2004:51). Other interviewees, including Rally Greenwell, Hisao Kimura, Coco Vredenburg-Hind, and Daniel Kaniho Sr., testify that they either saw or had heard that `*opihi* shells were present in the Maunakea adze quarry (Maly and Maly 2006:A-37, -215; Maly 1999:A-118, -260). Archaeologists theorize that because these `*opihi* shells are too few to be interpreted as the remains of food consumption activities, it is more like that they were offerings to *akua* (McCoy 1990:108).

Other oral history interviews demonstrate the spiritual resonance of Maunakea in the following statements in Table 3.11.

Interviewee	Statement
Libert Landgraf	"I looked at sites, the area, as the churchIn this instance maybe the summit of Mauna Kea represents to us what the church is, and the individual sites or the individual platforms is the altar." (Orr 2004:49)
Kealoha Pisciotta	"This is a really hard issue for Hawaiian people, because the Hawaiian people have really no temples. [They're] in the state or national parksSo Mauna Kea represents one of the last kind of places where the practice can continueBut for Mauna Kea, it's not a temple built by man. It's built by Akua" (Orr 2004:49)
Pualani Kanaka`ole Kanahele	"If you want to reach mana, that [the summit] is where you go." (Maly 1999:A-372)
Pualani Kanaka`ole Kanahele	"Mauna Kea was always kupuna [an elder, ancestor] to usAnd there was no wanting to on top. You know, just to know that they were therewas just satisfying to us. And so it was kind of a hallowed place that you know it is there, and you don't need to go there. You don't need to bother itand it was always reassuring because it was the foundation for our island." (Maly 199:A-366)
Florence La`i-ke-aloha-o-Kamāmalu `Coco' Vredenburg-Hind	"I don't think I could live anywhere else. I feel like it's right, I belong to the dirt, the soilIt just like they protect all of us. These mountains protect us." (Maly 1999:A-117, 120)
Alexander Kanani`alika Lancaster	"My grandmothershe said, `When you go up there, you going feel the spirit.' And you do feel the spirit." (Maly 1999:A-234)
Tita Elizabeth Ka`ūikeõlani Ruddle- Spielman	"Yes the mana is there. There is no question." (Maly 1999:A-286)
Source: University of Hawai'i 2009b.	

 Table 3.11:
 Testimony on the Spiritual Significance of Maunakea

From these statements it is clear that Maunakea continues to be viewed as a place of spiritual significance and cultural importance, a belief which is rooted in Hawaiian tradition. With the ready access to the summit afforded by the development of astronomical facilities, the frequency of visitations to Maunakea by cultural practitioners is believed to have increased significantly. Many of these visits are by individuals, small groups or families, while some are larger organized events, such as observations of annual solstice and equinox events.

3.8.4 AHU, KŪAHU AND MODERN SHRINES

Although the archaeologically-documented presence of ancient *ahu* and $k\bar{u}ahu$ (shrines) within the summit region of Maunakea indicates religious observances of various kinds in the Hawaiian past, no knowledge regarding the traditional practices and beliefs associated with these ancient features exists today, or if it exists, has not been shared with archaeologists and anthropologists. In the early post-contact era the existence of *ahu* on Maunakea are reported; however, information is unavailable concerning their traditional function, be it ritual, ceremonial, or otherwise. In the 1880s – 1890s, two surveyors, J.S. Emerson and E.D. Baldwin, independently noted various *ahu* on *pu`u* in the lowlands surrounding Maunakea and the presence of a "pile of stones on the highest point of Maunakea" (Maly and Maly, 2005:494-502, 505). During the past 35 years, numerous new *ahu*, interpreted as modern shrines, have been observed in the summit region.

It is interesting to note that the Hawaiian word $k\bar{u}ahu$, a more obscure and presumably older term for one kind of shrine (the ko`a, or fisherman's shrine being another), does not appear in any of the early accounts. By the post-contact era, it appears that $k\bar{u}ahu$ was no longer in common use, as opposed to ahu, a word with many meanings. Morphologically, ahu are a pile or mound of stones, yet in the functional sense, ahu may have served historically as altars or shrines, or as markers signifying burial locales, ahupua`a boundaries, or trail routes. When Thomas Thrum visited Haleakalā on Maui in the 1920s, he reports that ahu served as trail and waymarks, memorials of traveling parties, land boundaries, burial markers, or tributes to deities (Thurm 1921:259). While Emerson and Baldwin certainly confirm the presence of *ahu* as they are defined morphologically, the surveyors do not specifically speak to the functions of the *ahu* on Maunakea.

While oral history interviewees reveal that they have heard of, or have seen, the presence of *ahu* on the summit plateau and Maunakea's summit, there is little information available about the particularities of traditional religious observances practiced in association with these features (Orr 2004:47; Maly 1999:A-134; Maly and Maly 2006:A-183, -335, -349, -565). Libert Landgraf states that he was unsure of whether they were trail markers, grave sites, or something else (Orr 2004:47). Pualani Kanaka'ole Kanahele discloses that she does not know if *ahu* "represent these *ahupua*'a markers, or whether they are actually $k\bar{u}ahu$ [altar] or *ahu* for different families that lived in that mountainous area...or if it had to do with *konohiki* [land overseers] that were in charge of a particular *ahupua*'a and so this family went there to mark the upper regions...they could also be new ones" (Maly 1999:A-372). On the other hand, Kealoha Pisciotta offers up the following explanation of the significance of *ahu*—"some of the shrines mark the birth stars of certain *ali*'i...and also birth and death" (Orr 2004:47).

Extensive archaeological surveys of the MKSR have documented over 300 modern *ahu* constructed within the past 35 years. The majority of the modern *ahu*, often classified as "find spots" by archaeologists, are interpreted to be modern shrines. The surveys and ongoing archeological monitoring by OMKM reveal that the construction of modern shrines is an ongoing practice on Maunakea, although not all modern *ahu* can be verified to have been constructed by Native Hawaiian or intended to serve as traditional shrines. Modern structures (i.e., those less than 50 years old) are not afforded protection as historic properties under federal or State laws. In addition, Conservation District rules prohibit the erection of any structure that remains more than 30 days without a permit (HAR §13-209-4).

3.8.5 PIKO BELIEFS AND PRACTICES

The cultural weight that Maunakea carries within the Hawaiian community is evident in the phrase, "*piko Ka`ūlana o ka`āina*," which translates as "the famous summit of the land" and is used as a term of endearment (Maly 1999:A-3). However, the phrase also expresses the belief that the mountain is a *piko* (the navel, the umbilical cord) of the island, and for this reason it is sacred (Maly 1999:D-20). In this context, the significance of the cultural practice of transporting and depositing a baby's *piko* on Maunakea may be better understood. Pualani Kanaka`ole Kanahele explains the symbolic importance of this practice, saying that:

...the piko is that part of the child that connected the child back to the past. Connect the child back to the mama. And the mama's piko is connected back to her mama and so on. So it takes it back, not only to the wā kahiko [ancient times], but all the way back to Kumu Lipo...So it's not only the piko, but it is the extension of the whole family that is taken and put up in a particular place, that again connects to the whole family line. And it not only gives mana or like to that piko and that child, but life again to the whole family (Maly 1999:A-376).

According to some native Hawaiian cultural practitioners there are families who have a long history of taking *piko* to the top of Maunakea. According to Kaleohano Kalihi, in 1956 his grandfather had taken a gourd container filled with 40 *piko* "from all the people that had been

born into this family" to "the piko of Mauna Kea. The place of the *punawai* [spring]..." (Maly 1999:A-1). Kahili also mentioned that until he took the *piko* to Wai'au, his grandfather had "taken care of" those *piko*.

Another cultural practitioner, Elizabeth `Tita' Lindsey Kimura, describes being a *piko* caretaker for her family, "I still have some of her *piko* that she [her mother] collected. Not collected, but when she goes to my sisters that have babies and the *piko* $h\bar{a}$ `ule [a piko that has fallen off], she'd pick it up and bring it home...yes, I still have it in the ` \bar{o} mole [bottle]...and I'm waiting for somebody to go up to Mauna Kea with it" (Maly and Maly 2006:A-217). One of Kimura's relatives, Irene Loeyland Lindsey-Fergerstrom, also confirmed that she took her children's *piko* and the *piko* of one of her relatives up to Maunakea (Maly 1999:390).

Cultural practitioners also provide insight into the proper means of placing the *piko*. Irene Loeyland Lindsey-Fergerstrom recalls that "we put the *piko* in a little cotton and put `em in a bottle. And sometimes it's hard to come out, so $k\bar{u}k\bar{u}$ [grandmother] Laika said all you do is take the cover off and place it on the ground and it will just deteriorate" (Maly 1999:A-392). Also, when Lindsey-Fergerstrom took *piko* to Maunakea, her husband "dug a little hole and put the *piko* in...the summit" (Maly 1999:A-391). Elizabeth `Tita' Lindsey Kimura relates that her mother "was very particular...you don't just *hana kapulu* [to act carelessly or slovenly]...you got to treat it with respect" (Maly and Maly 2006:A-217). Kimura also says that the reason for taking the piko up to Maunakea is that the mountain is "neat" and "clean," practitioners don't want any *kapulu*...in the discarding of the *piko*" (Maly and Maly 2006:A-217). It is clear that maintaining cleanliness and purity is an important component in this cultural practice. Kealoha Pisciotta explains that in light of some practitioners belief that Lake Wai'au has become polluted, she fears that people won't put the *piko* of the baby there if it's polluted" (Orr 2004:45).

Hawaiians often hid the *piko* of newborn babies in the belief that it would ensure a long life. Another belief was that, by hiding the *piko*, one could prevent the child from growing up to be an irresponsible adult. A well-known Hawaiian proverb related to this belief is, "*He piko pau* `*iole*," which translates as, "an umbilical cord taken by a rat." Pukui interprets this proverb in the following way:

A chronic thief. The umbilical cords of infants were taken to special places where the cords of other family members were kept for many generations. If a rat took a cord before it was hidden away safely, the child became a thief (Pukui 1983:96).

3.8.6 MORTUARY PRACTICES

There are numerous references to human burials on the high-elevation northern and eastern slopes of Maunakea (McEldowney 1982). The practice of burying the dead in remote, high elevation areas may have been a common practice, based on the information collected by Thomas Thrum for Haleakalā on Maui:

The use of the craters within Haleakalā as burial places, far removed from places of habitation, is quite in keeping with ancient Hawaiian practice. Distances and difficulties were no bar to the faithful execution in carrying out the instruction of a dying relative or friend (Thrum 1921:258).

One reason, but undoubtedly not the only one, for taking the dead to remote areas was fear that the bones might be used to make fishhooks. A person named Nainoa gave such an explanation in testimony before the Land Commission:

In old times, if anyone died, could not wait, but people come and steal shin bones for fishhooks, so used to carry body secretly and bury in mountains (quoted in McEldowney 1982:1.0).

There are early accounts of burials having been found in the general vicinity of Pu'ulīlīnoe. E.D. Preston's account of his work at Lake Wai'au, in 1892, noted that "At an elevation of nearly 13,000 feet, near Lilinoe, a burying ground was found where ancient chiefs were laid to rest in the red volcanic sand" (Preston 1895:601). W.D. Alexander's surveying party saw what they interpreted as graves on the top of Pu'ulīlīnoe, also in 1892:

The same afternoon [July 25, 1892] the surveyors occupied the summit of Lilinoe, a high rocky crater, a mile southeast of the central hills [the `summit'] and a little over 13,000 feet in elevation. Here, as at other places on the plateau, ancient graves are to be found. In olden times, it was a common practice of the natives in the surrounding region to carry up the bones of their deceased relatives to the summit plateau for burial (Alexander 1892).

Kamaka`ū indicated that Queen Ka`ahumanu, who like Fornander also considered Lilinoe to be named after an actual person buried there, made an unsuccessful attempt to recover her bones on Maunakea in 1828. Kamaka`ū added that the body of Lilinoe "was said to have lain for more than a thousand years in a well-preserved condition, not even the hair having fallen out" (Kamaka`ū 1961:285). Kamaka`ū's description of Lilinoe's body is probably the source of modern stories about a mummified body having been found on Maunakea and removed to some unknown location.

Of the many locations with confirmed and possible burial sites, Pu`umākanaka is perhaps the best known, with the 1925-1926 USGS survey team having found human remains on its summit:

To set up Camp Four at 12,400 feet near [Pu`umākanaka], we had difficulty finding a small flat area for the tents. Mākanaka is the largest and most perfectly formed cone in the summit area. 1,500 feet in diameter at the rim and 300 feet deep, while the base is more than 600 feet below the rim at one point. On the rim I found a partially uncovered grave, eroded by high winds, with an incomplete human skeleton. This was unknown, as far as I could discover, to anyone familiar with the area. The name Puu Mākanaka means "Hill crowded with many people" and the grave must have been ancient (Killmartin 1974:15).

Other accounts suggest the placement of upper-elevation burials ensured the safekeeping of high-ranking members of the *ali*'*i* class. Ed Stevens maintains that "oral history and traditions tell us that...the bones of very special personages were placed in the pu'u at or near the summit for safekeeping...they were the special ones" (Maly 1999:C-10, 13). Daniel Kaniho Sr. suggests that "they were all *ali*'*i*...they were kind of high-ranked people." (Maly 1999:A-169).

Today numerous oral history interviewees reveal that they have knowledge of burials located at a number of pu`u dotting Maunakea's western and eastern slopes, including Ahumoa,

Kemole, Papalekoki, Mākanaka, Kihe, Kanakaleonui, Ka`ūpo, and Pu`uo`o (Maly 1999:A-22, -48, -75, -165, -250, -279, -351, -395, -397).

Some cultural practitioners explain practices that relate to ancient family burials atop the mountain. Alexander Kanani`alika Lancaster reveals that he and his family members went up to Maunakea "for ceremonial. They go up there bless the whole mountains for all our ancestors who's buried up there...the old folks always said, `Our family is up there'" (Maly 1999:240). As no documentation exists on traditional cultural practices relating to ancient Maunakea burials, it is unknown whether blessing ceremonies would be considered a traditional cultural practice or a contemporary cultural practice.

Other cultural practitioners reveal that they have participated in the practice of scattering the cremated remains of loved ones from atop Maunakea. It is noteworthy that cremation was not a common practice to traditional Hawaiian culture, and when it was done it was a punishment and meant to defile the dead person. Writing in the 1830s, native Hawaiian historian David Malo stated that "the punishment inflicted on those who violated the tabu of the chiefs was to be burned with fire until their bodies were reduced to ashes" and that cremation was practiced on "the body of anyone who had made himself an outlaw beyond the protection of the tabu" (Malo 1951:57, 20). Noted native Hawaiian historian and ethnologist Mary Kawena Pukui explains why cremation was a form of defilement: "if the bones were destroyed, the spirit would never be able to join its `*aumakua*."

There are several cultural practitioners who have taken cremated remains to Maunakea, including Toshi Imoto, Tita Elizabeth Ka`ūikeōlani Ruddle-Spielman, and Kealoha Pisciotta. Imoto explained that in 1954, he and six others ascended Maunakea's summit, where *paniolo* Eben Low's ashes were scattered from an *ahu*, which is described as an old survey marker. It is also noteworthy that at the time Low's ashes were scattered, a commemorative cement plaque was placed at Lake Wai'au in Low's honor (Maly 1999:25-26). Ruddle-Spielman, who happens to be the granddaughter of Eben Low, explained that in 1969, she and her family members scattered her parents' cremation ashes from the Maunakea summit (Maly 1999:273-274). Kealoha Pisciotta also revealed that she brought her aunties' ashes to Maunakea (Orr 2004:52). Finally, Theodore "Teddy" Bell says that he wants his ashes to be scattered from the mountain (Maly and Maly 2006:A-293).

Undoubtedly, the scattering of cremation ashes today is a contemporary cultural practice that has taken the place of traditional interment practices. But debate continues over whether this practice evolved from traditional practices and beliefs or whether it is a new practice based on modern customs and beliefs. Pualani Kanaka`ole Kanahele explains that while the scattering of cremation remains on Maunakea may be viewed by some as non-traditional, she counters that view, saying: "it may not be the *iwi* [bones] itself, but the ashes are the essence of what is left of the *iwi*. It doesn't matter, it's going back" (Maly 1999:A-377).

Contrary to that, in 1970, a woman identified solely as Kolokea C. testified before the Hawaiian Culture Committee of the Queen Liliuokalani Children's Center that when her brother died, she had intended to have his body cremated. However, she was told by her 73-year old great-great-grandaunt that "cremation was *puhi i ka iwi* [bone burning]" and that cremation was expressly prohibited by Kolokea's great-great-grandfather. The auntie recommended burial in the ground or at sea instead, as with a cremation "the body will be without peace." Ms. Kanahele explains that cremation is an evolutionary development of a contemporary practice from an earlier traditional practice, whereas Kolokea C. concluded

EXISTING CONDITIONS

that cremation was non-traditional, having learned from her family the traditional prohibitions on the practice.

3.8.7 WATER COLLECTION

Little documentation exists that Hawaiians sought to collect water or snow in ancient times, yet Lloyd Case says that "they went there because that mountain has the power to heal and it still does...I've heard of the old ones getting water from Wai'au to use for healing..." (Maly 1999:A-353). Presently, cultural practitioners engage in water and snow collection for ceremonial and/or medicinal purposes. Regarding the waters on the mountain, Anita Leilani Kamaka`ala Lancaster and Alexander Kanani`alika Lancaster explain that their family uses the "sacred water" of Wai'au for baptisms (Maly 1999:A-246). And Kealoha Pisciotta states that "it's for medicine...all of these waters" (Orr 2004:45). However, concern surrounding the purity of Lake Wai'au is also a factor influencing the contemporary practices of Lake Wai'au water collection and snow collection on Maunakea. Some cultural practitioners believe that effluent from the observatories enters the aquifer and has caused the green coloration of Lake Wai'au's water. Although scientific studies disprove the theory that effluent has in fact leached into the aquifer, Kealoha Pisciotta stated that "we are not really trusting to take the water for the medicine anymore" (Orr 2004:45). Pisciotta states that because she is unsure about the purity of the Wai'au waters, she gathers snow instead. In her words, "the snow along this ridge here and by the lake, is what I was told is the snow to collect. It's powerful snow..." (Orr 2004:51).

3.8.8 ADZE MANUFACTURING

The manufacture of stone adzes made from discarded preforms left by ancient Hawaiian adze makers or from unmodified pieces of raw material in the Maunakea adze quarry is a practice occurring today, about which relatively little is known, however. One reason is that the collection of material from the quarry, a large part of which is located in the NAR, is not a permitted activity under the NAR rules. The collection and use of material from the quarry thus tends to be clandestine.

Cultural practitioners also have different beliefs concerning the appropriateness of using material from the quarry for adze manufacture and whether this activity should be taking place at all. For instance, Lloyd Case expressed his disapproval for the contemporary practice of adze collection as follows:

"I think that whatever is there should stay there. Because not only would it be a resource that people can go and see, what the old Hawaiians did and how things were. But if you take everything off of that mountain, and people keep taking things, you have nothing to show for our past." (Maly 1999:A-352)

On the other hand, Hannah Springer believes that if it can be demonstrated that the quarried lack potential for archaeological analysis, adze quarrying could be permitted. She expresses that she does not know how access could or should be regulated, but expects that if it were stipulated that practice be done in a traditional manner, not many individuals would engage in quarrying. Springer states:

"Should there be fresh mining? I don't know if there's information that can still be extracted from the fragments that remain from past work there. If already there has been tremendous removal of material, how valid is the data that remains? What sort of picture would we get from analysis of it? I cannot answer that. If it has relatively low value maybe we would want people to continue to mine an already tapped source. Hundred and eighty degrees away from that, I can't imagine how many people would make the effort if they had to kālai [carve or cut] the pōhaku [stone]. So that might be self regulation, right there. To identify and designate an area where people could go. And again I don't know how you determine who's authentic to go up there." (Maly 1999:A-310)

Pualani Kanaka`ole Kanahele believes that adze quarrying should be permitted, but only if those quarrying can demonstrate a genealogical tradition of adze quarrying. She states:

I have two mana'o [opinion, thought] for that. One is, an old site should be approached...it depends on what you are taking it for. I can only say, 'Yes, take it if I see that you bring down the ko'i [adze] and you use it for something.' It has to be functional for you, and not just a show piece or something that you want to use commercially...So I am thinking that if you would go to an old place to mine the ko'i, then you need to show some kind of genealogy where your kūpuna also had that kind of function. So if your kūpuna were some kind of a kālai ki'i [carvers of images] or kālai wa'a [canoe makers] or had some kind of a function with the ko'i, if you have that...because then it would make us stronger to know that you still have that and that you still continue this in some form...So it's not like saying, 'Oh you cannot, first you have to show us your genealogy.' No. 'Show us what your genealogy is because that makes you stronger, that makes us stronger, that brings mana into the place.' That it is still be continued by the mo'opuna kuakāhi, kualua, kuakolu [the great; great great; and great great great grandchildren] of this kūpuna (Maly 1999:A-373, -374)

Modern-day adze collection and quarrying can be considered a traditional cultural practice that has been modified to include the use of contemporary methods and tools (e.g., steel rock hammers).

3.8.9 NAVIGATION AND ASTRONOMICAL OBSERVATION

Kepā Maly notes in his collection of archival documentation on traditional practices that no specific references to *kilo hōkū* (observing and discerning the nature of the stars) being practiced upon Maunakea are present (Maly and Maly 2005:95). Maly speculates it is likely that *kilo hōkū* was practiced upon the mountain, as the gods and deities associated with the mountain are also embodied in the heavens, but such accounts are absent from the historical literature. Libert Landgraf also says that he has "no personal knowledge of it," but he suspects "that it probably was a very good observation [point]" (Orr 2004:55). Lloyd Case says that he thinks a platform, which he believes to have been a "navigational *heiau*", was present on the Maunakea summit. He states that "before the observatories were there, they had one when all the stones were piled up, kind of similar to some of the heiau of Māhukona" (Maly 1999:A-349).

In contrast to Maly's statement that there is an absence of evidence of traditional Hawaiian astronomical observations, cultural practitioner Kealoha Pisciotta believes that "the lake [Wai'au] is like the navigation gourd," a concept which she learned from her auntie (Orr 2004:45). According to Pisciotta, her auntie also instructed her to go to the lake and when she did, Kealoha says "I could see clearly why she wanted to look into the lake. Because

when you look into the lake, the whole heavens are reflected in it and it's just like the gourd that they carry on the canoe with the water and the ane ane" (Orr 2004:45).

Pisciotta states that the mo`olelo passed down from her auntie describe solstice alignments with Maunakea, thus she believes that the solstices were marked from the Maunakea summit. Pisciotta emphasized that she does not doubt the validity of the mo`olelo, but that she is interested in understanding how the solstice alignments work. Thus, she has concerns that the view plane from Maunakea has been diminished and obstructed by leveling of pu'u and and the erection of observatory domes (Orr 2004:54-55). Pisciotta reveals the importance of the solstice alignments by stating that "if you do not measure the solstice and the equinox, you cannot keep track of the sacred time. And if you don't know where you're at, you don't know part of the $w\bar{a}$ or epic period you're in, so you don't know where you are in the prophesy either" (Orr 2004:58-59).

On a similar note, Tita Elizabeth Ka`ūikeōlani Ruddle-Spielman conveys the significance of the Maunakea view plane, but as a landscape viewed from the sea. She says:

It was so important when we used to go fishing with Uncle Francis, I used to go with him. From Keawaiki. When we started out, he'd say 'Now watch the pu'u on the mountain.' And we'd go out, and that was my job to watch the pu'u as we went along. And as soon as a cloud came down to that certain pu`u we'd turn around and go right home again, because he know that the ocean would change. It was anywhere that we went, whether we were going towards Kona or coming this side towards Kohala. He said 'You watch that pu'u and as soon as you see the clouds hug it, or heading towards it, let me know, because we are turning around and going home.' And he never failed...No, it was on the side, the slopes [not the pu`u near the summit, but on the slopes]. But he knew, and sure enough, by the time we got home, that wind would change, but we had gotten home safely...that is very important, this whole idea of line of sight, cultural landscape. So not only is it important close up on top, but as viewed from afar (Maly 1999:A-282).

3.8.10 HUNTING

There is no evidence that hunting in the summit region was a traditional cultural practice. Available information indicates that it was not until the late 19th century and throughout the 20th century, following the introduction of numerous non-native ungulate species (such as cattle, goats, and sheep), that hunting for subsistence and sport began on Maunakea. Following the Māhele, livestock was deemed the property of the king and the government, although private parties could apply for license to own and brand livestock (Maly and Maly 2005:270). Interestingly, government correspondence dating from 1850 to 1856 shows that illegal hunting activity by individuals was becoming problematic (Maly and Maly 2005:270-273).

In 1861, a legal dispute over hunting rights led to the decision that no hunting activities could take place on Maunakea, except for individuals who had acquired leasehold interests in the mountain lands or who gained special permission to hunt (Maly and Maly 2005:274-277). In the years that the forested slopes of Maunakea were controlled by cattle ranching operations, Jess Hannah contends that one benefit of being employed as a ranch hand lay in one's ability to practice subsistence hunting. He said, "If you go hunting that was the main benefit because guys could go hunt pig, sheep, and all that. You could always eat" (Maly and Maly 2006:A-428).

David Woodside, a former government naturalist, concurs and explains that it was only after World War II that public hunting on Maunakea lands was permitted. This managed-hunting policy was developed in part because non-native goats and sheep were adversely impacting the forests and in part because individuals interested in sport and subsistence hunting organized to gain the right to hunt (Maly and Maly 2006:A-323-326). Indeed, Lloyd Case explains the importance of subsistence hunting to many ranch families, "a lot of my brothers and the old timers like David Hogan Ka`ūwē, when they went out hunting, it was basically a hunt where each family took home so much of the meat so that everybody had meat: (Maly 1999:A-345).

Based on all available evidence subsistence hunting within the UH management area on Maunakea is a contemporary cultural practice that has evolved from non-Hawaiian traditions.

3.9 ARCHAEOLOGICAL RESOURCES

The number, variety, and significance of the historic properties located in the UH Management Area on Maunakea is unusual and perhaps unparalleled elsewhere in Hawai`i. To help protect these resources, much of the locational data which has been accumulated by specialists has been left out of this section, to discourage theft, vandalism, or inappropriate visitation. An overview of the number and types of archaeological and historic properties is presented below, together with a chronologically organized history of the archaeological investigations which have been conducted on the mountain over the years. The cultural significance of specific sites and of the mountain itself is addressed above in Section 3.8.

Prior to contact with Europeans, Hawaiians engaged in a number of activities in the summit region. Except for the activities at the adze quarry, those activities were generally small in scale, without long-lasting adverse effects, and resulted in a minimal impact to the mountain landscape.

After the initial contact with Europeans it is reported that visits by Native Hawaiian to the summit greatly decreased; few foreigners are documented as visiting the summit area during that time as well. In the later 19th century and early 20th century the number of visitors to the summit area increased due to the popularity of horseback excursions to the summit area. Native Hawaiians, kama`āina, and visitors are reported to have visited the summit in this way. Trails worn by the horses and visitors had a minimal impact on the mountain and apparently followed the two primary trails, the Maunakea – Humu`ula Trail and the Maunakea – `Umikoa Trail.

Access to the summit was made easier over the years with the paving of Saddle Road and the road to Hale Pōhaku following World War II. In 1964, the first road to the summit was cut, making the construction of the observatories possible and also providing a relatively easy means of access to the general public. The increased number of visitors increased the potential for disturbance to cultural, archaeological, and historic resources. The road also facilitated access by cultural practitioners and allowed Native Hawaiians and scientists easier access to identify, record, and propose measures to protect cultural resources and culturally important natural resources.

The number of visitors and workers and the fact they have largely been unaware of the cultural significance of Maunakea increased the potential for impact to cultural resources. For example, in the past some engaged in off-road driving in the summit area; this has largely been curtailed by road improvements and OMKM rangers. Others have unknowingly impacted archaeological resources or disrupted the ambiance necessary for Native Hawaiian religious observances.

Prior to 1982, few archaeological surveys were conducted, so it is not known whether development on the mountain damaged subsurface resources. There is no indication that any archaeological sites in the summit region were destroyed during the construction of the Mauna Kea Access Road or the early observatories. Since 1982 the number and thoroughness of archaeological surveys undertaken prior to the construction of new observatory facilities has increased. Surface sites found in the vicinity of development projects have been flagged and protected during construction; monitoring during construction to identify possible subsurface cultural deposits or human burials was not undertaken in most cases.

Some of the historic shrines have been altered in the recent past. Some have been defaced with modern writing and symbols, while portions of others have been repositioned. Consultations conducted during the development of the CMP indicate that some cultural practitioners believe they have the right to modify the historic shrines, while others disagree. The accumulation of offerings have reportedly become obtrusive and distracting to the point that they have an adverse effect on historic properties in some cases.

Traditional accounts suggest that some ancient trails were present in the summit region. In some instances in other areas of Hawai`i Island, Hawaiian trails have been preserved and are archaeological features. It is unknown if the current trails in the summit region follow the same route as the ancient trails. In general, over the years the trails have been improved to accommodate visitors to the region, including realignment of certain trails. In some cases, roads have also been built that intersect or replace short sections of trails. These activities may have impacted the ancient trails; alternatively the ancient trails followed different routes and have been impacted by natural erosive processes. In either case, there is no remaining physical evidence of ancient Hawaiian trails in the region.

3.9.1 OVERVIEW OF ARCHAEOLOGICAL RESEARCH IN THE UH MANAGEMENT AREA

Archaeological surveys have been conducted in all three of the UH Management Area subparts (i.e., the MKSR, Hale Pōhaku, and the Mauna Kea Access Road easement). An intensive survey of the MKSR was conducted between 2005 and 2009. The Mauna Kea Access Road inventory survey was completed in 2010 and the three historic stone buildings at Hale Pōhaku were recorded and assigned state site numbers in 2010. A brief overview of the archaeological investigations undertaken in each area follows.

3.9.1.1 Mauna Kea Science Reserve (MKSR)

Table 3.14 below summarizes the archaeological surveys that have occurred in the MKSR. The first systematic archaeological investigations in the MKSR were carried out in 1975-76 in the context of a National Science Foundation funded research project on the Mauna Kea Adze Quarry (McCoy 1977, 1990; Cleghorn 1982; Allen 1981; Williams 1989). The primary research objectives of the 1975-76 Mauna Kea Adze Quarry Project as originally

conceived were to: (i) develop a technological model of adze manufacture based on a characterization of techniques, stages, and activity pattern variability within and between sites in the quarry complex; (ii) provide new data on chronological changes in Hawaiian adze types, and (iii) determine the relationship of this particular quarry industry to other forms of economic specialization and the development of socio-political complexity (McCoy 1976, 1986:7).

			New Site	
Year	Project/Area	Survey Type	s	Reference
1975-76	Mauna Kea Adze Quarry	Reconnaissance and inventory	3	McCoy 1976, 1977; Cleghorn 1982
1981	Kitt Peak National Observatory	Reconnaissance	0	McCoy 1981
1982	IfA / 1,000 acres of the summit and north slope	Reconnaissance	21	McCoy 1982a and McEldowney 1982
1982	CSO	Reconnaissance	0	McCoy 1982b
1983	Maunakea Observatory Power Line	Reconnaissance	0	Kam and Ota 1983
1984	NSF Grant-in-Aid Survey	Reconnaissance	19	McCoy 1984
1987	Summit Road Improvement	Reconnaissance	0	Williams 1987; McCoy 1999
1988	VLBA Observatory / 115 acres for VLBA	Reconnaissance	2	Hammatt and Borthwick 1990
1990	Subaru Observatory / 5.1 acres on pu'u	Reconnaissance	0	Robins and Hammatt 1990
1990	Gemini Observatory / 2 acres on Pu'u Kea	Reconnaissance	0	Borthwick and Hammatt 1990
1991	Pu'u Mākanaka	Reconnaissance	1	McCoy 1999a
1995	SHPD site relocation and GPS recording	Reconnaissance	17	McCoy 1999a
1997	SHPD transect survey	Reconnaissance	31	McCoy 1999a
1999	SHPD survey of Pu'u Wēkiu	Reconnaissance	1	McCoy 1999a
2010	TMT / 36 acre Area E	Inventory	0	Hammatt 2010
2010	OMKM survey of the entire MKSR	Inventory	166	McCoy and Nees 2010
2013-	OMKM monitoring of historic resources in	Monitoring	0	ОМКМ
2017 Source:	MKSR McCoy and Nees 2010, OMKM.			
Source:	wice oy and mees 2010, Olvikivi.			

Table 3.12:	Summary of Archaeological	Surveys and Fieldwork in the MKSR
--------------------	---------------------------	-----------------------------------

As seen in Table 3.13, archaeological surveys undertaken between 1975 and 1999 identified a total of 95 sites (McCoy 1975, 1977, 1982a, 1982b, 1984, 1990, 1999a; Hammatt and Borthwick 1988, 1990) in an area encompassing some 3,711 acres, which represents roughly 33% of the 11,288 acre Science Reserve. With the exception of a survey undertaken as part of a research project on the Mauna Kea Adze Quarry Complex, all of these surveys were reconnaissance level studies, which by definition are limited in terms of coverage and completeness.

			Percent of
Site Type		Number	Total
Shrines		77	81.05
Isolated Adze Quarry-Workshop		1	1.05
Workshop		1	1.05
Adze Quarry Ritual Complex		1	1.05
Burials and Possible Burials		5	5.26
Stone Markers/Memorials		5	5.26
Unknown Function		5	5.26
	TOTAL	95	100%
Source: McCoy and Nees 2010.			

 Table 3.13:
 Historic Property Types Recorded in the MKSR between 1975-1999

Five of the 95 sites recorded between 1975 and 1999 are of unknown function. The other 90 sites include: (1) 77 shrines; (2) 1 isolated adze quarry-workshop; (3) 1 adze manufacturing workshops; (3) 1 positively identified burial site and 4 possible burial sites with an unknown number of interments at each site, and (4) 5 cairns that appear to be markers built either by surveyors or visitors to commemorate a visit.

Of the original 95 sites identified in the Science Reserve, 77 or 81% were classified as shrines. An additional 8 shrines are associated with adze manufacturing by-products, one each on Sites 11079, 16203, and 21211 and five on Site 16204. These four sites have been previously interpreted as a different kind of workshop, but the functions are not readily clear. The total number of shrines recorded in the MKSR through 1999 is thus 85.

An intensive archaeological inventory survey of the MKSR was undertaken between 2005 and 2009. The primary objective the inventory survey was to identify, record, and evaluate the significance of all of the historic properties in the Science Reserve, and to make recommendations regarding their preservation and continued protection. A total of 263 sites were identified in the survey, including the 95 previously recorded sites (documented between 1975 and 1999) and two traditional cultural properties (Kūkahau`ula and Pu`ulīlīnoe) that were given Statewide Inventory of Historic Places (SIHP) site designations by SHPD in 1999 (McCoy and Nees 2010).

The following summary information on site types is drawn from McCoy and Nees (2010). Shrines are the most common site type in the Science Reserve, but the relative number of sites has little meaning because of differential site complexity. The next most common site type is a complex of adze quarries/workshops found in the Pohakuloa Gulch area. This site complex is part of the larger Mauna Kea Adze Quarry Complex, which was placed on the National Register of Historic Places in 1962 as a National Historic Landmark. The Mauna Kea Adze Quarry Complex consists of: (1) the quarry proper, which is defined as the source areas of tool-quality basalt, and (2) diverse activity remains located outside of the quarry proper as just defined, but an integral part of the quarry industry because of the activities that took place. These include isolated adze manufacturing by-products (e.g., cores, flakes), hammerstones and unfinished adzes in various stages of completion; shrines with associated lithic scatters of uncertain function and/or offerings; a ritual complex and two possible burials with lithic artifacts that suggest the possibility of adze maker interments. Burials and possible burials are another fairly common site type, but they are localized to just a few places. The remainder of the historic property inventory is represented by small numbers of diverse site types, such as markers/memorials, temporary shelters, one and possibly two of the camps occupied by the 1926 USGS survey party, and an isolated horseshoe located along what is believed to have been the `Umi Koa Trail. The function of a few sites could not be determined.

The survey included test excavations at two sites and probes at several overhangs to determine the presence/absence of buried cultural deposits. A single radiocarbon date of AD 1420-1480 was obtained on a piece of wood charcoal from a thin cultural layer in a rockshelter located in the Pōhakuloa Gulch area. This is currently the only dated site in the Science Reserve other than some of the historic sites. Table 3.14 presents summary statistics on the number of historic property types in the Science Reserve, as documented by McCoy and Nees (2010).

EXISTING CONDITIONS

Functional Site Type	Number	Percent of Total
Traditional Cultural Properties	2	0.76
Shrines	141	53.61
Mauna Kea Adze Quarry Complex Sites	67	25.47
Burials and Possible Burials	29	11.03
Stone Markers/Memorials	15	5.70
Temporary Shelters	3	1.14
Historic Campsites	2	0.76
Historic Transportation Route	1	0.38
Unknown Function	3	1.14
TOTAL	263	99.99
Source: McCoy and Nees (2010)		

Table 3.14:Functional Site Types in the MKSR

3.9.1.2 Mid-Level Facility Parcel at Hale Pohaku

A number of archaeological investigations have been conducted at Hale Pōhaku (see Table 3.15), beginning with a one-day reconnaissance survey by the Bishop Museum in 1979 for the *Hale Pōhaku Mid-Level Complex Development Plan*. No sites were found at that time (McCoy 1979). Three more surveys were conducted by the Bishop Museum between July 1984 and June 1985 as part of the preparation of a supplemental EIS for a permit to build a new construction laborer camp. Two shrines and five lithic scatters comprised of adzemanufacturing by-products and octopus sinker manufacturing by-products were recorded in the surveys, which encompassed roughly 40 acres on the west and east sides of the Mauna Kea Access Road between 9,080 and 9,200 feet in elevation. The lithic scatters and shrines, one of which has octopus sinker manufacturing by-products on it that have been interpreted as offerings, were designated the Pu`ukalepeamoa Site, after the name of one of the large cinder cones at Hale Pōhaku (McCoy 1985). This cone, through which the Mauna Kea Access Road passes, is the source of the stone (primarily dunite and gabbro) used in the manufacture of the sinkers. The two shrines and some of the lithic scatters found in the 1984-85 work are located outside of the Mid-Level facility parcel.

The discovery of lithic artifact in the vicinity of the Hawai`i Electric Light substation led to a reconnaissance survey of the substation and surrounding area (Sinoto 1987) and a data recovery project in 1987 (McCoy 1991). The data recovery project involved a more intensive survey, including surface collections at 11 different lithic scatters and limited test excavations of two of the scatters (McCoy 1991). SHPD arbitrarily assigned SIHP numbers to two of the shrines and 12 lithic scatters found in the 1984-85 and 1987 projects (Cordy 1994).

Year	Project	Investigation	Reference
1979	Hale Põhaku Mid-Level Facilities Complex Development Plan	Reconnaissance Survey	McCoy 1979
1984-85	Supplemental EIS for Construction Laborer Camp	Reconnaissance Survey	МсСоу 1979
1986	HELCO Transmission Line and Substation	Reconnaissance Survey	Bonk 1986
1987	HELCO Transmission Line and Substation	Reconnaissance Survey	Sinoto 1987

 Table 3.15:
 Summary of Archaeological Investigations at Hale Pohaku

Year	Project	Investigation	Reference
1987	HELCO Transmission Line and Substation	Data Recovery	МсСоу 1991
1990	Japan National Large Telescope Dormitories	Reconnaissance Survey	Robins and Hammatt 1990
1993	Japan National Large Telescope Dormitories	Data Recovery	Hammatt and Shideler 2002
2005	Septic Tank Excavations	Monitoring	McCoy 2005
2009	Architectural Inventory of Rest Houses and Comfort Station	Architectural Inventory Survey	PCSI 2010
Source: U	niversity of Hawai'i 2009b.	·	·

A total of 2,364 artifacts and 129 faunal remains were collected in the data recovery project. In addition to the debris related to adze and octopus sinker manufacture some 20 special purpose bird cooking stones called $p\bar{o}haku$ `eho were found. Three radiocarbon dates from charcoal recovered in fire pits indicate that the site, which has been interpreted as a temporary camp occupied on the ascent to, and descent from, the Maunakea adze quarry, is of late pre-contact age (ca. AD 1600-1700).

Cultural Surveys Hawai`i, Inc. conducted another reconnaissance survey at Halepōhaku on August 9, 1990. The survey, which was done in conjunction with the proposed construction of dormitories for the Japan National Large Telescope (now called the Subaru Telescope), covered the entire Halepōhaku parcel. No new sites or features were found in the survey. Two of the lithic scatters located in the area of the proposed dormitories that had been recorded in the 1984-85 Bishop Museum survey were relocated, mapped in more detail, and recommended data recovery investigations prior to construction of the dormitories (Robins and Hammatt 1990). The data recovery work was conducted October 19-20, 1993 by Cultural Surveys Hawai`i, Inc. Two radiocarbon dates were obtained that support the idea of a late prehistoric camp site (Hammat and Shideler 2002).

In March 2005, archaeological monitoring was conducted at Halepōhaku during the excavation of four new septic tank pits (McCoy 2005). The monitoring report noted that while all of the known surface features in the currently leased area have undergone data recovery and no longer exist, there is possibility that buried cultural deposits might exist in some undisturbed areas (McCoy 2005).

There are also three historic buildings located at Halepōhaku: two stone cabins and one stone comfort station. The cabins were constructed by the Civilian Conservation Corps (CCC) in the 1930s, while the comfort station was built in 1950 by the Territory of Hawaii Division of Forestry. Architectural inventory surveys of the structures were completed in 2010 (PCSI 2010). In all, a total of six historic properties have been documented in the Halepōhaku area; three archaeological sites and three architectural properties.

3.9.1.3 <u>Maunakea Access Road</u>

In 1987 the Bishop Museum was contracted by the Facilities Planning and Development Office of UH to undertake an archaeological reconnaissance survey of the access road above Halepōhaku as part of the planning process for road improvements and new parking areas. The survey covered a 100-foot wide corridor on both sides of the road, from Halepōhaku to the location of an old, abandoned batch plant and stockpile area located below Pu`uhaukea in the NAR. A post-fieldwork letter report dated July 7, 1987 (Williams 1987) indicates that no new sites were found during this survey. New data on SIHP No. -16204 (see below), located

close to the road, was obtained during the project (McCoy 1999b). In 2009, PCSI conducted an inventory survey of the 400-yard wide management corridor along the roadway. That survey identified one previously recorded site (a lithic scatter associated with adze production) and three new sites, interpreted as possible burials (McCoy, Nees and Mintmier 2010).

3.9.2 HISTORIC PROPERTY TYPES

A total of 275 historic properties have been identified and recorded in the UH Management Area with the completion of the archaeological inventory surveys (McCoy and Nees 2010). The spatial distribution of the known sites has been withheld from this document in order to limit access and misappropriation of sites and artifacts.

Four categories of sites were recognized in the early surveys of the MKSR. They were shrines; adze manufacturing "workshops"; burials; and probable Survey Markers. The archaeological inventory survey (AIS) conducted by PCSI between 2005 and 2009 identified several additional site types (McCoy and Nees 2010, McCoy, Nees and Mintmier 2010) and the initiation of annual monitoring of historic properties (Nees and Gosser 2013). Each class of sites is briefly described below in terms of its defining characteristics. Functional inferences are based on formal attributes, locational context, and comparative data (ethnographic and archaeological) from Hawai`i and other areas of East Polynesia. One specific site that is known to exist from historic accounts and maps, but which has not been identified on the ground, is the `Umikoa Trail. While the trail is believed to date to the 19th century, there is archaeological evidence, including cairns and other isolated lithic scatters that indicate Hawaiian adze makers and perhaps other people were following a similar route to the alignment of the `Umikoa Trail in the pre-contact period.

While the majority of the sites consist of just a single feature, there are a fair number of multi-feature sites. These include a number of sites located outside the adze quarry but which contain adze manufacturing by-products (e.g., cores, flakes, hammerstones, and unfinished adzes in various stages of completion) and in some cases associated shrines and/or enclosures. How to classify and interpret such sites presents some problems, which are addressed more thoroughly in the AIS report (McCoy and Nees, 2010). The site types listed below in Table 3.16 represent just one possible way of classifying and presenting the data.

Site Type	Number	Percent of Total
Traditional Cultural Properties	2	0.7
Shrines	143	52
Burials and Possible Burials	34	12.4
Mauna Kea Adze Quarry Complex Sites	69	25.1
Stone Markers/Memorials	15	5.5
Temporary Shelters	3	1.1
Historic Campsites	2	0.7
Historic Transportation Route	1	0.4
Historic Buildings and Structures	3	1.1
Unknown Function	3	1.1
TOTAL	275	100.1
Source: McCoy and Nees (2010), McCoy Nees and Mintmier (2010) and Nees and Gosser (2013)		

 Table 3.16:
 Historic Property Types in the UH Management Area

EXISTING CONDITIONS

3.9.2.1 <u>Traditional Cultural Properties</u>

A Traditional Cultural Property (TCP) is a type of historic property that was formally defined for the first time in 1998 by Patricia Parker and Thomas King, in National Register Bulletin 38 *Guidelines for Evaluating and Documenting Traditional Cultural Properties*. TCPs were defined with Parker and King as follows:

A traditional cultural property, then, can be defined generally as one that is eligible for inclusion in the National Register because of its association with cultural practices or beliefs of a living community that (a) are rooted in the community's history, and (b) are important in maintaining the continuing cultural identity of the community (National Register Bulletin 38 1998:1)

King further elaborates in a recent book devoted to TCPs that he and Parker invented the term as a "way of saying places that count to ordinary people, are held dear by them, whatever significance they may have for professional scholars." (King 2003:1). Such a broad definition poses some obvious problems, especially in the case of large mountains, where some people regard the whole mountain as culturally significant while others of the same group may hold that only the summit or specific sites are culturally significant.

During the preparation of previous documents in 1999 and 2000, SHPD determined that three areas on Maunakea met the criteria for designation as TCPs because of their association with legendary figures and on-going cultural practices. Each of these three TCPs was given a state site number and all three are listed in the State Inventory of Historic Places. The TCPs are identified in Table 3.17.

SIHP no.	Traditional Cultural Place	Notes
50-10-23-21438	Kūkahau`ula	The summit, which is comprised of a series of overlapping cinder cones, including Pu`uwēkiu, Pu`ukea, Pu`uhau`oki and at least one other unnamed cone.
50-1-23-21439	Pu`ulīlīnoe	
50-1-23-21440	Pu`uWai'au	Located outside the UH Management Area, in the Mauna Kea Ice Age NAR.
Source: University	of Hawai'i 2009b.	

 Table 3.17:
 Traditional Cultural Places on Maunakea

Studies conducted for improvements to the Hawai'i Defense Access Road and Saddle Road (1996) included a TCP assessment for Maunakea written by Dr. Charles Langlas of the University of Hawaii at Hilo (Langlas et al. 1997). A letter written in March 1999 that accompanied the submittal of a supplement to the main study, prepared in 1998 which indicated that "the author intended to conclude that although the whole upper zone of Mauna Kea should be considered eligible as a traditional cultural property for the National Register of Historic Sites (as a historic district), he cannot recommend that the summit peak be considered eligible as a specific site, because he cannot make public the information he collected by Kupuna X" (Langlas 1999).

Tom King, in the declaration he submitted as part of the contested case hearing for the Keck Outrigger project (King 2003:6-7), stated his opinion that the landscape on the upper slopes of Maunakea meets the eligibility criteria for inclusion in the National Register as a TCP. While King did not set a boundary, there are individuals who believe that all of the lands above the 6,000 foot elevation should be recognized as a TCP (NASA 2005:xv).

3.9.2.2 <u>Shrines</u>

Shrines are by far the most common site-type in the UH Management Area (see Table 3.16). Approximately one-half (143 of the 275 historic properties identified as of 2013) are shrines. This number includes a couple of possible shrines, where some doubt exists about the presence of uprights because none were found in a standing position. As described below, shrines are also found in association with isolated lithic scatters comprised of adze manufacturing by-products transported from the adze quarry, so the total number of shrines in the MKSR is actually larger.

The quintessential characteristic of all remains identified as shrines is the presence of one or more upright stones. A number of shrines consist of just a single upright, while others are characterized by multiple uprights arranged in different patterns on a variety of different kinds of foundations. Kenneth Emory, who was the first one to describe the shrines on Maunakea and note their East Polynesian affinities, was of the opinion that the uprights represented or symbolized the gods. Emory made the following comments about the shrines he saw in the nearby adze quarry, during the brief reconnaissance of the main quarry area in 1937:

The adze makers, clinging to the ancient form of shrine at which to approach their patron gods, have preserved a most important link with their ancestral home. Each upright stone at a shrine probably stood for a separate god. The Hawaiian dictionary describes `eho as "a collection of stone gods" and this is the term which the Tuamotans, the neighbors of the Tahitians, used to designate the alignment of upright stones on the low and narrow platforms at their maraes, or sacred places (Emory 1938:22).

On current evidence there are at the minimum two functional classes of shrines: (*i*) occupational specialist shrines related to adze manufacture; and (*ii*) all other types, which on current evidence appear to be "non-occupational." Morphologically, there is nothing to distinguish between these two classes, each of which exhibits considerable variability in ground plan, number of uprights, etc. The Maunakea shrines are, in this regard, no different from Hawaiian shrines in general. According to Buck, "Shrines varied considerably in construction, and similar forms were distinguished merely by their function" (Buck 1957:528).

The sole factor which distinguishes the occupational shrines from all others are associated lithic scatters found either on the shrine itself or in close enough proximity to be considered part of a single site. The artifacts found on shrines are interpreted as offerings, while those some distance away are interpreted as some kind of specialized "workshop".

3.9.2.3 <u>Burials and Possible Burials</u>

Prior to the beginning of the archaeological inventory survey in 2005, the only positively identified human remains that were known to exist in the MKSR were located near the summit of Pu`umākanaka, although as noted previously, there are also references to human remains having been seen on Pu`ulīlīnoe in 1882. Jerome Kilmartin, a surveyor with the USGS, noted the presence of human remains on Pu`umākanaka in 1925. In a popular account of his experiences on the mountain, written many years later, Kilmartin noted that the name Pu`umākanaka means "Hill crowded with many people" and the grave must have been ancient (Kilmartin 1974:15).

A total of 34 burial and possible burial sites containing a total of 60 component features were identified during the archaeological inventory surveys of the MKSR and Mauna Kea Access Road Corridor (MKARC) (McCoy and Nees 2010; McCoy et al. 2010; Collins and McCoy 2014) and during annual monitoring being conducted by OMKM (Nees and Gosser 2013). For the sites classified as possible burials there are compelling reasons, such as the topographic location and morphological characteristics of the structures, to believe that these sites are indeed burials, but because human remains were not seen at the time they were recorded they are classified as possible burials. Because of the extreme sensitivity of these sites, the locations of known and possible burial sites are not provided.

A burial treatment plan (BTP), prepared in accordance with HAR 13-300-33, was reviewed and approved by the DLNR and the Hawai'i Island Burial Council (HIBC) (Collins and McCoy 2014). The BTP covers all 34 burial and possible burial sites, provides recommended short-term and long-term preservation measures, including some recommended by SHPD and recognized cultural descendants. While no lineal descendents of burials in the MKSR and MKARC have been identified to date, the HIBC, at its November 2013 meeting, voted to recognize 20 individuals as cultural descendants; notification letters were sent out to these individuals in December 2013.

3.9.2.4 Stone Tool Quarry and Workshop Complexes

Two stone tool quarry/workshop complexes have been found in the UH Management Area, one in the MKSR and one at Halepōhaku. The complex in the MKSR is part of the Maunakea adze quarry complex and consists of a large number of quarries, workshops, shrines, and at least two habitation rock shelters. As described above, the Pu'ukalepeamoa site at Halepõhaku is a multi-functional site complex, consisting of several temporary campsites where the manufacture of adzes and octopus lure sinkers took place. Two shrines, both related to sinker manufacture, are a part of this unusual site complex, which is the only one of its kind known at the present time.

3.9.2.5 Adze Quarry Ritual Complex

SIHP Site No. 50-10-23-16204, first recorded in 1975 during research on the Maunakea adze quarry (McCoy 1977, 1999b), is one of the most complex and significant sites within the MKSR. The site, which is located on a prominent whaleback ridge on the east side of the access road, between an approximate elevation of 12,250 and 12,330 feet, consists of 5 shrines, 26 open-air enclosures, and a diffuse scatter of adze manufacturing byproducts. McCoy (1999b) has interpreted the site, which is located outside of the quarry proper where there is no local source of stone-tool quality basalt, as the locus of initiation rites for apprentice adze makers.

3.9.2.6 Isolated Adze Manufacturing "Workshops"

There are currently 17 sites in the MKSR that have been tentatively interpreted as adze manufacturing "workshops" based on the presence of one or more of the following artifacts-flakes, cores, unfinished adzes, and hammerstones (see Table 3.16). These are "workshops" of a different kind than those found in the adze quarry. First, there is no naturally occurring source of raw material of the same quality as that found in the adze quarry in the environs of these sites. With one or two possible exceptions, there is little question that the artifacts in these sites were transported from the quarry, even though a geochemical analysis has not yet been conducted to determine this. Second, there appears to be a considerable amount of inter-site variability in the number and frequency of different artifact classes found on these sites, unlike the usual workshop.

In some cases there appears to be a disproportionate number of unfinished adzes compared to the number of flakes, thus pointing to the high probability that some of the adzes were flaked elsewhere and/or transported to these sites at a later stage of the manufacturing process. At other sites the predominant artifact type is flakes. These characteristics, combined with the small size of most of the artifact assemblages, indicate that these were no ordinary workshops. Indeed, the evidence for *in situ* manufacture, as opposed to a place where offerings were made, is in many instances ambiguous. If manufacture did take place it would appear to have been an essentially symbolic act.

Associated with several of these workshops are one or more shrine. Unfinished adzes, flakes and occasionally other manufacturing byproducts were found on or near the shrines at several points. These assemblages, like those found on many shrines in the quarry, are interpreted as offerings to the tutelary gods of adze making (Malo 1951; McCory 1990, 1999b). All of these sites are highly significant for the information they convey about the quarry as a social process.

3.9.2.7 Isolated Artifacts

A number of different kinds of isolated artifacts and objects were found in various localities. Isolated artifacts found in the survey include adze preforms, adze manufacturing waste flakes, hammerstones, and a horseshoe. The site and isolated find distinction is arbitrary. The decision to give a site number to the isolated artifacts in the MKSR is based on the definition of historic properties in both the National Historic Preservation Act (NHPA) and HAR Chapter 6E, even though the SIHP does not currently contain isolated artifacts.

All of the sites and isolated artifacts in the MKSR are contained within the proposed boundaries of the Maunakea Summit Region Historic District, which has been determined eligible for inclusion in the National Register of Historic Places (NRHP). The isolated artifacts found in the survey clearly fit the definition of a contributing property. They possess historic integrity and have yielded information that is contributing to a more detailed understanding of the adze manufacturing process on Maunakea. Their locations alone provide important data on the ascent and descent routes utilized by at least some of the adze markers whose homes would have been on the Hamakua Coast.

3.9.2.8 <u>Stone Markers/Memorials</u>

Nine sites are classified as either survey markers or markers left by unknown visitors. These include cairns, mounds, and less formal piles of rocks on top of a boulder. Morphologically, all are quite unlike those which have been interpreted as burials. Some of the more elaborate examples are cylindrical in shape and faced.

Some things that could possibly be interpreted as markers have been built in modern times. Jerome Kilmartin, who was in charge of topographic mapping of the Lake Wai'au quadrangle—later changed to the Maunakea Quadrangle—for the USGS, in 1925, mentions building an *ahu* to retard the wind (Kilmartin 1974:15).

It is possible that some of the simple stacked-stone constructions that have been interpreted as modern may be memorials of the kind described by Thomas Thrum on Haleakalā:

It was a recognized custom of Hawaiians to erect stone piles—pile is one meaning of the word ahu—as way marks, memorials to parties travelling or resting, division points of survey, and also guides to most accessible routes of travel. One such marks the safest of three ridges leading from the rim of the crater to the district of Nuu. That some ahu mark burial places is in accord with the present practice in certain districts of Maui and of Hawaii, and perhaps elsewhere. Most, if not all, of the ahus of three stones, one upon another, are tributes to the deity of the locality and are designed by travelers to assure their safety in their journey (Thrum 1921:259).

The number of markers could thus change with a closer analysis of the survey date.

3.9.2.9 **Temporary Enclosures**

Crude stone walls were found at various localities in the MKSR, usually in association with other features, such as lithic scatters. Three sites consist of nothing more than walls. Two, to a maximum of four, walls were found at these sites. Some are linear, while others are roughly C-shaped in plan view. They are interpreted as temporary shelters based on their morphology and environmental setting. There is no means of dating any of these sites, which are probably either late prehistoric or historic in age.

3.9.2.10 Historic/Modern Campsite

One of the camps, known as Campsite 3, occupied by the USGS survey team in 1926 was found in 2007 on the north slope of the mountain near Pu'umahoe. Another possible USGS campsite was found near Pu`umākanaka, just outside of the MKSR.

3.9.2.11 Unknown Function

There are three sites of uncertain or unknown function, including the only known site on the summit. Two of the sites are either cairns or piles of rocks that could be markers. One site, a terrace with a possible upright, may be an unfinished shrine.

3.9.3 THE MAUNAKEA SUMMIT REGION HISTORIC DISTRICT

As previously noted, in 1999, during the preparation of the Master Plan, SHPD proposed that the cultural landscape on the top of Maunakea be recognized as the Maunakea Summit Region Historic District. The historic district proposal was summarized in the CIA for the Master Plan (PHRI 1999:30-32) and discussed in more depth in the early planning process for the proposed Keck Outrigger project (Hibbard 1999; NASA 2005). The IfA, NASA, and other parties agreed that the proposed district, which on current thinking would include all of the MKSR, portions of the NAR, and additional areas at selected locations lower on the mountain, meets the eligibility criteria for inclusion on the NRHP. The district is listed in the SIHP as Site No. 50-10-23-26869.

All of the sites in the MKSR are contained within the proposed boundaries of the Maunakea Summit Region Historic District. They are called "contributing properties" in the National **Register:**

A contributing building, site, structure or object adds to the historic architectural qualities, historic associations, or archaeological values for which a property is significant because a) it was present during the period of significance, and possesses historic integrity reflecting its character at at that time or is capable of yielding important information about the period, or b) it independently meets the National Register criteria (National Register Bulleting 24:15).

SHPD has begun working on the nomination of the Maunakea Summit Region Historic District to the NRHP. The process will involve consulting with several agencies, including OMKM and DLNR-DOFAW, since the district includes within its boundaries a large portion of the Mauna Kea Ice Age NAR and state lands outside of both the MKSR and NAR. The historic district will include within its boundaries the three TCPs listed in the SIHP.

3.9.4 SITE SIGNIFICANCE EVALUATION

As noted in Section 3.9.2.7, evaluating the significance of sites or historic properties is a requirement for state projects under HRS Section 6E-8 and its implementing regulations, HAR Chapter §13-275-6, and Section 106 of the National Historic Preservation Act and its implementing regulations (36 Code of Federal Regulations (CFR) 800). The criteria used in evaluating site significance for state and federal projects are similar. The federal criteria of eligibility are set out in the National Park Services' National Register regulations at 36 CFR 60.4. There are four National Register criteria which are also used in Hawai`i:

- A. That they are associated with events that have made a significant contribution to the broad patterns of our history; or
- B. That are associated with the lives of persons significant in our past; or
- C. That embody the distinctive characteristics of a type, period, or method of construction, or that represent the work of a master, or possess high artistic values, or that represent a significant and distinguishable entity whose components may lack individual distinction; or
- D. That have yielded, or may be likely to yield, information important in prehistory or history.

One other criterion (E) has been added to the list in Hawai`i. Historic properties evaluated as significant under Criterion E:

Have an important value to the native Hawaiian people or another ethnic group with cultural practices once carried out, or still carried out, at the property or due to associations with traditional beliefs, events or oral accounts—these associations being important to the group's history and cultural identity (Chapter 13-275-6).

Historic properties that are significant under Criterion E include burials, shrines, heiau, and TCPs. Historic districts, which are comprised of a number of individual historic properties, may also be evaluated as significant under Criterion E if they include shrines, burials or other types of historic properties that are known to be associated with traditional beliefs, events or oral histories.

There are two basic ways in which historic districts and TCPs are recognized as significant under HAR. Under HAR Chapter 13-198, a process is established to determine historic properties significant by entering them into the Hawai`i Register of Historic Places (HRHP) and by nominating them to the NRHP. Historic districts are considered eligible for listing in the HRHP through the process outlined in HAR §13-198-2. The Hawai'i Historic Places Review Board determines which nominated properties meet the criteria for being entered in the Hawaii Register and for being forwarded to the National Register for consideration. It is important to note that the Hawai'i Register of Historic Places (HRHP) and the State Inventory of Historic Places (SIHP) are not synonymous.

The second way of establishing that historic districts and TCPs are significant is through the historic preservation review process set out in HAR §13-275 and §13-284. In both chapters, the significance of any historic property identified during the project review process must be evaluated by the agency or applicant. Once agreement is reached with SHPD on the significance of an identified historic property, the property is entered in the state's inventory, or SIHP, as a consensus determination [see HAR §§ 13-275-6(d)(3); 13-284-6(d)(4)]. This process recognizes districts as a type of significant historic property [HAR §§ 13-275-2; 13-275-6(b); 13-284-2; and 13-284-6(b)].

Site significance tends to be viewed as fixed and unchanging, but in reality it is both "dynamic and relative" (Moratto and Kelly 1978:2). Bowdler (1984:2) and others have noted how archaeological significance is anything but static. Charles McGimsey and Hester Davis emphasize the importance of having a frame of reference in making significance evaluations and why they are always relative.

The fact that archaeological sites and the information they contain are our only clues to much of human life in the past makes every site potentially significant. It is generally recognized, however, that defining site significance implies some frame of reference, problem orientation, geographic, temporal or other context, against which an archaeological phenomenon is to be evaluated. A site is therefore more or less significant relative to some criterion or criteria (McGimsey and Davis 1977:31).

With the recognition of the Maunakea Summit Region Historic District as eligible for the NRHP, there is now a single frame of reference that can be used in evaluating site significance for all historic properties on the top of Maunakea. As noted in the SHPD Plan, the site significance evaluation process differs for individual sites within and outside of the historic district. Sites located outside of the proposed boundaries of the historic district will be evaluated individually, in contrast to those located in the historic district, as explained below:

...Within the historic district, the significance of properties is not evaluated individually because the summit region as a whole is considered eligible for inclusion in the National Register. Instead, the required assessments consider how each newly or previously recorded property potentially affected by a project contributes to the significance of the historic district as a whole...Determining that a property is significant and eligible for the Hawaii or National Registers does not necessarily mean the property will be placed on the Register, only that it possesses attributes and associations which would allow it to be considered eligible. Significance evaluation should conform with SHPD administrative rules or the National Register criteria (National Register Bulletin 15) if the project is federally funded or if the historic properties are located within the historic district (SHPD 2000:17, 20). The Maunakea Summit Region Historic District is significant under all four National Register criteria and HAR §13-275-6, Criterion E:

- The district is significant under Criterion A because of the presence of the Maunakea adze quarry complex (a National Historic Landmark), which was used over a period of 500 years or more and the hundreds of shrines in and outside of the quarry. Both the quarry and the shrines are associated with a broad pattern of events in Hawaiian prehistory.
- The district is significant under Criterion B because of the association with several gods and goddesses who may have been deified ancestors. These include Kūkuhau`ula, Lilinoe and Wai'au which are recognized as TCPs.
- The sites in the adze quarry and many of the shrines embody distinctive characteristics of traditional Hawaiian stone tool manufacture by craft specialists and a distinctive type of shrine construction found only in a few other places in the Hawaiian Islands. These make the district significant under Criterion C.
- Studies of the Maunakea adze quarry complex and the AIS of the MKSR have already made significant contributions to our understanding of Hawaiian prehistory and history, and hold the potential to make even more contributions. The district is thus significant under Criterion D.
- Finally, under Criterion E, the district is significant because of the presence of numerous burials, three TCPs, and the hundreds of shrines which have been interpreted as evidence of a previously unknown land use practice in the form of pilgrimages to the summit of Maunakea to worship the gods and goddesses.

3.9.5 FIND SPOTS

Other resources in the MKSR include a large number of remains that at present cannot be classified as sites as normally defined in state and federal law but which nevertheless need to be considered in developing appropriate management strategies and evaluating the impacts of the proposed action. As noted above in the summary of previous archaeological work in the MKSR, in 1997 SHPD instituted a process of recording what were initially referred to as "locations" but are now being termed "find spots" that are either obviously modern-era features (e.g., campsites with tin cans or glass associated with them) or features that cannot be classified with any degree of confidence as historic sites because of their uncertain age or function (e.g., a pile of stones atop a boulder).³⁹ A total of 21 "find spots" were recorded in 1997, and more have been identified since. The total combined number of find spots identified in archaeological surveys of the MKSR to date is now 336.

³⁹ Prior to the 1997 survey, the term "find spots" had been used to refer to isolated artifacts (McCoy 1984a), which are not modern-era features. The current convention on Maunakea is that "find spots" are modern-era features.

3.10 TRANSPORTATION FACILITIES

3.10.1 ROADS

3.10.1.1 Daniel K. Inouye Highway (Saddle Road)

Access to Halepōhaku and the MKSR is via the Mauna Kea Access Road, which is accessed from Daniel K. Inouye Highway (State Route 200). Daniel K. Inouye Highway is commonly referred to as "Saddle Road" because it crosses the island from Hilo over the saddle between Maunakea and Maunaloa to Māmalahoa Highway, Route 190, near Waikoloa. Saddle Road reaches an elevation of 6,632 feet at its highest; it is approximately 6,585 feet above sea level at its junction with the Mauna Kea Access Road.

As shown in Figure 3-19, at its intersection with the Mauna Kea Access Road, Daniel K. Inouye Highway has one through lane in each direction and turn deceleration/storage lands allowing vehicles to move between the highway and the Mauna Kea Access Road to the north and the Pu`uhuluhulu parking area to the south.

5	•	0	·
			and the second
	The second		
			a state
			Start
			ALC: NOT
	the second		
	and the		
		in a	
			Same Same
			a la com
			100
			Star Weller
			The state of the
			5 24 0
i und all the			
		1 20 6	
1 - 1 - 1	HUADAN IN TA		
			20 - 2 / () - A
	TITT		
		111	1111
	at and the second	BRING STA	in the second
	5-0-0		and the second
			and the second second
			A AT BURN
			the second second
and the second	in. An S		
		Q. 102	
			Stores States
	75	07	
	3	100	No.
	10.0	Charles .	
	COLUMN STATE	A14-14-0	

Figure 3-19: Intersection of Mauna Kea Access Road with Daniel K. Inouye Highway

Source: Google Earth (2014)

3.10.1.2 Mauna Kea Access Road

The Mauna Kea Access Road is 16.3 miles long, has two lanes, guard rails in places, limited shoulders, and slopes up to 20 percent. Halepōhaku is approximately 6 miles up Maunakea Access Road from Daniel K. Inouye Highway. The 4.6-mile-long segment just past Halepōhaku is unpaved (see Table 3.18) and in an easement that varies in width from roughly 120 to 180 feet. The road is paved again within the MKSR above 11,775 feet. A portion of the summit loop is unpaved between the Keck Observatory and the SMA. A 4-wheel-drive vehicle is strongly recommended for trips beyond Halepōhaku on Mauna Kea Access Road.

Table 3.18: Mauna Kea Access Road Length and Area

Road Section	Paved	Unpaved	
Roun Scotton	2 07 00	Chiparoa	

	Length (miles)	Road Surface Area (acres)	Length (miles)	Road Surface Area (acres)
DKIH to Halepohaku	6.3	34	—	—
Halepohaku to the Summit Loop	3.7	20	4.6	25
Summit Loop	2.0	10	0.5	5
Total	12.0	64	5.1	30
Source: University of Hawai'i 2009c	c, Table 3-2, and PSI.			

The existing observatories have mostly short paved or unpaved driveways off the main road. The unpaved SMA service roadways are the most extensive roads other than the main Mauna Kea Access Road. One branch of the SMA road extends northward toward the site selected for the TMT.

3.10.1.3 Existing Vehicle Traffic and Parking

3.10.1.3.1 Daniel K. Inouye Highway

In 2016, the daily traffic on Daniel K. Inouye Highway ranged from roughly 4,200 to 5,000 vehicles on the days counts were made. This has been projected to grow to 6,500 by 2034 (HDOT 2012). The State of Hawai`i has completed extensive improvements to most of the route to accommodate the projected traffic volumes. The configuration of the existing Daniel K. Inouye Highway/Mauna Kea Access Road intersection is a product of this improvement program.

3.10.1.3.2 Mauna Kea Access Road: Halepōhaku to Summit

The creation of Mauna Kea Access Road that provided for the relative ease of accessing the summit and the addition of Daniel K. Inouye Highway, has led to increased traffic on the mountain. Traffic associated with recreation and tourism has increased over the past several decades; this has included an increase in the number of organized commercial and educational tours. More than 100,000 people have visited the mountain per year over the past few years. In 2017, it is estimated that there were roughly 57,000 visitations to the summit region in vehicles, including roughly 5,800 permitted commercial tour vehicles and 9,600 observatory vehicles. This represents about 150 vehicular round-trips per typical day, with certain days (i.e., holidays when snow is present) having over 1,000 trips. The existing roads have sufficient capacity to handle the typical level of traffic.

Vehicle and visitor traffic to the summit can be particularly high on snow days, especially when they fall on weekends. Many people, especially local residents, visit the mountain only when there is snow. Between December 22 and 27th (six days) in 2017 when snow was present, there was on average 650 trips per day. Presently, during periods of heavy snow, rangers keep the road closed at Halepōhaku until they receive confirmation that conditions are safe for visitors to precede up the mountain. Even though UH could restrict traffic on the Maunakea Access Road, the road is not closed or limited to daylight hours.

There are three visitor parking areas along the Maunakea Access Road above Halepōhaku. Parking Area 1 is located just after the paved road begins; Parking Area 2 is near the trailhead to Lake Wai'au; and Parking Area 3 is just past the junction of the access road and the summit loop, and is also known as the Batch Plant Staging Area.

These areas are shown on the map included in the safety brochure available to workers and visitors, but are not identified by signage on-site. At the summit, many visitors park near the

UH 2.2-meter observatory if they plan to hike the summit trail. During the winter, before roads are fully cleared of snow and when there are large numbers of private vehicles in the summit area, parking becomes congested and visitors park their vehicles along the road wherever there is space. Commercial tour vehicles usually park in the area around the UH 2.2-meter observatory, Hōkū Ke'a, and Gemini observatory during the sunset viewing times. Observatory vehicles park in designated areas near their buildings. Parking Areas 1 and 2 are paved, but most other parking areas are graded but unpaved.

3.10.1.3.3 <u>Mauna Kea Access Road: Daniel K. Inouye Highway to Halepōhaku</u>

The NRMP states that there are no data available for the number of vehicles making the trip from Daniel K. Inouye Highway to Halepōhaku via the Mauna Kea Access Road. It speculates that it is likely to be more than double the number proceeding beyond Halepōhaku to the summit, as this accounts for the people that work at Halepōhaku and visitors that go the VIS but do not proceed to the summit, but no actual counts are provided to support this.

There are three main parking areas at Halepōhaku: (i) the cafeteria parking lot, (ii) the dormitory parking lot, and (iii) the VIS parking lot. There are other unpaved areas used for parking.

3.10.1.4 Mauna Kea Access Road Maintenance

The portion of the Mauna Kea Access Road above Halepōhaku is maintained by MKSS, which provides infrastructure support and other services for the observatories, IfA, and OMKM. Although there is no official road maintenance plan, the unpaved portion of the road is graded approximately two times a week by MKSS to keep it drivable, and when necessary, cinder pieces fallen from the roadside are collected and used to fill in ruts. In the spring of 2008 and winter of 2012, MKSS brought in basalt gravel from a quarry at Pōhakuloa to use as a substitute for the cinder on the most severely washboarded areas.⁴⁰ This was the first time outside gravel has been used to cover the road surface (Koehler 2008) and this practice continues periodically. Other maintenance of the lower Mauna Kea Access Road that is either in progress or planned includes cleaning rocks and cinder from culverts, repairing retaining walls, and repairing erosion damage. In addition, soil additives designed to control dust (Durasoil and EK-35) were tested and found to reduce dust, but they did not enable MKSS to decrease the frequency of grading, and MKSS discontinued their use in 2012.

3.10.2 HARBORS

The State of Hawai'i Department of Transportation operates two deep-draft commercial harbors on Hawai'i Island. Hilo Harbor is situated on its northeast coast and Kawaihae Harbor located to the northwest coast. Nearly all the consumable goods, durables, building materials, and fuel used on the island arrive via one of these two facilities; most of it is transshipped there after first being offloaded at Honolulu Harbor on O'ahu. In 2008, cargo volume to Hawai'i Island reached 2.782 million tons and there were 1,674 vessel arrivals.

⁴⁰ As recommended by the MKMB Environment Committee, the material was inspected for cleanliness and ants (MKMB Environment Committee 2007; Koehler 2008).

3.10.2.1 Hilo Harbor

According to the *Hawai`i Island Commercial Harbors 2035 Master Plan Update* (HDOT 2011), Hilo Harbor has four existing piers.

- Pier 1 is 1,265 feet long, has a yard area of 13.4 acres, and shed area of 81,635 square feet; it is shared by cargo and cruise operators. Matson Navigation Company (Matson) services container barges at Pier 1 using top-pick and forklifts to move containers on and off of barges as needed; it also has a crane barge that typically arrives weekly from Honolulu. Pasha Hawai`i Transport Lines (Pasha) operates RO/RO movements at Pier 1. Pier 1 can accommodate cruise ships measuring up to 965 feet long, and the back side of Pier 1 where Radio Bay is located contains a number of berths for transient and other smaller vessels.
- Pier 2 is 703 feet long, has only 2 acres of yard space, and shed area of 37,884 square feet. It is used by cement barges and has a roll-on/roll-off (RO/RO) interisland barge facility.
- Pier 3 is 763 feet long, has 7.3 acres of yard space and no shed; it is used primarily by fuel barges.
- Pier 4 is a 602 foot long cargo terminal that was completed in December 2017.

Combined cargo handling and storage area at Hilo Harbor exceeds 14 acres.

3.10.2.2 Kawaihae Harbor

Kawaihae Harbor is located on the northwest coast of Hawai'i Island. Its basin measures 1,450 by 1,500 feet and has a depth of 35 feet. The entrance channel is 3,270 feet long and 500 feet wide. A 2,650 foot breakwater protects the harbor. Road access from the harbor to the remainder of the island is via Akoni Pule Highway (to the north), Kawaihae Road (to the east, and Queen Ka'ahumanu Highway to the south. It is located 28 miles north of Kona International Airport at Keahole.

Kawaihae Harbor has two piers.

- Pier 1 has 412 feet of berthing space, 4.6 acres of yard space and 8,300 square feet of shed space. It is used primarily by Hawaiian Cement, which unloads bulk cement from barges to a nearby storage facility using pneumatic pipelines. The north shed at Pier 1 is leased by Liquid Robotics for marine research. The south shed was vacant in 2010. Cattle transfer operations occur at Pier 1.
- Pier 2, which was improved in 2015, has 1,150 feet of berthing space and 30.6 acres for storage and handling. Pier 2 is mostly used by interisland cargo and fuel barges. It is presently shared between Young Brothers and Matson, each of which presently typically send two barges a week to Kawaihae Harbor. Top-pick forklifts are used to load and unload containers from barges. One of the Matson barges, Mauna Loa, has its own ship-board equipment to load/unload containers.

In addition to these two piers, the US Army owns and operates a landing ramp at the coral stockpile area, which allows them to conduct military operations and transfer goods including troops, vehicles, and explosives. It is used by the 45th Army Corps Support Group (Forward) to off-load Logistics Support Vehicles (LSV) to be taken to Pōhakuloa Training

Area (PTA). The off-loading generally occurs by dropping down a ramp from the shipping vessel, but at times they also make use of the state piers for this purpose. Kawaihae Harbor does not presently handle passenger traffic.

3.10.3 AIRPORTS

Two major airports serve the Island of Hawai'i. Both are owned and operated by the State of Hawai'i Department of Transportation. They are Hilo International Airport, which is situated on the eastern side of the town of Hilo, and Keāhole International Airport, which is situated approximately ten miles south of the town of Kailua Kona.

3.10.3.1 <u>Hilo International Airport</u>

The passenger terminal complex, including commuter facilities, is at the southern edge of Hilo International Airport (ITO) and is served by an access roadway from Hawai`i Belt Road at Kekūanaōʻa Avenue. The Airport has two runways.

- Runway 8/26 is 9,800 feet long and 150-feet wide and is used for nearly all air carrier operations. It is capable of accommodating overseas passenger service by aircraft as large as the Boeing 747 and is used occasionally by the Lockheed C-5 Galaxy, a military transport.
- Runway 3/21 is 5,600 feet long and 150-feet wide and is used for general aviation operations including take-off and landing of smaller commuter airplanes.

In 2016, there were 79,562 aircraft operations at the airport and approximately 1.33 million passengers passed through the facility. The main passenger terminal consists of three interconnected buildings totaling approximately 220,000 square feet. The apron fronting the passenger terminal has ten aircraft parking positions, but only eight of the positions are usable; two are used to provide eleven helicopter parking positions and there are seven passenger loading bridges.

Over 21,000 tons of air cargo transited it as well in 2016, and this passed through the former passenger terminal, located on the western edge of Runway 3/21. The Northwest Apron, which serves this area of the airport, provides parking for transient military aircraft and is the site of some general aviation facilities. Other general aviation facilities are located to the south, near the Civil Air Patrol area. The commuter terminal is located in a small, standalone building a short distance to the west of the main passenger terminal.

3.10.3.2 Kona International Airport at Keahole

Kona International Airport at Keahole (KOA) occupies 3,450 acres of land about ten miles northwest of Kailua-Kona. The airport accommodates domestic overseas, international, interisland, commuter/air taxi, and general aviation activities. Covering approximately 2,700 acres of land, the airport's single runway (17/35) is 11,000 feet long and 150 feet wide runway. It is capable of handling the largest aircraft now operating with no takeoff or landing weight restrictions. Buildings along the eastern (mauka) side of the airfield include an open-air terminal complex for arriving and departing passengers, air cargo and mail, airport support and general aviation operations. An additional complex of facilities, used primarily by rental car agencies for returns, general maintenance and storage is located along the airport access roadway, midway between the passenger terminals and the main highway.

During 2016, there were just over 135,000 aircraft operations at the airport. KOA saw more than double the number of passengers (over 3 million) than ITO in 2016; but handled slightly less cargo at 20,600 tons.

3.11 EXISTING INFRASTRUCTURE

Underground power and communication lines supply Halepōhaku and summit facilities. The construction of power lines began in 1985, and once the lines reached Halepōhaku additional work was performed to provide the summit with power through an underground distribution system. This work was completed in 1988, and in 1995 an upgrade to the system added an underground distribution loop at the summit and provided service to the SMA observatory.

The communications system was installed together with the power system in 1985. Fiber optic cables were added in the 1990s, and the existing system allows for real-time communication between the summit facilities and on- and off-island headquarters offices, as well as an internet connection.

3.11.1 ELECTRICITY AND COMMUNICATION

3.11.1.1 Electrical Power Supply to Halepohaku and MKSR

<u>Electrical Power Generation</u>. The electrical power that supplies the facilities at Halepōhaku and the MKSR comes from the HELCO islandwide grid and from photovoltaic panels on the Halepōhaku facilities and Gemini observatory.⁴¹ The electricity on HELCO's grid is generated by a wide, and ever-changing array of generating facilities, an increasing proportion of which (over 40 percent in 2016, see Table 3.19) are powered by renewable sources of energy (wind, hydropower, geothermal, photovoltaic, etc.).

Percent of Total					
Energy					
59.50%					
0					
0					
0					
22.70%					
4.72%					
0.36%					
0					
12.72%					
100%					
40.50%					
Note: Based on the amount of electricity generated by the Company					
ndent power producers.					
Source: http://www.hawaiianelectric.com/heco/Clean-Energy/Latest- Clean-Energy-News/About-Our-Fuel-Mix					

Table 3.19:	Hawai`i Electric Light Fuel Mix: 2016 Calendar Year*	
--------------------	--	--

In addition to these existing renewable energy sources, Hawai`i Electric Light is continuing to substitute energy from renewable sources for fossil-fuel-fired energy wherever possible.

⁴¹ At Halepōhaku, the PV system provides roughly half of the power needed to operate the Halepōhaku facilities.

Its forecasts of energy requirements as presented in the Hawaiian Electric Power Supply Improvement Plan filed with the PUC on December 23, 2016, are shown in Figure 3-20.

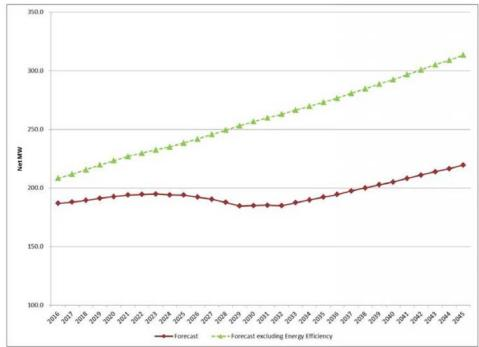


Figure 3-20: Hawai'i Electric Light Peak Demand Forecast (Generation Level)

<u>Electrical Power Delivery (Transmission and Distribution)</u>. Hawai`i Electric Light transmits electrical power from these generating sources through a 69 kilovolt (kV) overhead transmission line that feeds the Halepōhaku substation, which is located across Mauna Kea Access Road from Halepōhaku, in the saddle between Pu`ukalepeamoa and Kilohana. The substation consists of two 3,000 kilovolt-ampere (kVA) transformers, with a total capacity of 6,000 kVA (or 5,400 kilowatts (kW) assuming a system power factor of 0.9). An underground 12.47 kV dual loop feed system from the substation services the observatory facilities. The existing peak demand load documented by Hawai`i Electric Light at the substation, including all the observatories and the Halepōhaku facilities, is 2,230 kW, which is less than half the rated capacity of the substation.

The underground conductors from Halepōhaku to the summit region are planned to be upgraded as part of the TMT project (the existing conduit will be used). Electrical service will be extended from the existing dual loop feed system near the SMA to the TMT site as part of that project as well.

In addition to this centralized supply source, certain observatories also have emergency diesel generators that, generally, are used to safely close down the facility in the event of a power outage on the Hawai'i Electric Light power distribution system; battery backup systems are also used to provide uninterrupted service if there are short power outages.

3.11.1.2 Communications to Halepōhaku and MKSR

The first underground communications system was installed on the mountain at the same time the underground power distribution grid was installed. In the mid-1990s, the

Source: Hawaiian Electric Power Supply Improvement Plan dated December 2016, Figure J-29,

installation of underground fiber optic lines provided high speed communications capability to the observatories using a Hawaiian Telcom fiber cable. The fiber optic communications system services the same facilities as the power distribution system, and allows for data flow between the summit and off-mountain base facilities, thereby supporting remote observing. The system is installed along the same right-of-way as the electrical power cables discussed above. The system has more than sufficient capacity to accommodate voice and data transmission needs from the existing facilities both now and into the future.

3.11.2 SOLID WASTE GENERATION, COLLECTION, AND DISPOSAL

3.11.2.1 Solid Waste Generation and Storage

Solid waste is generated and collected at summit observatories and Halepōhaku facilities.42 Solid waste and trash at the existing observatories is primarily generated from three sources: (i) ongoing observatory operational and maintenance activities, (ii) visitors, and (iii) construction activity. The summit area is maintained and kept free of trash, debris, and other wastes through regular maintenance and the proper removal and disposal of all solid waste from the mountain. All trash containers are required to be covered and secured to prevent providing a food source for invasive fauna and to reduce the possibility of escaping debris, which can occur during periods of high winds that occur frequently. The observatories are responsible for removing their trash from the summit. Trash from Halepōhaku and the dormitories is taken off the mountain daily by the MKSS housekeeping staff and brought to the main Hilo office where it is removed by sub-contractors daily.

The solid waste generated by each of the existing 11 observatories and one radio telescope was estimated to range from about 30 gallons to about 800 gallons per week. Each facility puts its trash in standard containers for transport and disposal off the mountain. Recent estimates are that approximately 3,235 gallons of solid waste per week are removed from the MKSR and Halepōhaku facilities for disposal at an off-site landfill (see Table 3.20). Additional material is generated over short periods during construction activities.

Facility	Trash Produced per week
UH (0.6-m) (24-in) and 2.2-m (88-in))	Roughly 70 gallons
CFHT	Roughly 400 gallons
NASA IRTF	Roughly 50 gallons
UKIRT and JCMT	About 30 gallons for both facilities
CSO	None (not in operation)
VLBA	Roughly 30 gallons
W.M. Keck	Roughly 800 gallons
Gemini North	Roughly 150 gallons
Subaru Telescope	Roughly 100 gallons
SMA	Roughly 30 gallons
Halepohaku Mid-Elevation Support Facilities	Roughly 1,575 gallons
Source: MKSS.	

Table 3 20.	Solid Waste Generated by	Existing MKSR Eacilities
1 able 5.20:	Solid waste Generated by	EXISTING WINSK Facilities

Solid waste at Halepōhaku primarily consists of food, paper products, and other packaging materials generated by the cooking and housekeeping staff as a result of the activities of

⁴² Solid waste, as defined under Section 1004(27) of the Resource Conservation and Recovery Act (RCRA), refers to any discarded solid, semisolid, liquid, or contained gaseous materials.

Halepōhaku guests and visitors to the VIS; it is also generated by construction and maintenance activities. On average, less than 8 cubic yards (1,575 gallons) of solid waste are produced weekly. All trash containers are required to be covered and secured to prevent providing a food source for invasive fauna and to reduce the possibility of escaping debris. Trash from Halepōhaku is taken off the mountain daily by the MKSS housekeeping staff and brought to the main Hilo office, where it is removed by the subcontractors, who transport it to the nearest sanitary landfill for disposal.

Human activities, including astronomy, tourism, and recreation, generate trash and other solid waste that has been collected in containers, removed regularly, and disposed of at authorized landfills. In the past, researchers reported occurrences of a considerable amount of trash left around the mountain and in response, MKSS began collecting the trash, including that left by visitors to the summit, and it is now rarely seen within the MKSR.

<u>Hazardous Materials: Summit Area</u>. Limited quantities of hazardous materials are used at the summit observatories for a variety of maintenance and cleaning operations, and these are handled separately from all other solid waste. Each observatory has a written procedure for safely, handling, and disposing of hazardous materials and emergency procedures for attending to spills. Table 3.21 identifies the hazardous materials used and stored within UH Management Areas, as well as the quantities of those materials normally stored or used. To date, there have been no mercury spills in the outside environment at the Maunakea summit. Also, since the 2000 Master Plan's new rules were put in place there have been no spills inside any of the existing observatories.

Certain observatories also have fuel tanks for emergency generator diesel fuel which is stored on site. The size of the tanks varies with the size of the facility and associated generator. Potential secondary sources of contamination from generator equipment include waste oil and coolant (e.g., ethylene glycol, etc.). In the past, there have been instances in which cinder was contaminated and then excavated to contain the potential effects of the spill.

All telescope mirror washing activities are done in accordance with the current wastewater management protocols. The waste is contained and transported off the mountain for treatment and disposal. The mirror washing activities do not generate hazardous waste.

		Paint and Related		
Facility	Hydraulic Fluid	Solvents	Oil and Lubricant	Mercury
UH (0.6 m and 2.2 m)	400 gal in use, 150 gal in storage; replaced every 5 years	About 38 10 gal on site, mostly spray cans; several used per month as needed	Lube, 20 to 30 gal	Primary mirror support for 2.2-m only, 30 lbs in use, 20 in storage
Halepōhaku	Normally has less than 55 gal on hand; recycle 200 gal yearly	Solvent, 50 gal mostly in parts washer; recycled	Oil, less than 50 gal in storage; less than 200 gal of used oil is generated yearly	No mercury used
SMA	100 gal in use, 40 gal in storage	Paint and primer 12 gal in use and storage; mineral spirits 2 gal in use and storage	Engine oil, 9 gal in use, 10 gal in storage; lubricant 10 lbs in use, 10 lbs in storage	No mercury used
Subaru	690 gal reservoir, 55 gal in storage	None on site.	Lubricant for periodic service of backup generator, none stored onsite	No mercury used

 Table 3.21:
 Hazardous Materials Used and Stored at Observatories and Halepöhaku

		Paint and Related		
Facility	Hydraulic Fluid	Solvents	Oil and Lubricant	Mercury
Gemini North	400 gal (1,500 l) in use; replaced as needed every several years	About 20 gal in storage; thinner, several quarts in storage; used maybe once per week	Grease, about 50 lbs; oils about 100 gal in storage	No mercury used, other than a few thermometers
W.M. Keck	1,200 gal (4,500 l) in use, (208 l) in storage	Various amounts on site; used as needed	Oil, 1,000 gal in use, 100 gal in storage	1.4-m secondary mirror support; 13 lbs in use, 17 lbs in storage
VLBA	28 gal (106 l) in use, 20 gal (76 l) in storage; replaced yearly	Acrylic roof coating 5 gal (19 I), spot repairs, once per year.	Gear lube 5 gal (19 l) grease, 15 gal (57 l), and motor oil 2 gal (7.6 l)	No mercury used
JCMT	Less than 30 gal (114 l) in use in both UKIRT and JCMT; less than 5 gal (19 l) in storage	Less than 5 gal (19 l) onsite	Between UKIRT and JCMT, about 20 gal (76 I) stored on site	No mercury used
CSO	Not in use	Not in use	Not in use	No mercury used
UKIRT	Less than 30 gal (114 l) in use in both UKIRT and JCMT; less than 5 gal (19 l) in storage	Less than 5 gal (19 l) onsite	Between UKIRT and JCMT, about 20 gal (76 I) stored on site	No mercury used
IRTF	90 gal (340 l) in use, 5 gal (19 l) in storage; replaced as needed	50 gal (189 l) on site; used on monthly, basis depending on job requirements	30 gal (114 l) stored on site.	About 112 lbs (51 kg) in support tube for primary mirror, none held in reserve
CFHT Source: Unive	300 gal (1,135 l) in use, 600 gal (2,100 l) in storage; systems replenished once in past 10 years rsity of Hawai'i and Hilo 2010	10 gal (38 l) paint on site, used for occasional touch up	Oil and lube, 25 gal (95 I) in storage	Mercury used in radial support tube for secondary mirror: 17 lbs (7.7 kg) in use, 21 lbs (9.5 kg in reserve

Hazardous waste, as defined by the EPA (Title 40 of the CFR, Chapter 1, Subchapter I-Solid Wastes, Part 261-299), refers to substances that have "imminent and substantial danger to public health and welfare or the environment." The regulations provide criteria to define a waste a "characteristic" hazardous waste and a listing of "listed" hazardous wastes. Only small quantities of hazardous waste are generated by the observatories and are periodically transported to permitted treatment and disposal facilities. The volume of hazardous waste generated does not require any of the observatories to register as other than conditionally exempt of small quantity generators of hazardous waste.

<u>Hazardous Materials: Halepõhaku</u>. Hazardous materials are used at Halepõhaku for a variety of maintenance and cleaning operations, and primarily consist of fuel that is used by dormitory operations and transportation and road maintenance equipment. Halepõhaku has three Underground Storage Tanks (USTs): an 11,500 gallon tank for diesel fuel and a 2,000 gallon tank and 4,000 gallon tank for gasoline. In 1997 the USTs, which are located in front of the maintenance utilities shop, were retrofitted with a 24-hour a day leak sensor monitoring system that is checked daily. No releases have been reported from any of these USTs.

Observatory operations on Maunakea have required the use of hazardous materials, and generated waste from such materials; these include paint, solvents, vehicle and generator fuel, lubricants, hydraulic fluid, glycol coolants, acids, and mercury. A small number of

mercury spills have occurred since observatory operations began; the best available information regarding such occurrences suggests that none of the spills reached the outside environment impacted soil or groundwater.

The limited amounts of hazardous wastes generated on UH Management Areas are placed in containers and removed from the mountain by licensed transport, treatment and disposal contractors to an offsite disposal facility. No hazardous wastes are disposed of within UH Management Areas.

3.11.2.2 Solid Waste Collection and Disposal

Solid waste generated by operation of the existing facilities within the MKSR and Halepōhaku is collected and stored at each of the facilities until it can be picked up and hauled off the mountain for disposal. MKSS provides solid waste services for SMA, Subaru, UKIRT, JCMT, and Halepōhaku; the other facilities transport their own waste or make arrangements with commercial providers. Nearly all of that material is currently disposed of at the Hilo Landfill with waste from Keck and CFHT being directed to the West Hawai`i Sanitary Landfill (WHSL). When the Hilo Landfill stops accepting waste, all the waste will be directed to WHSL.⁴³ The *County of Hawai`i Integrated Resources and Solid Waste Management Plan Update* (County of Hawai`i December 2009) estimates that WHSL, located at Pu`uanahulu in North Kona, West Hawai`i, has sufficient capacity to accommodate the solid waste that is generated on the island for at least the next several decades.

3.11.3 WATER, SANITARY SEWER, AND COMMUNICATION SYSTEMS

3.11.3.1 Potable Water

MKSS contracts with a trucking company to deliver potable water from Hilo to the summit observatories in 5,000-gallon-capacity tank trailers. Each observatory stores its own water and is responsible for the maintenance of its water tanks; observatories also use 5-gallon water jugs and smaller bottles for drinking water. As observatories have adopted remote operations them volume of water being trucked to the summit has dropped to an average of approximately 250,000 gallons per year over the past few years.

3.11.3.2 <u>Wastewater Collection, Treatment, and Disposal</u>

Domestic wastewater and refuse liquids, including mirror washing wastewater, are the primary sources of wastewater generated by activities in the MKSR. Keck, CFHT, Gemini, Subaru, and the UH 2.2-meter observatories have facilities to conduct mirror washing and/or recoating activities. The other observatories bring their mirrors to one of those observatories for washing and recoating. All mirror-washing effluent is collected and trucked off the mountain for off-site treatment and disposal. Each observatory operates its own wastewater system to collect and treat domestic wastewater, pursuant to the permits issued by the HDOH. Existing restroom facilities at the summit available for visitor use include four portable toilets and the restrooms located in the Keck Observatory. The portable toilets are located at two different parking areas and are moved between the sites as needed. Portable toilets are serviced weekly and pumping is done on-site.

⁴³ The South Hilo Landfill has a very limited remaining capacity and is slated for closure within the next few years.

3.12 EMPLOYMENT AND ECONOMIC ACTIVITY

3.12.1 OVERVIEW OF REGIONAL DEMOGRAPHICS AND ECONOMY

The MKSR and Halepōhaku are located in the Hāmākua District of the County of Hawai`i. Table 3.22 shows the resident population by district in 2000 and 2010 as reported by the U.S. Census. The Hāmākua District's April 1, 2010 resident population of 6,513 accounted for roughly 0.4 percent of the state's resident population; the County of Hawai`i's total population of 185,079 accounted for approximately 13.6 percent of the state's resident population.

With approximately 3.5 percent of the island's total population, Hāmākua, North Hilo, and the North Kohala District are the least populated of the island's nine districts. With a population growth of only a half percent per year, it is also one of Hawai`i County's slowest-growing regions. Sugar was the leading industry in along much of the Hāmākua Coast for nearly a century, but the closure of the last sugar plantation in 1994 ended that source of economic activity, and since that time it has relied on small-scale farming, ranching, and tourism. Honoka`a town has two grocery stores, a couple of convenience stores, a hardware store, several restaurants, and other small shops and service-oriented businesses.

	April 1,	April 1,		Percent	change	
Area	2000	2010	2011-2015	2000 to 2010	2010 to 2015	
Puna	31,335	45,326	44,350	24.5%	3.5%	
South Hilo	47,386	50,927	52,286	44.6%	-2.2%	
North Hilo	1,720	2,041	1,661	7.5%	2.7%	
Hāmākua	6,108	6,513	7,441	18.7%	-18.6%	
North Kohala	6,038	6,322	6,490	6.6%	14.2%	
South Kohala	13,131	17,627	18,831	4.7%	2.7%	
North Kona	28,543	37,875	41,213	34.2%	6.8%	
South Kona	8,589	9,997	11,268	32.7%	8.8%	
Ka`ū	5,827	8,451	7,942	16.4%	12.7%	
Hawaii County	148,677	185,079	191,482	45.0%	-6.0%	
State total	1,211,537	1,360,301	1,406,299	12.3%	3.4%	
Note: The Hāmākua District consists of Honoka`a, Kapulena, Kukuihaele, Haina, Pā`auhau, Āhualoa, Kalōpā and Pa`auilo areas. Source: State of Hawai`i 20136 Table 1.12.						

Table 3.22:	Resident Population of Hawai`i Island by District: 2000 and 2010
--------------------	--

The town of Hilo, which was once the center of economic activity on the island, has seen its relative importance diminish as tourism has replaced agriculture as the largest economic driver on the island, but with a 2010 population of 43,263, the Hilo Census Designated Place (CDP) remains by far the largest urban center (see Table 3.23 for the resident population of Hawai`i Island CDPs with a year 2010 population greater than or equal to 2,000).

<u>Population Growth Rate</u>. Hawai`i County's population increased by 36,400 persons between 2000 and 2010, an average of nearly 2.1 percent per year, compounded. That growth rate was about twice the statewide average for the period. Based on a survey conducted in 2012, a little more than 30 percent of the population increase resulted from in-migrants from another state; roughly two-thirds consisted of people who moved to the Big Island from another county in the state, and only 4.4 percent of the new arrivals in that year were from abroad. Projections by the state are for Hawai'i County to continue growing faster than other counties, but at rates of 1.8 to 1.3 percent annually.

Ethnicity. Together, Hawaiian/part-Hawaiian (32.8%), Japanese (10.0 percent), mixed/not-Hawaiian (24.4 percent), and Caucasians (26.0 percent) comprised over five-sixths of the island's residents in 2010 (Table 1.40, State of Hawai'i Data Book).⁴⁴

Table 3.23:	Resident	Population	of	Hawai`i	Island	CDPs	with	2010	Population
	Greater t	han or Equa	l to	2,000					

			Average				
2010 Census Designated		House-	household	No. of	Average		
Place	Population	holds	size	Families	family size		
Hilo	43,263	15,483	2.69	10,287	3.20		
Kailua	11,975	4,196	2.74	2,720	3.29		
Hawaiian Paradise Park	11,404	3,892	2.93	2,743	3.39		
Kalaoa	9,644	3,434	2.80	2,353	3.18		
Waimea	9,212	3,150	2.85	2,260	3.30		
Hōlualoa	8,538	3,433	2.49	2,131	2.95		
Waikoloa Village	6,362	2,334	2.72	1,607	3.16		
Hawaiian Ocean View	4,437	1,759	2.52	989	3.30		
Hawaiian Beaches	4,280	1,471	2.91	1,025	3.40		
Mountain View	3,924	1,318	2.98	966	3.42		
Kahalu`u-Keauhou	3,549	1,456	2.37	957	2.75		
Captain Cook	3,429	1,258	2.73	859	3.20		
Ainaloa	2,965	1,005	2.95	708	3.43		
Orchidlands Estates	2,815	1,011	2.78	652	3.38		
Hawaiian Acres	2,700	1,119	2.41	637	3.09		
Volcano	2,575	1,228	2.10	652	2.78		
Honaunau-Napo`opo`o	2,567	932	2.75	613	3.25		
Honalo	2,423	800	2.98	551	3.38		
Honoka`a	2,258	751	2.91	529	3.46		
Kea`au	2,253	701	3.20	522	3.68		
Kealakekua	2,019	749	2.66	468	3.25		
Island Total	185,079	67,096	2.70	44,407	3.22		
Source: State of Hawai'i 2013, Table 1.13.							

Labor Force, Employment, and Wages. In the 2011-2015 period, the labor force in Hawai'i County averaged 89,572 (see Table 3.24). The unemployment rate averaged 8.1 percent during those years, more than 30 percent higher than the Statewide average of 6.1 percent and 44 percent higher than the average unemployment on O`ahu. Nearly all of the jobs were in the civilian sector, as there were fewer than 200 armed forces-related jobs on the island during that period. In 2010, approximately 15 percent of the jobs were in the government sector and 85 percent in the private sector (see Table 3.25). The public sector/private sector ratio is declining, so that by the year 2040 it is expected to be closer to 12 percent government and 88 percent private sector.

The average annual wage in Hawai'i County in 2015, including government employees, was \$40,879. This represented 84 percent of the \$48,880 per year average annual wage reported for O`ahu and gave Hawai`i County the distinction of having the lowest average annual wages in the State during that year.⁴⁵

⁴⁴ The ethnicity reported in this data series is based on the ethnicity of the father and mother (four possible listings for each parent). For the Census 2000 and the 2010 Census, people were allowed to select more than one race. The tabulation reported in this source is from the Hawai'i State Department of Health, Office of Health Status Monitoring, special tabulation from the Hawaii Health Survey.

⁴⁵ The Maui County average was \$42,043, and the Kauai County average was \$42,150.

Subject	State	Hawai'i County			
Population 16 years and over	1,130,491	153,443			
In labor force	736,939	89,572			
Civilian labor force	695,572	89,403			
Employed	653,284	82,124			
Unemployed	42,288	7,279			
Percent unemployed	6.1	8.1			
Armed forces	41,367	169			
Not in labor force 393,552 63,871					
Source: State of Hawaii Department of Business, Economic Development, and Tourism 2016. Table 12.03.					

Table 3.24: Selected Labor Force Characteristics: Hawai`i Island 2011-2015

Table 3.25: Hawai`i County Jobs Existing & Forecast by Sector and Type: 2010–2040

	Total civilian	Jobs by Sector		Jobs by Type			
Year	jobs	Private	Government	Wage and salary	Self-employed		
2010	93,927	79,769	14,158	66,310	27,610		
2015	102,880	87,940	14,940	70,990	31,890		
2020	112,230	96,440	15,790	75,660	36,570		
2025	121,620	104,960	16,660	80,070	41,550		
2030	131,430	113,860	17,570	84,520	46,910		
2035	141,390	122,960	18,430	88,810	52,580		
2040	151,690	132,400	19,290	93,090	58,600		
Note: 2010 is actual data from the U.S. Bureau of Economic Analysis, Regional Economic Accounts, State Personal							
Income series. (http://www.bea.gov/regional/index.htm) with DBEDT estimate for counties. Compiled by the							
State of Hawai'i Department of Business, Economic Development & Tourism, Population and Economic							
Projections for the State of Hawaii to 2040 (March 2012), Appendix Tables A-42 to A-56							
(http://hawaii.gov/dbedt/info/economic/data reports/2040-long-range-forecast, accessed April 2, 2012.							
Source: I							

3.12.2 MKSR-RELATED EMPLOYMENT AND ECONOMIC ACTIVITY

3.12.2.1 Introduction

The IfA was founded at UH in 1967 to manage the Haleakalā Observatory on Maui and to guide the development of the Maunakea Observatories on Hawai`i Island, as well as to carry out its own program of fundamental research. Several UH departments conduct research programs and offer degrees in astronomy, and five public astronomy-related facilities are open to the public on O`ahu and Hawai`i Island (Bishop Museum Planetarium, Aerospace Lab and Planetarium at Windward Community College, Maunakea Observatory VIS, and `Imiloa Astronomy Center of Hawai`i.

The Economic Research Organization at the University of Hawai'i (UHERO) has analyzed the economic impact of astronomy in Hawai'i. Its August 28, 2014, report (Burnett et al., August 28, 2014) estimates that the IfA presently has a total staff of 250, including 55 faculty members, and an annual budget of \$32.5 million. Of that amount, approximately \$10.5 million is from funds appropriated by the State of Hawai'i while \$22 million is made up of external funds, mostly federal grants and contracts. Astronomy activity in Hawai'i also creates jobs for hundreds of people in related industries, purchases goods and services from local businesses, and invests in capital improvements. The UHERO report notes that the research and education components also contribute to Hawai'i through investment in human capital and the spillovers of knowledge important in a budding technology and innovation community.

If A shares responsibility for the UH Mānoa graduate and undergraduate astronomy programs with UH's Department of Physics & Astronomy. In spring 2017, the program had 35 students working for MS or PhD degrees and approximately 50 undergraduate majors. In addition to teaching and advising graduate level research, If A provides research opportunities to undergraduate students. Beginning in 2015, If A has offered undergraduate degree programs in astronomy and astrophysics. The UH Mānoa College of Engineering also engages in some space-related activities, including the Small Satellite Program, which was established in 2001.

UHERO's analysis used survey data collected from the IfA, UH Mānoa, UH Hilo, and other astronomy-related entities in Hawai`i in an input-output analysis to estimate astronomy's contribution to local business sales, employee earnings, tax revenues, and number of jobs throughout the State.⁴⁶ Its report, which was prepared prior to the inception of the UH Mānoa undergraduate program, notes:

Currently, UH Hilo offers the only undergraduate astronomy major in the state of Hawai'i and tops the nation in the number of undergraduate astronomy degrees awarded per year (44 students were declared astronomy majors in Fall 2012).⁴⁷ The program emphasizes training in observational astronomy, physics, mathematics, and computer science. Astronomy majors get hands-on experience by participating in research that makes use of the University Park of Science and Technology and the Hubble Space Telescope. Students also benefit from the astronomy department's numerous international collaborations, including the All-sky Survey High Resolution Air Shower (ASHRA) cosmic ray detection program, the Panoramic Survey Telescope and Rapid Response System (PanSTARRS) asteroid detection system, the Pacific International Space Center for Exploration Systems (PISCES) that focuses on sustainable human habitats for the Moon and Mars, and the Taiwan-American Occultation Survey (TAOS) that studies the outer solar system.

Astronomical research is an international undertaking, and a number of foreign countries conduct research at the MKSR. These include Canada, France, the United Kingdom, Japan, Argentina, Australia, Brazil, Chile, Taiwan, Korea, China, and in the future India and other countries. The University shares in the scientific use of all of the telescopes, except the VLBA, at the level of 10-15 percent of the observing time. This use is available to anyone within the UH system who has a valid proposal; the observing time is awarded on a competitive basis. The observatory base facilities are located at lower elevations such as Waimea and Hilo, where hundreds of employees contribute to the local economy. The research facilities also participate in outreach activities such as field trips, stargazing programs, class-room visits and science nights at libraries.

While most astronomy facilities focus on generating research and providing community outreach from a purely scientific standpoint, the `Imiloa Astronomy Center of Hawai`i was

⁴⁶ In order to accurately quantify the economic impact of astronomy, the input-output framework requires information about expenditures for all astronomy-related activities through-out the State. The scope of astronomy includes mountaintop observatory activities, astronomy research including instrument development and assessment, graduate and undergraduate astronomy programs, astronomy spin-off companies, bookstore operations, visitor operations, and the `Imiloa Astronomy Center of Hawai`i.

⁴⁷ Of the 35 departments where the bachelor's degree was the highest astronomy degree offered, only five averaged five or more degrees annually from 2008-2010. UH Hilo was at the top of that list with an annual average of 10 degrees per year (http://www.aip.org/statistics/trends/reports/astro2010.pdf).

designed specifically to promote the integration of modern astronomical science and the Hawaiian culture. Open since 2006, the \$28 million, 42,000-square-foot exhibition and planetarium complex is located within UH Hilo. Since opening, it has served thousands of students through educational programs including field trips, family workshops, afterschool programs, other extra-curricular activities, robotic tournaments, and overnight sleepover events.

The observatories typically either develop their instruments in-house or outsource them to out-of-state companies or labs. Some, however, contribute to the Hawaii Island economy by requesting services from astronomy spinoff companies located on the island. For example, Mauna Kea Infrared (MKIR), LLC has been building custom hardware since 1985. Its 3,500-square-foot facility in Hilo is equipped with instrument design, assembly, and testing areas, and its biggest project to date was a \$4 million coronagraphic camera for the Gemini South 8-m Telescope in Chile.

Astronomy has become a local industry, and has provided significant economic and educational benefits to the State and local communities. The majority of the funding for the construction and operation of the observatories has been provided by organizations outside of the state. At least one-third of the funds for construction were spent on local services; more than 80 percent of the operating funds are spent in Hawai'i, mostly within the County of Hawai'i. Payments of fees and tax obligations by the observatories flow into the State and the County on an annual basis, as do payments for utilities and other services. The staff and other employees contribute to the local economy directly through income tax and other payments, and indirectly through purchases of local goods and services.

Of the approximately 600 people currently employed by the existing observatories, it is estimated that roughly half moved to Hawai'i, and about half of the employees were already in Hawai'i when they began working for the observatories. The astronomy sector of the local economy has provided the County of Hawai'i with many beneficial social and education opportunities that would otherwise not exist. These include programs such as the Observatory Directors Lecture Series, the Universe Tonight program at the VIS, the Astronomy Educators in the Classroom program, the activities and facilities at 'Imiloa, the Doing Astronomy with Kūpuna program, the Maunakea Scholars program, the HI STAR summer research program at IfA, the Akamai Workforce Initiative, and astronomy internship programs. In addition, the astronomy community helps sponsor a number of non-astronomy events in the community.

3.12.2.2 <u>Methodology and Data Used in UHERO Analysis</u>

The astronomy sector generates economic activity in the community through local business sales, employee earnings, tax revenues, and job creation. UHERO used data on labor earnings and astronomy-related expenditures for three major spending categories – astronomy operations, students and visitors – to calculate the total local expenditures by industry (see Table 3.26. It classified expenditure types using the North American Industry Classification System (NAICS) industry descriptions and estimated the total amount of

economic activity generated in each county using the 2007 inter-county input-output (I-O) model of Hawai`i's economy.⁴⁸

Industry	Expenditure	Industry	Expenditure
Agriculture	\$614,000	Real estate and rentals	\$15,711,000
Mining and construction	\$928,000	Professional services	\$4,485,000
Food processing	\$1,438,000	Business Services	\$1,089,000
Other manufacturing	\$3,847,000	Educational Services	\$1,788,000
Transportation	\$2,878,000	Health Services	\$9,737,000
Information	\$2,425,000	Arts and Entertainment	\$1,100,000
Utilities	\$9,561,000	Accommodation	\$4,522,000
Wholesale trade	\$4,638,000	Eating and Drinking	\$2,151,000
Retail trade	\$11,877,000	Other services	\$3,960,000
Finance and insurance	\$3,102,000	Government	\$2,241,000
		TOTAL	\$88,093,000
Source: UHERO 2014, Table 1.			

Table 3.26: Total Local Expenditu	ires
---	------

Astronomy Operations. In collaboration with the IfA, a survey was designed to obtain information from astronomy related entities about in-state expenditures for the calendar year 2012. Expenditure categories included salaries and wages, rent on facilities and equipment, capital purchases, supplies, information services, utilities, professional services, repair and maintenance, and construction. Data was collected from numerous sources.⁴⁹ UHERO researchers organized the collected expenditure data by county and by spending category, each of which corresponds to one of 20 industries, and then aggregated individual responses for each industry-county combination. In order to calculate the economic impacts, they then converted the in-state retail level expenditure data produced by the survey into producer level expenditures by industry categories.

The survey on astronomy related in-state expenditures included specific questions on total salaries and wages, employee benefits, retirement contributions, and FICA taxes, and net labor earnings were calculated using this information for each county as the sum of wages, salaries, and benefits, less FICA taxes. Total labor earnings in each county were then adjusted for out-of-state imports (14.6% for all counties) and within-state imports (4.4% for Honolulu and 13.8% for Hawai`i). Because a substantial portion of labor earnings are injected back into the economy in the form of household purchases of goods and services, within-state imports for each county were redistributed across 20 industries in that county using fixed personal consumption expenditure (PCE) shares calculated from the 2007 Hawai`i Inter-County I-O Transactions table.

<u>Student Expenditures</u>. There were three astronomy degree programs in Hawai`i at the time of the UHERO report: the UH Mānoa MS and PhD programs and the UH Hilo undergraduate program (there are currently five programs, including the recently-added BA and BS programs at UH Mānoa). Fall 2012 enrollment data for each of the programs was obtained from the UH System Institutional Research and Analysis Office Data Portal. The

⁴⁸ An I-O model accounts for all sales and purchases made by firms in each sector of the economy, thus creating a comprehensive picture of the interdependence among industries in the economy.

⁴⁹ These included observatories on Mauna Kea and Haleakalā, other astronomy research facilities, MKSS, OMKM, the UH Mānoa graduate astronomy program, the UH Hilo undergraduate astronomy program, the 'Imiloa Astronomy Center of Hawaii, astronomy spin-off companies in Hawai`i, and the Visitor Information Station at Halepõhaku.

number of students from each county, 45 and 44 for Honolulu and Hawai`i respectively, was then multiplied by average spending by category –"graduate student on O`ahu" for PhD students and "undergraduate student on all neighbor islands" for undergraduate students – to calculate total student expenditures in each of the 20 NAICS-classified industries.

<u>Visitor Expenditures</u>. UHERO's visitor expenditure estimates were based on visitors who came to Hawai'i specifically (and solely) to work at astronomy facilities. The analysis used data on the number of astronomy facility work visits and average duration of stay collected by the IfA to calculate total astronomy visitor spending (this was done by multiplying the total number of person-days in each county by the corresponding 2012 visitor average personal daily expenditures in that county).^{50, 51} Within-state imports for each county were redistributed across 20 industries in that county using fixed visitor expenditure (VE) shares calculated from the 2007 Hawaii Inter-County I-O Transactions table.⁵²

Finally, total local expenditures by county were calculated as the sum of operations, student, visitor, and personal consumption expenditures, adjusted for out-of-state and in-state imports. Type-II inter-county total requirement tables⁵³ were used to calculate economic impacts for each county in terms of output, earnings, taxes, and jobs.⁵⁴ The inter-county type II "multipliers" capture the direct, indirect, and induced effects per dollar of spending in each sector of Hawai`i's economy.

3.12.2.3 <u>UHERO Estimate of Economic Impact of Astronomy Expenditures</u>

UHERO estimates that in calendar year 2012, astronomy related local expenditures totaled \$88 million. It also calculated that, together with additional indirect and induced benefits from these activities, astronomy had a total impact of nearly \$168,000,000 million on Hawai`i's economy. Those expenditures generated:

- \$52.26 million employee earnings,
- \$8.15 million in state tax revenues, and
- 1,394 jobs.

The UHERO report estimates that nearly 70% of local spending occurred in Hawai`i County. The \$58.43 million of expenditures attributed to astronomy activities on that island alone generated \$91.48 million in local business sales (or 55% of the total impact on the business

⁵⁰ Total expenditures were adjusted in each county for out-of-state imports (15.5% for all counties) and within-state imports (using County-specific percentages of 1 percent and 15 percent for Honolulu and Hawai`i Counties, respectively).

⁵¹ A more complete visitor expenditure calculation would include data on tourist visitors who spent a portion of their vacation participating in astronomy related activities. However, identifying the proportion of total vacation spending attributed to astronomy activities by persons who participated in other visitor activities while here would be very difficult, and so this element is not accounted for in the analysis. Consequently, the methodology underestimates the economic impact of astronomy-related visitor expenditures.

⁵² The transaction table is part of the "2007 Hawaii Inter-County I-O Study," Department of Business, Economic Development, and Tourism, May 2012 and can be downloaded at http://dbedt.hawaii.gov/economic/reports_studies/2007-inter-county-io/

⁵³ A total requirements table is a matrix of coefficients showing the sum of direct and indirect purchases required to produce one dollar of output, one dollar of earnings, one dollar of taxes, or one job.

⁵⁴ Each 80×80 requirement table was multiplied by the corresponding local expenditures in county-industry, resulting in four 80×80 matrixes. For a given impact category (e.g., output), total impact for county X was calculated by summing across all rows corresponding to that county (20 rows and 80 columns), i.e., summing over all industries. Total impact for industry Y was calculated by summing all elements for industry Y (4 rows and 80 columns), i.e., over all counties.

sales), \$27.98 million in employee earnings (or 54% of the total effect), \$4.00 million in state tax revenues (50% of the total effect), and over 800 jobs or 60% of the total effect.

UHERO also disaggregated the total effect by industry, and the resulting breakdown of the initial local spending and the overall impacts on the state of Hawai`i by industry are shown in Table 3.27. Most of the astronomy activity spending occurred in the real estate and rentals industry (17.84%), the retail trade sector (13.48%), and the health services sector (11.05%).⁵⁵

	Local	I Industry Share (%)					
Industry	Expenditu re (%)	Output	Earnings	State Taxes	Jobs		
Agriculture	0.70	0.77	0.53	0.33	2.08		
Mining and construction	1.05	1.61	1.77	1.73	1.16		
Food processing	1.63	1.31	1.63	0.65	1.74		
Other manufacturing	4.37	8.94	2.51	1.19	1.97		
Transportation	3.27	3.15	3.28	2.43	2.85		
Information	2.75	3.08	2.63	2.89	2.00		
Utilities	10.85	8.01	3.09	4.88	1.20		
Wholesale trade	5.27	4.28	5.49	10.90	4.12		
Retail trade	13.48	9.88	11.04	12.15	14.91		
Finance and insurance	3.52	4.75	3.90	3.68	3.49		
Real estate and rentals	17.84	19.91	4.54	14.04	6.65		
Professional services	5.09	4.99	8.58	7.08	7.10		
Business Services	1.24	3.69	6.26	5.28	7.49		
Educational Services	2.03	1.50	3.12	2.28	3.96		
Health Services	11.05	9.43	15.53	1.30	12.51		
Arts and Entertainment	1.25	0.94	1.80	7.01	2.83		
Accommodation	5.13	3.16	3.85	3.45	2.74		
Eating and Drinking	2.44	2.66	3.32	4.26	5.45		
Other services	4.50	4.68	7.82	2.19	10.31		
Government	2.54	3.26	9.32	2.58	5.43		
Source: UHERO 2014, Table 3	8.						

 Table 3.27:
 Total Local Expenditures by Industry

In 2012, the output related to astronomy was about half that estimated for the agriculture, forestry, fishing, and hunting sector; one-third the size of the output from the arts, entertainment, and recreation sector; and nearly one-fourth of the output attributed to either the educational services or the management of companies and enterprises sectors. The total impact of astronomy to the state is nearly twice the size of the impact estimated for the Natural Energy Laboratory Hawaii Authority Tenants and larger than the impact of the UH Maui and Kaua`i systems combined.⁵⁶ It is also approximately one-third the size of the UH system's impact on Hawai`i County.

⁵⁵ The impact this spending has on the state is not directly proportional to the spending due to structural differences in the way each sector allocates spending throughout the state and the four counties. Two examples help illustrate this point: (1) while expenditures to the retail sector was over 13% of total, the output to the state resulting from this was less than 10%; (2) the "other manufacturing" sector saw just over 4% of total spending but had an output impact to the state of almost 9%. The differences in these two result largely from the fact that in many cases most of the funds received from retail sales go directly out of state to pay for the goods that are sold, dollars that go to the manufacturing sector may go largely towards paying for the produced good in Hawaii and/or may generate larger indirect and induced effects.

⁵⁶ "The Economic Impact of the University of Hawaii System," University of Hawai'i Economic Research Organization, April 2013.

3.13 PUBLIC SERVICES AND PUBLIC FACILITIES

3.13.1 PUBLIC SAFETY

3.13.1.1 Fire Protection

The Hawai'i County Fire Department provides multiple emergency services for the island, including fire suppression, emergency medical services (EMS), land and sea rescues, vehicular and other extractions, and hazardous materials mitigation. The county is divided into two battalion areas, east and west, with one Assistant Fire Chief for each battalion area. There are twenty full-time fire/medic stations and twenty volunteer fire stations, with over sixty pieces of equipment available for a variety of emergencies that may occur on the island.

3.13.1.2 Police Protection

The Hawai`i County Police Department provides law enforcement for the island; operations are separated into two areas of the island. Area I covers the eastern side of the island and includes the districts of Hāmākua, North Hilo, South Hilo, and Puna, and is home to Police Headquarters and four stations; Area II covers the western side of the island and includes the districts of North Kohala, South Kohala, Kona, and Ka`ū, with five stations located throughout the districts. Each of the two areas is run by a Commander, and each district in the county is headed by a captain. The most recent data presented in the County of Hawai`i Data Book is for the year of 2006, and lists the per capita ratio of resident population to police officers at 425 to 1; there is no further breakdown of the number by district.

3.13.1.3 <u>Resource Protection</u>

The Maunakea Ranger program operated by OMKM provides daily oversight of activities on UH managed lands, protecting the resources and providing for public safety. The VIS staff, which operate the VIS from noon until 10pm every day of the year, also educate visitors. A key responsibility and service these two groups provide is informing visitors about the cultural, natural and scientific significance, as well as the hazards of visiting the mountain. The Rangers conduct daily patrols of the area between the mid-level facilities and the summit, providing emergency assistance, assisting stranded motorists, coordinating litter removal, conducting trail maintenance, inspecting the observatories for compliance with their Conservation District Use Permits, and providing visitors with cultural information about Maunakea.

3.13.2 EDUCATIONAL FACILITIES

There are over 40 public, 12 charter, and 19 private schools located around the island; some serve grades K-12, while others serve only certain grade levels. State of Hawai`i Department of Education enrollment for the 2014-2015 school year is shown in Table 3.28. They indicate that there are nearly 23,000 students enrolled in public schools during the 2014-2015 school year. An estimated 2,500 students are enrolled in charter schools and nearly 4,000 are in private schools on the island.

UH Hilo is one of the ten campuses of the UH system. Its main campus is located at 200 West Kawili Street, Hilo. UH Hilo is composed of six colleges, and has received recognition for numerous academic programs including the marine biology, volcanology, astronomy, Hawaiian language, pharmacy, agriculture, computer science, and nursing programs. Ka

Haka 'Ula O Ke'elikōlani, College of Hawaiian Language is the only school in the United States to offer graduate degrees for study in an indigenous language, and the Daniel K. Inouye College of Pharmacy is the only ACPE-approved pharmacy school in the State of Hawai'i and the Pacific Islands. During the 1990s, UH Hilo's University Park of Science and Technology opened on campus under UH Hilo management. The first tenants were several base facilities for international observatories with telescopes on Maunakea. In 2006, UH Hilo opened its `Imiloa Astronomy Center of Hawai'i.

3.13.3 RECREATIONAL FACILITIES

The County of Hawai'i, State of Hawai'i, and National Park Service own and operate numerous parks, swimming pools, and senior and community centers on the island. Public school facilities are also available to the community as recreational facilities when school is not in session. Figure 3-21 shows the location of county facilities as of early 2014. State of Hawai'i parks and campgrounds are listed on the right-hand side of Figure 3-21. The UH Management Area can also be considered a recreational area. It is open to the public and provides opportunities for recreations, including hiking, sightseeing, and skiing.

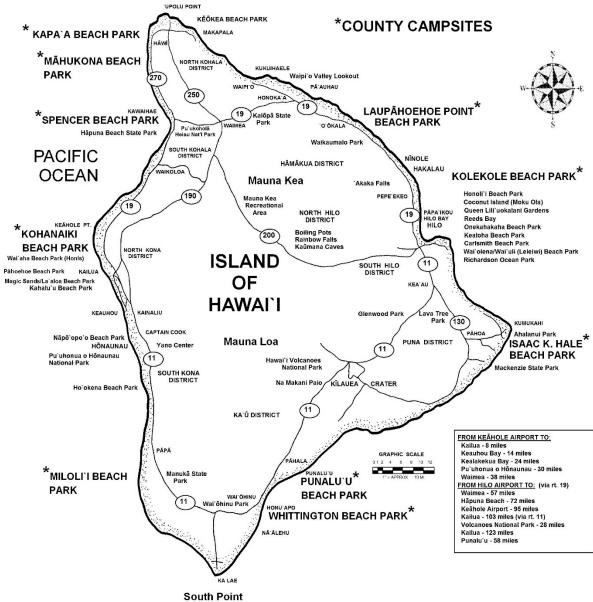
		К-6	Jr. HS		SED	
District	School	Total	Total	HS Total	Total	Grand Total
Hilo-Waiākea	De Silva	416	0	0	25	441
	Ha`aheo	182	0	0	10	192
	Hilo Hi	0	0	1002	222	1224
	Hilo Int		396	0	74	470
	Hilo Union	381	0	0	71	452
	Kalaniana`ole El & Int	202	48	0	27	277
	Kapiolani	295	0	0	39	334
	Ka`ūmana	266	0	0	24	290
	Keaukaha	320	0	0	61	381
	Waiākea El	748	0	0	58	806
	Waiākea Hi	0	0	1051	168	1219
	Waiākea Int	0	752	0	96	848
	Waiākea waena	599	0	0	58	657
Honoka`a-	Hōlualoa	455	0	0	24	479
Kealakehe-	Hōnaunau	123	0	0	14	137
Kohala-	Honoka`a El	327	0	0	12	339
Konawaena	Honoka`a Hi & Int	0	100	446	125	671
	Ho`okena	121	0	0	11	132
	Kahakai	651	0	0	40	691
	Ke Kula`o	124	39	42	17	222
	`Ehunuikaimalino					
	Kealakehe	924	0	0	79	1003
	Kealakehe Hi	0	0	1154	145	1299
	Kealakehe Int	245	393	0	71	709
	Kohala El	315	0	0	35	350
	Kohala Hi	0	0	214	51	265
	Kohala Mid	53	95	0	33	181
	Konawaena El	509	0	0	39	548
	Konawaena Hi	0	0	660	70	730
	Konawaena Mid	165	321	0	63	549
	Pa`auilo El & Int	157	36	17	18	228
	Waikoloa	599	116	0	69	784

Table 3.28: Hawai`i Island Public Schools

EXISTING CONDITIONS

	K-6	Jr. HS		SED	
School	Total	Total	HS Total	Total	Grand Total
Waimea El	477	0	0	48	525
Ka`ū Hi/Pāhala El	121	135	224	70	550
Keaau El	702	0	0	87	789
Keaau Hi	0	0	723	148	871
Keaau Mid	180	372	0	77	629
Keonepoko	519	0	0	72	591
Mt View El	447	0	0	46	493
Nā`ālehu	353	0	0	32	385
Pāhoa El	402	0	0	48	450
Pāhoa Hi & Int	0	204	351	129	684
	Waimea El Ka`ū Hi/Pāhala El Keaau El Keaau Hi Keaau Mid Keonepoko Mt View El Nā`ālehu Pāhoa El	School Total Waimea El 477 Ka`ū Hi/Pāhala El 121 Keaau El 702 Keaau Hi 0 Keaau Mid 180 Keonepoko 519 Mt View El 447 Nā`ālehu 353 Pāhoa El 402	School Total Total Waimea El 477 0 Ka`ū Hi/Pāhala El 121 135 Keaau El 702 0 Keaau Hi 0 0 Keaau Mid 180 372 Keonepoko 519 0 Mt View El 447 0 Pāhoa El 402 0	School Total Total HS Total Waimea El 477 0 0 Ka`ū Hi/Pāhala El 121 135 224 Keaau El 702 0 0 Keaau Hi 0 0 723 Keaau Mid 180 372 0 Keonepoko 519 0 0 Mt View El 447 0 0 Pāhoa El 402 0 0	SchoolTotalTotalHS TotalTotalWaimea El4770048Ka`ū Hi/Pāhala El12113522470Keaau El7020087Keaau Hi00723148Keaau Mid180372077Keonepoko5190072Mt View El4470046Nā`ālehu3530032Pāhoa El4020048

Figure 3-21: County of Hawai'i Parks and Campsites



Source: County of Hawai'i Department of Parks and Recreation, November 7, 2014.

EXISTING CONDITIONS

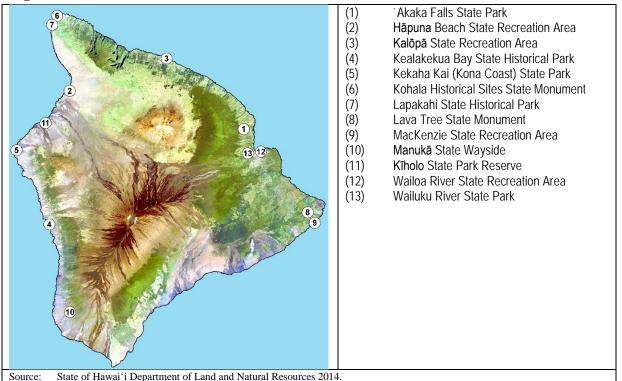


Figure 3-22: State of Hawai'i Parks on Hawai'i Island

3.13.4 HEALTHCARE SERVICES

There are five hospitals on the island: Hilo Medical Center in Hilo, Ka`ū Hospital in Pāhala, Kohala Hospital in Kapa`au, Kona Community Hospital in Kealakekua, and North Hawai`i Community Hospital in Kamuela. These facilities offer varying services and levels of care, but all offer 24-hour emergency medical services.

3.14 LAND USE PLANS, POLICIES, AND CONTROLS

A number of State land use plans, policies, and controls are relevant to the MKSR, Halepōhaku, and surrounding areas. They include the Hawai`i State Plan, the State Land Use Law (and related Conservation District Use Regulations), the State's overall Environmental Policy, and the Coastal Zone Management (CZM) Program. The most relevant aspects of these plans, policies, and controls will be fully presented in the EIS, along with a discussion of the project's consistency with them.

The construction and operation of observatories in the MKSR, the Halepōhaku facilities, and access roadways have all been consistent with State and local land use policies and land use designations, including the CMP that provides the framework for managing existing and future activities, including astronomy, recreational and commercial activities, scientific research, and cultural and religious activities within the UH Management Area – which consists of the MKSR, Halepōhaku, and the Mauna Kea Access Road and 400-yard wide strip between Halepōhaku and the MKSR. Each of the existing observatories on the summit underwent required permitting processes and reviews.

4 POTENTIAL IMPACTS TO BE EXPLORED

This chapter summarizes the kinds of adverse and beneficial effects that are likely to result from the alternatives being considered. It was prepared using information concerning project alternatives presented in Chapter 2 and the preliminary information concerning the existing environment contained in Chapter 3. As discussed in Chapter 2, the action is the granting of a land authorization to UH. No new uses or on-the-ground actions, included decommissioning, observatory modifications, or site recycling, will be approved by the action being considered. The No Action Alternative and the Action Alternatives will have secondary and cumulative effects, but not direct effects. All of the impacts discussed in this Chapter, which will be detailed in the EIS, would be secondary and cumulative effects of the alternatives.

The discussion presented in this chapter is not intended to be an in-depth analysis. Instead, it briefly describes the issues that have been identified to date and outlines the kinds of analysis that UH expects to include in the EIS. By highlighting the kinds of analyses UH believes are needed and will undertake during preparation of the EIS, it provides reviewers an opportunity to consider whether all issues that are important to them are likely to be addressed and to identify additional areas of concern that they believe should be included in the EIS.

The "potential mechanisms of resources impact" sections are based on the "threats to the resource" discussions in the CMP. The mechanisms are the same for all alternatives being considered.

4.1 PHYSIOGRAPHY, GEOLOGY, AND SOILS

4.1.1 POTENTIAL MECHANISMS OF RESOURCE IMPACT

There are two main mechanisms through which physiography, geology, and soils could be impacted. They are: (*i*) loss due to development or site restoration (e.g., grading, building or roadway construction, regrading following decommissioning, etc.); and (*ii*) accelerated erosion. Development carries this potential only when it disturbs pristine areas. Decommissioning/site restoration affects areas that have previously been disturbed but which may have been in their present state for many years. Erosion can result from the continuation of existing activities and conditions such as:

- Road grading and travel by vehicles on unpaved roads.
- Hiking, skiing, and off-road vehicle use, particularly around Halepōhaku and on MKSR area cinder cones that cause the finer material to: (*i*) move downslope at an accelerated rate; and/or (*ii*) become compacted resulting in greater storm water runoff and erosion.
- Maintenance and construction that requires grading and/or the use of water that generates runoff.
- Concentration of storm water runoff from buildings, roadways, and other impervious areas.

4.1.2 POTENTIAL EFFECTS TO BE DISCUSSED

The discussion in the EIS will be based on existing information, including the CMP and previously prepared environmental disclosure documents; no new field investigations or analyses will be undertaken.

4.1.2.1 <u>No Action Alternative</u>

Under this alternative it is unlikely that any new development would occur within the UH Management Area. Hence, there would be no further loss of physiographic, geologic, or soils resources through this mechanism. However, many existing activities and their associated effects would continue for the duration of the existing master lease. More importantly, decommissioning/site restoration activities would likely be concentrated into the approximately five-year period immediately preceding the end of the existing master lease (i.e., January 1, 2029 through December 31, 2033).

The EIS will generally describe the way in which the existing facilities are likely be decommissioned and the measures that would be taken to stabilize the sites once their present use for astronomical research is terminated. It will also describe the anticipated permanent change to the original topography that will remain once astronomical use of the area is discontinued.

The discussion will take into account the implications for this resource of returning the area to DLNR management, with a decrease in access road maintenance/grading and decreased vehicular use of the unpaved roadways.

4.1.2.2 <u>Action Alternatives</u>

Granting UH a new land authorization, whether under Alternative 2 or 3, would not cause or lead directly to any developments that have the potential to remove natural physiographic, geological, or soil resources because the activities that are proposed would take place within already disturbed areas. Ongoing roadway maintenance will require a continuation of the existing maintenance grading for these two alternatives, and the effects of this work and other potential erosion-accelerating activities will be summarized in the EIS. The decommissioning of certain observatory sites will occur if either of the two Action Alternatives is implemented and these activities would have the same ultimate effects on those locations as would the No Action Alternative, but the effects would be spread over a much longer period of time. They will be summarized in the EIS.

4.2 CLIMATE AND AIR QUALITY

4.2.1 POTENTIAL MECHANISMS OF RESOURCE IMPACT

4.2.1.1 <u>Mechanisms Affecting Climate</u>

On a global to local scale there is no mechanism by which activities within the project area could measurably affect climate. On a sub-local level, such as a single pu`u or along the side of a road, dust deposited on snowfields has the potential to decrease surface albedo, which accelerates snow melt.

4.2.1.2 <u>Mechanisms Affecting Air Quality</u>

Mechanisms for affecting air quality on a local level include the generation of vehicle exhaust, chemical fumes, and fugitive dust. Of these, the generation of dust is considered the primary concern due to the use and maintenance of unpaved roadways.

4.2.2 POTENTIAL CLIMATE AND AIR QUALITY EFFECTS TO BE DISCUSSED

The discussion in the EIS will be based on existing information, including the CMP and previously prepared environmental disclosure documents; no new field investigations or analyses will be undertaken.

4.2.2.1 <u>No Action Alternative</u>

Under the No Action Alternative, the existing facilities and activities within the UH Management Area would continue to occur for a period of time. This would continue the existing internal combustion engine and roadway particulate (dust) emissions from astronomical-related vehicular travel described in Chapter 3 until the facilities are decommissioned. Similar emissions from vehicular travel unrelated to the observatories would continue as well. Small, short-term spikes in particulate emissions are likely to occur while active decommissioning and site-restoration work is underway on individual observatory sites, and this work is likely to be concentrated during the last five years of the existing master lease under this alternative.

The EIS will provide a qualitative discussion of these emissions and their likely effect on air quality based on typical dust emission factors and an understanding of the best management practices that are likely to be employed while the unpaved portion of the Mauna Kea Access Road continues to be used and as the individual observatory sites are decommissioned. Because the potential for these activities to substantially affect air quality is very limited, no computer modeling will be performed.

The analysis of likely air quality effects beyond the termination of the existing master lease, when the land that is now in the UH Management Area would be returned to DLNR control, will consider both the reduced vehicular traffic and the reduced roadway maintenance that would occur if a new land authorization is not issued.

4.2.2.2 <u>Action Alternatives</u>

Approval of UH's request for a new land authorization would not cause or lead directly to any new activities that have the potential to adversely affect climate or air quality. It would allow vehicles to continue to use the Mauna Kea Access Road, and vehicular emissions from the cars and trucks that use the roadways, as well as dust from the passage of vehicles over the unpaved portion of the roadway, would continue beyond 2033.

The EIS will present a qualitative discussion of these emissions. It will also identify existing and possible future management measures that could be implemented to reduce these emissions. The analysis will indicate the extent to which ambient air quality with the proposed project will continue to meet federal and state ambient air quality standards. It will also describe the pollution control measures that are and will continue to be used to maintain the best achievable air quality. The decommissioning of certain observatory sites will occur if either of the two Action Alternatives is implemented and these activities would have the same effects on those locations as would the No Action Alternative, and will be summarized in the EIS.

4.3 HYDROLOGIC RESOURCES

4.3.1 POTENTIAL MECHANISMS OF RESOURCE IMPACT

Contamination of surface water and groundwater is a potential side effect of a variety of human activities, including some that presently take place on land that is the subject of this EIS. The nature of the uses that currently take place within the UH Management Area result in the potential for such contamination being limited to small volume releases resulting from vehicular accidents or accidental releases of petroleum products (e.g., fuel for vehicles and backup generators, lubricants, and cleaning fluids) and other chemicals transported, stored, and used in the observatories or at Halepōhaku. Domestic wastewater generated within the UH Management Area is disposed of via permitted septic systems. This has little potential to affect water quality unless chemicals not meant for disposal through the permitted septic systems are introduced.

4.3.2 POTENTIAL HYDROLOGIC EFFECTS TO BE DISCUSSED

The discussion in the EIS will be based on existing information, including the CMP and previously prepared environmental disclosure documents; no new field investigations or analyses of hydrologic resources will be undertaken.

None of the alternatives being considered entail activities that consume substantial amounts of potable water, require alteration of drainage patterns, or measurably alter the volume of surface water runoff or groundwater recharge. Neither do they entail actions that would affect Lake Wai'au, the only permanent surface water feature in the area.

4.3.2.1 <u>No Action Alternative</u>

Under the No Action Alternative, the existing hydrologic conditions would largely remain as they currently are through the term of the existing master lease. The level of astronomical research activity would decline as facilities are decommissioned, reducing the potential for work-related accidents and spills and the number of permitted wastewater systems. The number of non-research trips is expected to remain the same or diminish over this period, and this could decrease the potential for spills and contamination from that source as well. No potential for astronomical research-related spills would exist from 2034 onward under the No Action Alternative. DLNR's reduced maintenance of Mauna Kea Access Road would reduce the potential for spills or leaks from maintenance and construction equipment as well. To the extent that private vehicles still continued to use the road, some potential for spills or leaks would continue, and no rangers would be present to monitor Lake Wai'au conditions and clean up the spills.

The EIS will provide a qualitative discussion of the reasons why no substantial hydrologic effects are anticipated under the No Action Alternative. It will use information from existing documents to characterize the residual risk of contamination that will exist during the interim period while the current uses continue and then are decommissioned. The discussion will include the use of best management practices as provided for in the CMP.

4.3.2.2 <u>Action Alternatives</u>

Approval of either of the Action Alternatives will allow for the continuation of existing uses, none of which are believed to be directly harming streams, lakes, or other surface water features. Moreover, because the activities that are proposed will take place within already disturbed areas and do not entail changes in the drainage pattern or increases in the volume or quality of storm water runoff, they do not have the potential for indirect effects on these resources.

Granting UH's request will not cause or lead to any activities that have the potential to affect groundwater recharge. Neither do they entail activities that will require or lead to substantial groundwater withdrawals. Hence, there are no mechanisms through which either of the action alternatives have the potential to have significant direct or indirect effects on surface water or groundwater resources.

The EIS will contain a brief discussion of the reasons for the absence of the potential for significant adverse effects on surface water and groundwater resources. The discussion will include information related to the best management practices that will be used to minimize pollutant loads in surface runoff, avoid accidental discharges, and to limit water use to amounts equal to or below present levels.

4.4 SPECIES AND HABITAT

4.4.1 POTENTIAL MECHANISMS OF RESOURCE IMPACT

Because none of the alternatives being considered involve development of new sites, the potential for adverse impact on existing biota and their habitats is much more limited than would be the case if extensive new facilities were proposed. However, two mechanisms through which biota could be affected exist. The first has to do with the potential for activities to introduce new species to areas where they would not otherwise occur. The second has to do with the potential for inadequate/improper management of already disturbed areas, including management during site maintenance, modification, restoration, or other activity.

Although Maunakea's higher elevations are somewhat insulated from invasive species, due to its inhospitable environment, certain species have been able to survive. Hence, virtually any user, vehicle, equipment, or material that comes to Maunakea could unintentionally transport alien species to the summit. Invasive species may be introduced through several pathways, including on footwear or tires, on heavy equipment, in fill material, in shipments of materials, or offerings. Most species introduced through these pathways will be small (e.g., seeds or insects), although larger species, such as rodents, may be found in shipping containers containing supplies or equipment.

Inadequate or improper management may allow activities that: (*i*) modify the existing environment in such a way as to make it more hospitable to species not previously found there and in that way further their spread, (*ii*) modify the existing environment in such a way as to make it less hospitable to native species, and/or (*iii*) provide a vector promotes the spread of invasive species into previously pristine areas. The main potential sources of invasive species and opportunities for inadequate/improper management include:

- Modifications and maintenance to existing facilities (materials, vehicles, equipment);
- Road maintenance (importing gravel and grading);
- Landscaping (materials, at lower elevations);
- Operation of observatories and support facilities (materials, vehicles, researchers);
- Recreational use (hikers [off-trail use], snow-players, hunters; footwear, and vehicles);
- Conduct of cultural practices (off-trail use, offerings); and
- Scientific inquiry (off-trail use, direct sampling).

4.4.2 POTENTIAL BIOLOGICAL EFFECTS TO BE DISCUSSED

The discussion of potential biological effects in the EIS will be based on existing information, including the CMP and previously prepared environmental disclosure documents; no new field investigations or analyses of biotic species, environment, and habitat will be undertaken.

4.4.2.1 <u>No Action Alternative</u>

Under the No Action Alternative, the existing activities that affect the biotic environment would continue to occur for a period of time. Decommissioning will require the use of heavy equipment and a greater number of workers. This increased presence and traffic, of all types, would have the potential to transport invasive species, but this potential impact would be mitigated through the implementation of best management practices, including those outlined in the CMP.

Once day-to-day management responsibility returns to DLNR following the termination of the lease, recreational and research activities would continue to be regulated in accordance with the Conservation District regulations, but the area would not be regularly policed or maintained and existing policies that are part of UH's CMP would no longer be in effect.⁵⁷ With the decrease in vehicular traffic that is anticipated following closure of the observatories and the consequent cessation of regular road maintenance, there would be a reduced risk of transporting invasive species to the summit area; although with the lack of active management natural dispersal would be unmitigated. People could continue to access areas above Halepōhaku by hiking, which could potentially spread invasive species throughout the area. Off-trail hiking would have the potential to impact habitat, and this potential could be greater if use of existing trails dwindles and the existing disturbed paths are not as easy to follow. The absence of rangers could result in increased off road driving by all-terrain vehicles and other vehicles; off road driving can adversely affect the natural landscape and habitat.

⁵⁷ Because the CMP is a UH instrument, it would no longer be enforceable once the leases terminate (though DLNR could presumably continue any elements of the CMP that it has authority and funding to implement). The rangers that are now paid for by the UH would be disbanded and all enforcement would be the responsibility of DOCARE officers with other, generally higher priority, duties.

4.4.2.2 <u>Action Alternatives</u>

Approval of either of the Action Alternatives would allow for the continuation of existing uses. The uses that are proposed would take place within already disturbed areas; therefore, the threat of habitat disturbance is minimized. However, continued observatory operations and human uses do have the potential to transport invasive species to the mountain and spread existing invasive species into other areas of the mountain. Increased awareness and education for observatory employees and visitors help to minimize these potential effects. In addition, activities identified in the CMP will result in the development of measures to mitigate invasive species threats.

Alternative 2, the continued use of the reduced area, would result in over 10,000 acres of the current MKSR being returned to DLNR control and management; therefore, UH's CMP would no longer be applicable to that area. Biological surveys and invasive species management performed by UH per the CMP would not occur unless DLNR obtained funding for a similar program in the returned area. The potential adverse effects of this reduction in management action would be tempered relative to the No Action Alternative due to the continuation of UH's management actions, including visitor education, in the reduced area.

The EIS will contain a brief discussion of the reasons for the minimized potential for significant adverse effects on Maunakea's ecosystems. The discussion will include information related to the best management practices that will be used to minimize the spread of invasive species and habitat impacts.

4.5 POTENTIAL EXPOSURE TO SPECIAL HAZARDS

4.5.1 POTENTIAL MECHANISMS OF RESOURCE IMPACT

Granting a new land authorization to UH that would allow for the continued operation of astronomical facilities on the summit of Maunakea would increase the period of time during which such facilities would be exposed to those hazards. To the extent that the time extension encourages (as the UH believes it will) re-equipping/reconstruction of existing facilities, it could increase the value (i.e., replacement cost) of facilities exposed to these special hazards as well.

4.5.2 POTENTIAL SPECIAL HAZARDS EXPOSURE TO BE DISCUSSED

The EIS' discussion of the extent to which each of the alternatives would affect the exposure of workers, visitors, and other persons to special hazards will be based on existing information, including the CMP and previously prepared environmental disclosure documents; no new field investigations or analyses will be conducted.

4.5.2.1 <u>No Action Alternative</u>

Under the No Action Alternative, the existing potential for exposure to special hazards would diminish over time. With respect to the built environment (i.e., to the observatories and other facilities that have been constructed under the terms of the existing lease) the reduction in exposure would decrease incrementally as ongoing research is first stopped and then the facilities are decommissioned. The decommissioning would require the presence of construction workers and heavy equipment for brief periods, but the equipment is mobile and

the workers would be kept away from the summit during periods known to be hazardous, thereby limiting any potential exposure.

Once DLNR reassumes management responsibility and the area is returned to the Forest Reserve, the number of people and the value of facilities present would be greatly reduced, thereby lessening the exposure to these hazards. At the same time, the reduced accessibility that would accompany the greatly decreased maintenance of the existing road infrastructure would lessen the ability to come to the aid of anyone who is affected by one of the hazards. The EIS will contain a brief discussion regarding the way that the abandonment of the MKSR would affect the degree of human exposure to special hazards.

4.5.2.2 Action Alternatives

Approval of either of the Action Alternatives would allow for the continuation of existing uses. These uses and visitors to the area would continue to be exposed to the special hazards; however, infrastructure would be in place to address them. The EIS will contain a brief discussion regarding the exposure to the special hazards that would accompany issuance of a new land authorization.

4.6 SOUND LEVELS

4.6.1 POTENTIAL MECHANISMS OF RESOURCE IMPACT

The main noise sources that have the potential to raise sound levels above their natural background levels include;

- Vehicles bringing workers and supplies to the observatories near the summit and visitors to the mid-level facilities and to the summit region.
- Equipment (e.g., HVAC systems) located in or near the observatories that is essential to their operation.
- Construction equipment and activities needed to maintain, upgrade/reconstruct, or decommission the observatories.

None of these entail the extensive excavation or new foundation construction that was required for the existing observatories, although some foundation work could be required if one or more of the new facilities required greater support or stability than the facility it replaced. Similarly, none involve alternate viewing technologies that would produce noise greater than that from the facilities they replace.

4.6.2 POTENTIAL NOISE EFFECTS TO BE DISCUSSED

The discussion in the EIS will be based on existing information, including the CMP and previously prepared environmental disclosure documents; no new field investigations or analyses of sound or noise will be undertaken.

No Action Alternative 4.6.2.1

Under the No Action Alternative, the existing observatories would continue to operate, vehicles would continue to use the existing roads, and occasional maintenance activities would occur until each individual facility is closed. Decommissioning activities at each of the existing observatory sites would require short periods of demolition work at the individual sites, and the heavy equipment used for this purpose would produce relatively high noise levels immediately adjacent to the observatory sites while this is underway. There would likely be higher volumes of vehicles in the area to remove materials as well, and this would marginally increase sound levels adjacent to the roadways that are used for this purpose. As decommissioning proceeds, noise from observatory HVAC equipment would diminish, as would noise from vehicles that presently support observatory operations.

Noise from non-observatory vehicles would probably continue and not diminish as quickly as that from the observatories themselves so long as the summit area continues to contain sufficient astronomical facilities to make it a popular tourist destination. Once the observatories close and UH is no longer maintaining the summit roadway, vehicular noise is expected to decrease sharply as only a few 4-wheel drive vehicles would be present. In the absence of vehicles in the area, wind would be the principal noise source in the summit area.

The EIS will provide a qualitative discussion of the extent to which sound levels will decrease under the No Action Alternative. It will use information from existing documents to characterize the residual noise level that will exist during the interim period while the current uses continue and then are decommissioned.

4.6.2.2 <u>Action Alternatives</u>

Approval of either of the Action Alternatives will allow for the continuation of existing uses, and in the course of normal operations the observatories would continue to produce approximately the same amount of noise as is presently the case. Because these alternatives allow for the continued use of existing facilities for a longer period of time than the No Action alternative, the slightly elevated sound levels that occur close to existing observatories has the potential to continue. Moreover, these alternatives also carry with them the potential for periods of increased construction noise as a result of equipment additions or facility reconstruction. The EIS will contain a brief discussion of the sound level changes that could result from these activities. It will also address the effect that maintaining vehicular access to the summit is likely to have on sound levels.

4.7 VISUAL AND AESTHETIC RESOURCES

4.7.1 POTENTIAL MECHANISMS OF RESOURCE IMPACT

Visual impacts are generally related to the placement of structures on Maunakea of sufficient size to be visible from inhabited areas of the island (e.g. Hilo, Waimea). Also, the disturbance and alteration of pu`u, through activities such as grading, roadway construction, and the creation of trails, can have an effect on the visual environment of Maunakea when viewed from within the region.

4.7.2 POTENTIAL VISUAL AND AESTHETIC EFFECTS TO BE DISCUSSED

The discussion in the EIS will be based on existing information, including the CMP and previously prepared environmental disclosure documents. Because it does not entail the construction of substantial new structures, visual simulations will be limited to comparisons between existing views of the observatories and the area's likely appearance once the facilities have been decommissioned and site restoration activities are completed.

4.7.2.1 No Action Alternative

Under the No Action Alternative, the existing visual environment in the summit area would remain for a period of time. Decommissioning activities would result in short periods during which construction activity would be underway. During these periods heavy equipment would be present on one or more observatory sites and earthwork would be conducted during daylight hours. The EIS will discuss the extent to which restoration activities will temporarily alter the visual environment of the summit region and the areas from which the existing facilities and sites are visible. It will also address the extent to which the restoration activities will remove the visual evidence of the observatory use and the extent to which visual evidence of that activity will remain.

Once returned to DLNR management, the only activities in the summit area will be those that are permissible with applicable rules. No activities or uses having a pronounced visual footprint are anticipated, and the limited accessibility of the summit region will keep the number of people who see the restored area to a minimum. The EIS will describe the general character of the "re-naturalized environment", but it will not attempt to quantify these changes.

4.7.2.2 <u>Action Alternatives</u>

Approval of either of the Action Alternatives will allow for the continuation of existing uses, and the current observatories would continue to be a part of the visual environment until they are decommissioned. While there would be no expansion of astronomical uses into areas not already used for that purpose (other than the planned TMT project), UH anticipates that existing observatories could be reconstructed in order to accommodate more modern equipment or that one or more observatory sites could be reused (i.e., recycled). At the present time UH believes that any such reuse would entail activities and facilities of a scale commensurate with those now present. In any event, detailed plans would need to be submitted and approved by the BLNR prior to any such major reconstruction. The EIS will describe why the kinds of facilities that would be present within Lots A, B, and C during the term of the authorization are likely to be similar to those already in place and discuss the way in which these facilities would affect the visual environment.

4.8 CULTURAL RESOURCES

4.8.1 POTENTIAL MECHANISMS OF RESOURCE IMPACT

The principal threats to cultural practices involving Maunakea stem from the potential degradation of the natural environment resulting from human activity and construction, as well as possible reductions in access to the summit area for cultural practitioners. Beneficial and adverse impacts to historic properties and the overall cultural landscape, addressed in Section 4.9, would have parallel, secondary impacts on cultural practices.

4.8.2 POTENTIAL EFFECTS OF THE ALTERNATIVES

The discussion of potential effects in the EIS will be based on existing information and a CIA to be prepared specifically for the proposed action. Past studies have documented that the construction of the Mauna Kea Access Road and summit area observatories have had both beneficial and adverse effects on cultural practices. Improved access to the summit area for

cultural practitioners has resulted from past development. That same development has degraded the natural environment in which cultural practices occur. Management programs under the CMP are improving the awareness of and respect afforded to cultural practices by visitors and employees.

4.8.2.1 <u>No Action Alternative</u>

Under the No Action Alternative, the previously documented beneficial and adverse effects on cultural practices would continue for a period of time. Some temporary, adverse effects would be associated with future decommissioning activities. The environmental setting for cultural practices in the summit area would be expected to improve as facilities are decommissioned, with most or all currently developed areas eventually returning to a naturalappearing condition that is more conducive to cultural practices. However, this benefit would be somewhat offset by the loss of education and enforcement activities that currently help reduce improper alteration of the cultural landscape and decrease inappropriate and illegal behavior by visitors.

After the return of leased lands to DLNR, access to the summit area would be expected to diminish for all cultural and recreational activities. The extent to which access would be reduced will be further evaluated in the EIS along with its possible impacts on cultural practices.

4.8.2.2 <u>Action Alternatives</u>

Under both Action Alternatives, existing beneficial and adverse impacts on cultural practices would continue for an extended period. Some temporary, adverse effects would be associated with future decommissioning and recycling construction, which are considered disruptive to cultural practices in the vicinity of the construction. Permanent decommissioning of currently developed areas would eventually improve the natural appearance of those locations, making them more conducive to cultural practices.

Continued maintenance of the Mauna Kea Access Road by OMKM will ensure that access to the summit areas does not diminish for cultural practitioners. The EIS will also discuss how continued implementation and improvement of cultural resource protection programs under the CMP is anticipated to improve and maintain the environment for cultural activities.

4.9 ARCHAEOLOGICAL, HISTORIC, AND CULTURAL RESOURCES

4.9.1 POTENTIAL MECHANISMS OF RESOURCE IMPACT

The major threats that can lead to the degradation of archaeological sites, historic properties, and the overall cultural landscape, including burials, include visitor disturbance, damage from off road vehicles, ground disturbing activities (construction, maintenance, and emergency procedures), scientific research, debris, and lack of enforcement of existing rules and policies. Because none of the alternatives being considered involve development of new sites, the potential for adverse impact on historic resources is much more limited than would be the case if extensive new facilities were proposed.

4.9.2 POTENTIAL EFFECTS OF THE ALTERNATIVES

The discussion in the EIS will be based on existing information, including the CMP and previously prepared environmental disclosure documents. Because construction of new structures is not inherent in any of the alternatives, the discussion will be focused on the uses that will continue under each alternative and their potential to affect these resources.

4.9.2.1 <u>No Action Alternative</u>

Under the No Action Alternative, the existing effects on archeological, historic, and cultural resources would continue to occur for a period of time. Decommissioning would require the temporary use of heavy equipment to disassemble the existing structures and perform activities associated with site restoration. The EIS will discuss how decommissioning activities may increase the potential for impacts to these resources, but also discuss the fact that such activities would occur in areas that have already been disturbed and that best management practices would reduce the potential impact.

Once returned to DLNR management, the only activities in the summit area will be those that are permissible within the Forest Reserve and Conservation District. Recreational and research activities would be permitted as appropriate. These activities have a relatively low opportunity for impact to archaeological, historic, and cultural resources; however, there would be comparably little visitor education or ranger program to inform visitors of the presence of the resources and how to avoid impacts to them. If off-trail hiking continues to occur in the summit area, there is the potential to impact these resources, and this potential could be greater if use of existing trails dwindles and the existing disturbed paths are not as easy to follow.

The EIS will describe the relative potential impacts to the resources during the two management paradigms that would occur under the No Action Alternative.

4.9.2.2 <u>Action Alternatives</u>

Approval of either of the Action Alternatives will allow for the continuation of existing uses, which includes the implementation of the CMP and its efforts to minimize and avoid impacts to the archaeological, historic, and cultural resources through visitor education and the ranger program, among other efforts. Because neither of the two action alternatives would result in disturbance of currently undisturbed areas, the potential for impact to these resources is significantly reduced; however, potential recycling of a currently utilized site may require modifying the existing foundations, which could result in native material movement within the previously disturbed areas.

Alternative 2, the continued use of the reduced area, would result in over 10,000 acres of the current MKSR being returned to DLNR control and management as part of the forest reserve system; therefore, UH's CMP would no longer be in effect for that area. Historic resource surveys and management performed by UH per the CMP would not occur unless DLNR obtained funding for a similar program in the returned area. The potential adverse effects of this reduction in management action would be tempered relative to the No Action Alternative due to the continuation of UH's management actions, including visitor education, in the reduced area.

The EIS will contain a brief discussion of the reasons for the minimized potential for significant adverse effects on Maunakea's archaeological, historic, and cultural resources. The discussion will include information related to the best management practices that will be used to minimize the potential for impacts by staff and visitors.

4.10 TRANSPORTATION FACILITIES

4.10.1 POTENTIAL METHODS OF RESOURCE IMPACT

The existing transportation system on Maunakea is generally threatened by the weather and is related to the portions that are not paved. Regular maintenance is required to keep the road in drivable condition. High winds and storms, including their aftermath such as melting snow, can create unsafe conditions on the mountain's roadways through erosion and runoff.

4.10.2 POTENTIAL EFFECTS OF THE ALTERNATIVES

4.10.2.1 <u>No Action Alternative</u>

Under the No Action Alternative, the existing observatory operations would continue until the end of 2033, at the latest. Observatory personnel would continue to travel to the summit area, along with people that would access the area for recreational, cultural, and other uses and the roadways would be regularly maintained. Decommissioning/site restoration would involve a substantial amount of heavy vehicle traffic on the Maunakea Summit access road. Regular UH-led maintenance of the roadways would cease after the expiration of the lease. DLNR would reduce the level of maintenance on the existing roadway between Halepōhaku and the summit to the level given to roads across other unimproved lands in Forest Reserves and other unencumbered state property. This means that beginning in January 2034 these roads would likely become unusable during the winter, would be reduced to 4-wheel drive only use during all seasons very shortly thereafter, and would become impassible to all vehicles in a matter of years.

4.10.2.2 <u>Action Alternatives</u>

Approval of either of the Action Alternatives will allow for the continuation of existing uses, and the current roadways would continue to be regularly maintained and traveled. There are no new roadways planned as part of either of the Action Alternatives. Observatory personnel and other users would continue to use the roadways to access the summit area. There are no projects or other changes in uses at the summit area that would result in any substantial changes to the level of traffic using these roadways.

The EIS will describe the current roadways that are present in the study area and why it is likely that they will remain similar to their existing state during the term of a new land authorization. The EIS will also include discussion regarding the level of traffic on these roadways and why that, too, is likely to remain unchanged.

4.11 EXISTING INFRASTRUCTURE

4.11.1 ELECTRICAL POWER AND TELECOMMUNICATIONS SYSTEMS

4.11.1.1 <u>Potential Methods of Resource Impact</u>

The existing power and telecommunications infrastructure that serves Maunakea faces minimal threat from the severe weather that can occur in the summit area because it is buried.

4.11.1.2 Potential Effects of the Alternatives

4.11.1.2.1 <u>No Action Alternative</u>

Under the No Action Alternative, the currently authorized observatories would continue to operate for a period of time. Some observatories would likely be decommissioned prior to the end of the current lease in 2033. The level of electrical power required for the observatories would therefore increase when the TMT Observatory is goes into operation and then decrease as observatories are decommissioned and disconnected. At the end of the current lease, the infrastructure would be unused but would remain in underground conduits; to minimize disturbance, underground infrastructure would generally be left as-is. Service to the area would be turned off to minimize the potential for any accidents, such as electrical fires.

4.11.1.2.2 Action Alternatives

Approval of either of the Action Alternatives would allow the current infrastructure to continue to be used and maintained. There is the potential for some observatories to be modernized, which could result in changes in the energy requirement and overall amount of electricity required for the summit area, but the direction of change is likely to be downward (i.e., less electrical energy use) and would not require any further upgrading of the overall infrastructure.

The EIS will describe the current electrical and telecommunications systems that serve the summit area and discuss why the level of electricity used by the observatories is likely to remain the same or decrease during the term of a new land authorization.

4.11.2 SOLID WASTE GENERATION, COLLECTION, AND DISPOSAL

4.11.2.1 Potential Methods of Resource Impact

If not properly managed litter and larger fugitive trash would impact the visual aesthetics of the UH Management Area and degrade the landscape. The high winds that frequently occur in the summit region can exacerbate the problem by spreading unattended waste/material over a large area and blowing away materials that people feel are safe. Solid waste may interfere with deposition of food resources in the aeolian ecosystem, shade out vegetation, and damage geological resources upon impact. Food waste may provide a resource to support pest species and predators of native biota. Collection of debris is also of concern as the removal activity may do more harm than the actual debris if people or vehicles crush cinder in sensitive habitats (Howarth et al. 1999). The main activities and users that produce solid waste include:

• Observatories and support facilities (trash);

- Construction (materials);
- Recreational users (litter, snow-play debris); and
- Commercial tour groups (litter).

4.11.2.2 <u>Potential Effects of the Alternatives</u>

4.11.2.2.1 <u>No Action Alternative</u>

Under the No Action Alternative, the existing CMP-guided management of solid waste would continue for a period of time. Decommissioning would result in the generation of large amounts of materials that would either be recycled or disposed of as solid waste. The EIS will discuss how decommissioning activities may increase the potential for solid waste to affect the UH Management Area but outline how best management practices would minimize the potential for effects.

Once returned to DLNR management, the only activities in the summit area that would potentially generate solid waste would likely be recreational users and cultural practices. These activities typically generate a relatively small volume of solid waste; however, in the alpine environment even small volumes of waste can accumulate in wind sheltered areas and in the vicinity of cultural offering sites and impact the visual aesthetics. Under DLNR management there would be no ranger program, no monitoring program, nor regular trash collection efforts to the control the solid waste that would accumulate.

The EIS will describe the relative potential impacts associated with solid waste during the two management paradigms that would occur under the No Action Alternative.

4.11.2.2.2 <u>Action Alternatives</u>

Approval of either of the Action Alternatives will allow for the continuation of existing uses, and the current CMP solid waste management system would remain in place. Decommissioning, facility modifications, and site recycling would have the potential to periodically increase the volume of solid waste generated. No new activities generating solid waste are envisioned to occur. The EIS will contain a brief discussion of the reasons for the absence of the potential for significant adverse effects on solid waste creation or management, which will include the implementation of the CMP-based best management practices related to solid waste management and fugitive trash.

4.12 EMPLOYMENT AND ECONOMIC ACTIVITY

4.12.1 POTENTIAL METHODS OF RESOURCE IMPACT

The loss of direct employment associated with astronomical uses and associated indirect and induced employment would have an adverse impact on the economy of the Island of Hawai`i and the State of Hawai`i. Direct employment in this case would be considered those that manage, maintain, and operate the individual observatories; those employed by OMKM and MKSS; and certain positions within UH. Indirect employment is created when jobs are created in other sectors as a result astronomical activities, such as maintenance during operation and construction during decommissioning. Induced employment results from an overall expansion of the regional economy as a result of the infusion of capital from a given

sector of the economy, in this case astronomy. The tour operators that visit the summit region are another example of indirect employment associated with astronomical operations. A decrease in direct employment or capital investment within the astronomy sector of the economy would have an adverse effect on other sectors of the economy due to the loss of indirect and induced employment.

4.12.2 POTENTIAL EFFECTS OF THE ALTERNATIVES

4.12.2.1 <u>No Action Alternative</u>

Under the No Action Alternative, the existing level of direct employment would continue for a period of time but investments in capital improvements would quickly start to drop off, which would decrease indirect employment levels. Decommissioning would mean the immediate loss of most direct employment and eventual total loss of all direct employment; however, it would temporarily increase the indirect employment. Ultimately the astronomy sector of the economy would be eliminated within the County of Hawai`i; this would be a significant adverse impact to employment opportunities within the County.

Once returned to DLNR management there would be an opportunity for DLNR to work with a new operator for the Halepōhaku facilities. It is not known what operations would be interested in the Halepōhaku facilities, but an eco-tourism type of operation or some alternative use associated with the high altitude or the unique resources present nearby may be considered. Such an operation would provide some direct employment and associated indirect and induced employment; however, it would likely be minor relative to the astronomy sector.

The EIS will discuss the adverse effects associated with the loss of the astronomy sector of the economy in quantitative terms and the potential benefits of the potential Halepōhaku alternative use in qualitative terms.

4.12.2.2 <u>Action Alternatives</u>

Approval of either of the Action Alternatives would allow for the continuation of existing uses, and the current employment levels related to the astronomy uses would generally remain, along with the associated economic activity related to astronomy sector of the economy. Granting UH's request would not cause or lead to any activities that have the potential to adverse effect the socioeconomic environment of Hawaii Island.

The EIS will outline the benefits of the astronomy sector of the economy for the Island of Hawai`i and contain a brief discussion of the reasons for the absence of the potential for significant adverse effects on the socioeconomic environment.

4.13 PUBLIC SERVICES AND PUBLIC FACILITIES

4.13.1 POTENTIAL METHODS OF RESOURCE IMPACT

These services and facilities generally do not face any potential threats, other than issues with funding. Because they are generally publicly-operated many of them rely on funding through taxes collected by various levels of government. Other threats could relate to misuse and

abuse, such as graffiti at parks; such impacts generally don't affect the use of the facilities, but rather their setting and users' potential enjoyment of them.

4.13.2 POTENTIAL EFFECTS OF THE ALTERNATIVES

4.13.2.1 <u>No Action Alternative</u>

Public services and facilities, such as fire and police services and parks, would continue much as they are today with the exception of the UH Management Area being returned to DLNR control when the existing lease expires. The transition to DLNR would result in the cessation of the OMKM-managed ranger program, which provides numerous public services within the UH Management Area, among many other CMP-related resource management efforts. Other services and facilities provided by UH would also be discontinued, including the VIS and sanitation facilities/services in the summit region. Other parties could assume responsibility for some or all of these, thereby mitigating the potential adverse effect of the reduced UH funding. However, at this time no successors have been identified.

Local community oversight of UH management that occurs via the MKMB and Kahu Kū Mauna would cease in 2033. DLNR resources would manage the area as available with oversight by Division administrators and ultimately the BLNR.

The UH system, particularly UH Hilo and UH Mānoa, would be adversely affected by the loss of the research opportunities provided by the observatories on Maunakea and the loss of research grants associated with those opportunities. The loss of such a successful and world-renowned program within UH would reduce UH's attractiveness to potential students and faculty. The EIS will discuss the adverse effects associated with the loss of astronomy-related research and grants to the UH system in both quantitative and qualitative terms.

4.13.2.2 <u>Action Alternatives</u>

Approval of either of the Action Alternatives will allow for the continuation of existing uses, including the operation of facilities at Halepōhaku. It would also allow for the continuation of community-based oversight of management and operation of other services and facilities, such as the ranger program and VIS.

Granting UH's request will not cause or lead to any activities that have the potential to affect public services or facilities on Maunakea. Neither do they entail activities that will require or lead to substantial changes to any existing public services or facilities. Hence, there are no mechanisms through which either of the action alternatives could have significant direct or indirect effects on public services or facilities.

The EIS will contain a brief discussion of the reasons for the absence of the potential for significant adverse effects on public services and facilities.

4.14 LAND USE PLANS, POLICIES, AND CONTROLS

4.14.1 POTENTIAL METHODS OF RESOURCE IMPACT

A number of State land use plans, policies, and controls are relevant to the MKSR, Halepōhaku, and surrounding areas. They include the Hawai`i State Plan, the State Land Use Law (and related Conservation District Use Regulations), the State's overall Environmental

Policy, and the Coastal Zone Management (CZM) Program. The existing facilities and the facilities that UH anticipates being present if it is granted the authorization it is seeking are consistent with all existing land use regulations and controls (e.g., the State Land Use Law, the Conservation District Regulations, and the County of Hawai`i Zoning Ordinance). The Hawai`i State Plan, the Hawai`i County General Plan, the Hawai`i Coastal Zone Management Program (among others) contain policies related to the kinds of land uses and activities believed to be beneficial to the people of Hawai`i. The continuation or cessation of astronomical research on Maunakea has a bearing on the extent to which the goals and objectives established in these plans are likely to be achieved.

4.14.2 POTENTIAL EFFECTS OF THE ALTERNATIVES

4.14.2.1 <u>No Action Alternative</u>

The No Action Alternative would result the observatories being decommissioned gradually as the end of the current lease approached. In its 2018 discussions with UH, DLNR indicated that once surrendered by UH the MKSR would be redesignated to Forest Reserve. Hence, the way in which the land in the summit region and the area around Halepōhaku would be used would be transformed relative to present conditions.

The land use plans, policies, and controls would remain as they are today, unless future legislative or executive actions are taken to modify them. Alternative uses or similar uses by other parties could occur should they be approved following appropriate review in compliance with applicable land use plans, policies, and controls, but it is not possible to speculate on what these might be, and any such uses that might be established would be approved only following appropriate public review and decision-making by the regulatory authorities.

The No Action Alternative would not result in a modification of the land use plans, policies, and controls. It would, however, lead to the termination of astronomical research activities that policies in certain plans seek to promote. The EIS will discuss these implications.

4.14.2.2 <u>Action Alternatives</u>

The proposed action does not require the modification of any current land use plans, policies or controls.⁵⁸ The existing uses have previously been found to comply with the existing land use plans, policies, and controls. Approval of either of the Action Alternatives will allow for the continuation of uses that are consistent with existing land use plans, policies, and controls, including those that encourage the promotion of scientific research on the mountain.

Land uses changes that would occur under this alternative include the decommissioning of some existing observatories. No new areas would be developed, and some areas would be restored in accordance with the approved Decommissioning Plan.

The EIS will discuss the extent to which the uses that would continue if the authorization is granted are consistent with all of the applicable public plans, policies, and controls.

⁵⁸ Under Alternative 2 UH would ask the BLNR to establish an easement over certain lands that are removed from the MKSR to ensure that uses do not take place on the surrendered land during the term of the lease that would degrade the value of the summit for astronomical research. This would not, however, take the form of a land use control.

5 DETERMINATION

5.1 DETERMINATION CRITERIA

As noted in Section 1.1.3, UH's request requires environmental impact assessment in compliance with HRS Chapter 343. HAR §11-200-11.2 establishes procedures for determining if an environmental assessment (EA) is sufficient or if an EIS should be prepared for actions that may have a significant effect on the environment. HAR §11-200-12 lists the following criteria to be used in making such a determination. An EIS is required if the proposed project:

- Involves an irrevocable commitment to loss or destruction of any natural or cultural resource;
- Curtails the range of beneficial uses of the environment;
- Conflicts with the State's long-term environmental policies or goals and guidelines as expressed in Chapter 344, HRS, and any revisions thereof and amendments thereto, court decisions, or executive orders;
- Substantially affects the economic or social welfare of the community or State;
- Substantially affects public health;
- Involves substantial secondary impacts, such as population changes or effects on public facilities;
- Involves a substantial degradation of environmental quality;
- Is individually limited but cumulatively has considerable effect upon the environment or involves a commitment for larger actions;
- Substantially affects a rare, threatened, or endangered species, or its habitat;
- Detrimentally affects air or water quality or ambient noise levels;
- Affects or is likely to suffer damage by being located in an environmentally sensitive area such as a flood plain, tsunami zone, beach, erosion-prone area, geologically hazardous land, estuary, fresh water, or coastal waters;
- Substantially affects scenic vistas and view planes identified in county or state plans or studies; or
- Requires substantial energy consumption.

5.2 CHAPTER 343 HRS DETERMINATION

Issuance of a new land authorization would allow astronomical uses to continue for a substantially longer period than would be the case if it was not granted. The proposed action has the potential to substantially affect the economic welfare of the community. UH's and its sublessees' uses would continue on lands that are habitat for rare species. They also affect scenic vistas and view planes identified in county or state plans. In view of this, UH has, in consultation with the DLNR, determined that the proposed action could have potentially

DETERMINATION

significant impacts and that these should be evaluated and discussed by preparing an environmental impact statement in accordance with Chapter 343 and HAR 11-200.

6 DISTRIBUTION

UH will distribute this EISPN to the individuals and organizations listed below and request their comments on the proposed scope of the analysis and on the completeness of the alternatives that it proposes to evaluate. It will provide a limited number of loan copies of this document to libraries.

- County of Hawai'i
 - Office of the Mayor
 - Department of Environmental Management
 - Fire Department
 - Department of Parks and Recreation
 - Planning Department
 - Police Department
 - Department of Public Works
 - Department of Research and Development
 - Department of Water Supply
- State Agencies
 - Office of the Governor
 - Department of Agriculture
 - Department of Accounting & General Services (2 copies)
 - Department of Business, Economic Development, & Tourism (DBEDT, 3 copies)
 - DBEDT Energy Office
 - DBEDT Office of Planning
 - Department of Defense
 - Department of Education
 - Department of Hawaiian Home Lands
 - Department of Health (3 copies)
 - Department of Human Services
 - Department of Labor and Industrial Relations
 - Department of Land & Natural Resources (5 copies)
 - DLNR Historic Preservation Division
 - Department of Transportation
 - Office of Hawaiian Affairs
 - UH Environmental Center
 - UH Water Resources Research Center
- Federal Agencies
 - US Army Corps of Engineers

- US Geological Survey
- US Fish and Wildlife Service
- US National Marine Fisheries Service
- US National Park Service
- US Natural Resources Conservation Service
- US Federal Aviation Administration
- US EPA Pacific Islands Office
- National Aeronautics and Space Administration
- News & Media
 - Honolulu Star Advertiser
 - Hawai'i Tribune Herald
 - West Hawai'i Today
- Local Utilities
 - Hawaiian Telcom
 - Hawai'i Electric Light Company
 - Hawai'i Gas
- Libraries and Depositories
 - DBEDT Research Division Library
 - Hawai'i State Library, Hawai'i Documents Center
 - Legislative Reference Bureau
 - UH Thomas H. Hamilton Library
 - UH Hilo Edwin H. Moʻokini Library
 - Hilo Public Library
 - Kailua-Kona Public Library
 - Kealakekua Public Library
 - North Kohala Public Library
- Elected Officials
 - U.S. Senator Mazie Hirono
 - U.S. Senator Brian Schatz
 - US Representative Tulsi Gabbard
 - US Representative Colleen Hanabusa
 - State Senator Kaialii Kahele
 - State Senator Russell Ruderman
 - State Senator Josh Green
 - State Senator Lorraine Inouye
 - State Representative Mark Nakashima

DISTRIBUTION

- State Representative Chris Todd
- State Representative Richard Onishi
- State Representative Joy San Buenaventura
- State Representative Richard Creagan
- State Representative Nicole Lowen
- State Representative Cindy Evans
- County Councilmember Valerie Poindexter
- County Councilmember Aaron Chung
- County Councilmember Susan L.K. Lee Loy
- County Councilmember Eileen O'Hara, Ph.D.
- County Councilmember Jen Ruggles
- County Councilmember Maile David
- County Councilmember Dru Kanuha
- County Councilmember Karen Eoff
- County Councilmember Herbert M. Richards III
- OtherParties
 - Mauna Kea Anaina Hou
 - Kealoha Pisciotta
 - Clarence Kukauakahi Ching
 - Flores-Case 'Ohana
 - Deborah J. Ward
 - Paul Neves
 - KAHEA: The Hawaiian Environmental Alliance
 - Perpetuating Unique Educational Opportunites, Inc.
 - Mehana Kihoi
 - Chase Michael Kahoʻokahi Kanuha
 - Joseph Kuali'I Lindsey Camara
 - Jennifer Leina'ala Sleightholm
 - Maelani Lee
 - Richard Maele DeLeon
 - Cindy Freitas
 - William Freitas
 - Temple of Lono
 - Kalikolehua Kanaele
 - Stephanie-Malia:Tabbada
 - Tiffnie Kakalia
 - Glen Kila

- Dwight Vicente
- Brannon Kamahana Kealoha
- TMT International Observatory
- W. M. Keck Observatory
- Canada-France-Hawai'i Telescope
- National Astronomical Observatory of Japan
- Gemini Observatory
- Association of Universities for Research in Astronomy
- East Asian Observatory
- Smithsonian Astrophysical Observatory
- Long Baseline Observatory

7 REFERENCES

- Aldrich, P. 2005. "Biological information for Mauna Kea." Prepared for the Office of Mauna Kea Management by Patrick Aldrich, Zoology Department, University of Hawai`i Honolulu, HI.
- Alexander, W.D. 1892. "The Ascent of Mauna Kea, Hawaii." The Hawaiian Gazette 27(38):7.
- Allen, Melinda Sue. 1981 An Analysis of the Mauna Kea Adze Quarry Archaeobotanical Assemblage. Master's thesis, University of Hawai`i.
- Banko, P. C., P. T. Oboyski, J. W. Slotterback, S. J. Dougill, D. M. Goltz, L. Johnson, M. E. Laut and T. C. Murray. 2002. "Availability of food resources, distribution of invasive species, and conservation of a Hawaiian bird along a gradient of elevation." *Journal of Biogeography* 29(5-6): 789-808.
- Banks, R. C., C. Cicero, J. L. Dunn, A. W. Kratter, P. C. Rasmussen, J. V. Remsen, Jr., J. D. Rising and D. F. Stotz. 2002. "Forty-third supplement to the American Ornithologists' Union Checklist of North American Birds." *Auk* 119(3): 897-906.
- Barnes, J. E. 2008. Personal communication from J. Barnes, Director, NOAA Mauna Loa Observatory regarding collection of air quality information Colleen Bergmanis SRGII.
- Barrere, Dorothy B., Mary Kawena Pukui, & Marion Kelly. 1980. Hula: Historical Perspectives. Pacific Anthropological Records No. 30, Department of Anthropology, Bernice Pauahi Bishop Museum, Honolulu.
- Bonk, William J. 1986. "An Archaeological Survey at the Middle Level, Southern Flank of Mauna Kea, Hawaii." *Papers in Ethnic & Cultural Studies* 86-2.
- Borthwick, Douglas F., and Hallett H. Hammatt. 1990. Archaeological Reconnaissance Survey of the Proposed Galileo Telescope Sites C and D, Summit of Mauna Kea, Hawaii Island, Hawaii (TMK 4-4-015:09). Prepared for MCM Planning.
- Bowdler, Sandra. 1977. "Archaeological Significance as a Mutable Quality." In Site Surveys and Significance Assessment in Australian Archaeology, edited by Sharon Sullivan and Sandra Bowdler, pp. 1-9. [Proceedings of the 1981 Springwood Conference on Australian Prehistory]. Department of Research, Research School of Pacific Studies, The Australian National University, Canberra.
- Brown, J. M. 2008. Personal communication from Jackie Brown, Grinnell College, to Jennifer Garrison, SRGII, regarding Tephritid fly species on Mauna Kea.
- Buck, Sir Peter. 1957. Arts and Crafts of Hawaii. Bernice P. Bishop Museum Special Publication 45. Honolulu.
- Burnett, Kimberly, Inna Cintina, and Christopher Wada. August 28, 2014. *The Economic Impact of Astronomy in Hawai*'*i*. Prepared by University of Hawai'i Economic Research Organization (UHERO). Honolulu, HI.
- Char, W. P. 1985. Botanical survey for the proposed temporary construction camp housing at Hale Pohaku, Mauna Kea, Island of Hawaii.
- Char, W. P. 1990. Botanical Survey, JNLT and Associated Facilities for the Proposed Japanese National Large Telescope, Mauna Kea, Hawai'i. Prepared for MCM Planning Honolulu, HI.
- Char, W. P. 1999a. "Botanical Resources, Hale Pohaku Mid Elevation Facilities." Appendix G of Group 70. 2000. *Mauna Kea Science Reserve Master Plan*. Honolulu, HI.
- Char, W. P. 1999b. "Botanical Resources, Mauna Kea Summit." Appendix G of Group 70. 2000. *Mauna Kea Science Reserve Master Plan*. Honolulu, HI.

- Cleghorn, Paul Lodge. 1982. The Mauna Kea Adze Quarry: Technological Analyses and Experimental Tests. Unpublished Doctoral Dissertation, University of Hawai`i.
- Cole, F. R., A. C. Medeiros, L. L. Loope and W. W. Zuehlke. 1992. "Effects of the Argentine Ant on Arthropod Fauna of Hawaiian High-Elevation Shrubland." *Ecology* 73(4): 1313-1322.
- Collins, S. and P.C. McCoy. July 2014. *Final Report, Burial Treatment Plan for Burial Sites in the Mauna Kea Science Reserve and Mauna Kea Access Road Corridor,*
- Conant, S., M. Hadfield, P. Aldrich, D. Barshis, N. Bustos, T. Daly-Engel, J. Eble, H. Eijzenga, J. Eijzenga, K. Hall, E. Huppman, K. Page, D. Reding, A. Stompert, N. Sugii, A. Whitehead and N. Yeung. 2004. *Mauna Kea Biological Resources Management Plan*. Department of Zoology, University of Hawai`i Honolulu, HI.
- Cordy, Ross. 1994. A Regional Synthesis of Hamakua District Island of Hawai`i. Department of Land and Natural Resources, Historic Preservation Division.
- County of Hawai'i. 2005. County of Hawaii General Plan. Hilo, HI.
- County of Hawai'i. 2009. Final Integrated Resources and Solid Waste Management Plan Update: The Path to Zero Waste.
- County of Hawai`i, November 7, 2014. A Guide to Public Parks. http://records.co.hawaii.hi.us/ Weblink8/ 1/doc/70688/Page1.aspx
- da Silva, S. C. 2006. Climatological analysis of meteorological observations at the summit of Mauna Kea. Physics Department, University of Lisbon: 77 p.

——. 2012. High Altitude Climate of the Island of Hawai'i. UH Department of Meteorology, Master of Science Thesis.

- Desha, Steven L. 2000. Kamehameha and His Warrior Kek!haupi`o. Kamehameha Schools Press. Honolulu.
- de Silva, Kihei, and Mapuana. 2006. E Ho` ka Nani I Mana. Ka`iwakiloumoku-Hawaiian Cultural Center, University of Hawai`i at Mānoa. 8/2/2007. http://hccp.ksbe.edu/kaleinamanu/8-ehoikanani. php.
- Ehlmann, B., R. E. Arvidson, B. L. Joliff, S. S. Johnson, B. Ebel, N. Lovenduski, J. D. Morris, J. A. Byers, N. O. Snider and R. E. Criss. 2005. "Hydrologic and isotopic modeling of alpine Lake Wai'au, Mauna Kea, Hawaii." *Pacific Science* 59(1): 1-15.
- Eiben, J. 2008. Personal communication from Jesse Eiben, University of Hawaii, to Jennifer Garrison, SRGII, regarding current wēkiu bug study.
- Eiben, J. and D. Rubinoff. 2014. "Application of Agriculture-Developed Demographic Analysis for the Conservation of the Hawaiian Alpine Wēkiu Bug." *Conservation Biology*, 28: 1077–1088. doi:10.1111/cobi.12315
- Emory, Kenneth P. 1938. "The Adz Makers of Mauna Kea." Paradise of the Pacific 50 (4):21-22.
- Englund, R.A., D.J. Preston, A.E. Vorsino, S. Meyers, and L. L. Englund. 2009. Results of the 2007–2008 Invasive Species and Wekiu Bug (Nysius wekiuicola) Surveys on the Summit of Mauna Kea, Hawai`i Island. April 2009 Draft Report. Hawaii Biological Survey Report prepared for the Office of Mauna Kea Management. 73 pp.
- Gagné, W. C. and L. W. Cuddihy. 1990. *Manual of the Flowering Plants of Hawai'i*. W. L. Wagner, D. R. Herbst and S. H. Sohmer. Honolulu, Bishop Museum Press: 45-114.
- Gerrish, Grant. 2013. Botanical Baseline Survey (2011) of the University of Hawaii's Managed Lands On Mauna Kea. Prepared for the Office of Mauna Kea Management.

- Gilbertson, R. L., D. E. Desjardin, J. D. Rogers and D. E. Hemmes. 2001. "Fungi from the Māmane-Naio vegetation zone of Hawaii." *Fungal Diversity. An International Journal of Mycology* 6: 35-68.
- Group 70 International. 1999. *Mauna Kea Science Reserve Master Plan: Final Environmental Impact Statement* (Vol. I & Vol. II). Prepared for the University of Hawai`i. Honolulu, HI.
- Group 70 International. 2000. *Mauna Kea Science Reserve Master Plan*. Adopted by the University of Hawaii Board of Regents on June 16, 2000. Prepared for the University of Hawai'i. Honolulu, HI.
- Hadway, L. J. 2008. Personal communication from Lisa Hadway, DLNR, to Jennifer Garrison, SRGII, regarding conditions at Ice Age NAR and MKSR.
- Hammatt, H.H. April 2010. Archaeological Inventory Survey for the Thirty-Meter-Telescope (TMT) Observatory Project, Maunakea, Ka'ohe Ahupua'a, Hāmākua District, Hawai'i Island (TMK: [3] 4-4-015:009 por.). Cultural Surveys Hawai'i. Kailua, HI.
- Hammatt, Hallett, and Douglas Borthwick. 1988. Archaeological Reconnaissance of Two Proposed Antenna Sites for the National Radio Astronomy Observatory, Mauna Kea, Hawai`i. Cultural Surveys Hawai`i. Honolulu, HI.
- Hammatt, Hallett H., and David W. Shideler. 2002. Data Recovery Report for Two Archaeological Lithic Scatters, Sites 50-10-23-10,310 and 50-10-23-10,311 at The Pu'u Kalepeamoa Complex, Hale Pohaku, Ka'ohe Ahupua'a, Mauna Kea, Hawaii Island (TMK 4-4-15:12). Prepared for The Institute of Astronomy, University of Hawai'i. Cultural Surveys Hawai'i. Honolulu, HI.
- Hartt, C. E. and M. C. Neal. 1940. "The plant ecology of Mauna Kea, Hawaii." *Ecology* 21(2): 237-266.
- Hawaiian Electric Companies. 2016. PSIP Update Report: December 2016. (Power Supply Improvement Plans associated with PUC Docket No. 2014-0183). December 23, 2016.
- HDOT (State of Hawai'i Department of Transportation) 2011. *Hawai'i Island Commercial Harbors* 2035 Master Plan Update. Honolulu, HI.
- HDOT (State of Hawai`i Department of Transportation) 2012. Final Environmental Assessment Saddle Road Extension: From Māmalahoa Highway (State Route 190) to Queen Ka`ahumanu Highway (State Route 19) Island of Hawai`i, Districts of South Kohala and North Kona, State of Hawai`i. Project No. DP-HI-0200(5).
- HDOT (State of Hawai'i Department of Transportation) May 2012. Environmental Impact Statement Preparation Notice/Environmental Assessment, Saddle Road Extension: From Māmalahoa Highway (State Route 190) to Queen Ka'ahumanu Highway (State Route 19), Island of Hawai'i, Districts of South Kohala and North Kona, State of Hawai'i. Project DP-HI-0200(5). Honolulu, HI.
- Hess, S. C., P. C. Banko, G. J. Brenner and J. D. Jacobi. 1996. "Tree densities in a subalpine woodland on Mauna Kea, Hawaii." *Proceedings of the Western Association of Fish and Wildlife Agencies: Honolulu Hawaii, July 22 26, 1996*: 225-234.
- Hess, S. C., P. C. Banko, M. H. Reynolds, G. J. Brenner, L. P. Laniawe and J. D. Jacobi. 2001. "Drepanidine movements in relation to food availability in subalpine woodland on Mauna Kea, Hawaii". *Studies in Avian Biology* 22: 154-163.
- Hibbard, Don. 1999. Letter of May 3, 1999 to Dr. Robert McLaren (IfA) Regarding Historic Preservation Review of the Proposed W.M. Keck Outrigger Telescopes Project.
- Howarth, F. G. and S. L. Montgomery. 1980. "Notes on the ecology of the high altitude aeolian zone on Mauna Kea." *Elepaio* 41(3): 21-22.

- Howarth, F. G., G. J. Brenner and D. J. Preston. 1999. "An arthropod assessment within selected areas of the Mauna Kea Science Reserve." Final Report. Prepared for the University of Hawai`i Institute of Astronomy. Appendix J in Group 70. 2000. Mauna Kea Science Reserve Master Plan. Bishop Museum and Pacific Analytics: Honolulu.
- Juvik, J. O. and S. P. Juvik. 1992. "Mullein (Verbascum thapsus): The spread and adaptation of a temperate weed in the montane tropics." *Alien Plant Invasions in Native Ecosystems of Hawai'i: Management and Research*. edited by C. P. Stone, C. W. Smith and J. T. Tunison. Honolulu, University of Hawaii Cooperative National Park Resources Studies Unit, pp 254-270.
- Juvik, S. P. and J. O. Juvik, Eds. 1998. Atlas of Hawai'i. Honolulu, University of Hawai'i Press.
- Kam, Wendell, and Jason Ota. 1983. Archaeological Reconnaissance Survey of Mauna Kea Observatory Powerline: Upper Portions, Mauna Kea, Hamakua, Hawaii. State Historic Preservation Division Office. Prepared for University of Hawaii. On file at State Historic Preservation Office.
- Kamaka`ū, Samuel M. 1961. Ruling Chiefs of Hawaii. Kamehameha Schools Press. Honolulu.
- Kanahele, Pualani K. and Edward .L.H. Kanahele. 1997. A Hawaiian Cultural Assessment of the Proposed Saddle Road Alignments. Project A-AD-6(1). Hilo, HI.
- Kilmartin, Jerome. 1974. "Na Mea o Mauna Kea (Things About Mauna Kea)." *Explorers Journal* 52(1): 12-16.
- King, Thomas F. 2003. "Declaration of Thomas F King, Ph.D." Exhibits A-B in Office of Hawaiian Affairs vs. NASA and University of Hawaii Institute for Astronomy. *Places that Count: Traditional Cultural Properties in Cultural Resource Management*. Altamira Press, Walnut Creek, CA.
- Klein, F. W., A. D. Frankel, et al. 2000. *Seismic-hazard maps for Hawaii*. U.S. Geological Survey Geologic Investigations Series Map I-2724.
- Koehler, R. 2008. Personal communication from R. Koehler, Director, Mauna Kea Observatory Support Services to Colleen Bergmanis, SRGII.
- Langlas, Charles. 1999 Supplement to Archaeological, Historical and Traditional Cultural Property Assessment for the Hawai'i Defense Access Road A-AD-6(1) and Saddle Road (SR200) Project.
- Langlas, Charles, Thomas R. Wolforth, James Head, and Peter Jensen. 1997. Archaeological Inventory Survey and Historical and Traditional Cultural Property Assessment for the Hawai`i Defense Access Road A-AD-6(1) and Saddle Road (SR200) Project, Districts of South Kohala, Hamakua, North Hilo and South Hilo, Island of Hawai`i. Paul H. Rosendahl Ph.D., Inc., Hilo. Prepared for RUST Environmental and Infrastructure Inc., Phoenix, Arizona.
- Laws, E. A. and A. H. Woodcock. 1981. "Hypereutrophication of an Hawaiian alpine lake." *Pacific Science* 35(3): 257-261.
- Leopold, Matthias, Amanda Morelli, and Norbert Schorghofer. 2016. "Subsurface architecture of two tropical alpine desert cinder cones that hold water." In *Journal of Geophysical Research: Earth Surface*. Doi: 10.1002/2016JF003853.
- Macdonald, G. A., A. T. Abbott, et al. 1983. Volcanoes in the Sea: the Geology of Hawaii. Honolulu, University of Hawai'i Press.
- Malo, David. 1951. *Hawaiian Antiquities*. Bernice P. Bishop Museum Special Publication 2, Second Edition. Bishop Museum Press, Honolulu.
- Maly, Kepa. 1999. "Mauna Kea Science Reserve and Hale Pōhaku Complex Development Plan Update: Oral History and Consultation Study, and Archival Literature Research. Ahupua`a of

Ka`ohe (Hamakua District) and Humu`ula (Hilo District), Island of Hawai'i. In *Mauna Kea Science Reserve Master Plan* (Appendix I), Group 70 International, Inc. Honolulu.

- Maly, Kepa, and Onaona Maly. 2005. Mauna Kea—Ka Piko Ka`ūlana o Ka `Aina (Mauna Kea— The Famous Summit of the Land: A Collection of Native Traditions, Historical Accounts, and Oral History Interviews for: Mauna Kea, the Lands of Ka`ohe, Humu`ula and the `Aina Mauna on the Island of Hawai`i. Prepared for the Office of Mauna Kea Management. Kumu Pono Associates LLC. Hilo.
- Maly, Kepa, and Onaona Maly. 2006. Appendix A: Mauna Kea—Ka Piko Ka`ūlana o Ka `Aina (Mauna Kea—The Famous Summit of the Land: A Collection of Oral History Interviews Documenting Historical Accounts and Recollections of Mauna Kea and the Mountain Lands of Hāmākua, Hilo, and South Kohala, on the Island of Hawai`i. Prepared for the Office of Mauna Kea Management. Kumu Pono Associates LLC. Hilo.
- Massey, J. E. 1978. *Lake Wai'au: A Study of A Tropical Alpine Lake, Past and Present*. Honolulu, HI, University of Hawai'i at Mānoa: 130 p.
- McCoy, Patrick C. 1977 The Mauna Kea Adz Quarry Project: A Summary of the 1975 Field Investigations. Journal of the Polynesian Society 86(2):233-244.
- McCoy, Patrick C. 1979. "Letter Report Dated August 22, 1979 to Mr. Francis Oda on Archaeological Reconnaissance Survey for the Preparation of the Mauna Kea Mid-Elevation Facilities Master Plan." Department of Anthropology Bernice P. Bishop Museum.

McCoy, Patrick C. 1981. Letter Report Dated June 9, 1981 to J. Jeffries on archaeological survey for the proposed Kitt Peak National Observatory. Department of Anthropology, Bishop Museum.

——. 1982a. "Archaeological Reconnaissance Survey", In Patrick C. McCoy and Holly McEldowney, Cultural Resources Reconnaissance of the Mauna Kea Summit Region. Department of Anthropology, Bishop Museum.

—, 1982b. Archaeological Survey of the Proposed Site of the Caltech 10-Meter Telescope on Mauna Kea, Hawaii. Prepared for Group 70, Inc. Department of Anthropology, Bishop Museum.

——. 1984a. Archaeological Reconnaissance of Hopukani, Waihu, and Liloe Springs, Mauna Kea, Hawaii. Prepared for the U.S. Army Corps of Engineers. Department of Anthropology, Bishop Museum.

——. 1984b. *Mauna Kea Summit Region Survey: A Summary of the 1984 Fieldwork*. Ms. on file at the Department of Anthropology, Bishop Museum.

—. 1985. Preliminary Archaeological Survey of the Pu'u Kalepeamoa Site, Mauna Kea, Hawai'i. Prepared for MCM Planning for Draft Supplemental Impact Statement for Construction Camp Housing at Hale Pohaku, Hamakua, Hawaii. Ms. on file at the Department of Anthropology, Bishop Museum.

—. 1990. "Subsistence in a 'Non-Subsistence' Environment: Factors of Production in a Hawaiian Alpine Desert Adze Quarry." In *Pacific Production Systems: Approaches to Economic Prehistory*, edited by D.E. Yen and J.M.J. Mummery, pp. 85-119. Occasional Papers in Prehistory, No. 18, Department of Prehistory, Research School of Pacific Studies, Australian National University, Canberra.

—. 1991 Survey and Test Excavations of the Pu`u Kalepeamoa Site, Mauna Kea, Hawai`i. Prepared for Facilities Planning and Management Office, University of Hawaii. Ms. on file in the Department of Anthropology, Bernice P. Bishop Museum. Honolulu.

—. 1993. "Letter Report on the Inspection of Two Sites Located in the Vicinity of the Smithsonian Submillimeter Array". Submitted to the Smithsonian Institution Astrophysical Observatory.

—. 1999a. "Mauna Kea Science Reserve Archaeological Site Inventory: Formal, Functional, and Spatial Attributes." In *Mauna Kea Science Reserve Master Plan* (Appendix K), Group 70 International, Inc. Honolulu.

——. 1999b. "Neither Here Nor There: A Rites of Passage Site on the Eastern Fringes of the Mauna Kea Adze Quarry, Hawai'i." *Hawaiian Archaeology* 7:11-34.

—. 2005. Archaeological Monitoring of Four Septic Tank Excavations at the Mid-Level Facilities Located at Hale Pōhaku, Mauna Kea, Ka`ohe, Hamakua. Island of Hawai`i (TMK: [3]:4-4-015:012). Prepared for the University of Hawai`i Institute for Astronomy.

—. 2009. Personal communication from Patrick McCoy, Pacific Consulting Services, Inc., to Andy Hood, SRGII, regarding the existence of lava tubes and caves on Mauna Kea.

- McCoy, Patrick C., Dennis Gosser, Richard Nees, and Reid Yamasato. 2005. Mauna Kea Science Reserve Archaeological Inventory Survey, Ka`ohe, Hamakua, Island of Hawai`i, Interim Report No. 1. Prepared for the Office of Mauna Kea Management.
- McCoy, Patrick C., and Richard Nees. 2006. Mauna Kea Science Reserve Archaeological Inventory Survey, Ka`ohe, Hamakua, Island of Hawai`i, Interim Report No. 2. Prepared for the Office of Mauna Kea Management.

—. 2008. Archaeological Inventory Survey of Lake Wai'au, Mauna Kea Ice Age Natural Area Reserve, Ka`ohe, Hamakua, Island of Hawai`i. Prepared for Natural Area Reserve, Hawai`i Island Branch [DRAFT].

—. 2009. Archaeological Inventory Survey of Lake Wai'au, Mauna Kea Ice Age Natural Area Reserve, Ka`ohe, Hamakua, Island of Hawai`i. Prepared for Natural Area Reserve, Hawai`i Island Branch [FINAL].

- McCoy, P. C., R. C. Nees, and M. Mintmier, February 2010. Final Report, Archaeological Inventory Survey of the Mauna Kea Access Road Management Corridor.
- McEldowney, Holly. 1982. "Ethnographic Background of the Mauna Kea Summit Region." Report In *Cultural Resources Reconnaissance of the Mauna Kea Summit Region*. Bishop Museum Department of Anthropology ms.
- McGimsey, Charles R. III, and Hester A Davis (Eds.) 1977. *The Management of Archaeological Resources: The Airlie House Report*. Special Publication of the Society for American Archaeology.
- Medeiros, M. J. 2008. Personal communication from Matthew Medeiros, U.C. Berkeley, to Jennifer Garrison, SRGII, regarding moth species diversity on Mauna Kea.
- Miyashita, A., N. Takato, J. M. Oschmann, et al. 2004. "Statistics of weather data, environmental data and the seeing of the Subaru Telescope. Ground-based Telescopes." *Proc. of SPIE*. 5489: 207-217.
- Montgomery, S. L. and F. G. Howarth. 1980. "Records of mummified leiothrix from the summits of Mauna Loa and Mauna Kea." *Elepaio* 41(4): 30-31.
- Moratto, Michael J., and Roger E. Kelly. 1978. "Optimizing Strategies for Evaluating Archaeological Significance." In Michael B. Schiffer, ed., *Advances in Archaeological Method and Theory*, pp. 1-30. New York: Academic Press.
- Mueller-Dombois, D. and F. R. Fosberg. 1998. Vegetation of the Tropical Pacific Islands. New York, Springer-Verlag.

- Nagata, S. 2007. Personal communication from Stephanie Nagata, OMKM, to Kristin Duin and Jennifer Garrison, SRGII, regarding MKSR.
- NASA. 2005. Final Environmental Impact Statement for the Outrigger Telescopes Project: Mauna Kea Science Reserve, Island of Hawai'i. National Aeronautics and Space Administration, Universe Division, Science Mission Directorate Washington, D.C.
- National Register Bulletin 24:15.
- National Register Bulletin 38. 1998. Guidelines for Evaluating and Documenting Traditional Cultural Properties.
- Nees, R.C. and D.C. Gosser. July 2013. Draft Report, Long-Term Monitoring of Historic Properties Within Three University of Hawaii Management Areas on Mauna Kea, Annual Evaluation #1 (2012).
- Orr, Maria. 2004. Cumulative Cultural Impact Study/Assessment, Desktop Study & Ethnographic Survey, NASA W.M. Keck Observatory Outrigger Telescopes, Mauna Kea, Kaohe & Humu`ula Ahupua`a, Moku of Hamakua & Hilo, Hawai`i. Prepared for International Archaeological Institute, Inc. (IARII), National Aeronautics and Space Administration (NASA), Tetra Tech, Inc., and Science Applications International Corporation (SAIC).
- Pacific Analytics. 2004. Botanical survey of the Hale Pohaku mid-elevation facilities construction staging area. Prepared for The Outrigger Telescopes Project, National Aeronautics and Space Administration by Pacific Analytics LLC Albany, OR.
- Pacific Consulting Services, Inc. (PCSI). February 2010. Final Report, Architectural Inventory Survey of Hale Pohaku Rest Houses 1 and 2 and Comfort Station.
- Parker, Patricia L., and Thomas F. King. 1998. Bulletin 38: Guidelines for Evaluating and Documenting Traditional Cultural Properties. U.S. Department of the Interior, National Park Service.
- Patrick and Delparte. 2014. "Tracking Dramatic Changes at Hawaii's Only Alpine Lake." EOS, Transactions, American Geophysical Union. Vol. 95, No. 14, 8 April 2014: pages 117-124.
- PHRI (Paul H. Rosendahl, Ph.D., Inc.). 1999. Cultural Impact Assessment Study: Native Hawaiian Cultural Practices, Features, and Beliefs Associated with the University of Hawai'i Mauna Kea Science Reserve Master Plan Project Area. Prepared for University of Hawai'i Institute for Astronomy. In Mauna Kea Science Reserve Master Plan (Appendix N).
- Pierce, H.A., and Thomas, D.M. 2009. Magnetotelluric and audiomagnetotelluric groundwater survey along the Humu'ula portion of Saddle Road near and around the Pohakuloa Training Area, Hawaii: U.S. Geological Survey Open-File Report 2009–1135, 160 p., on one CD. (Also available at http://pubs.usgs.gov/of/2009/1135.)
- Porter, S. C. 1972b. "Distribution, morphology, and size frequency of cinder cones on Mauna Kea Volcano, Hawai`i. *Geological Society of America Bulletin* 83(12): 3607-3612.
- Porter, S. C. 1979. "Hawaiian glacial ages." Quaternary Research 12: 161-187.
- Porter, S. C. and R. A. Englund. 2006. Possible geologic factors influencing the distribution of the Wekiu Bug on Mauna Kea, Hawaii. Hawaii Biological Survey Report 2006-031. Prepared for the Office of Mauna Kea Management by S.C. Porter and R.A. Englund, Hawaii Biological Survey, Bishop Museum Honolulu, HI.
- Pratt, H. D. 1980. "Intra-island variation in the elepaio on the island of Hawaii." *Condor* 82(4): 449-458.

- Preston, E. D. 1895. "Determination of latitude, gravity, and the magnetic elements at stations in the Hawaiian Islands, including a result for the mean density of the earth, 1891–1892." In *Report of* the Superintendent of the United States Coast and Geodetic Survey for the Fiscal Year Ending June 30, 1893, Part II. Washington, D. C.: Government Printing Office.
- Robins, Jennifer, and Hallett H. Hammatt. 1990. Archaeological Reconnaissance for Summit and Mid-Level Facilities for the Proposed Japan National Large Telescope. Prepared for MCM Planning, Honolulu.
- Roderick, G. K. and R. G. Gillespie. 1998. "Speciation and phylogeography of Hawaiian terrestrial arthropods." *Molecular Ecology* 7: 519-531.
- Schorghofer, Norbert, Matthias Leopold, and Kenji Yoshikawa. 2017. "State of High-Altitude Permafrost on Tropical Maunakea Volcano, Hawaii." In *Permafrost and Periglacial Processes*.
- Scott, J. M., S. Mountainspring, F. L. Ramsey, and C. B. Kepler. 1986. "Forest bird communities of the Hawaiian Islands: their dynamics, ecology, and conservation." *Studies in Avian Biology* Vol. 9: pp. 1-431. Los Angeles, CA, Cooper Ornithological Society.
- Smith, C. W., W. J. Hoe, and P. J. O'Conner. October 1982. *Botanical Survey of the Mauna Kea summit above 13,000 feet*. Prepared for Group 70.
- Shore, Bradd. 1989. "Mana and tapu." In A. Howard and B. Borofsky (ed.) *Developments in Polynesian Ethnology*, pp. 137-174. University of Hawaii Press. Honolulu.
- Sinoto, Aki. 1987. Post-Field Report on the Archaeological Surface Survey of the Halepohaku Substation Site and Overland Transmission Line-Mauka Approach Areas, Halepohaku, Mauna Kea, Hawai`i Island. Mountain Archaeology Research Area, and Bishop Museum Anthropology Department, Honolulu. Letter Report Submitted to Clyde Akita, Facilities Planning and Management Office, University of Hawai`i, Honolulu.
- State Historic Preservation Division. 2000. "Mauna Kea Historic Preservation Management Plan Management Components." In Mauna Kea Science Reserve Master Plan (Appendix F). Group 70 International, Inc. Honolulu.
- State of Hawai'i DBEDT (Department of Business, Economic Development & Tourism, Division of Research & Economic Analysis). 2013. 2013 State of Hawai'i Data Book.
- State of Hawai'i DBEDT Division of Research & Economic Analysis. 2016. 2016 State of Hawai'i Data Book.
- State of Hawai`i Department of Business, Economic Development, and Tourism. 2012. http://dbedt.hawaii.gov/census/acs/ACS2012/ACS2012_5_Year/acs_hi_2012_profiles_5_yr_esti mate/> Accessed June 9, 2014.
- State of Hawai'i Department of Education. 2014. Enrollment data. www.hawaiipublicschools.org, Downloaded October 31, 2014.
- State of Hawai'i Department of Health. January 17, 2013. Federal and State Ambient Air Quality Standards. http://health.hawaii.gov/cab/files/2013/05/naaqs_jan_2013.pdf. Accessed December 12, 2014.
- State of Hawai'i Department of Land and Natural Resources. 2014. Hawaii's State Parks Hawaii Island. http://www.hawaiistateparks.org/parks/hawaii/. Accessed December 22, 2014.
- State of Hawaii v. Hanapi, Case Number CTR2:11/14/95 Reporter abbreviation Page numbers(s) (2nd circuit, Molokai 1998). http://hawaii.gov/jud/19746.htm
- Stearns, H.T. 1966. Geology of the State of Hawaii. Palo Alto, CA: Pacific Books, 266 p.

- Stephenson, Nathan, Ryan Perroy, Jesse Eiben, Frederick Klasner. 2017. "High resolution habitat suitability modelling for an endemic restricted-range Hawaiian insect (*Nysius wekiuicola*, Heriptera: Lygaeidae)" in *Journal of Insect Conservation* 21:87-96.
- Stolper, Edward M., Donald J. DePaolo, and Donald M. Thomas. 2009. "Deep Drilling into a Mandle Plume Volcano: The Hawai'i Scientific Drilling Project" in *Scientific Drilling*, No. 7. March 2009.
- Thomas, D. M., F. L. Paillet, and M. E. Conrad. 1996. "Hydrogeology of the Hawai'i Scientific Drilling Project borehold KP-1, 2. Groundwater geochemistry and regional flow patterns" in *Journal of Geophisical Research*, Vol. 101, No. B5, pages 11,683-11,694. May 10, 1996.
- Thrum, Thomas G. 1921. Notes. In Kenneth P. Emory, "An Archaeological Survey of Haleakalā." *Bernice P. Bishop Museum Occasional Papers* 7(11):237-259. Honolulu.
- Ugolini, F. C. 1974. "Hydrothermal origin of the clays from the upper slopes of Mauna Kea, Hawaii." *Clay and Clay Minerals* 22: 189-194.
- University of Hawai'i. 2009a. *Mauna Kea Comprehensive Management Plan: UH Management Areas*. Prepared for University of Hawai'i by Ho'akea, LLC dba Ku'iwalu. Approved by BLNR on April 9, 2009.
- University of Hawai'i. 2009b. A Cultural Resources Management Plan for the University of Hawaii Management Areas on Mauna Kea, Ka'ohe Ahupua'a, Hāmākua District, Hawai'i Island, State of Hawai'i [TMK: (3) 4-4-015: 09, 12]: A Sub-Plan for the Mauna Kea Comprehensive Management Plan. Prepared for the Office of Mauna Kea Management, University of Hawai'i at Hilo by Pacific Consulting Services, Inc. Honolulu, HI.
- University of Hawaii. 2009c. *Natural Resources Management Plan for the UH Management Areas on Mauna Kea: A Sub-Plan of the Mauna Kea Comprehensive Management Plan.* Prepared for the Office of Mauna Kea Management/ University of Hawai'i-Hilo by Sustainable Resource Group Intn'l, Inc. Kailua, HI.
- University of Hawai'i. January 2010. Decommissioning Plan for the Mauna Kea Observatories: A Sub-Plan of the Mauna Kea Comprehensive Management Plan. Prepared for the Office of Mauna Kea Management, University of Hawai'i Hilo, by Sustainable Resources Group Intn'l, Inc., Kailua, HI.
- University of Hawai'i. May 2015. 2013 Invasive Species & Native Arthropod Monitoring Report. Prepared by the Office of Mauna Kea Management, University of Hawai'i – Hilo, by Jessica Kirkpatrick and Fritz Klasner. May 21, 2015.
- University of Hawai`i at Hilo. April 26, 2010. *Thirty Meter Telescope Project Final Environmental Impact Statement*. Hilo, HI.

——. August 2017. *Final Environmental Assessment: Infrastructure Improvements at Maunakea Visitor Information Station*. TMK (3) 4-4-015:012, District of Hāmākua, Island of Hawai'i, State of Hawai'i.

- U.S. Department of Commerce, National Oceanographic and Atmospheric Administration, Earth System Research Laboratory, Global Monitoring Division. 2014. Meteorology Mauna Loa, Hawaii, United States, Wind Rose. <u>http://www.esrl.noaa.gov/gmd/dv/iadv/graph.php?code=MLO&program</u>. Accessed DATE.
- U.S. Geological Survey. 1997b. "Lava Flow Hazard Zone Maps: Mauna Kea and Kohala." from <u>http://pubs.usgs.gov/gip/hazards/maunakea-kohala.html</u>.

——. 2008b. "New gas vent in Halema`uma`u crater doubles sulfur dioxide emission rates" USGS HVO News Release, from http://hvo.wr.usgs.gov/pressreleases/ pr03_14_08.html.

- ——. 2014. Seismicity of the United States: U.S. Earthquakes 1900-2013. <u>http://earthquake.usgs.gov/earthquakes/states/historical_state.php#hawaii</u>. Accessed December 8, 2014.
- . 2015. "Satellite monitoring of dramatic changes at Hawai'i's only alpine lake-Lake Wai'au on Mauna Kea volcano" Investigations report 2015-5076, 16p., http://dk.doi.org/10.3133/sir20155076 by M.R. Patrick and J. Kauahikaua.
- Wagner, W. L., D. R. Herbst and S. H. Sohmer. 1990. *Manual of the Flowering Plants of Hawai'i*. Honolulu, Bishop Museum Press.
- Walker, D. A. and K. R. Everett. 1987. "Road dust and its environmental impact on Alaskan taiga and tundra." *Arctic and Alpine Research* 19(4): 479-489.
- Williams, Scott S. 1987. Post-field Letter Report Dated July 7, 1987 to Mr. Clyde Akita on the Archaeological Reconnaissance Survey of the Summit Road Between Halepohaku and the Stockpile Area, Mauna Kea, Hawai`i Island. Bishop Museum, Honolulu, Hawai`i.
- Williams, Scott S. 1989. A Technological Analysis of the Debitage Assemblage from Ko`oko`olau Rockshelter No. 1, Mauna Kea Adze Quarry, Hawai`i. Unpublished M.A. Thesis, Washington State University.
- Wolfe, E. W., W. S. Wise, and G. B. Dalrymple. 1997. The Geology and Petrology of Mauna Kea Volcano, Hawaii : a Study of Postshield Volcanism. U.S. Geological Survey Professional Paper 1557. U.S. G.P.O. Washington, D.C.
- Wood, C. A. 1980. "Morphometric evolution of cinder cones." *Journal of Volcanology and Geothermal Research* 7: 387-413.
- Woodcock, A. H. 1980. "Hawaiian alpine lake level, rainfall trends, and spring flow." *Pacific Science* 34(2): 195-209.