

DEPARTMENT OF THE AIR FORCE HEADQUARTERS ELEVENTH AIR FORCE (PACAF) JOINT BASE ELMENDORF-RICHARDSON ALASKA

3 December 2021

Richard Mauser Environmental Impact Analysis Program Coordinator U.S. Air Force, 611th Civil Engineer Squadron/CEIE 10471 20th Street, Suite 214 Joint Base Elmendorf-Richardson, Alaska 99506 – 2201

Hawai'i Office of Environmental Quality Control 235 South Beretania Street, Suite 702 Honolulu, Hawai'I 96813

SUBJECT: Request to Post U.S. Air Force's Finding of No Significant Impact – Finding of No Practical Alternative for the Final Environmental Assessment Entitled "Wake Atoll Rat Eradication Program.

The U.S Air Force (USAF), 611th Civil Engineer Squadron, is requesting that the Hawai'i Office of Environmental Quality Control Post a Finding of No Significant Impact – Finding of No Practical Alternative (FONSI-FONPA) for the US Department of Agriculture, Animal and Plant Health Inspection Service (USDA APHIS) Final Environmental Assessment (EA) entitled "Wake Atoll Rat Eradication Program" to its website for the 8 December 2021 posting. The public comment period for the USAF's FONSI-FONPA will end on 24 December 2021. Once the 14 –day public comment period is completed the USAF will evaluate the public comments and determine if the FONSI-FONPA is warranted.

Included with this submission is the following documentation:

- Hawai'i Office of Environmental Quality Publication Form
- USAF's draft FONSI-FONPA
- A pdf copy of the Final EA entitled "Wake Atoll Rat Eradication Program"

If you have any questions regarding this submission, please feel free to contact me by phone at (907)726-7981 or by em-mail at <u>richard.mauser@us.af.mil</u>

Sincerely,

MAUSER.RICHARD.J Digitally signed by MAUSER.RICHARD.JAMES.107365 AMES.1073657438 Date: 2021.12.03 08:37:41 -09'00' Richard Mauser

EAIP/NEPA Coordinator

3 Attachments:

as

NEPA Action EA/EIS Publication Form

Project Name: Final Wake Atoll Rat Eradication Program Environmental Assessment - USAF

FONSI-FONPA

Island: Wake Atoll

District: Not Applicable

TMK: Not Applicable

Permits: NPDES

Applicant or Proposing

Agency:

Richard Mauser, U.S. Air Force, 611th Civil Engineer Squadron/CEIE 10471 20th Street, Suite 325 Joint Base Elmendorf-Richardson, Alaska 99506

Phone: 907-726-7981

Email: richard.mauser@us.af.mil

Approving Agency:

Richard Mauser, U.S. Air Force, 611th Civil Engineer Squadron/CEIE 10471 20th Street, Suite 325 Joint Base Elmendorf-Richardson, Alaska 99506

Phone: 907-726-7981

Email: richard.mauser@us.af.mil

Consultant: Not Applicable

Status: The U.S. Air Force will accept comments for a 14-day public comment period beginning on 10 December and end on 24 December 2021. Send comments to Richard Mauser, 611th Civil Engineer Squadron, EAIP/NEPA Coordinator, 10471, 20th St., Ste 302, JBER 99506 or Email: richard.mauser@us.af.mil or call (907) 726-7981.

Summary: The Environmental Assessment has been publish previously and finalized by USDA as the lead agency. The U.S. Air Force under their guiding regulations requires a FONSI-FONPA be publish as a cooperating agency. The purpose of the proposed action is to eradicate the invasive Pacific rat (Rattus exulans) from Wake Atoll. The Pacific rat is an invasive species that poses a threat to human health and native flora and fauna. The proposed eradication project is a cooperative effort between the U.S. Department of Agriculture Animal and Plant Health Service - Wildlife Services, US Air Force, US Fish and Wildlife Service, and Island Conservation. The eradication program at Wake Atoll will consist of a primary eradication effort followed by post-eradication activities that will increase the likelihood of eradication of the Pacific rat. The primary tool for eradication will be rodenticide(s) applied using various aerial and ground-based application methods that are designed to increase the likelihood of a successful eradication and minimize the risk to human health and the environment.

Revised February 2012

Department of the Air Force

FINDING OF NO SIGNIFICANT IMPACT

AND

FINDING OF NO PRACTICABLE ALTERNATIVE (FONPA)

As a Cooperating Agency on the

U.S Department of Agriculture's Animal and Plant Health Inspection Service

Environmental Assessment

for the

Wake Atoll Rat Eradication Program

Pursuant to the provisions of the National Environmental Policy Act (NEPA), Title 42 U.S. Code (USC) 4321 et seq., implementing Council on Environmental Quality (CEQ) regulations, 40 Code of Federal Regulations (CFR) 1500-1508, and 32 CFR Part 989, Environmental Impact Analysis Process (EIAP), the attached Environmental Assessment (EA) has been prepared cooperatively between the U.S. Air Force (USAF), U.S Fish and Wildlife Service (USFWS) and Island Conservation as cooperating agencies and U.S Department of Agriculture Animal and Plant Health Inspection Service (USDA-APHIS) as the lead agency. The EA was completed under USDA's NEPA implementing regulations, 7 CFR Part 1b. The EA has determined the preferred alternative will have no significant impact on the human environment. Analyses completed in the Wake Atoll Rat Eradication Program EA, attached and incorporated by reference hereto, allowed the USAF to consider the potential adverse environmental effects of the Proposed Action on the natural and human environments.

Purpose and Need for Proposed Action

Purpose. The purpose of the proposed action is to eradicate the invasive Pacific rat (Rattus exulans) from Wake Atoll.

Need. In 2012, an attempt was made to eradicate the Pacific and Asian house rat (Rattus tanezumi) from Wake Atoll. Post eradication monitoring showed that the eradication effort was successful for the Asian house rat on all three islands and the Pacific rat on Peale Island, but was unsuccessful for the Pacific rat on Wilkes Island and Wake Island. The Pacific rat population has rebounded since the 2012 eradication effort. Currently, ongoing efforts to control rat populations using rodenticide bait stations in commensal areas (e.g., living quarters and food preparation areas) and the marina are being conducted. These localized control actions don't address rat populations in other areas on Wake Atoll. Rats can repopulate areas after localized treatments resulting in the need to continually use rodenticide bait stations to suppress populations in key areas.

Proposed Action. The proposed action to eradicate the Pacific rat from Wake Atoll will use ground and aerial broadcast applications of Brodifacoum-25W Conservation (B-25W).

Description of Preferred Alternative

The B-25W will be broadcast on Wake Atoll by hand, using a helicopter and/or unmanned aerial vehicle (UAV).

Areas of Wake Atoll where aerial or ground broadcast applications are not feasible, or not permitted, will use other ground application methods to ensure that all Pacific rats are exposed to the rodenticide or otherwise removed. Other ground application methods for rodenticides may include the use of stationary and floating bait stations, bait trays, burrow baiting, bait bolas or sachets, and canopy baiting. Trapping will also be used in areas where rodenticide use is not allowed or to supplement rodenticide applications. Post-eradication treatments to remove any remaining Pacific rats may include hand application of B-25W, alternative rodenticides, and trapping. Summer is the preferred time of application since it is the dry time of the year on Wake Atoll, which reduces the chance of brodifacoum runoff into the marine environment and will maximize efficacy of the baits. Summer is also the time of year with a lower potential to impact nontarget birds, in particular migratory shorebirds on Wake Atoll. The proposed action will not result in adverse effects on people on Wake Atoll or workers involved with eradication and post-eradication activities. No contamination of food items and drinking water will occur from the proposed action. B-25W label requirements and program measures designed to reduce exposure will ensure minimal risk to workers who are part of the eradication.

The proposed action will not result in significant adverse effects on the marine environment at Wake Atoll. Pesticide label restrictions and other program mitigation measures intended to protect marine resources will reduce incidental deposition of B-25W bait pellets into the marine environment during the proposed ground and aerial broadcast applications. The proposed window of rodenticide application during the dry season will also ensure that runoff into the marine environment will be minimized. Label restrictions and program measures to mitigate rodenticide contamination of the marine environment will minimize the risks to nontarget marine species.

Description of No Action Alternative

The no action alternative would include continuation of current on-going rodent management efforts, which consist of localized rodenticide treatments to suppress rodent populations using bait stations in populated areas and in and around the Solid Waste Accumulation Area (SWAA). These rodenticide treatments are primarily focused on commensal areas and the marina, with no treatments in natural areas or other developed parts of the island. Currently registered rodenticides that are used in bait stations on the atoll include bromadiolone baits. Additionally, a biosecurity plan is in place for Wake Atoll that provides operational measures to support prevention, detection, and respond to pest incursions. The 2015 Wake Island biosecurity management plan is currently being reviewed and an updated plan is anticipated.

Alternatives Eliminated from Further Consideration

Genetic Biocontrol Technology. Genetically engineered (GE) technology has the potential for use in controlling invasive species, including invasive rodents on islands. The application of GE modified rodents in conservation biology holds promise; however, the technology is not yet developed, and research is needed to determine its effectiveness in rodent island eradication projects. Currently, genetic biocontrol technology is not a technically feasible alternative for the proposed eradication on Wake Atoll and will not be considered further in this analysis.

Fertility Control. Fertility control includes the use of chemical or botanical sterilants, immunocontraceptives, or other type of contraceptive chemical that renders one or both sexes of the target organism temporarily or permanently infertile. Fertility control chemicals are a component of an integrated pest management (IPM) approach to control populations of mammals, including rodents, but are not considered an eradication tool on their own. Fertility control does not meet the goal of eradication of the Pacific rat from Wake Atoll. Therefore, this alternative will not be considered further in this analysis.

Aerial-Only Rodenticide Applications. Wake Atoll has approximately 301 man-made structures with 228 that are in use and 73 that are not in use. The interior of these structures likely harbor rats and cannot be effectively treated using aerial applications only and will require various ground application methods. Aerial-only applications of rodenticides on Wake Atoll would not allow the project to meet its goal of eradication and will not be considered further in this analysis.

Ground-only Rodenticide Application. Ground-only applications refer to all ground application methods described under the preferred alternative. The logistics, costs and time (200 worker days) associated with a ground-only application preclude its selection as an alternative that could be implemented to eradicate the Pacific rat from Wake Atoll. This alternative will not be considered further.

Use of Alternative Rodenticides for Aerial and Ground Broadcast Applications. Currently, Brodifacoum (B-25) is a proven rodenticide for rodent eradication projects on islands and has proven efficacy against the Pacific rat. Brodifacoum is formulated to allow aerial applications from a helicopter or UAV with the use of a bait hopper or bucket. Many of the other currently registered rodenticides are unproven against the Pacific rat; not registered for use for Pacific rats and are not available in bait formulation types that are able to be effectively applied aerially or proven resistant to the environmental conditions present on tropical islands. Cholecalciferol is currently registered for use on Midway Atoll for control against mice, but its use on larger islands against Pacific rats is unproven. Diphacinone has been used in previous rodent eradication efforts on islands however, diphacinone requires multiple feedings for lethality due to its lower acute toxicity when compared to brodifacoum.

The history of successful use of brodifacoum-containing baits for island rodent eradication projects, its ability to be broadcast spread aerially, its proven effectiveness with the target species and the lack of equally effective alternative rodenticides for aerial broadcast applications for the Pacific rat eliminate extensive use of alternative rodenticides from further consideration in this analysis.

Summary of Environmental Findings

Based on the information and analyses provided in the EA, the USAF concluded that implementation of the proposed action would not result in significant impacts to the natural or human environment. In addition, no significant cumulative adverse impacts would result from either broadcasting brodifacoum by aerial or ground application.

Air Quality. Air pollution levels on Wake Atoll are low due to its small size, isolated location, and meteorological conditions. Although, air pollutants are released on Wake Atoll that are associated with the activities on the island and air traffic, the releases are negligible in relation to its location in the Pacific Ocean. Similar pollutants will be released during the proposed eradication however these will be short-term and will not result in significant impacts to air quality.

Water Resources. The application of B-25W using aerial broadcast applications may result in some of the pellets bouncing or being dropped accidentally into aquatic habitats on and surrounding Wake Atoll.

Brodifacoum has low water solubility and environmental fate properties that suggest that residues in water would bind to suspended solids and sediment, further reducing the probability of any impacts to water quality. Its low solubility and high binding affinity for soil also reduces the likelihood of leaching into any groundwater resources on Wake Atoll. Drinking water is produced from a reverse osmosis filtration system. Drinking water will be monitored through pre-and post-eradication testing of raw water entering the reverse osmosis membrane and filtered water entering the distribution system. No effects on drinking water sources are expected on Wake Atoll from the proposed project.

Aquatic mitigation measures will be put in place beyond the label requirements for B-25W applications during the project activity periods. Incidental deposition of B-25W into water resources may occur through drift or runoff from broadcast applications; however, the expected levels in waterbodies and the surrounding ocean would be negligible. Bait applications are planned to occur during the dry season, to further reduce the potential for brodifacoum runoff entering aquatic resources due to rain events.

Hazardous and Toxic Materials and Wastes. During the project implementation, staff would follow all pertinent requirements regarding hazardous materials and waste, including for refueling vehicles, disposing of hazardous wastes, and managing hazardous materials. Under the preferred alternative there would be additional hazardous/toxic materials on Wake Atoll prior to and during eradication applications. This material would consist primarily of the B-25W formulation and, to a lesser amount, alternative rodenticides that could be used in post-eradication treatments. Bait would be applied in accordance with all applicable federal regulations, including FIFRA. These regulation will set limits on the application rate, areas to be avoided, and required PPE for operations staff. All bait applications will be conducted under the supervision of a certified pesticide applicator.

Biological Resources.

- a. Birds. Poisoning risk from brodifacoum is highest for shorebirds since they are more likely to consume bait (primary risk) or consume prey items such as crabs and other invertebrates and vertebrates that consumed bait pellets and contain brodifacoum residues (secondary and tertiary risk). The risk from ingesting bait will be short-term due to bait removal by the Pacific rat and invertebrates, and degradation of the bait pellet. The risk will be greater for shorebirds on Peale Island since the baits are expected to be present for a longer period because of expected lower rat densities.
- b. Geckos and lizards. Lizards on Wake Atoll are not expected to be negatively affected using brodifacoum. Gecko and skink species observed on Wake Atoll are primarily insectivores but may feed on baits accumulating residues. Brodifacoum residues may accumulate in invertebrates that feed on cereal baits. The result would be secondary exposure to skinks and geckos that consume prey items containing brodifacoum residues. The short-term and long-term effects on reptiles from eradication of the Pacific rat will be an increase in reptile and skink populations.
- c. Invertebrates. The eradication of the Pacific rat will have positive short- and long-term effects on terrestrial invertebrates that are a part of the diet of rats that are present on Wake Atoll. Rats are general feeders and will feed on crabs and other terrestrial invertebrates. Effects data are limited for terrestrial invertebrates but earthworm, snail and crab exposures show low toxicity after exposure to high concentrations of brodifacoum in laboratory toxicity testing. Overall there is a low risk to terrestrial arthropods that are exposed to brodifacoum pellets and blocks.
- d. Plants: The proposed aerial and ground broadcast applications using B-25W will not result in direct negative effects on native and introduced plants on Wake Atoll. The eradication of the Pacific rat from Wake Atoll would be expected to benefit native plant communities in the long-term by reducing herbivory and benefit efforts to remove invasive plant species on Wake Atoll.
- c. Marine Mammals. Implementation of the preferred alternative will not result significant effects on marine mammals, including those protected under the Marine Mammal Protection Act (MMPA) and Endangered Species Act (ESA).

d. Wetlands. All B-25 applications will be made in a manner that will reduce the likelihood of rodenticide entering aquatic areas such as wetlands, the lagoon, and the outer coastline of Wake Atoll. Because the Proposed Action has the potential to result in impacts to wetlands and wetland buffers, the action is subject to the requirements and objectives of Executive Order 11990, Protection of Wetlands, as amended. To reduce impacts, the best management practices (BMPs) described in the EA, will be implemented during the proposed eradication.

Cultural Resources. It was determined that the proposed rat eradication project on Wake Atoll will have no adverse effect on historic and cultural resources on Wake Atoll as defined under 36 CFR 800.5(b). The USDA-APHIS and the USAF consulted with the Alaska State Historic Preservation Office (SHPO) under Section 106 of the NHPA. The Alaska SHPO concurred with the USDA-APHIS and USAF determination in an email dated August 12, 2021.

Finding of No Practicable Alternative:

In accordance with Executive Order (EO) 11990, Protection of Wetlands, and 32 CFR 989, the USAF finds that there is no practicable alternative to the preferred action and that the preferred alternative includes all practicable measures to minimize harm to the wetlands on Wake Atoll. Based on a review of the attached Environmental Assessment, the effectiveness of the eradication program depends on the ability to target the rodent population with lethal doses of the rodenticide. Prior attempts at rodent eradication on Wake Atoll failed due to shortages in bait availability, caused by low bait application rates and insufficient coverage. The proposed action must correct those deficiencies and cover all of the affected area with sufficient rodenticide or risk a second failure. Because the targeted population lives throughout the atoll, even in and around wetland areas, bait must be applied where it will reach them. The preferred action includes all practicable measures to minimize harm to the wetlands, such as utilizing different methods of application to avoid introduction of rodenticide into the water. With these measures, the impacts on Wake Atoll are not found to be significant, as discussed below, yet there is no practicable alternative that would avoid them entirely.

Finding of No Significant Impact:

This Finding of No Significant Impact (FONSI) is based on the attached EA and indicates there will not be a significant impact on the quality of the human environment as a result of the preferred alternative. This determination is based on the following factors:

- a. The proposed Pacific rat eradication program is specific to Wake Atoll and is not regional or national in scope, as discussed in Chapter 1 of the EA.
- b. The methods used to eradicate the Pacific rat from Wake Atoll will not negatively affect public health and safety as discussed Section 3.3.1.3. In addition, human health and safety protection measures summarized in Section 2.3.7 will further protect human health.
- c. The proposed activities will not have a negative impact on unique characteristics of the geographic area such as ecological critical areas.
- d. The effects on the quality of the human environment are not highly controversial. No negative comments were received during the public comment period for the draft EA.

The USAF, who manages operations on Wake Atoll, and the USFWS, who manages the Wake Atoll National Wildlife Refuge, are cooperating agencies in the proposed eradication.

- e. Based on the analysis documented in the EA, the effects of the proposed activities are not highly uncertain and do not involve unique or unknown risks. The preferred alternative includes measures that have been used successfully in previous invasive rodent eradication efforts on islands.
- f. The proposed action would not establish a precedent for any future action with significant effects or represent a decision in principle about future considerations.
- g. The impact to nontarget aquatic species from the proposed eradication is negligible. Protection measures for aquatic resources (Section 2.3.7.2), label restrictions, and the various application methods for rodenticides used under the preferred alternative will mitigate contamination of waterbodies.
- h. The impact to nontarget terrestrial species will be low for most species. Some bird species on Wake Atoll are at a slight risk from the preferred alternative, but mitigation measures discussed in the EA (Section 2.3.7.3) will reduce these risks.
- i. An evaluation of the proposed action and its effects on threatened and endangered species determined that the proposed action would not have adverse effects on threatened and endangered species, or their designated critical habitat. USDA-APHIS completed a programmatic Section 7 consultation under the Endangered Species Act with the National Marine Fisheries Service (NMFS) and determined that program activities may affect, but are not likely to adversely affect, federally listed species, or their designated critical habitat. USDA-APHIS received concurrence on these determinations from NMFS on September 14, 2021.
- j. An evaluation of the proposed action on essential fish habitat (EFH) determined there would be minimal adverse impacts to EFH as defined under the Magnuson-Stevens Fisheries Conservation and Management Act. USDA-APHIS received concurrence on this determination from NMFS on July 22, 2021. NMFS provided additional recommended conservation measures to protect EFH from impacts related to rodenticide applications. USDA-APHIS will incorporate these measures, where feasible and practicable, and where they aren't already being implemented as part of the preferred alternative.
- k. The proposed activities would not affect sites, structures, or objects listed in or eligible for listing in the National Register of Historic Places, nor would they likely cause any loss or destruction of significant scientific, cultural, or historical resources as discussed in Section 3.3.2.3. Wake Atoll is registered as a National Historic Landmark due to its military and strategic importance during World War II. Cultural resources on Wake Atoll include pre-occupation shipwrecks and features related to trans-Pacific aviation, the World War II Battle of Wake Island and post-war civilian and military use, and artifacts. USDA-APHIS consulted with the Alaska State Historic Preservation Office (SHPO) under Section 106 of the National Historic Preservation Act. The Alaska SHPO concurred with the USDA-APHIS determination in an email dated August 12, 2021.
- l. The proposed action would be in compliance with all Federal laws imposed for the protection of the environment.
- m. There are no irreversible or irretrievable resource commitments identified by this assessment, except for a minor consumption of fossil fuels for transport of rodenticide, equipment, and supplies to Wake Atoll from the U.S. mainland, and associated operational efforts during the eradication.

Decision.

The USAF as a cooperating agency has carefully reviewed the EA and the inputs resulting from the public involvement process. The USAF believes the need for action and issues identified in the EA would be best addressed through implementation of the preferred alternative. The preferred alternative will meet the management goal of the eradication of the Pacific rat from Wake Atoll. The preferred alternative is an integrated approach using methods that have been proven successful in previous invasive rodent eradications on islands. The methods employed in the proposed eradication will have low risk to human health and safety, low risk to aquatic resources, including threatened and endangered species, and will pose a low risk to most terrestrial nontarget wildlife present on Wake Atoll. The USAF has not found evidence of significant environmental impacts associated with this proposed program.

As the cooperating agency		
James Jacobson Lieutenant General, USAF	Date	
Deputy Command, Pacific Air Force		

Wake Atoll Rat Eradication Program

Final Environmental Assessment September 2021





Agency Contact:
U.S. Department of Agriculture
Animal and Plant Health Inspection
Service
Wildlife Services
U.S. Department of Agriculture
3375 Koapaka St. Suite H-420
Honolulu, HI 96819-1895

Wake Atoll Rat Eradication Program Final Environmental Assessment



Cooperating Agencies: U.S. Air Force U.S. Fish and Wildlife Service

Prepared by: USDA-APHIS

September 2021

Non-Discrimination Policy

The U.S. Department of Agriculture (USDA) prohibits discrimination against its customers, employees, and applicants for employment on the bases of race, color, national origin, age, disability, sex, gender identity, religion, reprisal, and where applicable, political beliefs, marital status, familial or parental status, sexual orientation, or all or part of an individual's income is derived from any public assistance program, or protected genetic information in employment or in any program or activity conducted or funded by the Department. (Not all prohibited bases will apply to all programs and/or employment activities.)

To File an Employment Complaint

If you wish to file an employment complaint, you must contact your agency's EEO Counselor (PDF) within 45 days of the date of the alleged discriminatory act, event, or in the case of a personnel action. Additional information can be found online at http://www.ascr.usda.gov/complaint_filing_file.html.

To File a Program Complaint

If you wish to file a Civil Rights program complaint of discrimination, complete the USDA Program Discrimination Complaint Form (PDF), found online at http://www.ascr.usda.gov/complaint_filing_cust.html, or at any USDA office, or call (866) 632-9992 to request the form. You may also write a letter containing all of the information requested in the form. Send your completed complaint form or letter to us by mail at U.S. Department of Agriculture, Director, Office of Adjudication, 1400 Independence Avenue, S.W., Washington, D.C. 20250-9410, by fax (202) 690-7442 or email at program.intake@usda.gov.

Persons With Disabilities

Individuals who are deaf, hard of hearing, or have speech disabilities and you wish to file either an EEO or program complaint please contact USDA through the Federal Relay Service at (800) 877-8339 or (800) 845-6136 (in Spanish).

Persons with disabilities who wish to file a program complaint, please see information above on how to contact us by mail directly or by email. If you require alternative means of communication for program information (e.g., Braille, large print, audiotape, etc.) please contact USDA's TARGET Center at (202) 720-2600 (voice and TDD).

Mention of companies or commercial products in this report does not imply recommendation or endorsement by USDA over others not mentioned. USDA neither guarantees nor warrants the standard of any product mentioned. Product names are mentioned to report factually on available data and to provide specific information.

This publication reports research involving pesticides. All uses of pesticides must be registered by appropriate State and/or Federal agencies before they can be recommended.

CAUTION: Pesticides can be injurious to humans, domestic animals, desirable plants, and fish and other wildlife—if they are not handled or applied properly. Use all pesticides selectively and carefully. Follow recommended label practices for the use and disposal of pesticides and pesticide containers.

Executive Summary

Wake Atoll is a small coral island in the Pacific Ocean that lies approximately 2,200 miles (3,540 km) west of the Hawaiian Islands. Wake Atoll consists of three islands: Wake, Wilkes, and Peale. These three islands collectively form a V-shaped figure with a shallow lagoon that is open to the Pacific Ocean. The island is managed by the U.S. Air Force (USAF) with the installation's day-to-day operations managed by a USAF Base Operations Support (BOS) contract. The shallow lagoon in the interior of the atoll and surrounding waters are managed by the U.S. Fish and Wildlife Service (USFWS) as a national wildlife refuge. The refuge is also part of the Pacific Remote Islands Marine National Monument (PRIMNM) that is cooperatively managed by the USFWS and the National Oceanic and Atmospheric Administration (NOAA). Wake Atoll is a National Historic Landmark (NHL) due to its military significance during World War II.

The U.S. Department of Agriculture Animal and Plant Health Service (USDA-APHIS) Wildlife Services (WS) is proposing to eradicate the invasive Pacific rat (*Rattus exulans*) from Wake Atoll. The proposed eradication is a cooperative effort between USDA-APHIS WS, USAF, USFWS, and Island Conservation to plan and implement the proposed action. The proposed eradication of the Pacific rat on Wake Atoll is the second attempt to eradicate invasive rodents from the island. An initial attempt in 2012 successfully removed the Asian rat (*Rattus tanezumi*) from Wake Atoll, and the Pacific rat from Peale Island; however, the Pacific rat was not eradicated from Wake Island and Wilkes Island. Pacific rat populations have rebounded since the 2012 eradication attempt and pose a threat to human health, island infrastructure and natural resources on Wake Atoll. A post-eradication analysis identified data gaps and uncertainties that contributed to the failed rat eradication. Additional studies and project reviews were conducted to address data gaps and uncertainties from the 2012 rat eradication. This information was used to determine the feasibility of a proposed second eradication attempt and prepare an operational workplan which is summarized in the proposed action described in this Environmental Assessment (EA).

This EA discusses the human health and environmental effects of the proposed action and the no action alternative. The proposed action to eradicate the Pacific rat from Wake Atoll will use ground and aerial broadcast applications of Brodifacoum-25W Conservation (B-25W). B-25W is a pelleted rodenticide bait registered by USDA-APHIS and is intended for conservation purposes for the control or eradication of invasive rodents on islands or abandoned vessels. Brodifacoum is the active ingredient in the B-25W formulation and has successfully been used in previous island rodent eradication projects. The B-25W formulation will be broadcast on Wake Atoll by hand or using a helicopter or unmanned aerial vehicle (UAV) on Wake Atoll. Areas of Wake Atoll where aerial or ground broadcast applications are not feasible, or not permitted, will use other ground application methods to ensure that all Pacific rats are exposed to the rodenticide or otherwise removed. Other ground application methods for rodenticides may include the use of stationary and floating bait stations, bait trays, burrow baiting, bait bolas or sachets, and canopy baiting. Trapping will also be used in areas where rodenticide use is not allowed or to supplement rodenticide applications. Post-eradication treatments to remove any remaining Pacific rats may include hand application of B-25W, alternative rodenticides, and trapping. The project is proposed for implementation in summer 2023. Summer is the preferred time of application since it is the dry time of the year on Wake Atoll, which reduces the chance of brodifacoum runoff into the marine environment and will maximize efficacy of the baits. Summer is also the time of year with a lower potential to impact nontarget birds, in particular migratory shorebirds on Wake Atoll.

The eradication of the Pacific rat will remove the risks to human health associated with rodent infestations. The proposed action will not result in adverse effects on people on Wake Atoll or workers involved with eradication and post-eradication activities. No contamination of food items and drinking water will occur from the proposed action. B-25W label requirements and program measures designed to reduce exposure will ensure minimal risk to workers who are part of the eradication. Additional mitigation measures proposed by the USAF will reduce the risk to military and civilian staff on the island.

The proposed action will also protect natural resources currently being negatively affected by the Pacific rat. Nesting seabirds and their eggs and chicks will be protected from predation by the Pacific rat. Other bird species and wildlife will also benefit where rats compete for resources such as food. The use of B-25W bait pellets does pose a risk to birds and other wildlife that consume the pellets or that consume prey that contain residues of brodifacoum. The risks to birds will be reduced by the implementation of protective measures designed to minimize exposure to brodifacoum and disturbance from the proposed action.

The proposed action will not result in significant adverse effects on the marine environment at Wake Atoll. Pesticide label restrictions and other program mitigation measures intended to protect marine resources will reduce incidental deposition of B-25W bait pellets into the marine environment during the proposed ground and aerial broadcast applications. The proposed window of rodenticide application during the dry season will also ensure that runoff into the marine environment will be minimized. Label restrictions and program measures to mitigate rodenticide contamination of the marine environment will minimize the risks to nontarget marine species.

USDA-APHIS has prepared this EA for planning and decision-making purposes and to allow public comment about the potential effects of the proposed actions. USDA-APHIS has determined that the proposed action described in this EA will not result in significant effects on human health and the environment.

Project	Wake Atoll Rat Eradication
Agency	U.S. Department of Agriculture (USDA) - Animal and Plant Health Inspection Service (APHIS) Wildlife Services (WS)
Cooperating Agencies	U.S. Air Force (USAF), U.S. Fish and Wildlife Service (USFWS)
Affected Location	Wake Atoll
Proposed Action	Eradication of the Pacific rat (Rattus exulans) from Wake Atoll
Island & Project Area	1,747 acres (707 hectares)
Required Permits & Approvals	 National Environmental Policy Act (NEPA) Endangered Species Act (ESA) Magnuson-Stevens Fishery Conservation and Management Act of 2006 Federal Insecticide, Fungicide and Rodenticide Act (FIFRA) supplemental Section 3 pesticide labels Section 106, National Historic Preservation Act (NHPA) Water Pollution Control Act of 1948, as amended - National Pollutant Discharge Elimination System (NPDES) Permit National Wildlife Refuge System Administrative Act (NWRSA)
Anticipated Determination	No significant negative effects. Long-term beneficial effects on human health and safety, and natural resources on Wake Atoll.
Parties Consulted	 USAF Island Conservation USFWS - Wake Atoll National Wildlife Refuge Pacific Remote Islands Marine National Monument USFWS - Migratory Bird and Habitats Program USFWS - Pacific Islands Ecological Services National Oceanic Atmospheric Association (NOAA) - National Marine Fisheries Service (NMFS) U.S. Environmental Protection Agency (USEPA) - Office of Pesticide Programs (OPP) USEPA - Office of Water (OW) Region 9 Alaska State Historic Preservation Office (SHPO)
Environmental Assessment Preparation	USDA-APHIS

Table of Contents

Cha	pter 1	Purpose and Need	1
1.1	Inti	oduction	1
1.2	Pu	rpose of the Action	3
1.3	Ne	ed for the Action	3
	1.3.1	History of Invasive Rats and Previous Eradication Efforts on Wake Atoll	3
	1.3.2	Impacts of Invasive Rodents on Islands	4
1.4	Wa	ke Atoll Natural Resource Management Plan and Seabird Conservation Plan	6
	1.4.1 Air Ford	Integrated Natural Resources Management Plan Wake Island Airfield, Wake Atoll, Kōke Station, Kaua`i, Hawai`i, Mt. Ka`ala Air Force Station, O`ahu, Hawai`i	
	1.4.2	U.S. Fish and Wildlife Service Seabird Conservation Plan	7
1.5	Re	gulatory Considerations	7
	1.5.1	Previous NEPA Documentation Related to Rat Eradication Activities on Wake Atoll	9
1.6	Iss	ues Considered in this EA	9
1.7	Pro	oject Participants	9
	1.7.1	USDA-APHIS (Lead Agency)	9
	1.7.2	USAF (Cooperating Agency)	10
	1.7.3	USFWS (Cooperating Agency)	10
	1.7.4	Island Conservation	10
	1.7.5	MOU between USDA-APHIS WS, USFWS and Island Conservation	10
Cha	pter 2	Alternatives	11
2.1	Su	mmary of Rodent Eradication Efforts on Island Ecosystems	11
2.2	Fe	asibility of a Second Rat Eradication Project on Wake Atoll	12
2.3	Pre	eferred Alternative	16
	2.3.1	Bait Selection	17
	2.3.2	Aerial Broadcast Applications	18
	2.3.2	.1 Helicopter	19
	2.3.2	.2 UAV	20
	2.3.3	Ground Applications	21
	2.3.4	Alternative Rodenticide Use for Post-Eradication Activities	23
	2.3.5	Mechanical Trapping	24
	2.3.6	Use Sites and Application Methods for Brodifacoum 25-W	24
	2.3.7	Protection Measures for Human Health and the Environment	27
	2.3.7	.1 Human Health Protection Measures	27

	2.3.7.	2 Aquatic	27
	2.3.7.	3 Birds	28
	2.3.8	Efficacy and Environmental Monitoring	29
2.4	No.	Action	29
2.5	Alte	rnatives Considered but not Analyzed in the EA	30
	2.5.1	Genetic Biocontrol Technology	30
	2.5.2	Fertility Control	30
	2.5.3	Aerial-Only Rodenticide Applications	30
	2.5.4	Ground-Only Rodenticide Applications	31
	2.5.5	Use of Alternative Rodenticides for Aerial and Ground Broadcast Applications	31
Cha	pter 3	Environmental Consequences	32
3.1	Sco	pe of Analysis	32
	3.1.1	Evaluation of the Potential Impacts of Agency Action	32
3.2	Res	ources Not Evaluated in this Analysis	33
	3.2.1	Land Use and Infrastructure	33
	3.2.2	Air Quality	34
	3.2.3	Socioeconomic and Environmental Justice Considerations	35
3.3	Res	ources Evaluated in this Analysis	35
	3.3.1	Human Health and Safety	35
	3.3.1.	1 Baseline Conditions	35
	3.3.1.	Potential Impacts: No Action	35
	3.3.1.	Potential Impacts: Preferred Alternative	35
	3.3.2	Cultural Resources	37
	3.3.2.	1 Baseline Conditions	37
	3.3.2.	Potential Impacts: No Action	37
	3.3.2.	Potential Impacts: Preferred Alternative	37
	3.3.3	Noise	37
	3.3.3.	1 Baseline Conditions	37
	3.3.3.	Potential Impacts: No Action	38
	3.3.3.	Potential Impacts: Preferred Alternative	38
	3.3.4	Hazardous Materials and Waste	38
	3.3.4.	1 Baseline Conditions	38
	3.3.4.	Potential Impacts: No Action	39
	3.3.4.	3 Potential Impacts: Preferred Alternative	39

3.3.	5	Environmental Resources	. 39
3	.3.5.1	Water Quality	. 39
3	.3.5.2	Soil Quality	. 42
3.3.0	5	Biological Resources	. 43
3	.3.6.1	Terrestrial Mammals	. 43
3	.3.6.2	Birds	. 43
3	.3.6.3	Terrestrial Herpetofauna	. 49
3	.3.6.4	Invertebrates	. 50
3	.3.6.5	Terrestrial Plants	. 52
3	.3.6.6	Marine Mammals	. 54
3	.3.6.7	Sea Turtles	. 56
3	.3.6.8	Marine Fish	. 57
3	.3.6.9	Marine Invertebrates	. 59
3	.3.6.1	0 Marine Plants and Algae	. 61
Chapter 4	1	Compliance with Applicable Regulations and Executive Orders	. 63
4.1		angered Species Act and Magnuson-Stevens Fishery Conservation and Management Act	
4.2	Fede	eral Fungicide, Rodenticide, and Insecticide Act	. 64
4.3		ne Mammal Protection Act	
4.4	Clea	n Water Act	. 64
		atory Bird Treaty Act and EO 13186 Responsibilities of Federal Agencies to Protect	. 65
4.6		onal Historic Preservation Act	
4.7	EO 1	3089 Coral Reef Protection	. 65
4.8		3112 Invasive Species as amended 12/08/2016 by EO 13751	
Appendio	es		
Appendix	A.	Literature Cited	A -1
Appendix	B.	List of Preparers and Reviewers	B-1
Appendix	C.	List of Terrestrial Wildlife at Wake Atoll	C-1
Appendix	D.	Public Comment Received from USEPA OPP on Draft EA	D-1
Appendix	E.	MOU between USDA-APHIS WS, USFWS and Island Conservation	E-1
Appendix	F.	Wake Island Biosecurity Plan	F-1
Appendix	G.	FIFRA Section 3 labels for Alternative Rodenticides	G-1
Appendix	Н.	Wake Island Monitoring Plan	H-1
Appendix	I.	Wake Island Quarterly Bird Survey	. I-1

Appendix J.	List of All Terrestrial Plants at Wake Atoll	J-1
Appendix K.	List of Fish Species Reported at Wake Atoll	K-1
• •	List of Coral Species Reported at Wake Atoll	
Appendix L.		
Appendix M.	NMFS Correspondence Regarding ESA Section 7 Concurrence and Impacts to Esser	
Fish Habitat		
Appendix N.	Correspondence with the AK SHPO Regarding Section 106 of the NHPA	N-1
List of Fig	ures	
Figure 1. Loca	tion of Wake Atoll	1
0	t Pacific rat	
	copter rodenticide application using a bait hopper	
	proposed for aerial application use on Wake Atoll	
Figure 5. Loca	tion of buildings and cultural resources on Wake Atoll	34
	tion of isolated waterbodies on Wake Atoll	
Figure 9. Soal	y tern colonybird breeding cycles on Wake Atoll	44 15
	nt communities on Wake Atoll	
List of Tal		0
	irds observed on Wake Atoll	
Table 2. Sea a	and land bird species reported to have been impacted by the Pacific rat (Rattus exulans rated pest management objective for rat eradication on Wake Atoll	5) 5 7
	ral regulations, laws and Executive orders considered in the proposed Wake Atoll rat	
	pject.	
	es evaluating components of feasibility for a second rat eradication attempt on Wake A	
Table 6. Grou	nd application methods for rodenticide bait products on Wake Atoll	22
	native rodenticide products proposed for use on Wake Atoll	
	pecific factors and proposed application methods for the primary brodifacoum bait app	
Table 9. Calei	ndar of approximate operational constraints	29
	summary for seabirds and shorebirds on Wake Atoll from rat eradication activities species identified on Wake Atoll	
Table 12. Nea	rshore marine mammals that may occur at Wake Atoll	50
	hore marine mammals protected under the Endangered Species Act.	
Table 14. Fed	erally listed fish species that may occur at Wake Atoll	58
Table 15. Fed	erally listed coral species that may occur at Wake Atoll	60
Table 16. NMI	FS Federally listed species that may occur nearshore and offshore at Wake Atoll	63

Acronyms and Abbreviations

Acronym Phrase ac Acres

ai Active ingredient AFB Air Force Base

APE Area of Potential Effect

APHIS Animal and Plant Health Inspection Service

B-25D Brodifacoum-25 D Conservation
B-25W Brodifacoum-25 W Conservation
BASH Bird Aircraft Strike Hazard
BMDS Ballistic Missile Defense System
BOS Base Operating Support

BOS Base Operating Support °C Degrees Centigrade

CAA Clean Air Act

CERCLA Comprehensive Environmental Response, Compensation, And Liability Act

 ${CO}$ Carbon monoxide ${CO}_2$ Carbon dioxide ${CH}$ Critical Habitat

CSIRO Commonwealth Scientific and Industrial Research Organizations

CWA Clean Water Act dBA Decibel A Scale D-50 Diphacinone-50

DGPS Differential Geographic Positioning Systems
DIISE Database of Island Invasive Species Eradications

DPS Distinct Population Segment
ESA Endangered Species Act
EA Environmental Assessment
EC₅₀ Median Effective Concentration

EFH Essential Fish Habitat EO Executive Order Order Degrees Fahrenheit

ft Feet

FGAR First-Generation Anticoagulant Rodenticides
FIFRA Federal Insecticide Fungicide and Rodenticide Act

FONSI Finding of No Significant Impact

FR Federal Register

g Grams

GPS Geographic Positioning System

ha Hectares

ICRMP Integrated Cultural Resources Management Plan INRMP Integrated Natural Resources Management Plan

IPM Integrated Pest Management

IC Island Conservation

in Inches

IUCN International Union of Conservation Nature

kg Kilograms Ib Pounds

LC₅₀ Median Lethal Concentration Dose

LD₅₀ Median Lethal Oral Dose

MDA Missile Defense Agency

m Meters

mg/kg Milligrams Per Kilogram
mg/L Milligrams Per Liter
mph Miles Per Hour

MSA Magnuson-Stevens Fishery Conservation and Management Act

MMPA Marine Mammal Protection Act
MBTA Migratory Bird Treaty Act

NAAQS
NEPA
National Ambient Air Quality Standards
NEPA
National Environmental Policy Act
NHL
National Historic Landmark
NHPA
National Historic Preservation Act

NIOSH National Institute for Occupational Safety and Health

NMFS National Marine Fisheries Service

NPDES National Pollution Discharge Elimination System

NWRC National Wildlife Research Center

PM Particulate Matter

PPE Personal Protection Equipment

RCRA Resource Conservation and Recovery Act

RUP Restricted Use Pesticide

SGAR Second-Generation Anticoagulant Rodenticides

SHPO State Historic Preservation Office

SO₂ Sulfur Dioxide

SPCC Spill Prevention and Control Countermeasure

SWAA Solid Waste Accumulation Area

μg/L Micrograms Per Liter

U.S. United States USAF U.S. Air Force

USDA U.S. Department of Agriculture USDOD U.S. Department of Defense USDOI U.S. Department of the Interior USFWS U.S. Fish and Wildlife Service

USEPA U.S. Environmental Protection Agency

WIA Wake Island Airfield WS Wildlife Services w/w Weight by Weight

Chapter 1 Purpose and Need

1.1 Introduction

This Environmental Assessment (EA) evaluates the potential environmental impacts from the proposed action to eradicate the invasive Pacific rat (*Rattus exulans*), also known as the Polynesian rat, from Wake Atoll. Wake Atoll is a small coral reef in the Pacific Ocean that lies approximately 2,200 miles (3,540 km) west of the Hawaiian Islands, 1,600 miles east of Guam, and 2,000 miles east of Japan. Wake Atoll consists of three islands: Wake, Wilkes, and Peale. These three islands collectively form a V-shaped figure with a shallow lagoon that is open to the Pacific Ocean toward the northwest (Figure 1). Wilkes Island is joined by a causeway to Wake Island. The north end of Wilkes Island is tidally separated from the rest of Wilkes at high tide. The total land area of Wake Atoll is 2.73 square miles (7.1 square kilometers (sq. km)). Approximately 1,747 acres (ac) (707 hectares (ha)) is dry land with 10 miles (16 km) of ocean shoreline and 6 miles of lagoon shoreline (USAF, 2009).



Figure 1. Location of Wake Atoll.

Wake Atoll is an unorganized, unincorporated territory of the United States, part of the United States Minor Outlying Islands, administered by the Office of Insular Affairs, U.S. Department of the Interior (USDOI). Access to the island is implemented under the U.S. Air Force (USAF) and the installation's day-to-day operations are managed by a USAF Base Operations Support (BOS) contract (USAF, 2009). The USAF assumed responsibility for management of the island in 1972 in a Memorandum of Agreement (MOA) between the USAF and U.S. Department of Interior (USDOI). Federal natural resource and wildlife

protection laws apply to Wake Atoll; however, due to its unique jurisdictional setting, no state, territorial, or commonwealth natural resource or wildlife protection laws apply (USAF, 2017). Wake Atoll was designated a National Historic Landmark in 1985 due to its military significance during World War II (USAF, 2017).

Developed areas on Wake Atoll are divided into four general areas of activity that include the airport, industrial area, downtown, and the Missile Defense Agency (MDA) area (USAF, 2017). In addition to these four general areas, there is a jet fuel depot on the southern portion of Wilkes Island and a harbor on the southwest end of Wake Island. The airport has a 9,850-foot runway with supporting taxiways and an airport terminal. The industrial area has supporting infrastructure (e.g., aircraft fueling support and airfield maintenance shop), fire and rescue, warehouse buildings, offices, and a water collection and distribution center. The downtown area provides a living area for staff on the island including housing and a cafeteria among other amenities. The MDA contains various testing equipment that is used to support their mission.

Wake Atoll has a tropical maritime climate with temperatures ranging from a minimum of 68 degrees Fahrenheit (°F) or 20 degrees Centigrade (°C) to a maximum of 95°F (35°C) (USAF, 2017). Rainfall on the island is light, averaging about 35 inches (in) or 889 millimeters (mm) per year. Precipitation is greatest during the months of July through October peaking in August with an average rainfall amount of 6.16 in or 156.5 mm. January is the driest month of the year with an average rainfall amount of 1.16 in or 29.46 mm (USAF, 2009).

Wake Atoll and the surrounding waters contain ecological habitats that support various fish and wildlife communities. The wildlife on Wake Atoll is dominated by a variety of bird species protected under the Migratory Bird Treaty Act (MBTA). Several species of seabirds occur on the island, all of which are populations of regional significance and may be affected by the Pacific rat (Table 1). Nesting areas for birds are found throughout the island but are at higher densities on Wilkes Island and Peale Island. Various shorebirds also occur on Wake Atoll including the bristle-thighed curlew, (*Numenius tahitiensis*) which is considered a near threatened species (IUCN, 2020). Birds and other native organisms can be found through the various habitats in and around Wake Atoll, including the varied plant communities (Appendix C).

Table 1. Seabirds observed on Wake Atoll.

Common Name	Scientific Name	Common Name	Scientific Name
Brown Noddy	Anous stolidus	Laysan Albatross	Phoebastria immutabilis
Black Noddy	Anous minutus	Black-footed Albatross	Phoebastria nigripes
White Tern	Gygis alba	Wedge-tailed Shearwater	Ardenna pacifica
Gray-backed Tern	Onychoprion lunatus	Great Frigatebird	Fregata minor
Sooty Tern	Onychoprion fuscatus	Masked Booby	Sula dactylatra
Red-tailed Tropicbird	Phaethon rubricauda	Red-footed Booby	Sula sula
White-tailed Tropicbird	Phaethon lepturus	Brown Booby	Sula leucogaster

The waters in and around the island are part of the Wake Atoll National Wildlife Refuge managed by the U.S. Fish and Wildlife Service (USFWS). The refuge includes 495,515 acres of submerged lands and waters surrounding Wake Atoll out to 12 nautical miles from the mean low water line of the island.

Wake Atoll is home to large populations of a diversity of marine fish species. Surveys indicate over 230 species with large populations of the Napoleon wrasse (*Cheilinus undulates*), various shark species, and

the humphead parrotfish (*Bolbometopon muricatum*). Wake Atoll is also home to various marine invertebrates including the giant clam (*Tridacna maxima*) and a variety of coral species, including some that are protected. The refuge is part of the Pacific Remote Islands Marine National Monument (PRIMNM), cooperatively managed by the USFWS and the National Oceanic and Atmospheric Administration (NOAA). The Wake unit of PRIMNM extends out to the seaward limit of the United States Economic Zone, which is 200 nautical miles from the mean low water line of the island. The PRIMNM contains the largest collection of coral reef, seabird, and shorebird protected habitats that are managed under a single jurisdiction (USAF, 2017).

1.2 Purpose of the Action

The purpose of the proposed action is to eradicate the invasive Pacific rat from Wake Atoll. The proposed eradication project is a cooperative effort between the U.S. Department of Agriculture Animal and Plant Health Service (USDA-APHIS) Wildlife Services (WS)¹, USAF, USFWS, and Island Conservation (IC). The eradication program at Wake Atoll will consist of a primary eradication effort followed by post-eradication activities that will increase the likelihood of eradication of the Pacific rat. The primary tool for eradication will be rodenticide(s) applied using various aerial and ground-based application methods that are designed to increase the likelihood of a successful eradication and minimize the risk to human health and the environment.

1.3 Need for the Action

1.3.1 History of Invasive Rats and Previous Eradication Efforts on Wake Atoll

The Pacific rat and Asian house rat (*Rattus tanezumi*) were the only two invasive rodent species known to occur on the atoll. The Pacific rat was thought to have been introduced by early Micronesian explorers, while the Asian house rat was introduced in the mid-1970's by Vietnamese refugees (USAF, 2017). Both species became abundant on Wake Atoll after their introduction.

In 2012, an attempt was made to eradicate the Pacific and Asian house rats from Wake Atoll. The eradication project was a joint effort between the USAF, USFWS, IC and USDA-APHIS. The eradication effort consisted of aerial and ground broadcast applications, and bait stations using a rodenticide containing the anti-coagulant brodifacoum. Post eradication monitoring showed that the eradication effort was successful for the Asian house rat on all three islands and the Pacific rat on Peale island, but was unsuccessful for the Pacific rat on Wilkes Island and Wake Island (USAF, 2017).

The Pacific rat population has rebounded since the 2012 eradication effort (USAF, 2017). Rats have been observed in natural and developed areas including housing areas, the runway, terminal buildings, and at high densities in the Wilkes Island bird colony. Currently, ongoing efforts to control rat populations using rodenticide bait stations in commensal areas (e.g., living quarters and food preparation areas) and the marina are being conducted (USAF, 2017). These localized control actions don't address rat populations in

¹ WS includes operational personnel from Guam and Hawaii and research personnel from the National Wildlife Research Center (NWRC).

other areas on Wake Atoll. Rats can repopulate areas after localized treatments resulting in the need to continually use rodenticide bait stations to suppress populations in key areas.

1.3.2 Impacts of Invasive Rodents on Islands

The introduction of invasive rats and house mice (*Mus musculus*) on islands can have significant human health and ecological impacts. The three most common invasive rat species that have been introduced on islands are the brown or Norway rat (*Rattus norvegicus*), the ship or black rat (*Rattus rattus*), and the Pacific rat (Harper and Bunbury, 2015). The presence of rats on islands and other areas of human habitation can result in negative health and safety and economic impacts to humans such as:

- Disease transmission
- Food contamination
- Agriculture and livestock impacts
- Damage to infrastructure

The ability of rats to serve as reservoirs for transmission of multiple human-related diseases is well documented (Banks and Hughes, 2012; Mazza et al., 2013; CABI, 2018). Losses to agriculture, contamination of food and damage to infrastructure have human health implications; and economic impacts such as the cost of controlling rats and repair to infrastructure, and economic losses related to reduced crop yields and food supplies.

Invasive species, and in particular rats, are recognized as the most significant threat to island biodiversity (PII, 2020). The ability of introduced rats to impact island ecosystems is due to several factors including a lack of natural predators, high reproduction rates, and a varied diet.

Ecological impacts related to the introduction of rats to island ecosystems have been summarized in various reviews (Harper and Bunbury, 2015; Shiels et al., 2014). These impacts have been noted for rat introductions to temperate and tropical island ecosystems. In some cases, rat introductions to islands have resulted in the extinction of native plant and wildlife species (Duncan and Blackburn, 2007; Bellard et al., 2016). Impacts can be direct, meaning primarily through depredation by rats on plants and animals, or indirect where rats may reduce food abundance for native wildlife or alter habitats resulting in trophic level effects. Ecological impacts related to the introduction of invasive rat species on islands include:

- Impacts to terrestrial plant communities,
- Impacts to terrestrial invertebrates (e.g., insects, snails, and crabs),
- Impacts to reptiles (e.g., lizards, tortoises, and sea turtles),
- Impacts to mammals (e.g., bats, and small rodents),
- Impacts to birds,
- Spread of invasive species,
- Disease transmission to native wildlife,
- Impacts to marine ecosystem productivity,
- Impacts to algal abundance and marine invertebrates, and
- Impacts to soil nutrients and pH.

Island ecosystems are especially vulnerable to the impacts of invasive species such as introduced rodents. Islands comprise less than 5.3% of the land area globally but support 20% of all bird, reptile, and mammal species. The Pacific islands are home to approximately 25% of the worlds globally threatened bird species. Invasive rodents are the primary threat to seabirds and island biodiversity when compared to other threats such as habitat change and hunting (Jones et al., 2008; PII, 2020). Invasive rodents will feed on all bird life stages including eggs, chicks, and adults. The impact of invasive rodents on island bird populations has been demonstrated in the many island rodent eradication projects undertaken to date and the benefits realized during the post-eradication monitoring efforts (Thibault, 1995; Jouventin et al., 2003; Newton et al., 2016). Brooke et al. (2018) evaluated rat eradication impacts by measuring population growth rates of 181 seabird populations of 69 species post-eradication and found that population growth is more rapid in new colonies compared to those already established after successful eradication. This impact was more prevalent among gulls and terns. The benefits to birds from rodent eradication also extend to other plant and animal island species (Newton et al., 2016; Graham et al., 2018; USFWS, 2019;). The benefits to invertebrates, reptiles and plant communities from rodent removal have been documented on similar islands such as the Palmyra Atoll and other tropical islands (Harper and Banburry 2015; Wolf et al. 2018).

Negative impacts related to the introduction of the Pacific rat have been reported for several sea and land bird species on various islands, including Wake Atoll (Table 2). Predation events on sooty tern chicks were observed on Wake Atoll in previous bird surveys (Gilardi and Rauzon, 2015). Other species observed on the island such as the brown noddy, wedge-tailed shearwater, Laysan albatross, and red-tailed tropicbird have also been negatively impacted by the Pacific rat on other islands.

Table 2. Sea and land bird species reported to have been impacted by the Pacific rat (Rattus exulans).

Common Name	Scientific Name	Location	Source	
Seabirds				
Brown Noddy	Anous stolidus	Kure Atoll	Woodward, 1972	
Gray-backed Tern	Onychoprion lunata	Kure Atoll	Woodward, 1972	
Sooty Tern	Onychoprion fuscata	Wake Atoll, Kure Atoll	Kepler, 1967; Woodward,	
			1972; Gilardi and Rauzon, 2015	
Red-tailed Tropicbird	Paethon rubricauda	Kure Atoll	Fleet, 1972; Woodward,	
			1972	
Bonin Petrel	Pterodroma hypoleuca	Kure Atoll	Kepler, 1967	
Bulwer's Petrel	Bulweria bulwerii	Lehua, Hawaii	VanderWerf et al., 2007	
Murphy's Petrel	Pterodroma ultima	Henderson Island	Brooke, 1995	
Kermadec Petrel	Pterodroma neglecta	Henderson Island	Brooke, 1995	
Pycroft Petrel	Pterodroma pycrofti	Lady Alice Island	Pierce, 2002	
Little Shearwater	Puffinus assimilis	Lady Alice Island	Pierce, 2002	
	haurakiensis			
Wedge-tailed Shearwater	Puffinus pacficus	Kure Atoll	Wirtz, 1972	
Laysan Albatross	Phoebastria immutabilis	Kure Atoll	Kepler, 1967	
Black-footed Albatross	Phoebastria nigripes	Kure Atoll	Woodward, 1972	
Land birds				
Tuamotu Sandpiper	Prosobonia cancellate	Tuamotos	Pierce and Blanvillain, 2004	

Common Name	Scientific Name	Location	Source	
	Seabirds			
Polynesian Ground Dove	Callicolumbae rythroptera	Tuamotos	Pierce and Blanvillain, 2004	
Atoll Fruit Dove	Ptilonopus coralensis	Tuamotos	Pierce and Blanvillain, 2004	
Sandpiper	Prosobonia sp.	Henderson Island	Wragg and Weisler, 1994	

The Pacific rat is the smallest of the three invasive rat species that most commonly occur on islands. Adults range from 4.5 to 6 inches (in) (11.4 to 15.2 centimeters (cm)) long from the tip of the nose to the base of the tail, and weigh between 1.5 and 3 ounces (oz) (28.3 and 85 grams (g)) (Figure 2). Reproduction success is dependent on food availability with up to six litters per adult female per year possible. Litter sizes range from six to eleven pups (GISD, 2015).



Figure 2. Adult Pacific rat.

The Pacific rat can live in a wide range of habitats and is limited primarily by food availability and shelter. They are good climbers but are not considered good swimmers, which generally limits their island incursions to human-assisted introductions. The Pacific rat has a generalist diet that includes plant and animals. They prey on various terrestrial invertebrate species and vertebrates such as reptiles and birds (e.g., eggs and chicks). The Pacific rat also feeds on a wide variety of plants and plant parts including seeds, stems, leaves, bark, flowers, fruits, and roots (GISD, 2015). Direct impacts to populations of these plants and animals can occur from the Pacific rat as well as indirect effects on wildlife that depend on native plants and animals on islands.

1.4 Wake Atoll Natural Resource Management Plan and Seabird Conservation Plan

1.4.1 Integrated Natural Resources Management Plan Wake Island Airfield, Wake Atoll, **Kōke**`e Air Force Station, Kaua`i, Hawai`i, Mt. Ka`ala Air Force Station, O`ahu, Hawai`i

The USAF prepared an extensive integrated natural resource management plan (INRMP) for Wake Atoll and other stations throughout the Pacific as part of its requirements under the Sikes Act (USAF, 2017). The preparation of the INRMP is consistent with AFMAN 32-7003, Environmental Conservation (USAF, 2020a). The INRMP was prepared in cooperation with the USFWS, NOAA and the Hawai'i Department of Land and

Natural Resources (DLNR). The INRMP provides a description of resources on Wake Atoll and the other Pacific stations, and a list of management goals for natural resources on each island. The INRMP also presents a list of integrated pest management goals for managing invasive species. One of the management goals is the eradication of invasive rats from Wake Atoll (Table 3).

Table 3. Integrated pest management objective for rat eradication on Wake Atoll.

	PM-3: Conduct follow-up rat eradication efforts based on lessons learned from the May 2012 efforts and additional information obtained since the initial efforts.
Tasks	Conduct necessary agency coordination and documentation required to implement the follow-up eradication effort. Develop a contingency plan to be implemented if live rats are found after the second eradication effort. Implement follow-up rat eradication efforts based on lessons learned from the May 2012 eradication efforts, additional information obtained since the initial effort and additional field research conducted by USDA-APHIS WS. Conduct surveys following the eradication effort to ensure that the effort was successful. Implement the contingency plan if live rats are found following the second eradication effort. Ensure that management practices and protocols presented in Nuisance and Non-Native Species Management-4 are implemented to minimize potential for re-introduction of rats onto Wake Atoll.

(USAF, 2017)

1.4.2 U.S. Fish and Wildlife Service Seabird Conservation Plan

The USFWS Pacific Region published a seabird conservation plan with the purpose of identifying the priorities for seabird management, research, outreach, planning and coordination (USFWS, 2005). The plan identifies seven bird colonies on islands that are a high priority for predator control, including Wake Atoll. The conservation plan proposes several management goals specific to protecting and managing seabird populations including, but not limited to:

- Coordinating with other federal and state agencies to protect important seabird colonies including those on military bases.
- Working with the U.S. Department of Defense (USDOD) and USDA to secure funds to implement the existing plan to eradicate rats from Wake.

1.5 Regulatory Considerations

USDA-APHIS is authorized to implement the proposed eradication program under the Acts of March 2, 1931, as amended, and December 22, 1987 (7 U.S.C. §§ 8351 – 8354), The Act of March 2, 1931 was amended in the Fiscal Year 2001 Agriculture Appropriation Bill, The Acts grant authority to USDA to eradicate or control injurious animals.

USDA-APHIS is preparing this EA to comply with the provisions of the National Environmental Policy Act of 1969 (NEPA) (42 U.S.C. §§ 4321 et seq.) as prescribed in implementing regulations adopted by the Council on Environmental Quality (CEQ) (40 CFR parts 1500-1508), USDA's NEPA regulations at 7 CFR part 1b, and USDA-APHIS NEPA implementing procedures (7 CFR part 372), and USAF's NEPA implementing procedures (32 CFR Part 989), for the purpose of evaluating the potential effects of the

proposed action on the human environment (40 CFR § 1508.1(m)). The proposed action does not meet the criteria for actions normally requiring an environmental impact statement (7 CFR § 372.5(a)) based on the lack of significant impacts to the human environment associated with the implementation of the proposed eradication program.

This EA examines the environmental effects associated with the proposed alternatives. USDA-APHIS will use this EA for planning and decision-making, in addition to informing the public about the environmental effects of each action. The draft EA was made available for a 30-day public comment period from July 22nd through August 23rd, 2021 at the USDA-APHIS and the Hawaii Office of Environmental Quality Control websites, and at regulations.gov (APHIS-2021-0045-0001). Announcements for the draft EA were made in the Honolulu Star-Advertiser, the USDA-APHIS stakeholder registry, and with the Hawaii Office of Environmental Quality Control. One comment was received during the 30-day public comment period from the U.S. Environmental Protection Agency (USEPA) Office of Pesticide Programs (OPP) (Appendix D). The comment letter from USEPA is also available at regulations.gov and supports the USDA-APHIS preferred alternative and analysis in the draft EA. The comment letter also provides recommendations to the final EA which were incorporated, where applicable.

The proposed cooperative rat eradication project on Wake Atoll is being carried out with consideration of all applicable federal regulations and Executive orders (EO) (Table 4).

Table 4. Federal regulations, laws and Executive orders considered in the proposed Wake Atoll rat eradication project.

Federal regulations	Executive orders
 Acts of March 2, 1931, as amended, and December 22, 1987 National Environmental Policy Act (NEPA) Endangered Species Act (ESA) Magnuson-Stevens Fishery Conservation and Management Act (MSA) and Essential Fish Habitat (EFH) Federal Insecticide, Fungicide and Rodenticide Act (FIFRA) Marine Mammal Protection Act (MMPA) Migratory Bird Treaty Act¹ (MBTA) National Historic Preservation Act (NHPA) National Wildlife Refuge System Administrative Act (NWRSA) Water Pollution Control Act of 1948, as amended 	 EO 13186 Responsibilities of Federal Agencies to Protect Migratory Birds (66 FR 3853, January 17, 2001) EO 13089 Coral Reef Protection (June 11, 1998) EO 13112 Invasive Species as amended 12/08/2016 by E0 13751

¹ The U.S. Department of the Interior Solicitor's Office issued a binding opinion (M-Opinion) on December 22, 2017 (Memorandum M-37050) that states that a permit is not required for incidental take of migratory birds. USDA-APHIS confirmed this is the status in correspondence with the USFWS dated October 20, 2020. The USFWS published a final rule on regulations governing take of migratory birds on January 7, 2021. The final rule was to be effective February 8, 2021 however the USFWS has invited public comment. USFWS is currently evaluating the final rule to determine if it still applies to incidental take. USDA-APHIS is working with USFWS, who is a cooperating agency in this project, to minimize impacts to migratory birds and adhere to responsibilities outlined in its MOU under EO 13186. USDA-APHIS will continue to communicate with the USFWS regarding any changes to the final rule and potential requirements for incidental take permits under the MBTA.

EO 13186, Responsibilities of Federal Agencies to Protect Migratory Birds, requires that each federal agency establish a Memorandum of Understanding (MOU) with the USFWS. The MOU between APHIS and USFWS provides a framework to work cooperatively to minimize impacts to migratory birds and to foster collaboration on the protection of migratory birds.

1.5.1 Previous NEPA Documentation Related to Rat Eradication Activities on Wake Atoll

The USAF prepared a final EA in 2009 for the 2012 rat eradication project conducted on Wake Atoll. The preferred alternative was the use of a brodifacoum bait, applied using aerial and hand broadcasting with some bait station use. This EA incorporates by reference the applicable information from the 2009 EA (USAF, 2009). A proposed second eradication effort, updated information regarding biological resources on the island, new pesticide registrations, and new technologies since the previous eradication effort warrant the preparation of a new EA.

1.6 Issues Considered in this EA

USDA-APHIS developed a list of topics for consideration in this EA based on issues identified in public comments submitted for other similar EAs, the scientific literature on island rodent eradication, and the use of pesticides. The following topics were identified as relevant to the scope of impacts analysis in this EA (40 CFR § 1501.2, and § 1501.3):

- human health and worker safety,
- cultural resources,
- physical environment: soil, water, and air quality,
- biological resources: animal and plant communities,
- potential impacts to threatened and endangered species,
- potential impacts to birds protected under the MBTA,
- potential impacts to marine mammals protected under the MMPA,
- potential impacts to trust resources managed by federal agencies, and
- compliance of the Agency's regulatory status decision with EOs, and environmental laws; and regulations to which the action is subject.

1.7 Project Participants

1.7.1 USDA-APHIS (Lead Agency)

The mission of USDA-APHIS WS is to provide federal leadership and expertise to resolve wildlife conflicts to allow people and wildlife to coexist. WS conducts program delivery, research, and other activities through Regional and State Offices, and the National Wildlife Research Center (NWRC) and its Field Stations, as well as through its National Programs. NWRC is the research unit of the USDA-APHIS WS program where scientists and staff find solutions to challenging wildlife damage management problems related to agriculture, natural resources, property, and human health and safety. This effort includes working in partnership with stakeholders to protect natural resources and critical infrastructure on islands that can be negatively impacted by invasive species.

1.7.2 USAF (Cooperating Agency)

Wake Atoll is under the administrative control of the Department of the Air Force, and under command authority of the Pacific Air Forces Regional Support Center, which is part of the 11th Air Force headquartered at Joint-Base Elmendorf-Richardson, Alaska. The USAF manages Wake Atoll, which serves as a critical trans-Pacific refueling station for military aircraft and supports MDA testing activities. The USAF, working collaboratively with the USFWS, is also responsible for managing and protecting the natural resources on the island.

1.7.3 USFWS (Cooperating Agency)

The USFWS is the primary federal government agency dedicated to conservation, protection, and enhancement of fish, wildlife and plants and their habitats. The USFWS is the only federal agency whose primary responsibility is the conservation and management of these natural resources. The mission of the USFWS is "to work with others to conserve, protect and enhance fish, wildlife and plants and their habitats for the continuing benefit of the American people." The Wake Atoll National Wildlife Refuge is part of the National Wildlife Refuge System, which is a network of lands and waters managed by the USFWS. These lands and waters are managed for conservation and restoration of fish, wildlife, and their supporting habitats. The Wake Atoll National Wildlife Refuge includes 495,515 acres of submerged lands and waters surrounding the island out to 12 nautical miles from the mean low water line of the atoll. The refuge is also part of the PRIMNM that is cooperatively managed by the USFWS and NOAA.

1.7.4 Island Conservation

Island Conservation (IC) is a non-government organization with a mission to "prevent extinctions by removing invasive species from islands." IC began in 1994 and became an international non-profit organization in 1997. Since that time, IC has worked with local communities, government agencies, and conservation organizations to prevent the extinction of globally threatened species. IC is a global leader in the development of comprehensive and humane plans for removing invasive species, conducting research, and implementing removal of invasive species that provide conservation benefits to island ecosystems. The work to date by IC and its partners has resulted in the restoration of 64 islands worldwide benefitting 1,195 populations of 487 species and subspecies.

1.7.5 MOU between USDA-APHIS WS, USFWS and Island Conservation

The purpose of this 2016 MOU is to "further wildlife conservation and ecosystem management interests and responsibilities for the islands, atolls and reefs under the jurisdiction of the United States." This includes restoration and protection efforts where invasive species such as rodents and other introduced species have had impacts on island ecosystems (Appendix E).

Chapter 2 Alternatives

This chapter describes the preferred alternative and the no action alternative, or baseline conditions, on Wake Atoll against which the preferred alternative will be compared to assess impacts to the human environment. NEPA regulations (40 C.F.R. § 1508.25) require the scope of analysis to include a no action alternative in comparison to other reasonable courses of action. Reasonable alternatives refer to those actions that are technically and economically feasible, meet the purpose and need of the proposed action, and where applicable, meet the goals of the agency. This chapter also describes the alternatives that were considered but not analyzed in the environmental consequences section of the EA. The alternatives not analyzed are not technically or economically feasible or do not meet the management goal of eradication of the Pacific rat from Wake Atoll.

2.1 Summary of Rodent Eradication Efforts on Island Ecosystems

Invasive mammal eradication projects have been completed in both temperate and tropical island ecosystems. To date, there have been 1,233 completed mammalian eradication attempts on islands (classified as whole island events, where data quality is good or satisfactory, and excluding domestic populations and reinvasion events), with an 88% success rate across 806 islands. More than 60 countries and territories have attempted mammalian eradications (DIISE, 2018). Globally, there have been 138 completed Pacific rat eradication projects on island ecosystems that used rodenticides, with an approximate 80% success rate (DIISE, 2018). Howald (2020) reports that approximately 90% of the reported successful rodent eradications to date used second-generation anticoagulants (SGAR), with approximately 72% using baits containing either 20, 25, or 50 parts per million (ppm) brodifacoum.

Lessons learned from previous eradication efforts have been used to develop principles and best management practices to increase the likelihood of successful eradications for future eradication projects. While each eradication project provides a unique set of challenges, there are basic principles that can be applied to all of them. Parkes (1993) identified three principles to address island invasive species eradication efforts:

- Every individual targeted must be put at risk with the proposed removal technique(s).
- The technique(s) must remove individuals at a rate faster than they can replace themselves (i.e., breed).
- Immigration must be zero, or effectively be managed to zero (i.e., identify and respond effectively to eliminate any introduction).

Howald et al. (2007) further refined these principles specific to rat and mice island eradication projects:

- Deliver a highly palatable bait containing a toxic rodenticide into every potential rodent territory.
- Ensure bait is available for long enough that every rodent has access to a lethal dose.
- Time the baiting operation to when the rodent population is most likely to consume the bait.
- Minimize the short-term risks and impacts to nontarget wildlife, people, and the environment from disturbance and the rodenticide wherever possible (i.e., the benefits of the eradication must outweigh the costs).
- Biosecurity procedures must be able to sustain the eradication with effective prevention, detection, and response to any incursion.

Eradication project planning and implementation continue to improve as lessons are learned from previous eradication efforts. The Pacific Invasives Initiative (PII) provides a toolkit for project managers and eradication team members based on previous experience with mammal eradication projects on islands in the Pacific (PII, 2020). The toolkit provides a five-step process to follow to ensure the likelihood of a successful eradication: project selection, feasibility study, project design, operational planning, and implementation. Common to all five stages is stakeholder engagement, monitoring and evaluation, and biosecurity. Additionally, best management practices have been developed that will further increase the likelihood of successful eradication of invasive rodents from island ecosystems (Keitt et al., 2015; Broome et al., 2017).

2.2 Feasibility of a Second Rat Eradication Project on Wake Atoll

The 2012 rat eradication attempt on Wake Atoll successfully removed the Asian rat, but the Pacific rat was only eradicated on Peale Island, and not Wake and Wilkes Islands. Reasons for rodent eradication failures fall into three broad categories: Category 1: the baiting component of the operation was not completed (removal efforts were incomplete), and therefore, not all individuals were exposed to the eradication method; Category 2: the operation was completed but not all individuals were removed despite exposure to the eradication method; and Category 3: the operation was completed, all existing target animals were removed, but rapid recolonization occurred (Kappes et al., 2019). Recolonization was eliminated as a cause of the failed eradication of the Pacific rat in the 2012 Wake Atoll project based on genetic analysis conducted on the remaining rat population (Griffiths et al., 2014; Hanson et al., 2020).

Follow up eradication attempts can achieve successful eradication with appropriate planning and recognition of measures that may have resulted in the initial failure to remove rodents. Samaniego et al. (2020a) reported that rodent eradication was achieved in 86% of the cases where a second eradication effort was required on islands.

Data gaps and uncertainties identified in the post-eradication analysis for Wake Atoll were highlighted by Brown et al. (2013) and Samaniego et al. (2020a). Many potential factors behind the failure to eradicate Pacific rats were identified in these reviews, but, the failure of the first eradication attempt was likely one or a combination of the five factors leading to Category 1 and Category 2 failures.

- 1. A poor understanding of Pacific rat use of habitats such as *Pemphis (Pemphis acidula*), commonly referred to as pemphis and underground and abandoned structures likely caused bait gaps or localized shortages in bait availability (Category 1 failure).
- Inadequately designed baiting methodology in commensal and intertidal environments, and overly
 complicated combinations (and integration) of various baiting methodologies likely caused bait
 gaps or localized shortages in bait availability (Category 1 failure).
- 3. Low overall bait application rates with insufficient coverage and some known application errors or difficulties caused bait gaps or localized shortages in bait availability (Category 1 failure).
- 4. Rats breeding during the operation may have caused temporal or spatial unavailability of bait to juveniles emerging from natal nests after applications (Category 1 failure).

- 5. Speculation that there was behavioral avoidance of bait by a small percentage of breeding females (Category 2 failure). Samaniego et al. (2020b) found that this was not the case for the Pacific rat as rat breeding did not impact bait consumption.
- 6. A poor understanding of interactions between Asian and Pacific rats that might have resulted in inadequate bait accessibility for the Pacific rats (Category 1 failure).

Brown et al. (2013) provided several recommendations for a second eradication attempt.

- 1. Existing eradication best practice documents have been developed that could be used as a basis to develop specific tropical island versions of eradication best practices. These documents need to be used in the development of future operational plans and baiting strategies, and any deviations from such best practice principles need to be justified within the documents.
- 2. A thorough and connected planning process needs to be followed with attention to ensuring that all aspects of each step are addressed adequately. Vital components of the planning process need to address all the key issues and need to be critically reviewed by independent eradication experts.
- 3. Compliance with regulations and island manager-imposed conditions is a necessity; however, the acceptance of such restrictions where they may cause deviation from eradication of best practice principles should be acknowledged by operational planners and stakeholder agencies as potentially compromising the prospects for a successful outcome. Wherever federal or site-specific requirements compromise efficacy, they need to be identified early so that a special exemption can be sought, or the risks openly acknowledged by all parties.
- 4. Agreements on paper need to match the practicality of successful implementation on the ground.
- 5. Focus needs to be given to island residents and how they can be incentivized to help maximize the potential for successful eradication.
- 6. Prior project data and reviews of project documents, and methodology must be considered in planning the eradication.
- 7. Contingency planning is needed to ensure only the most essential operations occur during the brief window of active bait distribution. Thus, overriding priorities such as airfield operations need to be addressed prior to eradication efforts to optimize success.
- 8. A single project manager should lead the eradication process and be involved in the project from start to finish. The project manager should have a high degree of rat eradication expertise and should be allowed to operate relatively freely with some flexibility within the bounds of an operational plan that has been approved by all key stakeholders.

- 9. Key staff on the eradication team should have considerable familiarity with Wake Atoll, its inhabitants, and off-island managers.
- 10. Flexibility is required in the determination of bait rates, either by more detailed bait uptake monitoring or incorporating an appropriate margin of error in the bait rates. Allowances need to be permitted for adaptive situations, such as extra baiting levels in special treatment areas or supplemental applications where baiting has been deemed insufficient.
- 11. Stakeholders should be prepared to postpone the project if predetermined conditions are not met at predetermined times.
- 12. The feasibility study for the eradication project needs to identify all issues of concern, and subsequent work should attempt to resolve the issues before the operational planning commences. The entire feasibility assessment and subsequent planning process needs to be revisited and the key issues addressed more fully prior to implementing a second attempt to eradicate Pacific rats on Wake Atoll.
- 13. Resources should be allocated for post-operational monitoring. Options such as post-operational use of rodent detecting dogs to locate surviving rats should be evaluated. Any detection made could be followed up by pre-determined rapid response measures.
- 14. Bait palatability needs further research, especially where abundant alternative food resources occur, and during rat breeding. The possible effect of ant activity on bait palatability to rodents also warrants investigation. Preference trials could be conducted between ant-tainted and fresh-bait palatability to rats.
- 15. More data should be collected on rat population and breeding indices, in conjunction with plant phenology (especially known rat food sources) and year-to-year climate cycles and variation, to further refine the optimum times to undertake eradication on Wake Atoll and other tropical islands.
- 16. Immediate pre-drop monitoring should be completed on rat and crab densities to ensure to the extent possible that populations (or crab activity) are comparable to earlier data. Any increases in numbers should warrant re-evaluation of intended bait rates.
- 17. Staff scheduling should ensure all legal and critical staffing requirements (i.e., presence of authorized pesticide handlers and GIS personnel) are covered at all stages of the project. Potential replacements also need to be identified and on-call if required so not to compromise the project due to the loss of a key person.

In 2014, USAF began working with USDA-APHIS to address uncertainties and data gaps identified in the post-eradication reviews for Wake Atoll. This work along with additional efforts between USDA-APHIS, USAF, and IC have been used to determine the feasibility of a second eradication attempt (Table 5). A narrative version of this summary is available including tabulation of remedial efforts by eradication failure risk factor (Kappes et al., 2020b).

Table 5. Studies evaluating components of feasibility for a second rat eradication attempt on Wake Atoll.

Study	Objectives and Results	Documentation
Wake Island: Efficacy of rodenticide baits for control of Pacific rats (<i>Rattus exulans</i>), and Pacific seabird and shorebird surveys	Three-day, no-choice bait trials with Brodifacoum-25W Conservation (B-25W) and Diphacinone-50 Conservation (D-50) demonstrated both baits were highly palatable and efficacious (100% mortality). Rats generally preferred bait to locally harvested alternative foods in a three-day two-choice test, though no rats died from bait consumption because studies were terminated prior to observing mortality. The intent of the study was to determine if rats preferred bait over alternative food sources.	Shiels et al., 2015
Wake Atoll pemphis habitat rodenticide application strategy	Intertidal pemphis habitat was not adequately treated during the initial eradication due to concerns for rodenticide entering the marine environment. This study established that rats do regularly forage in this habitat and developed two strategies for treating the area while minimizing marine contamination.	Siers et al., 2017; Siers et al., 2018
Placebo bait uptake trial to test feasibility of Pacific rat eradication on Wake Atoll	This placebo trial evaluated uptake of nontoxic B-25W pellets applied at the label's standard broadcast application rates of 18 kilograms/hectare (kg/ha) for the first application followed by a second application of 9 kg/ha in mixed shrub/grassland, closed-canopy forest, and Solid Waste Accumulation Area (SWAA). Bait persistence was adequate at mixed and forest plots, but bait disappeared too rapidly at SWAA.	Niebuhr et al., 2020
Review of the 2013 Wake Atoll Post- Eradication Evaluation and Data Gap Analysis	This review followed Brown et al. (2013) to identify any data gaps remaining and to make recommendations for a second eradication attempt for Pacific rats.	Hanson et al., 2020
Relative acceptance of brodifacoum pellets and soft bait sachets by Pacific rats using commensal, solid waste aggregation, and natural areas on Wake Atoll	The two-choice bait trials evaluated whether Pacific rats captured from commensal areas on Wake Atoll were conditioned to softer food items, making hard pellets less palatable. Results from this study demonstrated that rats from commensal areas did not prefer the soft bait sachets compared to B-25W pellet bait. In addition, acceptance, and efficacy of the soft bait sachets in a subsequent no-choice bait trial was low.	Kappes et al., 2020a
Subterranean baiting strategies for eradication of Pacific rats from Wake Atoll	This study assessed strategies for deploying and rebaiting bait stations in commensal areas and subterranean rat habitats. Data from this study updated the existing GIS database for structures and subterranean habitats on Wake Atoll.	In prep
Wake Atoll SWAA supplemental biomarker trial for Pacific rat eradication	This study evaluated broadcast application rate(s) with non-toxic B-25W to ensure bait persistence in the SWAA.	In prep
Lessons learned from failed island rodent eradications redone successfully: Implications for the second rat eradication attempt on Wake Atoll	This review looked at past failed island rodent eradication projects where subsequent eradication attempts succeeded, and synthesized key factors for remediating causes of the initial failures. The lessons learned were then applied to the initial eradication failure on Wake Atoll to inform planning for a second eradication attempt for Pacific rats.	Samaniego et al., 2020a
Revised operational plan for eradication of Pacific rats from Wake Atoll	USDA-APHIS and IC incorporated the new knowledge and recommendations for a second eradication attempt for Pacific rats in the revised operational plan for Wake Atoll.	Appendix E
Eradication mobilization/demobilization cost analysis	USDA-APHIS WS NWRC prepared initial cost estimates for the second eradication effort on Wake Atoll.	In prep

Since the 2012 rat eradication project on Wake Atoll, additional recommendations or best management practices have been proposed to increase the likelihood of a successful rodent eradication (Keitt et al., 2015; Broome et al., 2017). Keitt et al. (2015) made the following recommendation for rat eradication efforts on tropical islands:

- Subsequent broadcast applications should be the same application rate as the first application.
- Bait broadcast application rates should target a minimum of 4 consecutive nights of bait availability (per application) across all habitats on the island.
- Increasing the time between the two bait applications
- Bait broadcast applications should use a 50% swath overlap to minimize risk of bait gaps.

Reviews of the initial rat eradication effort on Wake Atoll, and information gathered from studies conducted by USDA-APHIS WS NWRC and IC, were used to inform the preferred alternative for the proposed Pacific rat eradication attempt on Wake Atoll. Subject matter experts from USDA-APHIS WS, USDA-APHIS WS NWRC, IC, and USFWS formed a technical working group that developed the preferred alternative for the proposed eradication of the Pacific rat on Wake Atoll.

2.3 Preferred Alternative

The preferred alternative is the use of aerial and ground-based rodenticide applications on Wake Atoll, including Wake Island, Wilkes Island and Peale Island. Peale Island is considered rat-free however potential incursions to the island since the last survey require treatment to ensure rat eradication from all three islands. Wake Atoll has a variety of natural environments and man-made structures that require a variety of application methods. The method of application will depend on site-specific factors such as:

- Site type (enclosed/indoor or open/outdoors),
- Habitat or terrain type,
- Site use (e.g., food preparation, living guarters, and industrial areas),
- Site accessibility,
- Worker safety, and
- Proximity to environmentally sensitive areas.

Brodifacoum will be the primary toxicant used for the eradication; however, alternative rodenticides and mechanical control measures will be employed where appropriate. The eradication program at Wake Atoll will consist of a primary eradication effort followed by post-eradication activities that will increase the likelihood of eradication of the Pacific rat. In summary, the preferred alternative will include:

- Primary eradication effort:
 - Two aerial applications, supplemented with ground applications as needed, of Brodiacoum-25W Conservation (B-25W) pellets across the entire land area of Wake Atoll at up to 45 pounds per acre or 50 kg/ha per application, with an interval of approximately 21 days in between applications (with a range of 14 to 28 days depending on weather conditions and logistical considerations), and a possible third supplemental "middle" aerial broadcast up to 50 kg/ha in areas with high bait disappearance rates observed following the first application,

- o Trapping and hand baiting applications of B-25W pellets or brodifacoum all-weather blocks using some combination of the following, bait bolas/sachets, floating or elevated bait stations, bait trays, bait stations, burrow baiting, and/or canopy baiting, and
- o Implementation of mitigation measures to protect human health and environmentally sensitive areas.

Post-eradication effort:

- o Hand baiting or ground broadcast applications of B-25W pellets up to 50 kg/ha in areas with continuing evidence of rat activity for a period of up to eight months,
- Hand baiting applications of B-25W pellets or brodifacoum all-weather blocks using either bait bolas/sachets, floating or elevated bait stations, bait trays, bait stations, burrow baiting, or canopy baiting,
- o Trapping and alternative rodenticide product use in localized areas with continued rat activity and other high-risk areas in post-eradication treatments, and
- o Ensure continued implementation of the Wake Island Airfield (WIA) biosecurity plan to ensure rodents are not reintroduced to Wake Atoll in the future (Appendix F).

A Commensal Manager will be stationed on Wake Atoll for a period of up to 13 months. The Commensal Manager will work with USAF personnel and civilian contractors strengthening engagement and supporting project objectives, ultimately increasing the potential for project success. This will include activities such as outreach to Wake Atoll residents to eliminate human based alternative food sources for the Pacific rat. The Commensal Manager will also assist with pre-eradication bait station deployment, pre-baiting, and conduct post-eradication activities in areas where rats may not have been fully removed in the initial B-25W application.

2.3.1 Bait Selection

The preferred toxicant formulation for the Wake Atoll eradication is B-25W, the same formulation that was used in the 2012 eradication operation. B-25W is formulated into a ½" pellet that contains 0.0025% w/w (weight per weight or weight concentration of a solution) brodifacoum as the active ingredient (ai). Brodifacoum was chosen as the primary active ingredient for the Wake Atoll rat eradication project due to its successful use in previous eradication efforts. Approximately 90% of the reported successful global rodent island eradications to date have used second-generation anticoagulants (SGAR), with approximately 72% using baits containing either 20, 25, or 50 ppm brodifacoum Howald (2020). Brodifacoum is also the preferred rodenticide used in U.S. island rodent eradication programs (Witmer et al., 2011). Brodifacoum is the preferred rodenticide for island eradications due to its high toxicity to rodents typically after just one feeding (Howald, 2020). The high efficacy and toxicity of brodifacoum to rodents also results in toxicity concerns for nontarget organisms. Mitigation measures have been developed to reduce and minimize the risk of brodifacoum to nontarget organisms while still resulting in successful rodent island eradications (Howald, 2020).

The pellet contains a blue dye intended to reduce nontarget bird exposure. Blue and green dyes added to pellets have been shown to deter or reduce bird consumption reducing the risk of rodenticide exposure (Hartley et al., 1999; Marples et al., 1998; Hartley et al., 2000; Weser and Ross, 2013).

USDA-APHIS currently maintains pesticide registrations with the U.S. Environmental Protection Agency (USEPA) for two brodifacoum products labelled for island conservation use:

- Brodifacoum-25W Conservation (EPA Reg. No. 56228-36) (Appendix G)
- Brodifacoum-25D Conservation (B-25D) (EPA Reg. No. 56228-37)

The B-25W formulation is designed for use in wet, tropical environments and the B-25D formulation is designed for use in dry environments. Both products are restricted use pesticides (RUP) due to the potential hazards to nontarget species and must be applied by certified pesticide applicators or persons under their direct supervision.

USDA-APHIS also currently maintains the registration of a supplemental label for B-25D (Accepted July 10, 2019) for a future house mouse eradication project on Midway Atoll National Wildlife Refuge's Sand Island.

USDA-APHIS has previously registered supplemental labels for previously completed rodent eradication projects on Palmyra Atoll (B-25W), Wake Atoll (B-25W), and Desecheo Island (B-25D). USDA-APHIS also currently maintains the registration of a supplemental label for B-25D (Accepted July 10, 2019) for a future house mouse (*Mus musculus*) eradication project on Midway Atoll National Wildlife Refuge's Sand Island.

USDA-APHIS submitted a supplemental label application to USEPA in July 2021 for the proposed use of B-25W on Wake Atoll. The maximum broadcast application rates proposed on the B-25W supplemental label for Wake Atoll is up to 45 pounds per acre or 50 kg/ha per application which are lower than the maximum broadcast application rates approved by USEPA in 2019 for both the Midway Atoll and the Palmyra Atoll supplemental labels.

USDA-APHIS is also working with another registrant, Bell Laboratories, Inc., who has submitted a supplemental label application to USEPA in July 2021 for a brodifacoum block product (FORMUS® All-Weather Blox™; EPA Reg. No. 12455-108) for hand baiting applications on Wake Atoll (Appendix G). The product is a reddish-brown, weather-resistant block that contains 0.0025% w/w brodifacoum.

2.3.2 Aerial Broadcast Applications

Aerial broadcast applications of B-25W will be made using either a helicopter or an Unmanned Aerial Vehicle (UAV). The use of either a helicopter or UAV carrying a bait hopper to distribute bait over the targeted area will depend on site-specific conditions on Wake Atoll at the time of application including weather conditions, habitat type, and helicopter pilot safety. The operation of the helicopter or UAV will be approved by USAF and USDA-APHIS WS and accomplished under professional guidance and coordination with the onsite safety manager. USDA-APHIS will follow all applicable agency guidelines regarding the safe use of helicopters and will comply with USAF, including AFMAN 32-1053, and applicable Federal Aviation Administration (FAA) requirements during aerial bait applications (USAF, 2019).

Aerial bait applications require adequate bait coverage at a pre-determined rate to ensure success. To ensure that the aerial bait applications are carried out successfully, the following measures will be implemented:

- Pilots will fly a predetermined application path. The application path will be monitored onboard the helicopter (or remotely when using a UAV) using a Differential Geographic Positioning System (DGPS). The DGPS will provided the guidance needed to ensure bait application gap and overlap avoidance.
- The application rate will be calculated using the quantity of bait broadcast and area covered, with overlaps in the bait swaths recorded by the DGPS tracking system.
- Adjustments in bait flow rates, helicopter/UAV speeds, and flight lines will be made as necessary to meet intended application rates and ensure maximum application rates are not exceeded.

To make bait available to all possible rat home ranges on the island, bait will be applied across the entire land area of Wake Atoll with every reasonable effort made to prevent bait spread into the marine environment. The baiting regime will follow the common practice of flying parallel, overlapping swaths across the island. On the coastal perimeter, a deflector attached to the hopper will be used to prevent bait spread into the marine environment. An additional full swath coastal buffer will be flown at a 40-m distance from the coastline to fill any potential gaps at the end of the interior parallel flight lines.

Helicopter flight width swaths are the uniform distance of bait broadcast from the hopper, ranging from 164 to 246 ft (50 to 75 m) in length. Flight swaths will be flown in a parallel pattern, with subsequent flight swaths overlapping the previous swath by approximately 50 % (all parallel flight lines will have 50% overlap to achieve a consistent bait rate) to ensure no gaps in bait coverage. Narrow swath or trickle baiting may also be used adjacent to sensitive habitats. Trickle baiting uses a 1-2 m swath width allowing for more precise application of bait pellets to the target site

The typical swath width for UAV bait applications is 131 to 197 ft (40 to 60 m) but will vary depending on bait size and width. Deflectors for directional swath applications on either side of the UAV can be used for coastal perimeters and around sensitive habitats. Narrow swath baiting can also be used around sensitive habitats or narrow application sites.

Any gaps in treatment coverage that are identified during aerial applications using helicopter or UAV are typically treated on the same day to ensure bait availability for a minimum of four consecutive nights. Gap treatments would typically be done at the end of the day or immediately the next day depending on weather conditions.

2.3.2.1 Helicopter

Helicopter models considered for the aerial broadcast operations will include the Bell 206B Jet Ranger, Bell 206L4 Long Ranger, or other small- to medium-sized aircraft, guided by onboard DGPS and computer. The bait will be applied from a specialized bait hopper slung approximately 19.7 to 29.5 feet (ft) or 6 to 9 meters (m) below the helicopter (Figure 3). These hoppers are composed of a bait storage compartment, a remotely triggered, adjustable outflow gate to regulate bait flow out of the storage compartment, and a motor-driven broadcast device that can be turned on and off remotely and independently of the outflow gate. Helicopter operations for the bait application require low altitude overflights covering the entire land

area of Wake Atoll. The helicopter will fly at a speed ranging from 25 to 50 nautical miles per hour (knots) (46 to 93 km per hour or 29 to 58 miles per hour) at an average altitude of approximately 164 ft (50 m) above ground level (USAF, 2009).



Figure 3. Helicopter rodenticide application using a bait hopper.

The aerial baiting helicopter will have a differential Tracmap GPS unit, or similar system, installed that is designed for agricultural use. The software on the GPS will load the island map and create flight lines for treatment at the 50% overlap and track coverage for the full swath, narrow swath, and directional half-swath applications. The GPS unit will map the flight path with buffers but does not calculate bait density from overlap. The track map data is downloaded onto a USB thumb drive and collected by the project aerial GIS person each time the helicopter sets down to re-fuel. Ground personnel will create bait coverage and bait density maps and can determine where gaps in coverage exist. Flight line data is downloaded from the aircraft throughout the day during re-fueling or battery swaps and is analyzed in real time to adjust the application rate and identify gaps in coverage. The pilot can track coverage in real time and retreat large gaps. However, a fine scale analysis is still required to identify smaller gaps and areas with low bait density.

2.3.2.2 UAV

A UAV (Unmanned Aerial Vehicle) is an aircraft that can fly a pre-set course with the help of an autopilot and Geographic Positioning System (GPS) coordinates. UAV use in agriculture, including pesticide applications, has become more common and expanded as the technology has progressed. UAVs offer several advantages compared to conventional aerial pesticide applications using planes and helicopters. UAVs are easier and more cost-effective to deploy and operate, reduce operator exposure to pesticides, eliminate pilot hazards, and allow for more precise pesticide applications. Typically, UAVs are accurate to within 1-m of a GPS coordinate and the dispersal system is automated reducing the risk from either over-

bating of baiting gaps. In the case of applications for island rodent eradication, UAVs may be less disturbing to birds, have a lower risk of bird air strikes due to their size, and have no helicopter pilot risk. Two gasoline multi-copter vertical take-off and landing UAVs capable of 50 kg payload each could be used for the Wake Atoll rat eradication (Figure 4).



Figure 4. UAV proposed for aerial application use on Wake Atoll.

Staging areas for UAV use will be near the baiting area, where practical. During application the UAV pilot will use two data feeds from the UAV in real-time. One is a live video which provides quality control for the bait spreader to ensure no bridging or malfunctions, as well as reviewing the UAV flight path. Bridging occurs when the bait pellets inside the hopper form a "bridge" preventing the bait from exiting the hopper. This can occur with UAV or helicopter applications. The second is a flight log and telemetry data that can be used to review the GPS location of the UAV from the ground control station to confirm that it stays on its pre-programmed flight path. After the flight mission, the flight log will be downloaded and reviewed to ensure all treatment areas are baited appropriately without gaps.

2.3.3 Ground Applications

Ground-based brodifacoum applications (pellet and block products), as well as some alternative rodenticides, will be made using various methods (Table 6). A variety of ground application methods is required due to the varied habitats and man-made structures present on Wake Atoll.

Table 6. Ground application methods for rodenticide bait products on Wake Atoll.

Ground application Method	Description
Hand broadcast	Rodenticide is broadcast or scattered across the application area by hand or ground-based application equipment. Hand broadcast will be used for areas that will not be treated using aerial broadcast, were missed during an aerial broadcast application, or for post-eradication applications in areas with continued rat activity.
Bait sachets/blocks	Bait sachets are small bags of pellets made with rodent accessible materials. Bait sachets/blocks will be thrown into areas that are inaccessible or unsafe for applicators to enter. Devices, such as slingshots, t-shirt cannons, or UAVs, may be used to apply baits in these areas.
Bait stations and bait trays	Bait stations can be any type of tube or bait box with a lid. Bait trays have an open top but must keep the bait off the ground. Bait trays are particularly useful for rats that will not enter enclosed bait stations.
Floating bait stations	Bait stations are typically T-shaped (inverted) plastic bait stations attached on top of a piece of foam and tethered to a stationary object in a way that allows them to rise vertically. Floating bait stations are spaced on a grid within intertidal areas that are periodically inundated with water. Elevated bait stations and canopy baiting will be used for ocean-facing shores because floating bait stations would be overly vulnerable to being compromised by wind and waves.
Canopy baiting	Enclosed bait stations, sachets, or blocks are attached to the branches or trunks of trees or shrubs. Sachets or blocks can also be tied at intervals along a continuous line or string (e.g., daisy chain) that extends through the canopy or shrubs. Canopy baiting is useful for exposing rats that can climb vegetation such as the Pacific rat.
Burrow baiting	This type of ground application involves placing bait within the entrance of an active rat burrow. Burrows are flagged, monitored for activity, and bait reapplied if the bait is removed.

2.3.4 Alternative Rodenticide Use for Post-Eradication Activities

Brodifacoum (pellet or block products) will be the primary rodenticide active ingredient used during the eradication on Wake Atoll and will continue to be used during post-eradication activities to remove any surviving rats. However, alternative rodenticides targeting localized sites such as commensal areas, the SWAA and other areas may be needed to ensure the removal of any rats that may not be susceptible to B-25W baits (Table 7). These alternative products could be used, in addition to or instead of the aforementioned brodifacoum products, by trained project staff to remove remaining Pacific rats (if any) for up to eight months post the primary broadcast applications referred to hereafter as post-eradication. These products are meant to provide the project staff the greatest flexibility to address Pacific rats that may not have received a lethal dose during applications of B-25W or brodifacoum blocks. Pacific rats may not receive a lethal dose of brodifacoum due to neophobia, unlearned food avoidance and learned food aversions (O'Connor and Eason, 2000).

Table 7. Alternative rodenticide products proposed for use on Wake Atoll.

Product Name	Active Ingredient (% w/w)		
DITRAC® D-50 Pellets	Diphacinone (0.005)		
(EPA Reg. No. 12455-147)			
ZP® Tracking Powder (EPA Reg. No. 12455-16) ¹	Zinc phosphide (10)		
Bromethalin-100 Conservation Place Packs and	Bromethalin (0.01)		
Bromethalin-100 Conservation Blocks (registration			
applications in review)			

¹ZP Tracking Powder can be used during the primary eradication and post-eradication effort.

DITRAC D-50 Pellets is currently registered by Bell Laboratories for island conservation use and will not require a supplemental label for the proposed use (Appendix H). DITRAC D-50 Pellets could be locally applied by hand as allowed on the label including hand broadcast, as well as use in bait stations, burrow baiting, and canopy baiting. DITRAC D-50 Pellets would be used for Pacific rats that survive the primary bait application and appear to be avoiding the brodifacoum pellets and blocks (Siers et al., 2017).

USDA-APHIS is working with Bell Laboratories who submitted a supplemental label application for ZP® Tracking Powder (EPA Reg. No. 12455-16; 10% w/w zinc phosphide; Appendix H) to USEPA in July 2021. ZP Tracking Powder could be used in cases where rats will not consume baits and would be hand applied outside of man-made structures or into structural voids. It may be sprinkled onto areas of dry ground or on open trays placed within constricted areas where rat trails are present, forcing them to traverse through the product. ZP Tracking Powder exposure occurs when the rats walk through the powder and then lick the product off their fur and skin.

USDA-APHIS has two new island conservation registration applications, Bromethalin-100 Conservation Place Packs and Bromethalin-100 Conservation Blocks, in review with USEPA. These submissions are a repackaging of two F-Trac® bait products commercially available from Bell Laboratories. Bromethalin baits have successfully been used for island eradication projects in the past to target rodents that survived or were not susceptible to the primary bait applications. Bromethalin baits have been used in rodent eradication and control efforts on Rose Atoll, Palmyra Atoll, Kure Atoll, Maritime National Wildlife Refuge, Midway Atoll Spit and Eastern Islands, HI (USDA, 1993; USEPA, 2004; USEPA, 1995; Witmer et al., 2011).

If registered and needed on Wake Atoll, the bromethalin baits could be used in bait stations, burrow, or subterranean baiting, or used in canopy baiting or floating bait station applications.

No alternative rodenticides will be used on Wake Atoll without a USEPA-approved label for the intended uses.

2.3.5 Mechanical Trapping

In any areas where baiting or tracking powder is not allowed or to supplement rodenticide applications, a combination of live traps, snap or other body gripping traps, glue traps, or Goodnature A24 traps will be used. Traps may also be used throughout the project site to monitor rat captures so as to better inform further trapping and baiting efforts.

2.3.6 Use Sites and Application Methods for Brodifacoum 25-W

Wake Atoll has a variety of man-made and natural features that warrant a variety of application methods. These methods will increase the likelihood that all Pacific rats are exposed to a lethal dose of rodenticide. Table 8 provides a summary of the use sites and brodifacoum application methods that are proposed for the Pacific rat eradication project on Wake Atoll.

Table 8. Site specific factors and proposed application methods for the primary brodifacoum bait application on Wake Atoll.

Use Site	Proposed Application Methods ¹
Outdoor, terrestrial areas	Aerial or hand broadcast, bait sachets or blocks, canopy baiting, bait stations and bait trays, and burrow baiting may be used in all outdoor, terrestrial areas.
Freshwater wells and water tanks	Aerial or hand broadcast may be used over freshwater wells and tanks if they are covered or drained.
	Hand broadcast, bait stations, and bait trays may be used around uncovered, freshwater wells and tanks.
Inland bodies of water	Aerial or hand broadcast may be used over covered, inland water bodies.
	Aerial or hand broadcast may be used around uncovered, inland saltwater or brackish waterbodies or wetlands, but must be made above the mean high tide line using a bait hopper or bucket equipped with a deflector (helicopter) or directional spreader (UAV) that directs bait away from the water, or a narrow swath bucket (helicopter or UAV).
	Aerial or hand broadcast may be used around uncovered, inland, freshwater pools and ponds, but not within 3.3 ft (1 m) of the water's edge.
Coastal shoreline	Coastal shoreline areas may be treated above the mean high tide line using a bait hopper or bucket equipped with a deflector (helicopter) or directional spreader (UAV) that directs bait away from the water, or a narrow swath bucket (helicopter or UAV).
	Complex rocky outcroppings with periodically inundated tidal sloughs may be hand broadcast or aerially baited using a trickle bucket (UAV). Dropping bait into the water will be avoided.
	Canopies of coconut trees (Cocos nucifera) growing out over open water or wetlands may be canopy baited.
	Most of the coastal intertidal mosaic of emergent land and tidal sloughs with impenetrable stands of pemphis vegetation is found in the southeast lagoon-side of Wake Island. These areas cannot be aerially baited without dropping substantial amounts of bait into the marine environment. Therefore, floating bait stations, elevated bait stations, and canopy baiting will be used in combination for the lagoon of Wake Island.
	To avoid having bait accidently enter the water, this area will be baited with a combination of floating and elevated stations as well as where practical with canopy baiting

¹ All rodenticide application methods and use sites will be limited to what is allowed by USEPA on the pesticide label(s) and by USAF.

Use Site	Proposed Application Methods ¹
Inside and around the outside of non-residential and non-food use,	Aerial or hand broadcast may be used around and over the exteriors of non-residential and non-food use, inhabited, man-made structures.
inhabited, man-made structures	Bait stations, bait trays, and bait sachets may be used inside and around non-residential and non-food use, inhabited buildings, and other man-made structures. Bait stations and bait trays that are outdoors may be elevated to prevent nontarget species access, as appropriate.
Inside and around the outside of uninhabited or	Aerial or hand broadcast may be used around and over the exteriors of uninhabited or abandoned, man-made structures.
abandoned, man-made structures	Hand broadcast, bait stations, bait trays, and bait sachets and blocks may be used in uninhabited or abandoned, man-made structures.
Around the outside and on top of residential structures and food use	Aerial or hand broadcast may be used over and around the exteriors of residential structures, food use structures, pruned and covered food-producing trees, and covered garden plots and pots.
areas	Hand broadcast may be used around uncovered, food-producing trees outside of the drip line, and around uncovered garden plots and pots. Bait stations and bait trays may be used inside the drip line of food-producing trees.
Inside residential and food use structures	Bait stations may be used inside residential and food use structures.
Subterranean structures and spaces	Aerial or hand broadcast may be used over the exterior of subterranean structures and spaces.
	Hand broadcast, bait stations, bait trays, and bait sachets and blocks may be used inside subterranean structures and spaces. Elevated or floating bait stations should be used where subterranean spaces may be periodically inundated by water during the baiting period.
Airfield	Aerial or hand broadcast may be used in areas in and around the airfield and associated paved areas. No applications will be made directly to impermeable surfaces at the airfield. Any bait that inadvertently lands on impermeable surfaces will be removed using sweepers and blowers following broadcast applications.

¹ All rodenticide application methods and use sites will be limited to what is allowed by USEPA on the pesticide label(s) and by USAF.

2.3.7 Protection Measures for Human Health and the Environment

2.3.7.1 Human Health Protection Measures

Rodenticide applications will adhere to label requirements including the use of personal protective equipment (PPE) to protect applicators and other personnel during treatment. Pesticide use, disposal, storage, and recordkeeping will also follow the USDA-APHIS WS Directive 2.401. Pesticide Use. Any inadvertent spills or accidental discharge of pesticides will be managed under the Wake Atoll Spill Prevention Control and Countermeasure Plan (SPCC) (USAF, 2017). The SPCC is designed to protect human health and the environment in the event of an inadvertent release of hazardous materials.

Measures to protect military staff and contractors who reside on Wake Atoll and are not part of the eradication effort are similar to those described for the 2012 eradication and summarized below (USAF, 2009). The operation of the helicopter and use of a bait hopper would be accomplished under the supervision of trained and certified pilots and would be coordinated with the onsite safety officer. The safe application of brodifacoum and any of the alternative rodenticides, which may be utilized for this project are regulated by USEPA. All personnel on Wake Atoll will be informed regarding the use of these pesticides and any potential risk associated with their use. The following actions will be taken during the project to assist with ensuring safe and effective implementation of project activities:

- WIA personnel will be informed of the project activities including rodenticide use and risks, the
 planned application methods, potential pathways of the toxins, and requirements for reporting
 incidents during and after the application process that might have deviated from the application
 plan (e.g., bait spillage),
- Pre- and post-testing of water sources and marine food sources to determine any risks to staff,
- Posting of warning signs before, during, and after bait application,
- WIA medical staff will be equipped and trained (as needed) to assess prothrombin and other potential indices of anticoagulant poisoning,
- Recommend three-month consumption prohibition for fish caught in the lagoon, and
- Incineration of recovered rat carcasses, where feasible.

The Wake Island Airfield (WIA) is a Foreign Object Debris (FOD) free zone. Bait pellets dropped on the runway, taxiway, ramps, and parking areas qualify as FOD. No direct applications will be made to the impervious surfaces on the runway, taxiway, ramps, and parking areas at the WIA. Any pellets that occur incidentally on the taxiway, ramp, and parking areas following an aerial or hand application will be removed immediately. Personnel that remove any pellets from these areas will use a National Institute for Occupational Safety and Health (NIOSH)-approved particulate filtering facepiece respirator with any R or P filter, or a NIOSH-approved elastomeric particulate respirator with any R or P filter, or a NIOSH-approved powered air purifying respirator with high efficiency filters. These pellets will be disposed of according to label requirements.

2.3.7.2 Aquatic

All rodenticide applications will be made in a manner that will reduce the likelihood of pesticide deposition into aquatic areas such as isolated waterbodies, the lagoon, and the outer coastline at Wake Atoll. The following measures will be implemented during the proposed eradication effort to reduce the potential for brodifacoum deposition in aquatic systems:

- No broadcast bait applications over uncovered, inland waterbodies or over the lagoon,
- No rodenticide applications below the mean high tide water line except for floating and elevated bait stations, which can be placed between the mean low tide and mean high tide water lines in areas with no predictable wave action,
- No broadcast applications within 3.3 ft (1 m) of the water's edge for uncovered, inland, freshwater bodies,
- Use of a deflector shield (helicopter), directional spreader (UAV), or narrow swath bucket (helicopter or UAV) for aerial broadcast applications adjacent to waterbodies or along the coastal shoreline,
- Use of hand broadcast or narrow baiting by helicopter or UAVs for aerial broadcast for applications adjacent to waterbodies, where feasible,
- Limit aerial and most ground broadcast applications to the dry season, reducing offsite runoff to waterbodies.
- Restrict aerial broadcast applications to when wind speeds are below 35 mph, reducing the likelihood of off-site deposition of pellets, and
- Cover wells and water tanks during aerial broadcast applications. Alternately, hand broadcast applications, bait stations, bait trays, and bait sachets can be used around wells and water tanks.

2.3.7.3 Birds

Birds are the primary ecological resource most at risk on Wake Atoll from the proposed aerial and ground broadcast applications of B-25W. To minimize disturbance and the potential impacts from the use of B-25W, the following measures will be implemented, where feasible.

- Color and size of the rodenticide baits were selected to minimize attractiveness of the bait to birds,
- Use of UAVs in areas of high bird activity may be used to reduce disturbance and the probability of bird strikes,
- Animal carcasses that could potentially be a source of secondary poisoning will be removed for analysis or incineration,
- Special measures to prevent bait from entering the water and contaminating food sources resulting
 in bioaccumulation in bird prey items include hand broadcast applications or the use of deflector
 shield, directional spreader, or trickle bucket for aerial applications,
- Broadcast applications will be conducted when seasonal bird activities, including nesting, are minimal, and
- Minimize ground disturbance of birds, nests, and chicks during field operations.

The proposed start of aerial and ground broadcast rodenticide applications on Wake Atoll is planned for mid-May through early June during the dry season (Table 9) (USAF, 2009). The proposed time frame for the start of aerial and ground broadcast rodenticide applications is also influenced by the schedule for shipping the equipment and rodenticide by barge to Wake Atoll. The annual supply barge that goes to Wake Atoll would carry the supplies and equipment for the eradication. The annual supply barge typically arrives at Wake Atoll in late April. Aerial applications will occur over an approximate three to four-week period dependent on weather conditions. Applications are proposed during the dry season to reduce the risk of brodifacoum pellet degradation, potentially reducing efficacy, and increasing runoff into aquatic habitats after rain events. This time period also reduces the risk of brodifacoum exposure to shorebirds that are typically present in lower numbers during the spring and summer. Shorebirds are especially at risk to brodifacoum exposure from the consumption of prey items that may contain brodifacoum residues and from

ingestion of bait pellets. Seabirds are at less risk from these types of exposures since their diet consists primarily of prey items from the ocean that would not contain significant residues of brodifacoum.

Table 9. Calendar of approximate operational constraints.

	Jan	Feb	Mar	Apr	May	Jun	Jul	Aug	Sep	Oct	Nov	Dec
Shorebirds present in greater numbers (approximately)	Χ	Х	Х							Х	Х	Х
Sooty tern breeding (approximately)	Χ	Χ				Χ	Х	Χ	Χ		Χ	Χ
Wet Season							Х	Х	Χ	Χ	Х	Χ

Modified from USAF, 2009.

2.3.8 Efficacy and Environmental Monitoring

USDA-APHIS will implement a monitoring program that will evaluate the efficacy of the proposed eradication as well as monitor for potential nontarget species impacts. Monitoring protocols will follow those used in the 2012 Wake Atoll eradication project and are summarized in Appendix H. In summary, USDA-APHIS will monitor bait availability, bait degradation, and target species mortality to evaluate the effectiveness of the proposed Pacific rat eradication on Wake Atoll. In addition, USDA-APHIS will have a Commensal Manager on site for eight months following the main baiting efforts, who will monitor for rats and make efforts to remove any rats that may be detected.

USDA-APHIS will also collect nontarget species carcasses that are observed during and after the eradication program, where feasible. Depending on the age and condition of the carcasses, they may be necropsied to determine cause of death and submitted for analysis to determine brodifacoum residue levels. Environmental samples including soil, water, and biological samples of relevant ecological compartments will also be collected to determine potential brodifacoum residues after application. All environmental samples will be collected under a research and monitoring special use permit issued by the USFWS.

2.4 No Action

The no action alternative would include continuation of current on-going rodent management efforts, which consist of localized rodenticide treatments to suppress rodent populations using bait stations in populated areas and in and around the SWAA. These rodenticide treatments are primarily focused on commensal areas and the marina, with no treatments in natural areas or other developed parts of the island. Currently registered rodenticides that are used in bait stations on the atoll include bromadiolone baits. Additionally, a biosecurity plan is in place for Wake Atoll that provides operational measures to support prevention, detection, and respond to pest incursions (Appendix F). The 2015 Wake Island biosecurity management plan is currently being reviewed and an updated plan is anticipated.

2.5 Alternatives Considered but not Analyzed in the EA

2.5.1 Genetic Biocontrol Technology

Genetically engineered (GE) organisms for use in biocontrol are a developing technology that includes the use of gene drives. Research has occurred with gene drives, a natural phenomenon whereby the inheritance of a particular gene or set of genes is favorably biased so that offspring inherit the gene at rates higher than 50% until all members of a population possess the gene (Lyttle, 1991). GE technology allows certain genes to be selected and rapidly propagated in a population and can be used to spread genes that can have negative impacts to the target population. GE technology has the potential for use in controlling invasive species, including invasive rodents on islands (Campbell et al., 2015). USDA-APHIS in partnership with IC, Commonwealth Scientific and Industrial Research Organizations (CSIRO), Texas A&M University, North Carolina State University, Adelaide University and Landscape Research have formed a partnership to determine the feasibility of using GE modified rodents and other organisms for eradication of invasive rodent species on islands (GBIRd - Genetic Biocontrol of Invasive Rodents). The goal of the GBIRd is to evaluate the scientific, ecological, social, and ethical considerations, and to assess the risks of using GE modified organisms in conservation programs on islands (Campbell et al., 2019). The application of GE modified rodents in conservation biology holds promise; however, the technology is not yet developed, and research is needed to determine its effectiveness in rodent island eradication projects. Currently, genetic biocontrol technology is not a technically feasible alternative for the proposed eradication on Wake Atoll and will not be considered further in this analysis.

2.5.2 Fertility Control

Fertility control includes the use of chemical or botanical sterilants, immunocontraceptives, or other type of contraceptive chemical that renders one or both sexes of the target organism temporarily or permanently infertile. USDA-APHIS holds USEPA pesticide registrations for the immunocontraceptive chemical GonaCon that are used for controlling reproduction in large mammals including white-tailed deer (*Odocoileus virginianus*) (EPA Reg. No 56228-40) and wild and feral horses (*Equus ferus*) and burros (*E. asinus*) (EPA Reg. No. 56228-41). These chemicals are delivered through darting or hand injection of individual animals. USDA-APHIS WS NWRC is also evaluating the use of alternative contraceptive chemicals, such as Contrapest®, for use in rodent control (Witmer et al., 2017; Siers et al., 2020b). These products may have use in future island eradication projects as a component of an eradication program in conjunction with rodenticide use. However, currently there is not a formulation available that could be used effectively for eradication purposes. Fertility control chemicals are a component of an integrated pest management (IPM) approach to control populations of mammals, including rodents, but are not considered an eradication tool on their own. Control does not meet the goal of eradication of the Pacific rat from Wake Atoll. Therefore, this alternative will not be considered further in this analysis.

2.5.3 Aerial-Only Rodenticide Applications

Wake Atoll has approximately 301 man-made structures with 228 that are in use and 73 that are not in use. The interior of these structures likely harbor rats and cannot be effectively treated using aerial applications only and will require various ground application methods. Wake Atoll also contains man-made subterranean structures that likely harbor rats and require ground application methods. Additionally, the island has natural features such as environmentally sensitive habitats and rat burrows that could not be treated using aerial applications only. Aerial-only applications of rodenticides on Wake Atoll would not allow the project to meet its goal of eradication and will not be considered further in this analysis.

2.5.4 Ground-Only Rodenticide Applications

Ground-only applications refer to all ground application methods described under the preferred alternative. USFWS (2019) estimated that 200 worker days would be required to make a single hand broadcast application on Sand Island at Midway Atoll. Sand Island is slightly larger than Wake Atoll at 1,117 acres; however, a similar effort would be required to make a single ground-only application on Wake Atoll. Two applications are proposed on Wake Atoll roughly doubling the number of hours needed for Sand Island to complete on Wake Atoll. The USFWS also estimated that a crew of 40 individuals would take more than 2 months to complete a single hand broadcast application on Sand Island. The estimate did not include baiting in and around structures. The logistics and costs associated with a ground-only application preclude its selection as an alternative that could be implemented to eradicate the Pacific rat from Wake Atoll. In addition, there is the potential for increased disturbance to nontarget species using ground-only rodenticide applications. This alternative will not be considered further in this analysis due to the limitations in meeting the goal of eradication.

2.5.5 Use of Alternative Rodenticides for Aerial and Ground Broadcast Applications

Currently there are 14 active ingredients registered in the United States by USEPA for use as rodenticides, but not all are currently registered for use for Pacific rats. The largest group by mode of action are the anticoagulant rodenticides, which are divided into first-generation anticoagulant rodenticides (FGARs) and second-generation anticoagulant rodenticides (SGARs). FGARs include diphacinone, diphacinone sodium salt, chlorophacinone, and warfarin. FGARS usually require rodents to feed on the bait for several days to receive a lethal dose. SGARs include brodifacoum, bromadiolone, difethialone, and difenacoum. SGARs usually only require a single feeding for rodents to receive a lethal dose. SGARs have a higher acute toxicity to rodents and potentially exposed nontarget species when compared to the FGARs (USEPA, 2020b; 2020d). Other rodenticides that are not anticoagulants include zinc phosphide, strychnine, bromethalin, cholecalciferol, alpha-chloralose, and alpha-chlorohydrin.

Approximately 90% of the reported successful island rodent eradications to date have used SGARs, with 72% using a brodifacoum-containing bait (Howald, 2020). Therefore, brodifacoum is a proven rodenticide for rodent eradication projects on islands and has proven efficacy against the Pacific rat. B-25W is formulated to allow aerial applications from a helicopter or UAV with the use of a bait hopper or bucket. Many of the other currently registered rodenticides are unproven against the Pacific rat and are not available in bait formulation types that are able to be effectively applied aerially or proven resistant to the environmental conditions present on tropical islands. Cholecalciferol is currently registered for use on Midway Atoll for control against mice, but its use on larger islands against Pacific rats is unproven (Howald et al., 2007; USFWS, 2019). Diphacinone has been used in previous rodent eradication efforts on islands (USAF, 2009). There are two diphacinone pellet formulations currently registered for broadcast applications on islands, as well as other hand baiting application methods. However, diphacinone requires multiple feedings for lethality due to its lower acute toxicity when compared to brodifacoum. The requirement for multiple feedings reduces the likelihood of a successful eradication on Wake Atoll given the various complexities related to treating all use sites on the island

The history of successful use of brodifacoum-containing baits for island rodent eradication projects, its ability to be broadcast spread aerially, its proven effectiveness with the target species and the lack of equally effective alternative rodenticides for aerial broadcast applications for the Pacific rat eliminate extensive use of alternative rodenticides from further consideration in this analysis

Chapter 3 Environmental Consequences

This chapter of the EA summarizes the affected environment and potential effects that may occur to human health and the environment under the preferred alternative and the no action alternative. This chapter discusses the existing conditions, or the environmental baseline, which is a summary of the current human and biological resources on Wake Atoll. The USAF INRMP is the primary source used for the discussion about existing conditions of resources on Wake Atoll (USAF, 2017). The INRMP is used for management and stewardship of natural resources present on Wake Atoll while ensuring the successful accomplishment of the military mission.

3.1 Scope of Analysis

3.1.1 Evaluation of the Potential Impacts of Agency Action

An impact is any change, beneficial or adverse, from existing (baseline) conditions described for the affected environment. Thus, impacts mean changes to the human environment, including human health and ecological resources that could result from the operations and the eradication of invasive Pacific rats from Wake Atoll.

Pursuant to CEQ regulations (40 CFR § 1508.1(g)), impacts or effects considered are those that are reasonably foreseeable and have a reasonably close causal relationship to the proposed alternative action. Impacts may occur soon after the field action or occur later in time. Potential impacts include ecological (such as the effects on natural resources and the components and functioning of affected ecosystems), historic, aesthetic, cultural, social, or effects on public health. Effects may include those resulting from actions that may have both beneficial and detrimental effects, even if on balance the agency believes that the effect will be beneficial (40 CFR § 1508.1(g)).

In considering whether the effects of the proposed action are significant, agencies analyze the potentially affected environment, and degree of the effects of the action in relation to the affected environment (40 CFR § 1501.3). Agencies must also consider connected actions consistent with 40 CFR§ 1501.9(e)(1). The potentially affected environment is defined by the area(s) potentially impacted by the proposed action (e.g., national, regional, or local), and associated resources (e.g., natural, cultural). In considering the degree of the effects, agencies are to consider the following, as appropriate to the proposed action:

- Short- and long-term effects,
- Beneficial and adverse effects.
- Effects on public health and safety, and
- Effects that would violate federal, state, tribal, or local laws protecting the environment.

USDA-APHIS focused its analysis of potential effects on human health and the environment to the use of rodenticides and disturbance related to the proposed eradication project on Wake Atoll. Disturbance can be defined as any noise or physical disturbance on Wake Atoll during and after the proposed eradication. This chapter also summarizes the human health and environmental impacts of proposed rodenticides used during and after the eradication project. Brodifacoum is the preferred rodenticide to achieve the goal of eradication of the Pacific rat from Wake Atoll. Applications of brodifacoum will occur using aerial and

ground broadcast applications of B-25W, resulting in the greatest potential for exposure to staff who work and live on Wake Atoll as well as workers involved with the eradication.

Aerial and ground broadcast applications of B-25W bait pellets will also have the greatest potential to impact environmental and ecological resources. Due to the persistence of brodifacoum in the environment, the exposure and risk to nontarget species can be primary, secondary, or tertiary.

- Primary risk is exposure to nontarget species from the direct consumption of rodenticide.
- Secondary risk is exposure to nontarget species from the consumption of prey (e.g., invertebrates, vertebrates) that contain residues of rodenticide.
- Tertiary risk is exposure to nontarget species from the consumption of prey that has consumed secondary-contaminated prey.

The rodenticides brodifacoum, diphacinone, bromethalin, and zinc phosphide have recently been evaluated by USEPA as part of registration review under FIFRA. Draft human health and ecological risk assessments were prepared by USEPA and submitted for public comment. The risk assessments for brodifacoum, diphacinone, and bromethalin are incorporated by reference into this EA (USEPA, 2020a; 2020b; 2020c; 2020d). The draft human health and ecological risk assessments prepared by USEPA and USDA-APHIS WS for zinc phosphide are also incorporated by reference into this EA (USEPA, 2020e; 2020f; USDA-APHIS, 2020).

USDA-APHIS recognizes that the proposed action will occur in addition to other activities that are occurring on Wake Atoll with a potential for effects to human health and ecological resources. Pesticide use on the island under the proposed alternative will increase in relation to current pesticide use and there will be more additional noise and physical disturbance due to the eradication effort during the operational window. These types of cumulative impacts are expected to be short-term and minor due to the short duration of the project, and program mitigation measures designed to reduce the risk to human health and ecological resources on Wake Atoll.

3.2 Resources Not Evaluated in this Analysis

3.2.1 Land Use and Infrastructure

Wake Island is the largest and currently the most developed of the three islands which make up the atoll. All three islands have had historical development primarily related to activities that started during the 1930's with additional development during and after World War II (USFA, 2017). Wake Island includes three main areas of development: the airport, the industrial area, and the downtown area (Figure 5). The airport consists of a 9,850-ft runway, supporting taxiways, tarmacs, various navigational aids, and vacant areas between active and non-active facilities. The industrial area includes aviation and airfield maintenance shops, fire and rescue, aircraft fueling support facilities, civil engineering, and supply and warehouse buildings. Other industrial facilities in the area include shops, water collection, and distribution structures. The downtown area supports a library, dining hall, medical facility, and laundry facility. It also supports a fire station, a gym, recreation buildings, single-family housing, and billeting. Wilkes Island contains a bulk fuel storage facility and Peale Island has no facilities. The Missile Defense Agency (MDA) utilizes Wake Atoll in a non-permanent capacity. The MDA was established to manage and integrate all missile defense programs and technologies into one Ballistic Missile Defense System (BMDS). MDA is responsible for developing and testing conceptual BMDS (USAF, 2017).



Figure 5. Location of buildings and cultural resources on Wake Atoll.

The proposed eradication of the Pacific rat will not alter the current or future land uses on Wake Atoll and, therefore, are not evaluated further in this EA.

3.2.2 Air Quality

The Clean Air Act (CAA) is the primary Federal law that protects the Nation's air quality for the purposes of public health and welfare. The CAA requires the USEPA to establish National Ambient Air Quality Standards (NAAQS) for specific pollutants. These pollutants are known as criteria pollutants, and include ozone, particulate matter, carbon monoxide (CO), nitrogen dioxide, sulfur dioxide (SO₂), and lead. The NAAQS are intended to represent the maximum concentration of a specific pollutant in the ambient air that will not adversely impact public health or welfare. The stringency of air pollution regulations in a specific area is based upon whether that area is in attainment (e.g., compliance) or nonattainment (e.g., not in compliance) with the NAAQS. Greenhouse gases impact air quality; these gases include carbon dioxide (CO₂), methane, nitrous oxide, and fluorinated gases.

Air pollution levels on Wake Atoll are low due to its small size, isolated location, and meteorological conditions. Although, air pollutants are released on Wake Atoll that are associated with the activities on the island and air traffic, the releases are negligible in relation to its location in the Pacific Ocean. Similar

pollutants will be released during the proposed eradication however these will be short-term and will not result in significant impacts to air quality. Trade winds cause a continuous breeze that readily dilutes and disperses any air pollutants generated on the atoll out over the Pacific Ocean. The atoll's small size means limited opportunities exist for locally generated air pollutants to accumulate or recirculate before being transported offshore and away from the islands. There are no neighboring islands and, therefore, transport of criteria pollutants is not an issue (USAF, 2009). The lack of impacts to air quality precludes its analysis in this EA.

3.2.3 Socioeconomic and Environmental Justice Considerations

There are no minority or low-income socioeconomic populations present on Wake Atoll. The island is staffed with approximately 100 civilian and military personnel, so there is no established demographic structure. The lack of any population groups that could be disproportionally impacted by the proposed actions described in this EA precludes its analysis.

3.3 Resources Evaluated in this Analysis

3.3.1 Human Health and Safety

3.3.1.1 Baseline Conditions

The local population at Wake Island resides in a combination of billeting dorms, duplexes, and single-family homes. The primary billeting area is located downtown within proximity to most quality of life and community facilities. At full capacity, the billeting facilities (MDA and USAF civilians, contractors, and active duty) can accommodate approximately 300 personnel (USAF, 2017). Currently there are approximately 100 personnel on Wake Island and no children are present. Drinking water for those on Wake Atoll is derived from a reverse osmosis filtration system.

3.3.1.2 Potential Impacts: No Action

The current on-going rodent management activities such as periodic use of bait stations in commensal areas and the SWAA does not result in significant exposure to pesticides for the residents on the island. No rodenticide treatments are made to food items and there is no risk to drinking water resources. The greatest risk from rodenticide exposure is to applicators who are managing the bait stations. The risk to the applicators is low when baits are used in accordance with the label requirements, including appropriate PPE. The continued presence of the Pacific rat under the no action alternative may result in rodent contaminated food items and the potential for disease transmission. Additionally, there are costs associated with maintaining the current control program and repairing infrastructure damaged by the Pacific rat.

3.3.1.3 Potential Impacts: Preferred Alternative

The proposed eradication will result in low risk to the local population on Wake Atoll based on mitigation measures proposed for this eradication (see Section 2.3.7.1) and adherence to label requirements, including directions for protecting workers who work with pesticides during the eradication treatments. Brodifacoum is highly toxic to mammals, including humans, but the probability of significant exposure is low with a resulting low risk of adverse effects. All proposed uses of brodifacoum are to non-crop areas or other use sites that would not result in brodifacoum human dietary residues. Citrus trees on the island that may be fruit bearing will have the fruits removed and will be pruned prior to the beginning of pesticide

applications. In addition, trees will be covered during aerial broadcast applications, and no hand broadcast brodifacoum applications will be made within the dripline of any pruned trees. Prior to aerial broadcast applications all other outdoor active food producing areas will be decommissioned or covered to eliminate the potential for brodifacoum entry. Hand baiting applications in these areas will be restricted to bait stations or bait trays, and bait sachets or bolas on the perimeter of food producing areas.

As part of the mitigation measures proposed by USAF, there is a recommendation for a fish consumption ban for fish caught in the lagoon for three months after treatment. This will mitigate the potential for consumption of marine life by the local population that could contain residues of brodifacoum. Previous eradication efforts have shown the potential for low level brodifacoum residues in some marine fish species (Pitt et al., 2015; Siers et al., 2020a). Musashino Keisoku Ltd. (2012) reported no brodifacoum residues in 2 eel species (species not reported), 11 bonefish (*Albula glossodonta*), 16 milkfish (*Chanos chanos*), 1 goat fish (species not reported) or 6 land crabs (species not reported) collected after the 2012 Wake Atoll rat eradication attempt. One out of 8 bluefin trevally (*Cranax* sp.) and 4 out of 4 blacktail snapper (*Lutjanus fulvus*) collected within the lagoon had low but detectable brodifacoum residues.

Alternative rodenticides such as zinc phosphide, bromethalin, or diphacinone would be used on an asneeded basis in localized areas. Bromethalin and diphacinone would be limited to post-eradication applications. All three rodenticides are toxic to mammals; however, the proposed use patterns for each product demonstrate a low risk to the local population on Wake Atoll and the applicators who would be making treatments (USEPA, 2020a; 2020b, 2020f; USDA-APHIS, 2020).

Operational risks related to the use and operation of aerial or ground application equipment will be minimized by following all USAF and USDA-APHIS requirements on Wake Atoll. USDA-APHIS WS has a WS Aviation Safety Program and WS Aviation Safety Services that are both designed to ensure safe operation of all aerial aircraft, which have been analyzed in a risk assessment (USDA-APHIS, 2019). All aerial aircraft utilized for this project will have been assessed under these programs. USDA-APHIS will follow all applicable agency guidelines regarding the safe use of helicopters and will comply with USAF and applicable Federal Aviation Administration (FAA) requirements during aerial bait applications.

Birds are a concern for aircraft landings and take-offs from Wake Atoll. Wake Atoll has adopted a Bird Aircraft Strike Hazard (BASH) Program that includes methods to reduce the risk of BASH using harass techniques and pyrotechnics under a USFWS permit from the USFWS Division of Migratory Bird and Habitat Program. Wake Air Force Base (AFB) has a designated on-site BASH Officer.

The eradication of the Pacific rat will result in carcasses that will decay with resulting odors and flies that will be a nuisance to people living on Wake Atoll. While some carcasses may be removed it is not feasible to collect all of them so there will be a short-term nuisance impact to people on Wake Atoll during and after the eradication.

Eradication of the Pacific rat from Wake Atoll will protect key infrastructure from further rodent damage such as wiring, critical mission cables, facilities, supplies, and the possibility of foreign object debris on and around the airfield that could pose risks to residents on the island. Damage from rats to arresting cables on the airport runway have previously been reported (USAF, 2009).

3.3.2 Cultural Resources

3.3.2.1 Baseline Conditions

Wake Atoll is registered as a National Historic Landmark due to its military and strategic importance during World War II. Cultural resources on Wake Atoll include pre-occupation shipwrecks and features related to trans-Pacific aviation, the World War II Battle of Wake Island and post-war civilian and military use, and artifacts (Figure 5) (USAF, 2020b). Military structures include both American and Japanese cultural resources. The Area of Potential Effect (APE) as defined by the NHPA includes the entirety of Wake Atoll. Therefore, any considerations of impacts to cultural resources must include an evaluation of the entire island. In the first rat eradication attempt, Wake Atoll was under jurisdiction of the Advisory Council for Historic Preservation. Wake Atoll is an unorganized, unincorporated island, and in the past was not managed by any State Historic Preservation Office (SHPO). Since the first rat eradication attempt, the state of Alaska has assumed responsibility for cultural resource management on Wake Atoll. Alaska is also where the Pacific Air Force Regional Support Center is located and manages activities on Wake Atoll (USAF, 2020b).

3.3.2.2 Potential Impacts: No Action

The current rodent management plan will have no adverse effects on cultural resources that are present on Wake Atoll. No ground disturbance will occur and the bait stations that are used for rodenticide applications are not placed in commensal areas that would alter the characteristics of cultural resources. The presence of the Pacific rat on Wake Atoll is not anticipated to have any impacts to cultural resources.

3.3.2.3 Potential Impacts: Preferred Alternative

The eradication of the Pacific rat will not have an adverse effect on cultural resources present on Wake Atoll. No ground disturbance will occur under the preferred alternative. The use of bait pellets and the proposed methods of application will not result in any effects that would alter the characteristics of the cultural resources present on Wake Atoll. No staining or physical damage from baits and their application will occur to any of the cultural resources present on Wake Atoll. Dead rats will be present in and around cultural resources after the eradication, but their presence will be short term.

3.3.3 Noise

3.3.3.1 Baseline Conditions

Ambient noise levels around Wake Atoll are similar to a slightly busy commercial area with low population, and have been estimated to be approximately 60 to 65 dBA during the daytime and 45 dBA during the nighttime (USAF, 2009). Periodic construction activities requiring the use of heavy equipment may increase noise levels. These types of activities are intermittent and confined mostly to Wake Island. Light vehicles are used daily to move around the atoll, heavier vehicles are utilized less frequently Periodic aircraft operations raise the noise levels temporarily. The sound level produced by aircraft is dependent upon the airspeed, power setting, meteorological conditions, and altitude at which the aircraft is operating (USAF, 2009).

3.3.3.2 Potential Impacts: No Action

There will be short-term noise associated with light vehicles transporting applicators to treatment sites but is negligible compared with other activities. Therefore, no impacts to noise beyond the baseline conditions are associated with the current rodent management activities on Wake Atoll.

3.3.3.3 Potential Impacts: Preferred Alternative

Impacts from noise associated with the preferred alternative will primarily be associated with aerial applications of bait using helicopters and UAVs. Noise associated with helicopters will be greater compared to UAVs due to the difference in size and motor types between the two aerial application methods. Noise impacts will be short-term and restricted to the time frame during aerial applications. Any aerial applications over the industrial and housing area and airport would be made with approval of the USAF and notification to military and contract personnel living on Wake Island prior to treatment. There would also be increased light vehicle transportation associated with the eradication; however, this would be short-term and restricted to normal daylight hours. Rodenticide applicators, handlers and loaders associated with aerial bait applications will have proper hearing protection to mitigate the potential for hearing loss. Only workers associated with the rat eradication project will be allowed access to areas where aircraft would be staged and departing to make rodenticide applications. There would also be short-term light traffic noise associated with implementing the monitoring plan and biosecurity plan.

Noise disturbance effects on natural resources on Wake Atoll would be mostly to birds present during aerial applications. Noise levels associated with helicopters and UAVs may result in birds taking flight with the resulting use of energy reserves and temporary abandonment of nest sites. Wake Atoll has an active runway with air traffic routinely landing and taking off. Birds that would be disturbed by noise from aerial rodenticide applications would likely return to the treated areas once aerial treatments are completed. UAV applications may be employed in areas of high bird density, such as Peale Island, to minimize disturbance to nesting and foraging birds present on Wake Atoll.

3.3.4 Hazardous Materials and Waste

3.3.4.1 Baseline Conditions

Wake Atoll is a federal facility and has several hazardous materials, waste transfer, and storage areas. As a federal facility, it complies with all applicable federal laws. Hazardous material is defined by the Comprehensive Environmental Response, Compensation, and Liability Act (CERCLA), as amended by the Superfund Amendments and Reauthorization Act (SARA) and the Toxic Substances Control Act (TSCA), as any substance with physical properties of ignitability, corrosivity, reactivity, or toxicity that might cause an increase in mortality, serious irreversible illness, incapacitating reversible illness, or pose a substantial threat to human health or the environment. Hazardous waste is defined by the Resource Conservation and Recovery Act (RCRA), which was further amended by the Hazardous and Solid Waste Amendments, as any solid, liquid, contained gaseous, or semisolid waste, or any combination of wastes that poses a substantial present or potential hazard to human health or the environment. In general, hazardous materials and hazardous wastes include substances that, because of their quantity, concentration, physical, chemical, or infectious characteristics, might present substantial danger to public health or welfare or the environment when released or otherwise improperly managed (USAF, 2009).

Hazardous material and wastes on Wake Atoll consist of fuels for transportation vehicles and any oils or

lubricants required to maintain such vehicles. Operations using hazardous materials at Wake are limited to aircraft flight and maintenance activities, base operations and infrastructure support activities, and infrequent missile launches. Jet fuel is the hazardous material used in the greatest quantity at Wake. In addition to jet fuel, small quantities of lubricants and motor fuel (gasoline) are stored in bulk for base operations and infrastructure support. These materials are delivered to Wake via ship and are transferred to storage facilities (MDA, 2015). Most of these materials are consumed in ongoing activities, and any spills are addressed under the Wake Atoll spill prevention control and countermeasure plans (SPCC) (USAF, 2015a).

Small quantities of other hazardous materials, including some solvents, paints, cleaning fluids, pesticides, chlorine, and other materials, are also used for infrastructure support and aircraft maintenance activities. These materials arrive via ship or cargo aircraft. Remaining quantities of these materials, which are not consumed in operations, are collected as hazardous waste. Current pesticide use is limited to some rodenticide applications using bromadiolone in commensal areas and near the marina. Other pesticide use includes herbicide applications for weed control in developed areas on Wake Atoll and to remove invasive plant species in natural areas. Any insecticide use is limited to insect pests in and around buildings.

3.3.4.2 Potential Impacts: No Action

The current rodent management activities will not affect the use and handling of hazardous materials on Wake Atoll. Rodenticide use, handling, and storage will follow all applicable Federal laws and USAF SPCC plans for Wake Atoll.

3.3.4.3 Potential Impacts: Preferred Alternative

Under the preferred alternative there would be additional hazardous materials on Wake Atoll prior to and during eradication applications. This material would consist primarily of the B-25W formulation and, to a lesser amount, alternative rodenticides that could be used in post-eradication treatments. During the project implementation, staff would follow all pertinent requirements regarding hazardous materials and waste, including for refueling vehicles, disposing of hazardous wastes, and managing hazardous materials. Any accidental spills would be cleaned up according to the requirements of the facility emergency response plans such as the SPCC and Hazardous Material Emergency Planning and Response Plan. Bait would be applied in accordance with all applicable Federal regulations, including FIFRA. These regulations will set limits on the application rate, areas to be avoided, and required PPE for operations staff. All bait applications will be conducted under the supervision of a certified pesticide applicator (USAF, 2009).

3.3.5 Environmental Resources

3.3.5.1 Water Quality

3.3.5.1.1 Baseline Conditions

Groundwater resources are limited on Wake Atoll due to the small area of the island and substrate permeability. Shallow, brackish, non-potable groundwater lenses do occur on the island. There are 12 brackish groundwater wells located on Wake Island. Four of the wells are at the power plant and provide cooling water. Three wells are located at the water plant, but only one is in use. Two wells are located at the water booster stations. The remaining wells are abandoned or not in use due to typhoon damage (USAF, 2017).

Surface water resources are dominated by the Pacific Ocean that surrounds the atoll. The lagoon within the atoll is shallow and averages 10 ft in depth but ranges from 1 to 12 ft in depth depending on tidal conditions. Depths at the mouth of the lagoon are around 15 ft. Water in the lagoon is often turbid due to tidal changes resulting in disturbance of the sand bottom, which is a large component of the lagoon along with some coral and rock formations.

In the interior portion of Wake Atoll, there are approximately 58 ac of brackish-water isolated waterbodies ranging in size from 0.11 to 42.3 ac (Figure 6). The largest wetland is located near the airport runway. The isolated waterbodies and pond areas on Wake Atoll are mostly a result of man-made ground disturbance activities.

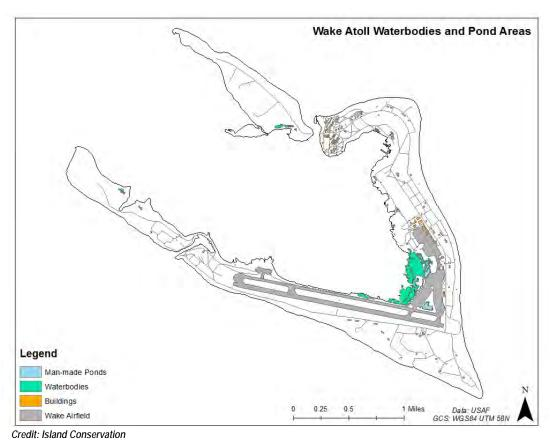


Figure 6. Location of isolated waterbodies on Wake Atoll.

3.3.5.1.2 Potential Impacts: No Action

Current rodent management practices will not impact water quality on Wake Atoll. Rodenticide use is limited to the use of bromadiolone in bait stations in commensal areas and near the marina. Bait stations eliminate any runoff potential and are not placed where tidal fluctuations could carry the bait stations into the surrounding marine environment.

3.3.5.1.3 Potential Impacts: Preferred Alternative

The application of B-25W using aerial broadcast applications may result in some of the pellets bouncing or being dropped accidentally into aquatic habitats on and surrounding Wake Atoll. Aquatic resources such as open wells or tanks will be covered to prevent accidental entry of pesticide during aerial applications or drained during aerial applications to eliminate the potential for pesticide accidentally entering water resources. In addition, the project may utilize ground-based bait application methods for any instances where covering or draining open wells and tanks is not feasible. Aquatic mitigation measures will be put in place beyond the label requirements for B-25W applications during the project activity periods. These measures are covered more fully in Section 2.3.7.1 and will reduce the potential for offsite deposition of brodifacoum into the water resources at Wake Atoll. Incidental deposition of brodifacoum into water resources may occur through drift or runoff from broadcast applications; however, the expected levels in waterbodies and the surrounding ocean would be negligible (Fisher et al., 2010). Bait applications are planned to occur during the dry season, to further reduce the potential for brodifacoum runoff entering aquatic resources due to rain events.

During the Palmyra rat eradication, where the documented bait application was high, 75.6 lbs./ac. (84.8 kg/ha) for the 1st application and 71.5 lbs./ac. (80.1 kg/ha) for the second application, the average density of bait entering the water was as high as 40 lbs./ac. (44.7 kg/ha) during the first application and 41 lbs./ac. (46.3 kg/ha) during the second (Engeman et al., 2013). A variety of factors are thought to have contributed to the high quantity of bait entering the marine environment at Palmyra, which included an irregular coastline, dozens of small islets that were difficult to aerially bait, baits drifting in the wind, pilot difficulty locating the shoreline due to overhanging palm trees, and an ineffective and broken bait hopper deflector. Conditions on Wake Atoll are different from those on Palmyra Atoll. At Wake Atoll there are only three islands and the shorelines are mostly linear. In addition, there are very few areas where tall canopy overhangs the shoreline. As a result, it is expected that shoreline applications will be more accurate than what occurred during the Palmyra eradication. Every effort will be made to ensure that all equipment is functioning at optimal conditions during aerial applications on Wake Atoll. In addition, where allowed and approved the use of UAVs next to sensitive marine habitats would further reduce the chance of bait pellet deposition into the marine environment. Any brodifacoum that would enter the water will do so as a pellet that would become saturated and sink to the bottom sediment where it would rapidly degrade. Pellet baits have been shown to degrade within minutes to less than five hours in previous eradication efforts (Empson and Miskelly, 1999; Howald et al., 2009; Samaniego-Herrera et al., 2014). Additionally, any pellets that are discharged into the ocean side of the islands would degrade even more rapidly through the mechanical forces of wave action.

Brodifacoum has low water solubility, 0.24 milligrams/liter (mg/L) at a pH of 7.4, and environmental fate properties that suggest that residues in water would bind to suspended solids and sediment, further reducing the probability of any impacts to water quality. Its low solubility and high binding affinity for soil also reduces the likelihood of leaching into any groundwater resources on Wake Atoll (D'Alessio et al., 2018). Drinking water is produced from a reverse osmosis filtration system. Drinking water will be monitored through pre-and post-eradication testing of raw water entering the reverse osmosis membrane and filtered water entering the distribution system. No effects on drinking water sources are expected on Wake Atoll from the proposed project.

Trapping activities will have no effects on water quality. The use of zinc phosphide as a tracking powder is unlikely to have negative effects on water quality. It's limited use in structural voids and outdoor constricted

areas where rats travel would not result in significant runoff from rain events. Any zinc phosphide that would be present in runoff after a rain event would rapidly dissipate resulting in phosphine that would volatilize into the air and zinc ions that would sorb to soil. Project activities are proposed to occur during the dry season where runoff from rain events are less likely to occur.

Post-eradication activities such as the use of alternative rodenticides would likely have no effects on water quality due to their limited use in localized areas with ongoing rat activity. Diphacinone may be hand broadcast in limited terrestrial outdoor and uninhabited areas and is not likely to enter water bodies. Diphacinone and bromethalin may be used in canopy baiting in vegetation near water resources but these uses will be minor with no expected effect on water quality. Bromethalin may be used in elevated or floating baits stations in habitat periodically inundated with water but uses would be minor with no expected effect on water quality. The environmental monitoring and biosecurity plan activities would have no effects on water quality. Water samples may be collected from inland wetland habitats, the lagoon, and surrounding coastline to further ensure that water resources are not being impacted by project activities.

3.3.5.2 Soil Quality

3.3.5.2.1 Baseline Conditions

Soil formation on Wake Atoll is minimal due to high winds and inundation of salt water. The resulting lack of organic matter and nutrients results in low fertility for the development of plant communities. The substrate on the island is highly permeable and composed primarily of sand, coral, shells, and limestone. Soils and substrate on the island have also been physically altered due to historic and current activities related to the strategic importance of the island as a military base (USAF, 2017). Lack of significant soil formation, including organic matter and nutrients, suggests that soil-borne microorganisms and invertebrates critical to maintaining adequate soil quality are nominal.

3.3.5.2.2 Potential Impacts: No Action

Current rodent management practices on Wake Atoll is not likely to result in significant impacts to soil quality. Periodic rodenticide use is restricted to commensal areas and the marina using bait stations where contact with soil is minimized.

3.3.5.2.3 Potential Impacts: Preferred Alternative

Broadcast applications of B-25W may result in residues of brodifacoum in soil if bait pellets or blocks are left on the soil surface and degrade over time. Previous eradication projects that have used brodifacoum have shown soil residues after application (Fisher et al., 2010; Alifano et al., 2012); however, these residues will degrade over time (Pitt et al, 2015). The presence of brodifacoum residues in soil is related to removal rates of pellets by the target pest and nontarget wildlife, and environmental conditions during and immediately following the bait application the eradication that can affect bait pellet degradation. There is a greater likelihood of brodifacoum soil residues to occur on rat-free Peale Island since bait removal rates will likely be lower than on Wilkes Island and Wake Island which have higher densities of the Pacific rat. Any brodifacoum present in soil will degrade slowly over time. Degradation half-lives for brodifacoum in soil are approximately 157 days (EPA, 2020d). Residues of brodifacoum that may occur in soil are not anticipated to result in long term effects on soil quality due to bait removal and degradation of brodifacoum Trapping activities will have no effects on soil quality. The use of alternative rodenticides such as

diphacinone, zinc phosphide, or bromethalin use on soil would be limited to localized areas. Diphacinone and zinc phosphide are expected to be less persistent than brodifacoum in soil. Bromethalin applications that could potentially affect soil quality would be largely limited to burrow baiting and subterranean areas, or unsafe areas where applicators cannot enter. None of these uses are anticipated to result in long term effects on soil quality due to their limited use.

Environmental monitoring and the biosecurity plan would have no negative effects on soil quality. Soil samples may be collected pre- and post-eradication to determine residues of brodifacoum; however, the number of samples collected would be small resulting in negligible disturbance.

3.3.6 Biological Resources

3.3.6.1 Terrestrial Mammals

3.3.6.1.1 Baseline Conditions

There are no native wild mammals or domestic terrestrial mammals present on Wake Atoll. The only terrestrial mammal present are the nonnative, invasive Pacific rat.

3.3.6.1.2 Potential Impacts: No Action

Current rodent management activities will continue to suppress rat populations in areas where treatments occur. Pacific rat populations will still exist on Wake Island and Wilkes Island and will not meet the objective of eradication. Over time, it is expected that the Pacific rat will reinvade Peale Island.

3.3.6.1.3 Potential Impacts: Preferred Alternative

Implementation of the preferred alternative will likely result in the eradication of the Pacific rat from Wake Atoll. The primary rodenticide that will be used for the eradication is brodifacoum, an SGAR. Brodifacoum is very highly toxic to mammals with the rat median lethal oral dose (LD50) for technical brodifacoum ranging from 0.42 to 0.57 milligrams per kilogram (mg/kg) body weight. The median lethal oral dose is defined as the concentration of a toxicant that is expected to result in the mortality of 50% of a population of test animals when administered in a single acute oral dose. The alternative rodenticides are also acutely toxic to mammals. Post-eradication rodenticide treatments and trapping will likely ensure removal of any Pacific rats that survived the initial eradication applications. Monitoring will assess the success of the eradication to determine if additional treatments are required. Continued implementation of appropriate biosecurity measures will reduce the risk of rodent species re-invading and establishing on Wake Atoll.

3.3.6.2 Birds

3.3.6.2.1 Baseline Conditions

Wildlife on Wake Atoll is dominated by various seabirds and other bird species (Table 1; Appendix C). Several species of seabirds use Wake Atoll for nesting. Nesting sites occur on various parts of Wake Atoll; however, Wilkes Island and Peale Island have the largest sites likely due to the lack of human activity or development on both islands.

Sooty terns are the most abundant seabirds that nest on Wake Atoll. Recent bird surveys from June 2020 counted 106,000 sooty tern nests on Wilkes Island (Appendix I; Figure 7). Chicks had just begun to hatch during the June 2020 survey. Sooty terns feed over schools of predatory fishes, consuming goatfish, flying fish, and squid (USAF, 2009). Other nesting seabird species on Wake Atoll occur in much smaller numbers. The next most common seabird species observed nesting on Wake Atoll is the red-footed booby, which had 354 nests observed on Wilkes Island in December 2019. The Laysan albatross occurs in low numbers with a small number of nests. The black-footed albatross has not been observed in recent surveys. Additional bird survey and nesting data for other species on Wake Atoll is summarized in the 2020 Wake Island Quarterly Bird Survey (Appendix I).



Credit: John Gilardi

Figure 7. Sooty tern colony

The USFWS Seabird Conservation Plan and International Union for Conservation of Nature (IUCN) provides information about the distribution, ecology, and status of the sooty tern and the other seabird species reported on Wake Atoll (USFWS, 2005). Breeding cycles vary for seabirds that use Wake Atoll (Figure 8). Some species such as the brown booby and brown noddy are synchronous breeders. Other seabirds are asynchronous such as the black noddy. Other species such as the white tern are year-round breeders on Wake Atoll.

Various shorebird species use Wake Atoll to winter. They may occur at other times during the year on Wake Atoll, but their numbers typically increase during the winter months (Appendix I). The most abundant shorebird species observed during the winter months on Wake Atoll is the Pacific golden plover followed by the ruddy turnstone, tattlers, and the bristle-thighed curlew, which is classified as near threatened by the IUCN (IUCN, 2020). The bristle-thighed curlew does not nest on Wake Atoll but has been observed repeatedly on Peale Island in small numbers. The diet of the curlew is variable consuming intertidal and terrestrial invertebrates, seabird eggs and hatchlings, carrion, lizards, rodents, and fruit.

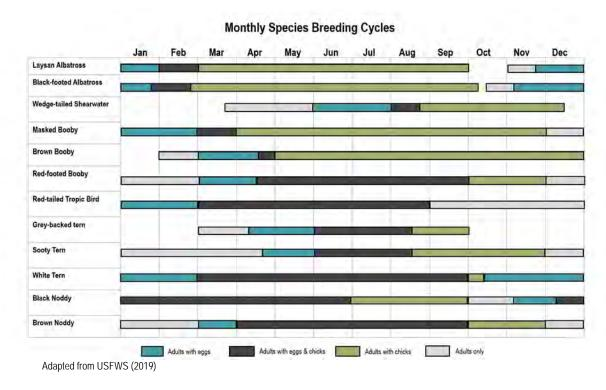


Figure 8. Seabird breeding cycles on Wake Atoll

3.3.6.2.2 Potential Impacts: No Action

The current rodent management activities on Wake Atoll will not directly affect bird populations on Wake Atoll. Rodenticide use is limited to commensal areas and involves the use of bait stations that would not pose a direct risk to birds since they would not be able to access the bait stations. Any dead rats from these treatments are not likely to be scavenged by most bird species that are common on Wake Atoll. The diet of the great frigatebird is composed mostly of marine prey items, but they may also scavenge and prey on other food sources (Schreiber et al., 1976). There is the potential for brodifacoum exposure to the frigatebird from scavenging dead rats, but the current rodent management activities are localized and not expected to result in significant risk to the great frigatebird.

The continued presence of the Pacific rat will result in short-term and long-term negative effects on birds that use Wake Atoll. The impacts of rodents to birds on islands has been well documented. Many of the bird species that nest and forage on Wake Atoll have been impacted by invasive rodents, including the Pacific rat (Table 2). Direct negative effects on birds that nest on Wake Atoll would occur from rat predation of bird eggs and chicks. Previous and current bird survey work on Wake Atoll has noted rat predation to nesting birds, which will continue without eradication of the Pacific rat. Competition by rats for food sources used by birds will also result in short-term and long-term indirect negative effects on birds on Wake Atoll.

3.3.6.2.3 Potential Impacts: Preferred Alternative

The implementation of the preferred alternative to eradicate the Pacific rat will have beneficial short-term and long-term effects on bird populations at Wake Atoll. These effects would be direct (reduced Pacific rat

predation of bird eggs and chicks) and indirect (increase in bird food items such as invertebrates and plant materials). Long-term positive effects of the eradication of the Pacific rat will likely include increased numbers of birds that nest and forage on Wake Atoll. This would particularly be the case for seabird species predated by rats, primarily eggs and chicks (Figure 8). Numerous rodent eradication projects on islands have documented the positive impacts on various bird populations post-eradication (Pierce, 2002; Nelson et al., 2016).

However, there are risks to birds from the proposed broadcast applications of B-25W. Brodifacoum is very highly toxic to bird species. The lowest reported LD_{50} for birds is 0.26 mg/kg-body weight for the mallard (*Anas platyrhynchos*) and the lowest reported subacute median lethality dietary concentration (LC_{50}) for birds is 0.8 mg/kg-diet for the northern bobwhite (*Colinus virginianus*) (EPA, 2020b). Birds exposed to sublethal concentrations exhibit various symptoms such as hemorrhaging, weight loss, decreased activity levels, wing droop, loss of equilibrium, lethargy, and other sublethal effects. Birds that ingest bait pellets containing brodifacoum (primary risk), or prey items that contain brodifacoum (secondary risk), are at risk from acute and chronic exposure.

USFWS evaluated the primary and secondary acute risk to seabirds and shorebirds on Sand Island at Midway Atoll from B-25W applications (USFWS, 2019). Many species that occur on Midway Atoll also occur on Wake Atoll. USFWS estimated the acute poisoning risk to seabirds and shorebirds using acute lethality data and estimating food intake values for birds that are present on Midway Atoll. Estimates of acute risk from direct ingestion of pellets or ingesting prey containing brodifacoum were made by estimating the percentage of daily food needed to receive a lethal dose of brodifacoum. USFWS categorized the primary and secondary poisoning risk from brodifacoum exposure using these toxicity estimates and feeding habits for seabirds and shorebirds (Table 10).

Table 10. Risk summary for seabirds and shorebirds on Wake Atoll from rat eradication activities

Species	Poisoning	Risk	Distur	BASH Risk	
Species	Primary	Secondary	Ground	Air	BASH KISK
Laysan Albatross (adult)	Low	Low	Low	Low	Medium
Black-footed Albatross	Low	Low	Low	Low	Medium
Albatross (chicks all spp.)	Low	Low	Low	Low	Medium
Wedge-tailed Shearwater	Low	Low	High	Low	Low
Christmas Shearwater	Low	Low	High	Low	Low
Great Frigatebird	Low	Medium	Medium	Low	Medium
White-tailed Tropicbird	Low	Low	Medium	Low	High
Red-tailed Tropicbird	Low	Low	Medium	Low	High
Masked Booby	Low	Low	Low	Low	Low
Brown Booby	Low	Low	Low	Low	Low
Red-footed Booby	Low	Low	Low	Low	Low

Cmanian	Poisoning	ı Risk	Distur	DACH Diek	
Species	Primary	Secondary	Ground	Air	BASH Risk
Black Noddy	Low	Low	Low	Low	Medium
Brown Noddy	Low	Low	Low	Low	Medium
White Tern	Low	Medium	Low	Low	High
Sooty Tern	Low	Low	Low	Low	Low
Gray-back Tern	Low	Low	Low	Low	Low
Pacific Golden Plover	High	High	Low	Low	Low
Ruddy Turnstone	High	High	Low	Low	Low
Wandering Tattler	High	High	Low	Low	Low
Gray-tailed Tattler	High	High	Low	Low	Low
Sanderling	High	High	Low	Low	Low
Dunlin	High	High	Low	Low	Low
Sharp-tailed Sandpiper	High	High	Low	Low	Low
Bristle-thighed Curlew	High	High	Low	Low	Low

UFWS (2019).

Poisoning risk from brodifacoum is highest for shorebirds since they are more likely to consume bait (primary risk) or consume prey items such as crabs and other invertebrates and vertebrates that consumed bait pellets and contain brodifacoum residues (secondary and tertiary risk). The risk from ingesting bait will be short-term due to bait removal by the Pacific rat and invertebrates, and degradation of the bait pellet. The risk will be greater for shorebirds on Peale Island since the baits are expected to be present for a longer period because of expected lower rat densities. There is also a greater likelihood of secondary and tertiary risk to birds on Peale Island since crabs and other invertebrates as well as vertebrates, such as skinks and geckos, will consume bait pellets not removed by the Pacific rat. Brodifacoum residues may persist in lizards and geckos resulting in prolonged secondary risk to bird species that consume them as prey (Rueda et al., 2016; Rueda et al., 2019). These risks will decrease over time as brodifacoum residues decrease in the environment.

The primary and secondary risks of brodifacoum exposure to seabirds is low due to their feeding habits that consists mostly of marine prey items. The sooty tern which is the most common nesting seabird on Wake Atoll will have a low risk of primary or secondary exposure to brodifacoum based on their diet. In addition, chicks that may be present during applications have a low risk of brodifacoum exposure. Sztukowski and Kelser (2012) demonstrated that sooty tern chicks on Wake Atoll did not preferentially consume placebo bait pellets suggesting a low risk of exposure to chicks.

Secondary poisoning risks to birds are short-term and long-term; however, brodifacoum residues in bird prey items such as invertebrates, lizards, and marine fish will decline over time. Wegmann et al. (2019) reported no brodifacoum residues in mullet (*Moolgarda engeli*), cockroaches (*Periplaneta* sp.), geckos (*Lepidodactylus lugubris*), hermit crabs (*Coenobita perlatus*), and fiddler crabs (*Uca tetragonon*) three years post-eradication on Palmyra Atoll. Siers et al. (2020a) reported no brodifacoum residues in fish samples collected within the lagoon at Wake Atoll, or within near-shore waters outside the lagoon, three years after

the 2012 eradication. Low concentrations of brodifacoum were detected in 2 out of 20 blacktail snapper (*Lutjanus fulvus*) fish samples that were collected in an intermittent land-locked pond in an area that received significant brodifacoum baiting. Although at levels too low to quantify, the study demonstrated that brodifacoum can persist in aquatic environments, especially smaller isolated water bodies.

In addition to the risks posed by brodifacoum to birds, there are operational risks to birds during the proposed eradication. There is a risk of bird strikes associated with aerial broadcast applications of brodifacoum. Pitt et al (2015) documented sooty tern and red-footed booby bird strike mortalities that occurred during aerial rodenticide applications on Palmyra Atoll. Wake Atoll has a BASH program that includes methods to reduce the risk of bird strikes using harassment techniques and pyrotechnics during landings and takeoffs. This would minimize the potential for bird strikes during landings and takeoffs, but there would still be a risk of bird strikes during aerial applications (Table 10). The amount of disturbance would be greater for helicopters compared to UAVs. These impacts would be temporary and negligible if birds are not nesting. Impacts would be temporary, but not necessarily negligible if boobies and terns are flushed from their nests during the heat of the day exposing eggs and chicks. To reduce any such risk, flyovers of a nesting seabird colony would be conducted later in the afternoon, as it gets cool. If any sooty terns are nesting during the operation, a hand-broadcast application through the sooty tern colony during the late afternoon would be conducted if the helicopter pilot deemed it unsafe to fly over (USAF, 2009). UAVs may also be used in these circumstances to reduce bird disturbance and minimize the potential for bird strikes.

Physical disturbance of bird nests and chicks during ground applications of B-25W will result in temporary negative effects but will be minimized by avoiding trampling of nests and burrows to protect nesting adults, eggs, and chicks during monitoring or hand broadcast activities. Disturbance of nesting adults can also cause nest abandonment resulting in heat exposure to eggs and impacts to chicks that can become disoriented and lost after leaving the nest. The implementation of bird mitigation measures in the 2012 rat eradication on Wake Atoll which was conducted during May and June resulted in a very low number of bird mortalities. Two birds, a Pacific golden plover and ruddy turnstone, were the only reported bird mortalities (USAF, 2017). However, the number of actual bird mortalities was likely higher due to the difficulty in finding and recovering all birds that may have exposed to brodifacoum (Vyas, 1999). However, the low mortality observed during the 2012 eradication shows that the mitigation measures used to protect birds during the rat eradication were effective in reducing effects.

The use of alternative rodenticides and trapping will likely not result in negative effects on birds on Wake Atoll. Alternative rodenticide use will be localized rather than island wide. Zinc phosphide use would be limited to constricted areas within rats' paths of movement. Use of diphacinone aboveground and outside of bait stations could include localized hand broadcast and canopy baiting. Diphacinone is less toxic to birds than the other proposed rodenticides. Use of bromethalin aboveground and outside of structures and bait stations could include canopy baiting. Bromethalin is more toxic to birds, but this use will be minor, and birds would not likely be exposed to any primary or secondary risks from bromethalin use. The use of alternative rodenticides will be short-term lasting no more than eight months after the primary B-25W broadcast applications. Monitoring may result in short term negative effects on birds due to disturbance, but bird nesting areas will be avoided, where feasible, to ensure that these areas are not disturbed. Implementation of the biosecurity plan will have beneficial long-term effects by reducing the chance of rodent and other invasive species introductions on Wake Atoll.

3.3.6.3 Terrestrial Herpetofauna

3.3.6.3.1 Baseline Conditions

One species of skink and two species of geckos have been identified on Wake Atoll in recent surveys. The mourning gecko (*Lepidodactylus lugubris*) and common house gecko (*Hemidactylus frenatus*) occur in a variety of natural habitats on Wake Atoll, and in and around abandoned and occupied structures. The azure-tailed skink (*Emoia cyanura*) is also a common inhabitant of Wake Atoll, occurring in a variety of natural and man-made habitats (USAF, 2017). The stump-toed gecko (*Gehyra mutilata*) and the snake-eyed skink (*Cryptoblepharus boutonii*) have been reported in historical surveys on Wake Atoll but have not been seen in recent surveys (USAF, 2017).

3.3.6.3.2 Potential Impacts: No Action

Current rodent management strategies are not expected to have any short- or long-term effects on reptile populations on Wake Atoll, but the Pacific rat will inflict negative long-term effects. Reptiles, such as lizards and skinks have been shown to be adversely affected by the presence of invasive rodents on tropical islands (Harper and Bunbury, 2015). In some cases, reptiles, such as skinks, may be one of the primary food sources for invasive rats (Gaiotto et al., 2020). The continued presence of Pacific rats on Wake Atoll would suppress skink and gecko populations directly through consumption as prey and indirectly through competition for food sources. These effects would be short-term and long-term.

3.3.6.3.3 Potential Impacts: Preferred Alternative

Geckos and lizards on Wake Atoll are not expected to be negatively affected using brodifacoum. Weir et al. (2016) reported a LD₅₀ value of greater than 1,750 mg/kg in a 14-day study using the western fence lizard (*Sceloporus occidentalis*). This study demonstrates low toxicity of brodifacoum to lizards when compared to mammals and birds. Mauldin et al. (2020) dosed green iguanas (*Iguana iguana*) and giant ameivas (*Ameiva ameiva*) twice over a seven-day period and monitored for acute and sublethal impacts for 14 days. Three ameivas died in the low dose brodifacoum treatment level with one mortality in the high dose. One iguana in the low brodifacoum treatment level died; however, no mortality was observed in the high brodifacoum dose level. Iguanas at low and high doses following treatment showed markedly dark coloration that is frequently considered a sign of stress. There was no change in coloration noted in the control animals. Several treated ameivas were notably lethargic or unresponsive following dosing, which was not observed in the controls.

Gecko and skink species observed on Wake Atoll are primarily insectivores but may feed on baits accumulating residues. Brodifacoum residues may accumulate in invertebrates that feed on cereal baits. The result would be secondary exposure to skinks and geckos that consume prey items containing brodifacoum residues. Residue analysis for brodifacoum after rat eradication treatments have demonstrated residues in various lizard and skink species (Rueda et al., 2016). The short- and long-term impacts of sublethal brodifacoum residues in these species is unknown; however, the risk is expected to diminish over time. The short-term and long-term effects on reptiles from eradication of the Pacific rat will be an increase in reptile and skink populations. Towns (1991) reported that lizard populations on islands were positively impacted by the removal of the Pacific rat from the Mercury Islands in New Zealand. The elimination of the Pacific rat removes direct predation by rats of skink and geckos and removes competition for food resources. The use of alternative rodenticides and trapping will have similar long-term positive

effects on skinks and geckos on Wake Atoll. The immediate risk of exposure to alternative rodenticides will be less since their outdoor use will largely be limited to areas where remaining rats need to be eliminated. A risk of trampling skinks and geckos on Wake Atoll while making ground-based applications of brodifacoum or one of the alternative rodenticides is possible. Trampling may also occur while personnel are conducting monitoring activities or implementing the biosecurity plan. These risks will be short-term and are expected to be minimal. Workers will avoid stepping directly on any geckoes and skinks during these activities.

3.3.6.4 Invertebrates

3.3.6.4.1 Baseline Conditions

The invertebrate community on Wake Atoll is dominated by various crab species that can occur on land and in tidal pools (Table 11). The most common crab species is the Strawberry hermit crab (*Coenobita perlata*), which occurs in natural habitats on the island and in developed areas.

Table 11. Crab species identified on Wake Atoll.

Common name	Scientific Name	Habitats
Strawberry Hermit Crab	Coenobita perlata	Widely distributed in most habitats
Dwarf Zebra Hermit Crab	Calcinus laevimanus	Shore and associated tidal pools
Electric Blue Hermit Crab	Calcinus elegans	Shore and associated tidal pools
Yellow-tip Hermit Crab	Clibinarius virescens	Shore and associated tidal pools
Yellow Nippers	Geograpsus crinipes.	Ironwood and tournefortia forests
Horned Ghost Crab	Ocypode ceratophtala	Intertidal zone
Fiddler Crabs	Uca sp.	Pemphis, seaside purslane isolated waterbodies
Thin-shelled Rock Crab	Grapsus tenuicrustatus	Intertidal zone
Flat Rock Crab	Percnon planissimum	Not reported
Red-eyed Crab	Eriphia sebana	Not reported
Xanthid Crab	Leptodius exaratus	Not reported
Hawaiian Crab	Leptodius sanguineus	Not Reported
Marine Crab	Lydia annulipes	Marine, near shore
Aerolated Xanthid Crab	Pilodius aerolatus	Not reported
Pilumid Hairy Crab	Pilumnus longicornis	Not reported
Pseudozid Crab	Pseudozius caystrus,	Intertidal zone
Sponge Crab	Dromia personata	Not reported

Additional invertebrates have also been identified in various habitats on Wake Atoll. In 2009 *Pisonia grandis* (grand devil's-claw) and *Cordia subcordata* (beach cordia) forests, *Tournefortia argentea* (velvetleaf soldierbush), *Pemphis acidula* (pemphis) wetland, seabird breeding colony, grassland and *Casuarina equisetifolia* (ironwood) habitats were sampled to determine invertebrate diversity in each habitat type. Approximately 148 arthropod species were collected from the various habitats. Beetles, moths, spiders, fruit flies, midges, wasps, scorpions, and tropical crickets were some of the arthropods collected during the study. Four invasive ant species also occur on the island including the fire ant (*Solenopsis geminate*),

bigheaded ant (*Pheidole megacephala*), *Paratrechina* spp. (possibly the longhorn crazy ant (*P. longicornis*) the only species widely introduced to tropical islands), and the yellow crazy or long-legged ant (*Anoplolepis gracilipes*) (USAF, 2017).

3.3.6.4.2 Potential Impacts: No Action

Current rodent management practices will not result in significant negative impacts to crab populations on Wake Atoll. Rodenticide use is currently restricted to commensal areas and the marina using bait stations. Some invertebrates may access bait stations and be exposed to bait; however, this type of exposure would be incidental and limited to the areas where bait stations are in use. Impacts to terrestrial invertebrates on islands where rats have been introduced have been noted for various rat species. including the Pacific rat (Chiba, 2010; St Clair, 2011). The diet of the Pacific rat is equally split between plant material and arthropods (Shiels et al., 2013; Shiels et al., 2014). A continued presence of the Pacific rat on Wake Atoll would result in negative short- and long-term effects on terrestrial invertebrates that serve as prey (St. Clair et al., 2011).

3.3.6.4.3 Potential Impacts: Preferred Alternative

The eradication of the Pacific rat will have positive short- and long-term effects on terrestrial invertebrates that are a part of the diet of rats that are present on Wake Atoll. Rats are general feeders and will feed on crabs and other terrestrial invertebrates. There is a low risk to terrestrial arthropods that are exposed to brodifacoum pellets and blocks. Spurr and Drew (1999) reported that terrestrial invertebrates like crickets, beetles, and ants are attracted to cereal baits used in rat eradication programs in New Zealand. Terrestrial invertebrates may also scavenge dead rats that have been exposed to brodifacoum. Based on available toxicity data, the risk to this group of nontarget species is expected to be low. Effects data are limited for terrestrial invertebrates but earthworm, snail and crab exposures show low toxicity after exposure to high concentrations of brodifacoum in laboratory toxicity testing (Booth et al., 2003). Pain et al. (2000) also demonstrated low brodifacoum toxicity to the hare-lipped land crab (Johngarthia (Gecarcinus) lagostoma). However, on Palmyra Atoll, some fiddler crabs may have died from brodifacoum poisoning in conjunction with the rat eradication (Pitt et al. 2015). Applications on Palmyra Atoll were higher than those proposed for Wake Atoll. USEPA (2020b) pesticide incident reporting suggests a low number of crab mortalities associated with SGAR use. There is the potential for brodifacoum residues to occur in terrestrial invertebrates that consume brodifacoum pellets or blocks (Howald et al., 2009). The sublethal impacts of these residues to terrestrial invertebrates is unknown but population increases of crabs and other invertebrate populations post-eradication suggest that the impacts are minimal and transient. The presence of brodifacoum residues in terrestrial invertebrates does pose a secondary risk for those nontarget species that rely on terrestrial invertebrates as a food source.

The use of zinc phosphide or the other alternative rodenticides in post-eradication treatments will likely have negligible short-term or long-term risks to terrestrial invertebrates. Any outdoor applications will be limited in scope and short duration. The environmental monitoring plan may include the collection of some terrestrial invertebrates for tissue residue analysis; however, the number of invertebrates collected will be low and will not result in any short-term or long-term effects. Implementation of the biosecurity plan will also not result in effects on invertebrate populations. The biosecurity plan will have long-term beneficial effects to terrestrial invertebrates by reducing the potential for future invasive species introductions on Wake Atoll and providing a response when these types of incursions occur

3.3.6.5 Terrestrial Plants

3.3.6.5.1 Baseline Conditions

Frequent natural and manmade disturbance on Wake Atoll have resulted in plant communities that are early successional or dominated by invasive terrestrial plant species (Figure 9; Appendix J).



Figure 9. Plant communities on Wake Atoll

Pemphis is the predominant native plant species on Wake Atoll. Pemphis is a tightly branched, halophyte shrub that occurs on saturated sandy substrates, around brackish ponds, and dry sandy flats. Pemphis also occurs along the lagoon margin of all three islands and on the ocean side of the islands in spotty linear strands in areas above the mean high tide mark. Pemphis is also the dominant species lining the open brackish ponds on the golf course, behind the petroleum, oil, and lubricant area in the industrial area, and the detention basin at the northeastern end of the flightline (USAF, 2017).

The most common tree on Wake Atoll is velvetleaf soldierbush, *Heliotropium foertherianum*, or tournefortia. These native trees rarely reach a height of 20 ft (6.1m) and occur in the least fertile and dry areas on the island. Along the beach they appear as rounded shrubs between 3 to 6 ft in height. In inland sheltered areas tournefortia form pure stands, especially on Peale Island. Along the northeastern coastline tournefortia occurs with beach naupaka (*Scaevola taccada*). Tournefortia is also found in association with a variety of introduced species including ironwood (*Casuarina equisetifolia*), coconut (*Cocus nucifera*), and ornamental shrubs and native species such as pemphis and naupaka (USAF, 2009).

Casuarina, or ironwood, is the third most common plant vegetation type on Wake Atoll. Ironwood are small trees that were introduced in the 1970's as ornamental plantings and can be aggressive invaders of natural habitats. Ironwood can form thick stands that shade out native understory plants and have allelopathic properties that prevent germination of other plant species. Ironwood stands occur in the former housing and industrial areas, SWAA and MDA on Wake Island. Ironwood have been eradicated from Peale Island and are nearly eradicated from Wilkes Island. Ironwood prevents ground nesting species such as sooty terns and gray-backed terns, as well as sea turtles, from establishing nests in habitats types predominated by this invasive plant (USAF, 2017).

Ruderal vegetation is found in disturbed or altered habitats that typically receive occasional mowing or other disturbance. Since disturbance and habitat alteration characterize all areas of the island, the frequency of ground maintenance and mowing activities is the key factor. Ruderal areas support mostly introduced or weedy plant species and are found primarily on Wake Island on semi-improved grounds with. typically, greater than 50% bare substrate of shell, coral, or sand (USAF, 2017).

No federally protected plant species occur on Wake Atoll, but a rare Marshalls bunchgrass (*Lepturus gasparricensis*), endemic to Bokak and Wake Atolls, occurs in the bird nesting area on Wilkes Island (MDA, 2015).

Approximately 34 invasive plants have been noted on Wake Atoll. Several of these species are on the Federal Noxious Weed List, the Hawaii Noxious Weed List, and the Hawaii DLNR Invasive Plant List (USAF, 2015b).

3.3.6.5.2 Potential Impacts: No Action

Current rodent management practices will not have a negative impact on plant communities on Wake Atoll. Rodenticide use is restricted to bait stations in commensal areas and near the marina. There may be some physical disturbance to vegetation from foot traffic, but this will be localized and short-term.

3.3.6.5.3 Potential Impacts: Preferred Alternative

The proposed aerial and ground broadcast applications using B-25W will not result in direct negative effects on native and introduced plants on Wake Atoll. Brodifacoum binds to soil and is not considered systemic in plants (WHO, 1995). However, in a recent study dosing soil with brodifacoum at 100 g/m² or 500 g/m² resulted in residues in wheat ranging from 0.012 mg/kg to 0.0436 mg/kg (Miňo et al., 2019). For the study, bait pellets were incorporated into the soil and allowed to degrade releasing brodifacoum into the soil. The removal of bait by Pacific rats and other nontarget species suggests that long term exposure of plants to brodifacoum in soil is unlikely. Brodifacoum residues in soil that could result in plant uptake are more likely to occur on Peale Island because bait removal is likely to be less than Wilkes Island and Wake Island. The use of a weather-resistant pellet formulation, removal of pellets by Pacific rats, and the anticoagulant mode of action of brodifacoum suggests no direct effects on terrestrial plants will occur. Outdoor use of alternative rodenticides would be highly localized and unlikely to cause negative short- or long-term effects on plants.

In areas where ground broadcast applications are made there will be minor physical effects on plant ground cover due to foot traffic by workers making applications or by driving vehicles off established roads; however, these effects will be short-term. Similarly, the potential for physical disturbance from posteradication activities such as alternative rodenticide use, monitoring. and implementation of the biosecurity monitoring plan will be minor, with potential localized and short-term effects to the plant communities on Wake Atoll. The biosecurity plan will have long-term beneficial effects to terrestrial plant communities by reducing the potential for future invasive species introductions on Wake Atoll and providing a response when these types of incursions occur.

The eradication of the Pacific rat from Wake Atoll would be expected to benefit native plant communities in the long-term by reducing herbivory and benefit efforts to remove invasive plant species on Wake Atoll. Wolf et al. (2018) demonstrated increases in native and non-native plant recruitment after a rat eradication project to remove the black rat. Increases in invasive plants post- eradication may require active management of those plant species to fully realize the benefits to native species.

The USAF is currently removing the invasive ironwood from Wake Atoll. The management plan for invasive plant removal on Wake Atoll notes that the Pacific rat consumes fruit from ironwood (USAF, 2015b). Dispersal of seed from the fruits would hinder invasive plant management activities by the USAF. Dispersal of other invasive plant species by the Pacific rat on Wake Atoll would also cease after successful eradication. Reductions in seed dispersal due to the Pacific rat would facilitate invasive plant removal by the USAF and strengthen any native plant restoration efforts.

3.3.6.6 Marine Mammals 3.3.6.6.1 Baseline Conditions

Several marine mammal species may occur nearshore or offshore at Wake Atoll that are protected under the Marine Mammal Protection Act (MMPA) (Table 12). Although not considered a marine mammal for Wake Atoll, the Hawaiian monk seal (*Monachus schauinslandi*), an endangered species, was reported on a beach once. The range of this species is the Hawaiian Islands and Johnston Atoll and its appearance at Wake Atoll is considered an anomaly. None have been seen for more than several decades and are not expected to be present near Wake Atoll.

Populations of the common bottlenose dolphin are considered vulnerable by the IUCN. The common bottlenose dolphin occurs in both offshore and coastal waters, including harbors, bays, gulfs, and estuaries of temperate and tropical waters. The other species have stable populations and typically occur offshore in deeper waters. Population assessments, distribution data and information about life history of marine mammals protected under the MMPA and ESA can be viewed at the NOAA site (Find a Species | NOAA Fisheries).

Table 12. Nearshore marine mammals that may occur at Wake Atoll.

Common name	Scientific Name	IUCN ¹ Red List
Common Bottlenose Dolphin	Tursiops truncatus	Vulnerable
Common Minke Whale	Balaenotera acutorostrata	Least Concern
Bryde's Whale	Balaenoptera brydei	Least Concern
Short-finned Pilot Whale	Globicephala macrohymchus	Least Concern
Risso's Dolphin	Grampus griseus	Least Concern

Common name	Scientific Name	IUCN ¹ Red List
Pantropical Spotted Dolphin	Stenella attenuata	Least Concern
Spinner Dolphin	Stenella longirostris	Least Concern
Dwarf Sperm Whale	Kogia sima	Least Concern
Cuvier's Beaked Whale	Ziphius cavirostris	Least Concern

¹ International Union for Conservation of Nature

There are also marine mammals that may occur well offshore from Wake Atoll and are protected under the MMPA and ESA (Table 13). The primary threats to these whale species are vessel strikes, entanglement in fishing gear, and ocean noise. Other threats include climate change, marine debris, and environmental contaminants.

Table 13. Offshore marine mammals protected under the Endangered Species Act.

Common name	Scientific Name	IUCN ¹ Red List/ESA listing
North Pacific Right Whale	Eubalaena japonica	Endangered/Endangered
Sei Whale	Balaenoptera borealis	Endangered/Endangered
Blue Whale	Balaenoptera musculus	Endangered/Endangered
Fin Whale	Balaenoptera physalus	Vulnerable/Endangered
False Killer Whale ²	Pseudorca crassidens	Near Threatened/Endangered
Sperm Whale	Physeter macrocephalus	Vulnerable/Endangered

¹ International Union for Conservation of Nature

3.3.6.6.2 Potential Impacts: No Action

Current rodent management activities will not result in negative effects on marine mammals that are protected under the MMPA and ESA. All applications are made using bait stations on Wake Atoll in localized areas with no possibility of rodenticide reaching the marine environment.

3.3.6.6.3 Potential Impacts: Preferred Alternative

Implementation of the proposed alternative will not result significant effects on marine mammals, including those protected under the MMPA and ESA. Brodifacoum-containing pellets that enter the marine environment break down rapidly with remaining brodifacoum residues being diluted and mixed by wave action in the ocean. Brodifacoum will also partition to suspended solids and sediment where it will slowly degrade. The amount of brodifacoum that would reach the marine habitats of whales offshore from Wake Atoll would be negligible based on the application sites proposed for treatment and mitigation measures designed to protect marine environments (Section 2.3.7.1). Secondary exposure to brodifacoum from consumption of food items would also not result in short-term or long-term adverse effects.

The use of post-eradication treatments such as trapping and alternative rodenticides will have no short-term or long-term effects on marine mammals that occur near shore or offshore at Wake Atoll. Their use will be localized and would not occur in proximity to marine environments that could result in runoff of rodenticides in significant quantities. Bromethalin may be used in elevated or floating baits stations in lagoon habitats periodically inundated with water but uses would be minor with no expected effect on marine mammals. The implementation of the monitoring plan and biosecurity plan will also not result in any risk to marine mammals.

² Main Hawaiian Island Insular

There is a very low risk of vessel strike to marine mammals from the proposed eradication. Equipment and supplies for the eradication may be delivered by an ocean-going vessel to Wake Atoll. The ship may encounter marine mammals during the trip. Strike avoidance measures would be in place to avoid the risk of vessel strikes to marine mammals. NOAA provides guidance on minimizing the potential for vessel strikes of marine life (<u>Understanding Vessel Strikes | NOAA Fisheries</u>). During the transportation of supplies and materials, vessels should monitor and adjust speeds to no more than 10 knots in the presence of protected marine species and ship captains should maintain at least a 100-yard (yd) (91.4 m) buffer around species encountered at sea.

3.3.6.7 Sea Turtles 3.3.6.7.1 Baseline Conditions

Five sea turtle species, all of which are protected under the ESA may occur at Wake Atoll. The threatened green sea turtle (*Chelonia mydas*) is regularly observed in the nearshore ocean, lagoon and near the marina on Wake Atoll. The lagoon and the channel between Peale Island and Wake Island are considered sensitive habitat for the green sea turtle due to the frequency of activity observed in the area. NMFS has also identified the endangered hawksbill sea turtle (*Eretmochelys imbricate*), loggerhead sea turtle (*Caretta caretta*), the South Pacific Distinct Population Segment (DPS), leatherback sea turtle (*Dermochelys coriacea*), and the threatened olive ridley sea turtle (*Lepidochelys olivacea*) as species that could be found at Wake Atoll. These four species have not been observed in recent surveys and none of the five species are known to nest on Wake Atoll (USAF, 2017). An old turtle crawl was noted on Wake Atoll in 2015 on the beach in an area associated with ironwood. Crawls happen when nesting females come onto a beach and leave tracks. Roots and vegetation associated with ironwood make this beach habitat unsuitable for turtle nesting.

3.3.6.7.2 Potential Impacts: No Action

Current rodent management activities would not impact sea turtles since the use of bait stations is localized and no applications would occur where bromadiolone could reach the marine environment.

Various rat species have been shown to impact nesting sea turtles through direct predation of turtle eggs and hatchlings (Meier and Varnham, 2004; Gronwald et al., 2019). Sea turtles have not been observed nesting on Wake Atoll. Therefore, no impact is anticipated from the continued presence of the Pacific rat on Wake Atoll. If Wake Atoll is used for nesting by sea turtles in the future, then the presence of the Pacific rat would impact those nests.

3.3.6.7.3 Potential Impacts: Preferred Alternative

The use of brodifacoum will not result in adverse effects on sea turtles that may occur in and around Wake Atoll. Currently, the only turtle species that has been observed with any frequency at Wake Atoll is the green turtle. The other four species of sea turtles that could occur near Wake Atoll have not been reported in recent surveys. Turtles that may be present in the lagoon or surrounding waters will not be exposed to significant residues of brodifacoum. Limited data on brodifacoum effects on turtles shows low toxicity. Mauldin et al. (2020) administered brodifacoum to painted wood turtles (*Rhinoclemmys pulcherrima*) twice over a seven-day period and monitored for acute and sublethal impacts for 14 days. Wood turtles

administered the low (160 micrograms/milliliter (µg/mL)) and high dose (1605 µg/mL) did not exhibit acute lethal or any sublethal effects. Both concentrations exceeded the solubility limit for brodifacoum in water and would not occur in seawater.

In another study, painted wood turtles were fed high brodifacoum doses receiving 2.5 x 10⁻⁵ ounces (oz)/lb. (1.6 mg/kg) of turtle body weight of brodifacoum. No turtles died or showed signs of ill health prior to being euthanized one week later. The turtle with the highest liver residue level (2.02 ppm) weighed 0.7 lbs. (319 g), which means that it received about 500 ppm (0.5 mg) of brodifacoum. Since a Brodifacoum-25D pellet contains 25 ppm, the turtle essentially received the equivalent of 20 pellets (USFWS, 2011).

Mitigation measures designed to protect aquatic habitats, the environmental fate of brodifacoum, and dilution of any brodifacoum residues that may occur in marine habitats, will result in residues that will have no short-term or long-term effects on sea turtles. Post-eradication use of alternative rodenticides will not have any short- or long-term effects on turtle populations. The use of alternative rodenticides will be localized, temporary, and no applications made to areas where rodenticide could be transported to the marine environment. Bromethalin may be used in elevated or floating baits stations in lagoon habitats periodically inundated with water but uses would be minor with no expected effect on sea turtles.

There is a very low risk of vessel strike to sea turtles from the proposed eradication. Sea turtles are vulnerable to vessel strikes, as they surface to breathe, bask near the surface, or forage in shallow areas or on prey near the sea surface. Equipment and supplies for the eradication may be delivered by an ocean-going vessel to Wake Atoll. The ship may encounter sea turtles during the trip. Strike avoidance measures would be in place to avoid the risk of vessel strikes to sea turtles. NOAA provides guidance on minimizing the potential for vessel strikes of marine life (<u>Understanding Vessel Strikes | NOAA Fisheries</u>). During the transportation of supplies and materials, vessels should monitor and adjust speeds to no more than 10 knots in the presence of protected marine species and ship captains should maintain at least a 100 yd (91.4 m) buffer around species encountered at sea.

Physical disturbance of nests from the proposed eradication treatments, monitoring, or implementation of the biosecurity plan are not anticipated, since turtles have not been observed nesting on Wake Atoll. If sea turtles or sea turtle nests are observed on Wake Atoll during or after the eradication, workers will avoid disturbing any individuals or nests.

Removal of the Pacific rat from Wake Atoll will result in positive impacts to turtles that could use the island for nesting in the future. Turtle hatchlings would not be susceptible to predation by the Pacific rat and would have a greater probability of survival as eggs and hatchlings.

3.3.6.8 Marine Fish 3.3.6.8.1 Baseline Conditions

Wake Atoll is home to large populations of a diversity of marine fish species. Surveys indicate over 230 species occur in the waters near Wake Atoll, with large populations of the Napoleon wrasse, various shark species, and the humphead parrotfish (Appendix K). Three species that may occur at Wake Atoll have depleted populations and are federally listed as threatened under the ESA (Table 14).

Wake Atoll is surrounded by a 200-mile United States Fishery Conservation Zone, that is part of the PRIMNM where fishery resources are managed by NMFS in consultation with the USFWS. The Western

Pacific Regional Fishery Management Council has developed a Fishery Ecosystem Plan (FEP) that establishes an ecosystem approach for fisheries management. Additional information about the management of these resources by the council is contained in the final report entitled "Fishery Ecosystem Plan for the Pacific Remote Island Areas" (WPRFMC, 2009).

Table 14. Federally listed fish species that may occur at Wake Atoll.

Common name	Scientific Name	IUCN ¹ Red List/ESA listing
Scalloped Hammerhead Shark Indo West Pacific DPS	Sphyrna lewini	Critically Endangered/Threatened
Oceanic Whitetip Shark	Carcharhinus longimanus	Critically Endangered/Threatened
Giant Manta Ray	Manta birostris	Endangered/Threatened

¹ International Union for Conservation of Nature

3.3.6.8.2 Potential Impacts: No Action

Current rodent management practices do not impact marine fish populations on Wake Atoll. Rodenticide use is limited to the use of bromadiolone in bait stations in commensal areas and near the marina. Bait stations are not placed where tidal fluctuations could carry rodenticide into the surrounding marine environment where fish are present.

3.3.6.8.3 Potential Impacts: Preferred Alternative

Direct impacts to marine fish populations are not expected under the preferred alternative. Brodifacoum is highly toxic to freshwater fishes based on available acute toxicity data. Acute LC₅₀ values range from 0.024 mg/L for the rainbow trout (*Oncorhynchus mykiss*) to 0.12 mg/L for bluegill (*Lepomis macrochirus*) in 96-hour acute exposure toxicity tests. Toxicity data for marine species is limited; however, available data for freshwater fishes shows that brodifacoum could be toxic to marine fishes. Riegerix et al. (2020) exposed the marine fish species, red-toothed triggerfish (*Odonus niger*) and black triggerfish (*Melichthys niger*), to brodifacoum using a single intraperitoneal injection. These types of exposures have limited use in risk assessments due to method of administration of the test chemical, but the study demonstrated that brodifacoum toxicity is similar between marine and freshwater fish species when dosed using similar methods. The study originally tried oral exposures; however, neither fish species would consume bait pellets. Fish were also dosed with brodifacoum using oral gavage but regurgitated the bait pellets. This suggests that these fish species will not preferentially consume bait pellets that inadvertently enter the marine environment.

Howald et al. (2009) also reported that bait pellets were not consumed by fish or aquatic invertebrates after rodenticide applications on Anacapa Island. However, other studies have shown that fish will consume bait pellets. USFWS (2019) reported that bait material or a pyranine biomarker were observed in specimens of pinktail triggerfish (*Melichthys vidua*), black triggerfish, stocky hawkfish (*Cirrhitus pinnulatus*), and bluelined snapper (*Lutjanus kasmira*) immediately after brodifacoum applications. No evidence of bait consumption was found in blacktail snapper or blotcheye soldierfish (*Myripristis berndti*). Empson and Miskelly (1999) reported that three species of fish were seen eating non-toxic bait within 15 minutes of entering the marine environment in a rodent eradication project on Kapiti Island. Bait consumption by marine fish appears to be species dependent and based on the availability of the pellet, which is short-term.

Brodifacoum-containing pellets that enter the marine environment break down rapidly with remaining brodifacoum residues being diluted and partitioning to suspended solids and sediment, where brodifacoum will slowly degrade. The amount of brodifacoum that could enter the marine environment is expected to be very low from the proposed applications based on the application sites proposed for treatment and mitigation measures designed to protect aquatic resources (Section 2.3.7.1). Exposure and risk to marine fish species from brodifacoum residues in water or sediment is expected to be negligible.

Secondary exposure to brodifacoum may occur for marine fish species that feed near shore. Masuda et al. (2015) evaluated eleven previous accounts of residue examination of coastal marine species following aerial applications of brodifacoum bait and found the overall rate of residue detection was 3.1% for fish (2 of 65 samples tested) and 5.6% for marine invertebrates (11 of 196 samples tested). The risk to marine fish from secondary exposure to brodifacoum is low based on the low frequency of detection in potential prey items. The risk to marine fish from secondary exposure will decrease over time as brodifacoum is metabolized and degraded in the marine environment.

The use of alternative rodenticides will pose negligible risk to marine fish species. Use will be localized and not occur in proximity to marine environments that could result in the runoff of rodenticides. Bromethalin may be used in elevated or floating baits stations in lagoon habitats periodically inundated with water. Bromethalin is highly toxic to fish based on standardized acute freshwater toxicity testing studies (USEPA, 2016). The exposure to marine fishes from bromethalin use will be negligible based on its proposed use pattern and minor use with no expected effects to marine fish. Trapping will have no effects on marine fish. The environmental monitoring plan may include the collection of some fish for tissue residue analysis; however, the number of fish will be low and not result in any short-term or long-term effects on marine fish populations on Wake Atoll. The collection of any marine fish for monitoring will be permitted by the USFWS under a research and monitoring special use permit. Implementation of the biosecurity plan will not result in negative effects on marine fish populations.

3.3.6.9 Marine Invertebrates 3.3.6.9.1 Baseline Conditions

Wake Atoll is home to various marine invertebrates including many coral species that can occur in different habitats (Appendix L). Coral species that occur on the island can be broadly classified into one of four groups. The most dominant group is the scleractinian corals commonly referred to as "stony" or "hard" corals. These corals can be solitary or occur in colonies and are composed of the aragonite form of calcium carbonate. The next most common group is the octocorallia referred to as the "soft corals". The other two less common groups are the hydrozoan and zoanthid corals. Additional information about corals can be viewed at the NOAA site (Find a Species | NOAA Fisheries).

In 2014, NOAA published a final decision listing 22 coral species in the Federal Register (FR). Four species of coral that are listed as threatened under ESA may occur on Wake Atoll (Table 15).

Scientific Name	IUCN ¹ Red List	ESA listing
Acropora globiceps	Vulnerable	Threatened
Acropora jacquelineae	Vulnerable	Threatened
Acropora speciose	Vulnerable	Threatened
Euphyllia paradivisa	Vulnerable	Threatened

Table 15. Federally listed coral species that may occur at Wake Atoll.

In November 2020, NOAA published proposed critical habitat (CH) designations for seven threatened Indo-Pacific corals including the four species that may occur on Wake Atoll (NMFS, 2020). The area of proposed CH is approximately 230 square miles and contains physical features essential to the conservation of the seven species listed in the notice. Wake Atoll encompasses the proposed CH but is not part of the designation.

The ESA Section 4(a)(3)(B(i) directs the Secretary of the Interior to not designate CH for any lands or other geographical areas owned or controlled by the DoD that are subject to an INRMP that provides a benefit to the species where CH is proposed. The USAF has completed an INRMP that includes conservation measures to protect coral species associated with the island. NOAA recently rated the health of coral population on Wake Atoll as "fair" meaning a moderate decline or moderate impacts related primarily to the effects from climate change (NOAA, 2018).

The most common marine macroinvertebrate in the lagoon is the giant clam which is usually found on hard substrates and in greater abundance on steep sloped substrates. Other macroinvertebrates that occur in lower numbers include the slipper lobster (*Scyarides* sp.), cowries (Cypraeidae sp.), and seastars (*Linkia* sp). Several other benthic organisms are present in the lagoon. Common species include sea cucumber (Holothuria – Chirodotidae spp.), snails (Turridae spp.), clams (Tellinidae spp.), acorn worms (Hemichoradata – Enteropneusta spp.), and mantis shrimp (Stomatopoda – Squillidae spp.) (USAF, 2009).

3.3.6.9.2 Potential Impacts: No Action

Current rodent management practices do not impact marine invertebrate populations on Wake Atoll. Rodenticide use is limited to the use of bromadiolone in bait stations in commensal areas and near the marina. Bait stations would eliminate any runoff potential and are not placed where tidal fluctuations could carry the bait stations and rodenticide into the surrounding marine environment where marine invertebrates are present.

3.3.6.9.3 Potential Impacts: Preferred Alternative

Implementation of the preferred alternative is not expected to have negative short term or long-term impacts to marine invertebrates that occur at Wake Atoll. Brodifacoum is considered toxic to aquatic invertebrates based on the available toxicity data for the freshwater cladoceran, *Daphnia magna*. The reported median effective concentrations (EC_{50}) in a 48-hour exposure range from 0.24 to 0.88 ppm (USEPA, 1991; EU, 2016). Marine invertebrate toxicity data is unavailable however brodifacoum is considered toxic to marine invertebrates, including corals, based on available studies for freshwater

¹ International Union for Conservation of Nature

invertebrates. Available toxicity data for other pesticides show that coral sensitivity is within the range of other aquatic freshwater and marine invertebrate toxicity data for various insecticides, herbicides and fungicides (van Dam et al., 2011; Flores et al., 2020). The toxicity to aquatic invertebrates is high but the expected brodifacoum residues and risks to the marine environment will be very low based on the application sites proposed for treatment and mitigation measures designed to protect marine environments (Section 2.3.7.1). Furthermore, any brodifacoum-containing pellets that enter the marine environment will become saturated and break down rapidly, with remaining brodifacoum residues being diluted and partitioning to suspended solids and sediment, where brodifacoum will slowly degrade resulting in low risk to marine invertebrates. USFWS (2019) reported no impacts to coral species associated with the rat eradication project on Palmyra Atoll. The eradication project on Palmyra Atoll used maximum application rates (84.8 kg/ha), which was higher than those proposed for Wake Atoll (≤50 kg/ha).

Brodifacoum residues could potentially accumulate in marine invertebrates. Masuda et al. (2015) evaluated eleven previous accounts of residue examination of coastal marine species following aerial applications of brodifacoum bait and found the overall rate of residue detection was 5.6% for marine invertebrates (11 of 196 samples tested). The sublethal and chronic effects from these types of exposures to marine invertebrates is unknown; however, the frequency of detection is low, suggesting no population level effects to marine invertebrates.

Brodifacoum residues would be higher in small isolated waterbodies that occur on Wake Atoll since the dilution factor is less than what would be seen in the lagoon and ocean facing coastline. The risk to aquatic invertebrates that use these wetland habitats would be higher for sediment dwelling invertebrates due to the chemical and environmental fate characteristics of brodifacoum. Brodifacoum toxicity to benthic invertebrates is expected to be comparable based on available freshwater invertebrate toxicity data. The risks to benthic invertebrates are likely low due to the reduced bioavailability that may occur as brodifacoum binds tightly to soil and sediment (EPA, 2020d). Any impacts to sediment-dwelling invertebrates would be short- and long-term due to the persistence of brodifacoum.

The use of trapping and alternative rodenticides will not have any significant short or long-term effects on marine invertebrates. Their use will be localized and will not occur in proximity to marine environments that could result in runoff of rodenticides. Bromethalin may be used in elevated or floating baits stations in lagoon habitats periodically inundated with water. Bromethalin is highly toxic to aquatic invertebrates based on the acute EC_{50} value for the freshwater cladoceran, *D. magna* ($EC_{50} = 5.53 \mu g/L$) (USEPA, 2016). Exposure to marine invertebrates from bromethalin use is negligible based on its use pattern and anticipated minor use with no expected effects to this group of nontarget species. The environmental monitoring plan may include the collection of some marine invertebrates for tissue residue analysis; however, the number of marine invertebrates collected will be low and would not result in any short-term or long-term effects on marine invertebrates. The collection of marine invertebrates will be permitted by the USFWS under a research and monitoring special use permit. Implementation of the biosecurity plan will not result in effects on marine invertebrates.

3.3.6.10 Marine Plants and Algae 3.3.6.10.1 Baseline Conditions

Several species of large algae or seaweed are present within the lagoon at Wake Atoll. Most common is green algae (Chlorophyta), which is present on hard substrates. Prostrate sea cactus (*Halimeda opuntia*), a genticulate coralline algae (Corallinales), and sea grapes (*Caulerpa racemosa*) are also common in the

lagoon. Other documented species include finger algae (*Neomaris annulata*), saw-tooth algae (*Caulerpa serrulata*), green bubble algae (*Dictyosphaeria cavernosa*), and brown algae (*Dictyota* sp) (USAF, 2009; USFWS, 2018).

3.3.6.10.2 Potential Impacts: No Action

Current rodent management practices do not impact marine plant and algae populations on Wake Atoll. Rodenticide use is limited to bromadiolone in bait stations in commensal areas and near the marina. Bait stations are containers that hold the rodenticide eliminating the potential for runoff potential. Bait stations are not placed where tidal fluctuations could them and rodenticide into the surrounding marine environment.

3.3.6.10.3 Potential Impacts: Preferred Alternative

Implementation of the preferred alternative will not have significant negative short-term or long-term effects on marine plant and algal species that occur at Wake Atoll. Expected residues in the marine environment from the proposed brodifacoum broadcast ground and aerial applications will be negligible due to the application sites proposed for treatment and mitigation measures designed to protect marine environments. Any brodifacoum-containing pellets that accidentally enter the marine environment will become saturated and break down rapidly. After pellets degrade the remaining brodifacoum residues are mixed and diluted in the surrounding waters due to tidal action and will also bind to suspended solids and sediments, where brodifacoum will slowly degrade. Brodifacoum is considered toxic to algae with a reported median effective concentration (EC₅₀) of 0.04 ppm for the microalga, freshwater green algae (*Raphidocelis* (formerly *Pseudokirchneriella*) *subcapitata*). The effects were based on negative impacts to growth in a 72-hour exposure toxicity study (EU, 2016). Algal species that occur in isolated waterbodies are at greater risk of brodifacoum exposure compared to the lagoon and coastline areas where significant dilution of brodifacoum residues would occur. Previously described mitigation measures will reduce the exposure and risk to algal species that may be present in isolated waterbodies during broadcast applications of B-25W.

The use of alternative rodenticides will pose negligible risk to marine plant and algal species. Their use will be localized and will not occur in proximity to marine environments that could result in rodenticide runoff. Bromethalin may be used in elevated or floating baits stations in lagoon habitats periodically inundated with water but uses would be minor with no effects on marine algae and plants. Trapping, monitoring, and the biosecurity plan will not have any effects on marine plant and algal species on Wake Atoll.

Chapter 4 Compliance with Applicable Regulations and Executive Orders

This chapter summarizes compliance with the regulations and executive orders that are relevant to the proposed alternative. Compliance with NEPA is discussed under the Purpose and Need section of this EA.

4.1 Endangered Species Act and Magnuson-Stevens Fishery Conservation and Management Act

Section 7 of the ESA and ESA's implementing regulations require Federal agencies to ensure that their actions are not likely to jeopardize the continued existence of Federally listed threatened and endangered species or result in the destruction or adverse modification of critical habitat. The NMFS Pacific Islands Regional Office provided USDA-APHIS with a list of jurisdictional species that should be considered in the evaluation of the impacts to federally listed species under Section 7 of the ESA from the proposed rat eradication (Table 16).

Table 16. NMFS Federally listed species that may occur nearshore and offshore at Wake Atoll.

Common name	name Scientific Name ESA listing		Critical Habitat	
Blue Whale	Balaenoptera musculus	Endangered	None Designated	
Fin Whale	Balaenoptera physalus	Endangered	None Designated	
Sei Whale	Balaenoptera borealis	Endangered	None Designated	
Sperm Whale	Physeter macrocephalus	Endangered	None Designated	
North Pacific Right Whale	Eubalaena japonica	Endangered	Designated	
False Killer Whale ¹	Pseudorca crassidens	Endangered	Designated	
Scalloped Hammerhead Shark Indo West Pacific DPS	Sphyrna lewini	Threatened	None Designated	
Oceanic Whitetip Shark	Carcharhinus longimanus	Threatened	None Designated	
Giant Manta Ray	Manta birostris	Threatened	None Designated	
Green Sea Turtle Central South Pacific DPS	Chelonia mydas	Endangered	None Designated	
Hawksbill Sea turtle	Eretmochelys imbricate	Endangered	Designated	
Loggerhead Sea Turtle South Pacific DPS	Caretta caretta	Endangered	None Designated	
Leatherback Sea Turtle	Dermochelys coriacea	Endangered	Designated	
Olive Ridley Sea Turtle	Lepidochelys olivacea	Threatened	None Designated	
Coral sp.	Acropora globiceps	Threatened	Proposed	
Coral sp.	Acropora jacquelineae	Threatened	Proposed	
Coral sp.	Acropora speciosa	Threatened	Proposed	
Coral sp.	Euphyllia paradivisa	Threatened	Proposed	

¹ Main Hawaiian Island Insular Distinct Population Segment (DPS).

USDA-APHIS prepared a biological assessment (BA) that evaluated the potential impacts of the proposed rat eradication program to federally listed species under NMFS jurisdiction. The BA also addressed the potential for impacts to essential fish habitat (EFH) that is required under the Magnuson-Stevens Fishery Conservation and Management Act. The mitigation measures designed to protect aquatic habitats from the proposed aerial and broadcast applications, the use of a wet bait formulation, and the environmental fate of brodifacoum suggests that the proposed rat eradication program will not result in adverse effects on listed species or essential fish habitat. The use of alternative rodenticides and trapping will have no effect to listed species or essential fish habitat. No federally listed species under USFWS jurisdiction occur on Wake Atoll.

USDA-APHIS completed a programmatic ESA section 7 consultation with NMFS and determined that program activities may affect, but are not likely to adversely affect, federally listed species, or their designated critical habitat. USDA-APHIS received concurrence on these determinations from NMFS on September 14, 2021 (Appendix M). USDA-APHIS also received concurrence from NMFS on July 22, 2021 that the preferred alternative would have minimal impacts to EFH (Appendix M). NMFS provided additional recommended conservation measures to protect EFH from impacts related to rodenticide applications. USDA-APHIS will incorporate these measures, where feasible and practicable, and where they aren't already being implemented as part of the preferred alternative.

4.2 Federal Fungicide, Rodenticide, and Insecticide Act

USDA-APHIS is the registrant for the B-25W formulation, which is the primary rodenticide that will be used in the Wake Atoll rat eradication program. Like previous island rat eradication efforts, USDA-APHIS will submit a supplemental label to USEPA for the proposed uses on Wake Atoll. The other formulation of brodifacoum that is proposed for use in this EA, as well as alternative rodenticides that may be used in post-eradication applications, all have Section 3 registrations under FIFRA. Bell Laboratories will apply for supplemental labels for the use of brodifacoum blocks and zinc phosphide for the proposed uses on Wake Atoll. All activities related to rodenticide use for the Pacific rat eradication program on Wake Atoll will follow FIFRA regulations, including label requirements. All rodenticides proposed for use on Wake Atoll will have approved labels for the intended use prior to the proposed rodenticide applications.

4.3 Marine Mammal Protection Act

USDA-APHIS considered impacts to marine mammals in this EA from the proposed rat eradication on Wake Atoll. The proposed action will not result in the take of any marine mammals that could occur nearshore or offshore on Wake Atoll.

4.4 Clean Water Act

The proposed rodenticide applications require a National Pollution Discharge and Elimination Permit (NPDES) under the CWA. USEPA maintains a Pesticide General Permit (PGP) that allows for discharge of pesticides into water because of pesticide applications. USEPA published a prepublication version of the new PGP on December 14, 2020 that will go into effect in late 2021. USDA-APHIS has contacted USEPA Office of Water (OW) to complete the NPDES permit application process required for the proposed broadcast rodenticide applications on Wake Atoll. USDA-APHIS will submit the application for a permit when the new PGP permit has been finalized and prior to 30 days before the planned rodenticide treatments. The proposed treatments will not occur until the NPDES permit has been approved by USEPA.

4.5 Migratory Bird Treaty Act and EO 13186 Responsibilities of Federal Agencies to Protect Migratory Birds

The USDOI Solicitor's Office issued a binding opinion on December 22, 2017 (Memorandum M-37050) that says that a permit is not required for incidental take of migratory birds under MBTA. USDA-APHIS confirmed that this is the status in correspondence with the USFWS dated October 20, 2020. The USFWS published a final rule on January 7, 2021 regarding the regulations governing take of migratory birds (USFWS, 2021). The final rule was to be effective February 8, 2021 however the USFWS has invited public comment. USFWS is currently evaluating the final rule to determine its application to incidental take permits under MBTA. USDA-APHIS is working with USFWS, who is a cooperating agency in this project, to minimize impacts to migratory birds and adhere to responsibilities outlined in its MOU under EO 13186. USDA-APHIS will continue to communicate with the USFWS regarding any changes to the final rule and potential requirements for incidental take permits under the MBTA.

4.6 National Historic Preservation Act

USDA-APHIS is working with the Alaska SHPO to prepare the required documentation for Section 106 compliance under the NHPA. USDA-APHIS has determined that the proposed rat eradication project on Wake Atoll will have no adverse effect on historic and cultural resources on Wake Atoll as defined under 36 CFR 800.5(b). USDA-APHIS consulted with the Alaska State Historic Preservation Office (SHPO) under Section 106 of the NHPA. The Alaska SHPO concurred with the USDA-APHIS determination in an email dated August 12, 2021 (Appendix N).

4.7 EO 13089 Coral Reef Protection

EO 13089 directs Federal agencies to protect and enhance the conditions of coral ecosystems when proposing actions that could result in impacts to these habitats. The proposed action as described in this EA complies with EO 13089.

4.8 EO 13112 Invasive Species as amended 12/08/2016 by EO 13751

EO 13751 directs Federal agencies to control or eradicate invasive species whose introduction causes, or is likely to cause, economic or environmental harm, or harm to human, animal, or plant health. The proposed action as described in this EA complies with EO 13751.

Appendix A. Literature Cited

Alifano, A., Wegmann, A., Puschner, B., and Howald, G. 2012. Migration of Brodifacoum and Diphacinone from Bait Pellets Into Topsoil at Palmyra Atoll National Wildlife Refuge. Proceedings of the Vertebrate Pest Conference, 25. Accessed December 30, 2020 from https://escholarship.org/uc/item/9fb981n0.

Banks, P. B., and Hughes, N. K. 2012. A review of the evidence for potential impacts of black rats (*Rattus rattus*) on wildlife and humans in Australia. Wildlife Research, 39:78-88. Accessed November 24, 2020 from http://dx.doi.org/10.1071/WR11086.

Bellard, C., Cassey, P., and Blackburn, T. M. 2016. Alien species as a driver of recent extinctions. Biology Letters, 12:20150623. Accessed December 16, 2020 from https://www.ncbi.nlm.nih.gov/pubmed/26888913.

Booth, L. H., Fisher, P., Heppelthwaite, V., and Eason, a. C. T. 2003. Toxicity and residues of brodifacoum in snails and earthworms. New Zealand Department of Conservation Science Internal Series. Accessed December 30, 2020 from https://www.researchgate.net/publication/237133552.

Brooke, M. d. L. 1995. The breeding biology of the gadfly petrels *Pterodroma* spp. of the Pitcairn Islands: characteristics, population sizes and controls. Biological Journal of the Linnean Society, 56:213-231. Accessed December 28, 2020.

Brooke, M. d. L., Bonnaud, E., Dilley, B. J., Flint, E. N., Holmes, N. D., Jones, H. P., Provost, P., Rocamora, G., Ryan, P. G., Surman, C., and Buxton, R. T. 2018. Seabird population changes following mammal eradications on islands. Animal Conservation, 21:3-12. Accessed December 16, 2020.

Broome, K. G., Golding, C., Brown, K. P., Corson, P., and Bell, P. 2017. Rat eradication using aerial baiting current agreed best practice used in New Zealand. New Zealand Department of Conservation. Accessed December 23, 2020.

Brown, D., Pitt, W., and Tershy, B. 2013. Wake Atoll Rat Eradication Review Final Draft. Accessed December 22, 2020.

CABI. 2018. Invasive Species and Human Health. Accessed December 16, 2020 from https://www.sprep.org/attachments/VirLib/Global/cabi-health-ias.pdf.

Campbell, K. J., Beek, J., Eason, C. T., Glen, A. S., Godwin, J., Gould, F., Holmes, N. D., Howald, G. R., Madden, F. M., Ponder, J. B., Threadgill, D. W., Wegmann, A. S., and Baxter, G. S. 2015. The next generation of rodent eradications: Innovative technologies and tools to improve species specificity and increase their feasibility on islands. Biological Conservation, 185:47-58. Accessed December 22, 2020.

Campbell, K. J., Saah, J. R., Brown, P. R., J., G., Gould, F., Howald, G. R., Piaggio, A., Thomas, P., Tompkins, D. M., Threadgill, D., Delborne, J., Kanavy, D. M., Kuiken, T., Packard, H., Serr, M., and Shiels, A. 2019. A potential new tool for the toolbox: assessing gene drives for eradicating invasive rodent populations. US. Department of Agriculture. Accessed December 22, 2020.

Chiba, S. 2010. Invasive rats alter assemblage characteristics of land snails in the Ogasawara Islands. Biological Conservation, 143:1558-1563. Accessed January 7, 2021 from https://doi.org/10.1016/j.biocon.2010.03.040.

D'Alessio, M., Wang, T., Swift, C. E., Shanmungam, M. S., and Ray, C. 2018. A Tier-I leaching risk assessment of three anticoagulant compounds in the forested areas of Hawai'i. Sci Total Environ, 630:889-902. Accessed January 28, 2021 from https://www.ncbi.nlm.nih.gov/pubmed/29499544.

DIISE. 2018. The Database of Island Invasive Species Eradications. Island Conservation, Coastal Conservation Action Laboratory UCSC, IUCN SSC Invasive Species Specialist Group, University of Auckland and Landcare Research New Zealand. Retrieved December 29, 2020 from http://diise.islandconservation.org.

Duncan, R. P., and Blackburn, T. M. 2007. Causes of extinction in island birds. Animal Conservation, 10:149-150.

Empson, R. A., and Miskelly, C. 1999. The risks, costs and benefits of using brodifacoum to eradicate rats from Kapiti Island, New Zealand. New Zealand Journal of Ecology, 23:241-254. Accessed January 7, 2021 from https://www.researchgate.net/publication/242074521.

Engeman, R. M., Pitt, W. C., Berentsen, A. R., and Eisemann, J. D. 2013. Assessing spatial variation and overall density of aerially broadcast toxic bait during a rat eradication on Palmyra Atoll. Environ Sci Pollut Res Int, 20:480-487. Accessed January 7, 2021 from https://www.ncbi.nlm.nih.gov/pubmed/22773308.

EU. 2016. Regulation (EU) No 528/2012 concerning the making available on the market and use of biocidal products, Evaluation of active substances Renewal of approval Assessment Report. European Union. Accessed January 7, 2021.

Fisher, P., Griffiths, R., Speedy, C., and Broome, K. 2010. Environmental Monitoring for Brodifacoum Residues after Aerial Application of Baits for Rodent Eradication. Proceedings of the Vertebrate Pest Conference, 24. Accessed December 31, 2020 from https://escholarship.org/uc/item/1zx8m5xg.

Fleet, R. R. 1972. Nesting Success Of The Red-Tailed Tropicbird On Kure Atoll. Oxford University Press, 89:651-659. Accessed December 28, 2020 from https://www.jstor.org/stable/4084263.

Flores, F., Kaserzon, S., Elisei, G., Ricardo, G., and Negri, A. P. 2020. Toxicity thresholds of three insecticides and two fungicides to larvae of the coral *Acropora tenuis*. PeerJ, 8:e9615. Accessed January 7, 2021 from https://www.ncbi.nlm.nih.gov/pubmed/33194337.

Gaiotto, J. V., Abrahão, C. R., Dias, R. A., and Bugoni, L. 2020. Diet of invasive cats, rats and tegu lizards reveals impact over threatened species in a tropical island. Perspectives in Ecology and Conservation, 18:294-303. Accessed December 30, 2020 from https://doi.org/10.1016/j.pecon.2020.09.005.

GBIRd. 2017. Genetic Biocontrol of Invasive Rodents. Island Conservation. Retrieved December 29, 2020 from https://www.geneticbiocontrol.org/.

Gilardi, J., and Rauzon, M. 2015 Wake Island Quarterly Bird Survey 3rd Quarter FY 2015. Accessed December 28, 2020.

GISD. 2015. Full Account for *Rattus exulans*. Accessed December 1, 2020 from http://www.iucngisd.org/gisd/species.php?sc=170.

Graham, N. A. J., Wilson, S. K., Carr, P., Hoey, A. S., Jennings, S., and MacNeil, M. A. 2018. Seabirds enhance coral reef productivity and functioning in the absence of invasive rats. Nature, 559:250-253. Accessed March 15, 2021 from https://www.ncbi.nlm.nih.gov/pubmed/29995864.

Griffiths, R., Wegmann, A., Hanson, C., Keitt, B., Howald, G., Brown, D., Tershy, B., Pitt, W., Moran, M., Rex, K., White, S., Flint, B., and Torr, N. 2014. The Wake Island Rodent Eradication: Part Success, Part Failure, but Wholly Instructive. USDA National Wildlife Research Center - Staff Publications. Accessed December 23, 2020 from https://digitalcommons.unl.edu/icwdm_usdanwrc/1774.

Gronwald, M., Genet, Q., and Touron, M. 2019. Predation on green sea turtle, *Chelonia mydas*, hatchlings by invasive rats. Pacific Conservation Biology. Accessed December 31, 2020 from https://doi.org/10.1071/PC18087.

Hanson, C., Rex, K., Kappes, P. J., and Siers, S. R. 2020. Feasibility of a Successful Rat Eradication on Wake Atoll Following Initial Partial Failure: Potential Causes, Remedial Actions, and Remaining Knowledge Gaps. Proceedings of the Vertebrate Pest Conference, 29:1-9. Accessed December 23, 2020 from https://escholarship.org/uc/item/8j99w6j5.

Harper, G. A., and Bunbury, N. 2015. Invasive rats on tropical islands: Their population biology and impacts on native species. Global Ecology and Conservation, 3:607-627. Accessed December 16, 2020 from https://doi.org/10.1016/j.gecco.2015.02.010.

Hartley, L., O' Connor, C., Waas, J., and Matthews, L. 1999. Colour Preferences in North Island Robins (*Petroica Australis*): Implications for Deterring Birds from Poisonous Baits. New Zealand Journal of Ecology 23:255-259. Accessed March 3, 2021.

Hartley, L., Waas, J., O'Connor, C., and Matthews, L. 2000. Colour preferences and coloured bait consumption by weka *Gallirallus australis*, an endemic New Zealand rail. Biological Conservation 93:255-263. Accessed March 3, 2021.

Howald, G., Donlan, C. J., Faulkner, K. R., Ortega, S., Gellerman, H., Croll, D. A., and Tershy, B. R. 2009. Eradication of black rats *Rattus rattus* from Anacapa Island. Oryx, 44:30-40. Accessed December 31, 2020 from https://doi.org/10.1017/S003060530999024X.

Howald, G., Donlan, C. J., Galván, J. P., Russell, J. C., Parkes, J., Samaniego, A., Wang, Y., Veitch, D., Genovesi, P., Pascal, M., Saunders, A., and Tershy, B. 2007. Invasive Rodent Eradication on Islands. Conservation Biology, 21:1258-1268. Accessed December 22, 2020.

- Howald, G. R. 2020. Reflections on 25 Years of Global Conservation on Islands as We Enter into the U.N. Decade of Restoration. Proceedings of the Vertebrate Pest Conference, 29. Accessed December 22, 2020 from https://escholarship.org/uc/item/4g1799j2.
- IUCN. 2020. Bristle-thighed Curlew (*Numenius tahitiensis*). Accessed January 26, 2021 from https://dx.doi.org/10.2305/IUCN.UK.20203.RLTS.T22693182A181357867.en.
- Jones, H. P., Tershy, B. R., Zavaleta, E. S., Croll, D. A., Keitt, B. S., Finkelstein, M. E., and Howald, G. R. 2008. Severity of the effects of invasive rats on seabirds: a global review. Conserv Biol, 22:16-26. Accessed March 11, 2021 from https://www.ncbi.nlm.nih.gov/pubmed/18254849.
- Jouventin, P., Bried, J., and Micol, T. 2003. Insular bird populations can be saved from rats: a long-term experimental study of white-chinned petrels *Procellaria aequinoctialis* on lle de la Possession (Crozet archipelago). Polar Biology, 26:371-378. Accessed December 16, 2020.
- Kappes, P. J., Bond, A. L., Russell, J. C., and Wanless, R. M. 2019. Diagnosing and responding to causes of failure to eradicate invasive rodents. Biological Invasions, 21:2247-2254. Accessed December 16, 2020.
- Kappes, P. J., Rex, K. R., McAuliffe, T. W., and Siers, S. R. 2020a. Relative Acceptance of Brodifacoum Pellets and Soft Bait Sachets by Polynesian Rats (Rattus exulans) using Commensal, Solid Waste Aggregation, and Natural Areas on Wake Atoll. USDA APHIS Wildlife Services National Wildlife Research Center, US Air Force. Accessed December 23, 2020.
- Kappes, P. J., Siers, S. R., Rex, K., and Hanson, C. 2020b. If at First You Don't Eradicate: Remediating Rat Eradication Failure on Wake Atoll. Proceedings of the Vertebrate Pest Conference, 29. Accessed December 22, 2020 from https://escholarship.org/uc/item/058066zx.
- Keitt, B., Griffiths, R., Boudjelas, S., Broome, K., Cranwell, S., Millett, J., Pitt, W., and Samaniego-Herrera, A. 2015. Best practice guidelines for rat eradication on tropical islands. Biological Conservation, 185:17-26. Accessed December 23, 2020.
- Kepler, C. B. 1967. Polynesian Rat Predation on Nesting Laysan Albatrosses and Other Pacific Seabirds. Oxford University Press, 84:426-430. Accessed December 28, 2020 from https://www.jstor.org/stable/4083097.
- Lyttle, T. W. 1991. Segregation Distorters. Annu. Rev. Genet. , 25:511-557. Accessed January 27, 2021 from www.annualreviews.org.
- Marples, N. M., Roper, T. J., and Harper, D. G. C. 1998. Responses of Wild Birds to Novel Prey: Evidence of Dietary Conservatism. Oikos, 83:61-165. Accessed March 3, 2021 from https://www.jstor.org/stable/3546557?seg=1&cid=pdfreference#references_tab_contents.
- Masuda, B. M., Fisher, P., and Beaven, B. 2015. Residue profiles of brodifacoum in coastal marine species following an island rodent eradication. Ecotoxicology and Environmental Safety, 113:1-8. Accessed January 7, 2021 from https://www.ncbi.nlm.nih.gov/pubmed/25437099.

Mauldin, R. E., Witmer, G. W., Shriner, S. A., Moulton, R. S., and Horak, K. E. 2020. Effects of brodifacoum and diphacinone exposure on four species of reptiles: tissue residue levels and survivorship. Pest Manag Sci, 76:1958-1966. Accessed March 2, 2021 from https://www.ncbi.nlm.nih.gov/pubmed/31858711.

Mazza, G., Tricarico, E., Genovesi, P., and Gherardi, F. 2013. Biological invaders are threats to human health: an overview. Ethology Ecology & Evolution, 26:112-129. Accessed December 29, 2020 from https://doi.org/10.1080/03949370.2013.863225.

MDA. 2015. Integrated Flight Tests at Wake Atoll Final Environmental Assessment. DoD, MDA. Accessed January 7, 2021.

Meier, G. G., and Varnham, K. 2004. Rat Eradication as Part of a Green Turtle (*Chelonia mydas*) Conservation Programme in Indonesia. Marine Turtle Newsletter, 106:11-12. Accessed January, 7 2021 from http://www.seaturtle.org/mtn/archives/mtn106/mtn106p11.shtml.

Miňo, H. R., Korytár, Ľ. I., Holotová, E., Ondrašovič, M., Pošiváková, T., Korim, P., and Takáč, L. 2019. Potential Health Risk to Humans Related to Accumulation of Brodifacoum and Bromadiolone in the Wheat Grown on Rodenticide Contaminated Soil. Folia Veterinaria, 63:18-26. Accessed January 27, 2021.

Musashino, K. 2012. Appendix A of Wake Atoll fish tissue sampling and analysis three years after an island wide rodenticide application.

Newton, K. M., McKown, M., Wolf, C., Gellerman, H., Coonan, T., Richards, D., Harvey, A. L., Holmes, N., Howald, G., Faulkner, K., Tershy, B. R., and Croll, D. A. 2016. Response of Native Species 10 Years After Rat Eradication on Anacapa Island, California. Journal of Fish and Wildlife Management, 7:72-85. Accessed December 16, 2020.

Niebuhr, C. N., Leinbach, I. L., McAuliffe, T. W., Foster, D. K., Siers, S. R., Berentsen, A. R., and Rex, K. 2020. Placebo Bait Uptake Trial to Test Feasibility of Polynesian Rat (Rattus exulans) Eradication on Wake Atoll. Proceedings of the Vertebrate Pest Conference, 29:1-6. Accessed December 23, 2020 from https://escholarship.org/uc/item/4675087d.

NMFS. 2020. Endangered and Threatened Species; Critical Habitat for the Threatened Indo-Pacific Corals. Federal Register.

NOAA. Find a Species. NOAA Fisheries. Accessed January 8, 2021 from https://www.fisheries.noaa.gov/find-species.

NOAA. Understanding Vessel Strikes. DOC, NOAA Fisheries. Retrieved January 8, 2021 from https://www.fisheries.noaa.gov/insight/understanding-vessel-strikes.

NOAA. 2018. Coral Reef Condition: A Status Report for the Pacific Remote Islands. U.S. Department of Commerce, National Oceanic and Atmospheric Administration, Coral Reef Conservation Program, University of Maryland Center for Environmental Science. Accessed December 30, 2020 from https://www.coris.noaa.gov/monitoring/status_report/docs/PRI_status_report_forweb.pdf.

- O'Connor, C. E., and Eason, C. T. 2000. Rodent baits and delivery systems for island protection. Science for Conservation, 150. Accessed March 15, 2021.
- Pain, D. J., Brook, M. D. L., and Jackson, A. 2000. Effects of Brodifacoum on the land crab of Ascension Island. Journal Of Wildlife Management, 64:380-387. Accessed January 7, 2021.
- Parkes, J. P. 1993. Feral goats: Designing solutions for a designer pest. New Zealand Journal of Ecology, 12:71-83. Accessed December 23, 2020 from https://www.researchgate.net/publication/279674880_Feral_goats_Designing_solutions_for_a_designer_pest.
- Pierce, R. J. 2002. Kiore (*Rattus exulans*) impact on breeding success of Pycroft's petrels and little shearwaters. New Zealand Department of Conservation. Accessed December 29, 2020.
- Pierce, R. J., and Blanvillain, C. 2004. Current status of the endangered Tuamotu Sandpiper or Titi *Prosobonia cancellata* and recommended actions for its recovery. Wader Study Group Bull, 105:93-100. Accessed December 28, 2020.
- PII. 2020. Pacific Invasives Initiative. Retrieved December 29, 2020 from http://pacificinvasivesinitiative.org/.
- Pitt, W. C., Berentsen, A. R., Shiels, A. B., Volker, S. F., Eisemann, J. D., Wegmann, A. S., and Howald, G. R. 2015. Non-target species mortality and the measurement of brodifacoum rodenticide residues after a rat (Rattus rattus) eradication on Palmyra Atoll, tropical Pacific. Biological Conservation, 185:36-46. Accessed January 8, 2021 from http://dx.doi.org/10.1016/j.biocon.2015.01.008.
- Riegerix, R. C., Tanner, M., Gale, R., and Tillitt, D. E. 2020. Acute toxicity and clotting times of anticoagulant rodenticides to red-toothed (*Odonus niger*) and black (*Melichthys niger*) triggerfish, fathead minnow (*Pimephales promelas*), and largemouth bass (*Micropterus salmoides*). Aquatic Toxicology, 221:105429. Accessed January 7, 2021 from https://www.ncbi.nlm.nih.gov/pubmed/32035410.
- Rueda, D., Campbell, K. J., Fisher, P., Cunninghame, F., and Ponder, J. B. 2016. Biologically significant residual persistence of brodifacoum in reptiles following invasive rodent eradication, Galapagos Islands, Ecuador. Conservation Evidence, 13:38. Accessed January 7, 2021.
- Rueda, D., Carrion, V., Castaño, P. A., Cunninghame, F., Fisher, P., Hagen, E., Ponder, J. B., Riekena, C. A., Sevilla, C., Shield, H., Will, D., and Campbell, K. J. 2019. Preventing extinctions: planning and undertaking invasive rodent eradication from Pinzon Island, Galapagos. Island invasives: scaling up to meet the challenge, 62:51-56. Accessed March 16, 2021.
- Samaniego-Herrera, A., Russell, J. C., Choquenot, D., Aguirre-Muñoz, A., and Clout, M. N. 2014. Invasive Rodents on Tropical Islands: Eradication Recommendations from Mexico. Proceedings of the Vertebrate Pest Conference, 26:43-50. Accessed January 11, 2021 from https://escholarship.org/uc/item/6qf7x3jc.
- Samaniego, A., Cranwell, S., Kappes, P., Broome, K., Griffiths, R., Harper, G., McClelland, P., Palmer, R., Rocamora, G., Springer, K., Will, D., and Siers, S. 2020a. Lessons Learned from Failed Island Rodent

- Eradications Redone Successfully: Implications for the Second Rat Eradication Attempt on Wake Atoll. USDA, APHIS, WS, NWRC. Accessed December 29, 2020.
- Samaniego, A., Griffiths, R., Gronwald, M., Holmes, N. D., Oppel, S., Stevenson, B. C., and Russell, J. C. 2020b. Risks posed by rat reproduction and diet to eradications on tropical islands. Biological Invasions, 22:1365-1378. Accessed January 11, 2021 from https://link.springer.com/article/10.1007/s10530-019-02188-2.
- Schreiber, E. A., Hensley, D. A., and W., S. R. 1976. The Diets of *Sula dactylatra*, *Sula sula*, and *Fregata Minor* on Christmas Island, Pacific Ocean. Pacific Science, 30:241-248. Accessed January 27, 2021 from https://www.researchgate.net/publication/339612876.
- Shiels, A. B., Flores, C. A., Khamsing, A., Krushelnycky, P. D., Mosher, S. M., and Drake, D. R. 2013. Dietary niche differentiation among three species of invasive rodents (*Rattus rattus, R. exulans, Mus musculus*). Biological Invasions, 15:1037-1048. Accessed Janaury 7, 2021.
- Shiels, A. B., Pitt, W. C., McAuliffe, T., Foster, D. K., and Sugihara, R. 2015. Wake Island: Efficacy of rodenticide baits for control of rats (*Rattus exulans*), and Pacific seabird and shorebird surveys. USDA, APHIS, WS, NWRC. Accessed December 29, 2020.
- Shiels, A. B., Pitt, W. C., Sugihara, R. T., and Witmer, G. W. 2014. Biology and Impacts of Pacific Island Invasive Species. 11. *Rattus rattus*, the Black Rat (Rodentia: Muridae). Pacific Science, 68:145-184. Accessed December 16, 2020 from https://doi.org/10.2984/68.2.1.
- Siers, S. R., Berentsen, A. R., McAuliffe, T. W., Foster, D. K., and Rex, K. 2018. Rodenticide application strategies for intertidal rat habitats. Wildlife Research, 45. Accessed December 23, 2020 from https://doi.org/10.1071/WR17131.
- Siers, S. R., McAuliffe, T. W., Foster, D. K., Berentsen, A. R., and Rex, K. 2017. Wake Atoll Pemphis Habitat Rodenticide Application Strategy. Final Report QA-2590. USDA, APHIS, WS, NWRC. Accessed December 28, 2020.
- Siers, S. R., Rickena, C., Payne, C. G., Sugihara, R. T., and Holwald, G. 2017 Final Report Part 1: Comparing efficacy and acceptance of diphacinone formulations for control and eradication of Polynesian rats (*Rattus exulans*) and mice (*Mus musculus*) in conservation areas. National Wildlife Research Center. Accessed March 15, 2021.
- Siers, S. R., Shiels, A., Volker, S., and Rex, K. 2020a. Brodifacoum residues in fish three years after an island-wide rat eradication attempt in the tropical Pacific. Management of Biological Invasions, 11:105-121. Accessed December 30, 2020 from https://digitalcommons.unl.edu/icwdm_usdanwrc/2313.
- Siers, S. R., Sugihara, R. T., Leinbach, I. L., Pyzyna, B. R., and Witmer, G. W. 2020b. Laboratory Evaluation of the Effectiveness of the Fertility Control Bait ContraPest® on Wild-Captured Black Rats (*Rattus rattus*). Proceedings of the Vertebrate Pest Conference, 29. Accessed December 22, 2020 from https://escholarship.org/uc/item/81d987p5.

Spurr, E. B., and Drew, K. W. 1999. Invertebrates feeding on baits used for vertebrate pest control in New Zealand. New Zealand Journal of Ecology 23:167-173. Accessed March 16, 2021.

St Clair, J. J. H. 2011. The impacts of invasive rodents on island invertebrates. Biological Conservation, 144:68-81. Accessed December 31, 2020 from https://doi.org/10.1016/j.biocon.2010.10.006.

Sztukowski, L. A., and Kesler, C. D. 2012. Bait Consumption by Sooty Terns: implications for island eradication programmes Bird Conservation International 1-9. Accessed January 7, 2021.

Thibault, J.-C. 1995. Effect of predation by the black rat Rattus rattus on the breeding success of Cory's shearwater Calonectris diomedea in Corsica. Marine Ornithology, 23:1-10. Accessed March 2, 2021.

Towns, D. R. 1991. Response of lizard assemblages in the Mercury Islands, New Zealand, to removal of an introduced rodent: the kiore (*Rattus exulans*). Journal of the Royal Society of New Zealand, 21:119-136. Accessed December 31, 2020 from https://doi.org/10.1080/03036758.1991.10431400.

USAF. 2009. Final Environmental Assessment Addressing the Systematic Eradication of Rodents from Wake Atoll. U.S. Air Force, Air Force Center for Engineering and the Environment, Headquarters Pacific Air Forces, Hickam Air Force Base, 15th Airlift Wing. Accessed December 16, 2020.

USAF. 2015a. ^aSpill Prevention Control and Countermeasure Plan. U.S. Department of Defense, U.S. Air Force Pacific Regional Support Center, Wake Island Airfield. Accessed March 15, 2021.

USAF. 2015b. Biological Control, Survey and Management Plan Wake Island Air Field. U.S. Air Force. Accessed December 31, 2020.

USAF. 2017. Integrated Natural Resources Management Plan. U.S. Fish and Wildlife Service, National Oceanic and Atmospheric Administration, Hawai`i Department of Land and Natural Resources. Accessed December 16, 2020.

USAF. 2019. AFMAN32-1053. Department of the Air Force. Accessed March 15, 2021 from www.e-publishing.af.mil.

USAF. 2020a. Air Force Manual 32-7003. Department of the Air Force.

USAF. 2020b. Wake Island Airfield Integrated Cultural Resources Management Plan. U.S. Air Force. Accessed December 31, 2020.

USDA-APHIS. 2019. The Use of Aircraft in Wildlife Damage Management. USDA, APHIS, WS. Accessed January 27, 2021.

USDA-APHIS. 2020. Human Health and Ecological Risk Assessment for the Use of Wildlife Damage Management Methods. USDA, APHIS, WS. Accessed January 11, 2021.

USDA. 1993. Report of eat eradication operations conducted under exemption to use weatherblok containing bromethalin in a field situation on Rose Atoll. U.S. Department of Agriculture, Animal and Plant Health Inspection Service, U.S. Environmental Angency. Accessed March 16, 2021.

USEPA. 1991. Data Evaluation Record: Acute toxicity test for freshwater invertebrates. USEPA Office of Pesticide Programs. Accessed January 7, 2021.

USEPA. 1995. Emergency Exemptions. 60 Fed. Reg. 20492 (April 26, 1995). Accessed March 15, 2021.

USEPA. 2004. Potential Risks of Nine Rodenticides to Birds and Nontarget Mammals: a Comparative Approach. Office of Pesticides Programs. Accessed March 15, 2021.

USEPA. 2016. Problem Formulation for the Environmental Fate, Ecological Risk, and Drinking Water Assessments to be Conducted in Support of the Registration Review for Bromethalin (PC Code 112802). United States Environmental Protection Agency, Office of Chemical Safety and Pollution Prevention. Accessed January 27, 2021.

USEPA. 2020a. Bromethalin: Draft Human Health Risk Assessment for Registration Review. United States Environmental Protection Agency, Office of Chemical Safety and Pollution Prevention. Accessed December 31, 2020.

USEPA. 2020b. Chlorophacinone, Diphacinone and its Sodium Salt, Brodifacoum, Bromadiolone, Difenacoum, Difethialone; Draft Human Health Risk Assessment for Registration Review of Anticoagulant Rodenticides. United States Environmental Protection Agency, Office of Chemical Safety and Pollution Prevention. Accessed DEcember 23, 2020.

USEPA. 2020c. Draft Ecological Risk Assessment for the Registration Review of Bromethalin. United States Environmental Protection Agency, Office of Chemical Safety and Pollution Prevention. Accessed December 30, 2020.

USEPA. 2020d. Seven Anticoagulant Rodenticides: Draft Ecological Risk Assessment for Registration Review. United States Environmental Protection Agency, Office of Chemical Safety and Pollution Prevention. Accessed December 23, 2020.

USEPA. 2020e. Zinc Phosphide Ecological Risk Assessment USEPA, OCSPP. Accessed January 11, 2021.

USEPA. 2020f. Zinc Phosphide Human Health Risk Assessment. USEPA, OCSPP. Accessed January 11, 2021.

USFWS. 2005. Seabird Conservation Plan, Pacific Region. U.S. Fish and Wildlife Service, Migratory Birds and Habitat Programs.

USFWS. 2011. Palmyra Atoll National Wildlife Refuge Rat Eradication Project Final Environmental Impact Statement. U.S. Department of the Interior, U.S. Fish and Wildlife Service. Accessed January 8, 2021.

USFWS. 2018. Wake Harbor Marine Biological Survey Final Planning Aid Report. U.S. Department of the Interior, U.S. Fish & Wildlife Service. Accessed January 7, 2021.

USFWS. 2019. Midway Seabird Protection Project Final Environmental Assessment. United States Department of the Interior, U.S. Fish and Wildlife Service. Accessed November 24, 2020 from https://www.fws.gov/uploadedFiles/Region_1/NWRS/Zone_1/Midway_Atoll/Sections/What_We_Do/Resoucee_Management/Final_Midway_Seabird_EA_Jan_2019.pdf.

USFWS. 2021. Regulations Governing Take of Migratory Birds. Federal Registrar. Accessed January 8, 2021.

USFWS, and NMFS. 1999. Table E-8. Fish Species Found on Wake Atoll. Retrieved February 18, 2021 from

https://www.fws.gov/uploadedFiles/Region_1/NWRS/Zone_1/Pacific_Reefs_Complex/Wake_Atoll/Docume_nts/Fish%20of%20Wake%20Atoll.pdf.

van Dam, J., Negri, A. P., Uthicke, S., and Mueller, J. 2011. Chemical Pollution on Coral Reefs: Exposure and Ecological Effects. Pages 187-211 Ecological Impacts of Toxic Chemicals (Open Access).

VanderWerf, E. A., Wood, K. R., Swenson, C., LeGrande, M., Eijzenga, H., and Walker, R. L. 2007. Avifauna of Lehua Islet, Hawai'i: Conservation Value and Management Needs. Pacific Science, 61:39-52. Accessed December 29, 2020 from https://doi.org/10.1353/psc.2007.0012.

Vyas, N. B. 1999. Factors influencing estimation of pesticide-related wildlife mortality. Toxicology and Industrial Health, 15:187–192. Accessed March 2, 2021 from http://www.stockton-press.co.uk.

Wegmann, A., Howald, G., Kropidlowski, S., Holmes, N., and Shiels, A. B. 2019. No detection of brodifacoum residues in the marine and terrestrial food web three years after rat eradication at Palmyra Atoll, Central Pacific. USDA, APHIS, WS, National Wildlife Research Center - Staff Publications. Accessed December 31, 2020 from https://digitalcommons.unl.edu/icwdm_usdanwrc/2272.

Weir, S., Yu, S., Knox, A., Talent, L., Monks, J., and Salice, C. 2016. Acute toxicity and risk to lizards of rodenticides and herbicides commonly used in New Zealand. New Zealand Journal of Ecology, 40:342-350. Accessed January 7, 2021.

Weser, C., and Ross, J. G. 2013. The effect of colour on bait consumption of kea (*Nestor notabilis*): implications for deterring birds from toxic baits. New Zealand Journal of Zoology, 40:137-144. Accessed March 3, 2021 from https://doi.org/10.1080/03014223.2012.710639.

WHO. 1995. Brodifacoum Health and Safety Guide. World Health Organization for the International Programme on Chemical Safety. Accessed January 7, 2021.

Wirtz, W. O. 1972. Population ecology of the Polynesian rat, Rattus exulans, on Kure Atoll, Hawaii. Pacific Science, 26:433-464. Accessed December 29, 2020.

Witmer, G. W., Pierce, J., and Pitt, W. C. 2011. Eradication of invasive rodents on islands of the United States. USDA National Wildlife Research Center - Staff Publications, 1383. Accessed March 15, 2021 from https://digitalcommons.unl.edu/icwdm_usdanwrc/1383.

Witmer, G. W., Raymond-Whish, S., Moulton, R. S., Pyzyna, B. R., Calloway, E. M., Dyer, C. A., Mayer, L. P., and Hoyer, P. B. 2017. Compromised Fertility in Free Feeding of Wild-Caught Norway Rats (*Rattus Norvegicus*) with a Liquid Bait Containing 4-Vinylcyclohexene Diepoxide and Triptolide. Journal of Zoo and Wildlife Medicine, 48:80-90. Accessed December 16, 2020 from https://www.ncbi.nlm.nih.gov/pubmed/28363061.

Wolf, C. A., Young, H. S., Zilliacus, K. M., Wegmann, A. S., McKown, M., Holmes, N. D., Tershy, B. R., Dirzo, R., Kropidlowski, S., and Croll, D. A. 2018. Invasive rat eradication strongly impacts plant recruitment on a tropical atoll. PLoS One, 13:1-17. Accessed January 11, 2021 from https://www.ncbi.nlm.nih.gov/pubmed/30016347.

Woodward, P. W. 1972. The natural history of Kure Atoll, Northwestern Hawaiian Islands. Atoll Research Bulletin, 164:1-317. Accessed December 29, 2020 from https://doi.org/10.5479/si.00775630.164.1.

WPRFMC. 2009. Fishery Ecosystem Plan for the Pacific Remote Island Areas. WPRFMC. Accessed January 8, 2021.

Wragg, G. M., and Weisler, M. I. 1994. Extinctions and new records of birds from Henderson Island, Pitcairn Group, South Pacific Ocean. Notornis, 41:61-70. Accessed December 29, 2020 from https://www.scopus.com/inward/record.uri?eid=2-s2.0-0028560987&partnerID=40&md5=9f4c61fecc8e1adc2162db6fbe4619f8.

Appendix B. List of Preparers and Reviewers

Jim E. Warren, B.S. Forest Ecology and M.S. Entomology –University of Missouri; Ph.D. Environmental Toxicology –Clemson University. 25 years of experience in pesticide risk assessment and environmental regulatory compliance.

Emily Ruell, B.S. Zoology and Biological Aspects of Conservation –University of Wisconsin -Madison; M.S. Ecology –Colorado State University (CSU); M.A. Political Science –CSU. 13 years of experience in biology and environmental policy research, and pesticide regulatory compliance.

Thomas C. Hall, B.S. Biology (Natural History) and B.A. Psychology –Fort Lewis College; M.S. Wildlife Ecology –Oklahoma State University. 35 years of experience in operational wildlife damage management and the National Environmental Policy Act.

John Eisemann, B.S. Wildlife Biology, M.S. Environmental Studies with an emphasis on wildlife toxicology. 29 years of experience in pesticide risk assessment and environmental regulatory compliance.

Appendix C. List of Terrestrial Wildlife at Wake Atoll

Species	Scientific Name	St	Species	Scientific Name	St
Pacific (Polynesian) Rat	Rattus exulans	Mam	mals Asian House Rat	Rattus tanezumi	?
Facilic (Fulyilesiali) Kat	Rallus Exularis	Bir	rds	Natius iariezuriii	11
	nmon Species			nmon Species	
Pacific Golden-Plover	Pluvialis fulva	R	Cackling Goose	Branta hutchinsii	W
Bristle-thighed Curlew	Numenius tahitiensis	R	Northern Shoveler	Spatula clypeata	V
Ruddy Turnstone Sharp-tailed Sandpiper	Arenaria interpres Calidris acuminata	R R	Eurasian Wigeon Northern Pintail	Anas penelope Anas acuta	V
Wandering Tattler	Tringa incana	R	Domestic Chicken	Gallus gallus	I?
Gray-tailed Tattler	Tringa brevipes	R	Rock Dove	Columba livia	1?
Brown Noddy	Anous stolidus	R	Lesser Sand Plover	Charadrius mongolus	V
Black Noddy	Anous minutus	R	Eurasian Whimbrel	Numenius phaeopus	V
White Tern	Gygis alba	R	Sanderling	Calidris alba	V
Gray -backed (Spectacled)	Onychoprion lunatus	R	Leach's Storm Petrel	Oceanodroma leucorhoa	V
Sooty Tern	Onychoprion fuscatus	R	Kermadec Petrel	Pterodroma neglecta	V
Red-tailed Tropicbird White-tailed Tropicbird	Phaethon rubricauda Phaethon lepturus	R R	Mottled Petrel Black-winged Petrel	Pterodroma inexpectata Pterodroma nigripennis	V
Laysan Albatross	Phoebastria immutabilis	R	Bonin Petrel	Pterodroma hypoleuca	V
Black-footed Albatross	Phoebastria nigripes	R	Buller's Shearwater	Ardenna bulleri	V
Wedge-tailed Shearwater	Ardenna pacifica	R	Flesh-footed Shearwater	Ardenna carneipes	V
Great Frigatebird	Fregata minor	R	Christmas Shearwater	Puffinus nativitatis	R
Masked Booby	Sula dactylatra	R	Townsend's Shearwater	Puffinus auricularis	V
Red-footed Booby	Sula sula	R	Bulwer's Petrel	Bulweria bulwerii	V
Brown Booby	Sula leucogaster	R	Lesser Frigatebird	Fregata ariel	V
Howeiian Mank Soal (T/F)			Mammals and Birds	Callinaga gallinaga	Ι Λ
Hawaiian Monk Seal (T/E) Garganey	Monachus schauinslandi Spatula guerguedula	A	Common Snipe Common Sandpiper	Gallinago gallinago Actitis hypoleucus	A
Mallard	Anas platyrhynchos	A	Greater Yellowlegs	Tringa melaoleuca	A
Green-winged (Eurasian)Teal	Anas crecca	A	Laughing Gull	Leucophaeus atricilla	A
Tufted Duck	Aythya fuliqula	A	Glaucous-winged Gull	Larus glaucescens	A
Pacific Long-tailed Cuckoo	Urodynamis taitensis	Α	Herald Petrel	Pterodroma heraldica	А
Common Goldeneye	Bucephala clangula		Sooty Shearwater	Ardenna grisea	Α
Ruff	Calidris pugnax	ļ.,	Intermediate Egret	Egretta intermedia	A
Red-necked Stint	Calidris ruficolilis	A	Pacific Reef Heron	Egretta sacra	A
Dunlin Pectoral Sandpiper	Calidris alpina Calidris melanotos	A	Eastern Cattle Egret Black Kite	Bubulcus coromandus Milvus migrans	A
Long-billed Dowitcher	Limnodromus scolopaceus	A	Sea Eagle sp.	Haliaeetus sp.	A
Short-billed Dowitcher	Limnodromus griseus	A	Short-eared Owl	Asio flammeus	A
		xtinct Bi	rd Species		_
			Wake Island Rail*	Gallirallus wakensis	Х
			tiles		
Green Sea Turtle (T/E)	Chelonia mydas	R	Common House Gecko	Hemidactylus frenatus	
Hawksbill Sea Turtle (T/E)	Eretmochelys imbricata	A	Mourning Gecko	Lepidodactylus lugubris	R
Leatherback Sea Turtle (T/E) Loggerhead Sea Turtle (T/E)	Dermochelys coriacea Caretta caretta	A	Stump-toed Gecko Azure-tailed Skink	Gehyra mutilata Emoia cyanura (impar)	l? R
Olive Ridley Sea Turtle (T/E)	Lepidochelys olivacea	A	Snake-eyed Skink	Cryptoblepharus poecilopleurus	
				. , propropriates poculiopical as	
Onvertidady Sou Turne (172)					, , ,,
Strawberry Hermit Crab			arameters Unknown) Flat Rock Crab	Percnon planissimum	R
Strawberry Hermit Crab Dwarf Zebra Hermit Crab	Crabs (Popu Coenobita perlata Calcinus laevimanus	R R	arameters Unknown) Flat Rock Crab Stone Crab	Percnon planissimum Leptodius exaratus	R R
Strawberry Hermit Crab Dwarf Zebra Hermit Crab Elegant Hermit Crab	Crabs (Popu Coenobita perlata Calcinus laevimanus Calcinus elegans	R R R R	arameters Unknown) Flat Rock Crab Stone Crab Hawaiian Crab	Percnon planissimum Leptodius exaratus Leptodius sanguineus	R R R
Strawberry Hermit Crab Dwarf Zebra Hermit Crab Elegant Hermit Crab Yellow-tip Hermit Crab	Crabs (Popu Coenobita perlata Calcinus laevimanus Calcinus elegans Clibanarius virescens	R R R R R	arameters Unknown) Flat Rock Crab Stone Crab Hawaiian Crab Marine Crab	Percnon planissimum Leptodius exaratus Leptodius sanguineus Lydia annulipes	R R R
Strawberry Hermit Crab Dwarf Zebra Hermit Crab Elegant Hermit Crab Yellow-tip Hermit Crab Horned Ghost Crab	Crabs (Popu Coenobita perlata Calcinus laevimanus Calcinus elegans Clibanarius virescens Ocypode ceratophtala	R R R R R R	arameters Unknown) Flat Rock Crab Stone Crab Hawaiian Crab Marine Crab Aerolated Xanthid Crab	Percnon planissimum Leptodius exaratus Leptodius sanguineus Lydia annulipes Pilodius aerolatus	R R R R
Strawberry Hermit Crab Dwarf Zebra Hermit Crab Elegant Hermit Crab Yellow-tip Hermit Crab Horned Ghost Crab Red-eyed Cab	Crabs (Popu Coenobita perlata Calcinus laevimanus Calcinus elegans Clibanarius virescens Ocypode ceratophtala Eriphia sebana	R R R R R R R	arameters Unknown) Flat Rock Crab Stone Crab Hawaiian Crab Marine Crab Aerolated Xanthid Crab Pilumid Hairy Crab	Percnon planissimum Leptodius exaratus Leptodius sanguineus Lydia annulipes Pilodius aerolatus Pilumnus longicornis	R R R R R R
Strawberry Hermit Crab Dwarf Zebra Hermit Crab Elegant Hermit Crab Yellow-tip Hermit Crab Horned Ghost Crab Red-eyed Cab Fiddler Crabs	Crabs (Popu Coenobita perlata Calcinus laevimanus Calcinus elegans Clibanarius virescens Ocypode ceratophtala Eriphia sebana Uca sp.	R R R R R R R R	arameters Unknown) Flat Rock Crab Stone Crab Hawaiian Crab Marine Crab Aerolated Xanthid Crab Pilumid Hairy Crab Pseudozid Crab	Percnon planissimum Leptodius exaratus Leptodius sanguineus Lydia annulipes Pilodius aerolatus Pilumnus longicornis Pseudozius caystrus	R R R R R R
Strawberry Hermit Crab Dwarf Zebra Hermit Crab Elegant Hermit Crab Yellow-tip Hermit Crab Horned Ghost Crab Red-eyed Cab	Crabs (Popu Coenobita perlata Calcinus laevimanus Calcinus elegans Clibanarius virescens Ocypode ceratophtala Eriphia sebana Uca sp. Grapsus tenuicrustatus	R R R R R R R R R	arameters Unknown) Flat Rock Crab Stone Crab Hawaiian Crab Marine Crab Aerolated Xanthid Crab Pilumid Hairy Crab Pseudozid Crab Sponge Crab	Percnon planissimum Leptodius exaratus Leptodius sanguineus Lydia annulipes Pilodius aerolatus Pilumnus longicornis Pseudozius caystrus Dromia personata	R R R R R R
Strawberry Hermit Crab Dwarf Zebra Hermit Crab Elegant Hermit Crab Yellow-tip Hermit Crab Horned Ghost Crab Red-eyed Cab Fiddler Crabs	Crabs (Popu Coenobita perlata Calcinus laevimanus Calcinus elegans Clibanarius virescens Ocypode ceratophtala Eriphia sebana Uca sp. Grapsus tenuicrustatus	R R R R R R R R R	arameters Unknown) Flat Rock Crab Stone Crab Hawaiian Crab Marine Crab Aerolated Xanthid Crab Pilumid Hairy Crab Pseudozid Crab	Percnon planissimum Leptodius exaratus Leptodius sanguineus Lydia annulipes Pilodius aerolatus Pilumnus longicornis Pseudozius caystrus Dromia personata	R R R R R R R
Strawberry Hermit Crab Dwarf Zebra Hermit Crab Elegant Hermit Crab Yellow-tip Hermit Crab Horned Ghost Crab Red-eyed Cab Fiddler Crabs Thin-shelled Rock Crab Scorpions Jumping Spiders	Crabs (Popular Coenobita perlata Calcinus laevimanus Calcinus elegans Clibanarius virescens Ocypode ceratophtala Eriphia sebana Uca sp. Grapsus tenuicrustatus Other Invertebrates (Population Scorpionidae sp. Salticidae sp.	Ilation P R R R R R R R R R R R R R R R R R R R	arameters Unknown) Flat Rock Crab Stone Crab Hawaiian Crab Marine Crab Aerolated Xanthid Crab Pilumid Hairy Crab Pseudozid Crab Sponge Crab ters Unknown – many likely introd Wake Weevil*	Percnon planissimum Leptodius exaratus Leptodius sanguineus Lydia annulipes Pilodius aerolatus Pilumnus longicornis Pseudozius caystrus Dromia personata luced) Rhyncogonus fallax Argasidae sp.	R R R R R R R R R R R R R
Strawberry Hermit Crab Dwarf Zebra Hermit Crab Elegant Hermit Crab Yellow-tip Hermit Crab Homed Ghost Crab Red-eyed Cab Fiddler Crabs Thin-shelled Rock Crab Scorpions Jumping Spiders Larder Beetles	Crabs (Popular Coenobita perlata Calcinus laevimanus Calcinus elegans Cilibanarius virescens Ocypode ceratophtala Eriphia sebana Uca sp. Grapsus tenuicrustatus Other Invertebrates (Population Scorpionidae sp. Salticidae sp. Dermestidae sp.	Ilation P R R R R R R R R R R R R R R R R R R R	arameters Unknown) Flat Rock Crab Stone Crab Hawaiian Crab Marine Crab Aerolated Xanthid Crab Pilumid Hairy Crab Pseudozid Crab Sponge Crab ters Unknown – many likely introd Wake Weevil* Soft Ticks Tiger and Lichen Moths	Percnon planissimum Leptodius exaratus Leptodius sanguineus Lydia annulipes Pilodius aerolatus Pilumnus longicornis Pseudozius caystrus Dromia personata luced) Rhyncogonus fallax Argasidae sp. Arctiidae sp.	R R R R R R R R R R R R R R R R R R R
Strawberry Hermit Crab Dwarf Zebra Hermit Crab Elegant Hermit Crab Yellow-tip Hermit Crab Horned Ghost Crab Red-eyed Cab Fiddler Crabs Thin-shelled Rock Crab Scorpions Jumping Spiders Larder Beetles Rove Beetles	Crabs (Popular Coenobita perlata Calcinus laevimanus Calcinus elegans Cilibanarius virescens Ocypode ceratophtala Eriphia sebana Uca sp. Grapsus tenuicrustatus Other Invertebrates (Population Scorpionidae sp. Salticidae sp. Dermestidae sp. Staphylinidae sp.	Ilation P R R R R R R R R R R R R R R R R R R R	arameters Unknown) Flat Rock Crab Stone Crab Hawaiian Crab Marine Crab Aerolated Xanthid Crab Pilumid Hairy Crab Pseudozid Crab Sponge Crab ters Unknown – many likely introd Wake Weevil* Soft Ticks Leaf Miners	Percnon planissimum Leptodius exaratus Leptodius sanguineus Lydia annulipes Pilodius aerolatus Pilumnus longicornis Pseudozius caystrus Dromia personata luced) Rhyncogonus fallax Arqasidae sp. Arctiidae sp. Gracillariidae sp.	R R R R R R R R R R
Strawberry Hermit Crab Dwarf Zebra Hermit Crab Elegant Hermit Crab Yellow-tip Hermit Crab Horned Ghost Crab Red-eyed Cab Fiddler Crabs Thin-shelled Rock Crab Scorpions Jumping Spiders Larder Beetles Rove Beetles Click Beetles	Crabs (Populario Coenobita perlata Calcinus laevimanus Calcinus elegans Clibanarius virescens Ocypode ceratophtala Eriphia sebana Uca sp. Grapsus tenuicrustatus Other Invertebrates (Population Scorpionidae sp. Salticidae sp. Staphylinidae sp. Elatridae sp. Elatridae sp.	Ilation P R R R R R R R R R R R R R R R R R R R	arameters Unknown) Flat Rock Crab Stone Crab Hawaiian Crab Marine Crab Aerolated Xanthid Crab Pilumid Hairy Crab Pseudozid Crab Sponge Crab ters Unknown – many likely introd Wake Weevil* Soft Ticks Tiger and Lichen Moths Leaf Miners Wake Plant Bug* (no common	Percnon planissimum Leptodius exaratus Leptodius sanguineus Lydia annulipes Pilodius aerolatus Pilumnus longicornis Pseudozius caystrus Dromia personata luced) Rhyncoqonus fallax Arqasidae sp. Arctiidae sp. Gracillariidae sp. Campylomma wakeana	R R R R R R R R R R R R R R R R R R R
Strawberry Hermit Crab Dwarf Zebra Hermit Crab Elegant Hermit Crab Yellow-tip Hermit Crab Horned Ghost Crab Red-eyed Cab Fiddler Crabs Thin-shelled Rock Crab Scorpions Jumping Spiders Larder Beetles Rove Beetles	Crabs (Popular Coenobita perlata Calcinus laevimanus Calcinus elegans Cilibanarius virescens Ocypode ceratophtala Eriphia sebana Uca sp. Grapsus tenuicrustatus Other Invertebrates (Population Scorpionidae sp. Salticidae sp. Dermestidae sp. Staphylinidae sp.	Ilation P R R R R R R R R R R R R R R R R R R R	arameters Unknown) Flat Rock Crab Stone Crab Hawaiian Crab Marine Crab Aerolated Xanthid Crab Pilumid Hairy Crab Sponge Crab Sters Unknown – many likely introd Wake Weevil* Soft Ticks Tiger and Lichen Moths Leaf Miners Wake Plant Bug* (no common Tropical House Cricket Fire Ant	Percnon planissimum Leptodius exaratus Leptodius exaratus Leptodius sanguineus Lydia annulipes Pilodius aerolatus Pilumnus longicornis Pseudozius caystrus Dromia personata luced) Rhyncoqonus fallax Arqasidae sp. Arctiidae sp. Gracillariidae sp. Campylomma wakeana Gryllodes sigillatus Solenopsis germinate	R R R R R R R R R R R R R R R R R R R
Strawberry Hermit Crab Dwarf Zebra Hermit Crab Elegant Hermit Crab Yellow-tip Hermit Crab Horned Ghost Crab Red-eyed Cab Fiddler Crabs Thin-shelled Rock Crab Scorpions Jumping Spiders Larder Beetles Rove Beetles Click Beetles Springtails Biting Middes Fruit Flies	Crabs (Popular Coenobita perlata Calcinus laevimanus Calcinus elegans Clibanarius virescens Ocypode ceratophtala Eriphia sebana Uca sp. Grapsus tenuicrustatus Other Invertebrates (Population Scorpionidae sp. Salticidae sp. Dermestidae sp. Staphylinidae sp. Elatridae sp. Ceratopoqonidae sp. Cratopoqonidae sp. Drosophillidae sp.	R R R R R R R R R R R R R R R R R R R	arameters Unknown) Flat Rock Crab Stone Crab Hawaiian Crab Aerolated Xanthid Crab Pilumid Hairy Crab Pseudozid Crab Sponge Crab ters Unknown – many likely introd Wake Weevil* Soft Ticks Tiger and Lichen Moths Leaf Miners Wake Plant Bug* (no common Tropical House Cricket Fire Ant Big-headed Ant	Percnon planissimum Leptodius exaratus Leptodius exaratus Leptodius sanguineus Lydia annulipes Pilodius aerolatus Pilumnus longicornis Pseudozius caystrus Dromia personata luced) Rhyncogonus fallax Argasidae sp. Arctiidae sp. Gracillariidae sp. Campylomma wakeana Gryllodes sigillatus Solenopsis germinate Pheidole megacephala	R R R R R R R R R R R R R R R R R R R
Strawberry Hermit Crab Dwarf Zebra Hermit Crab Elegant Hermit Crab Yellow-tip Hermit Crab Horned Ghost Crab Red-eyed Cab Fiddler Crabs Thin-shelled Rock Crab Scorpions Jumping Spiders Larder Beetles Rove Beetles Click Beetles Springtalis Biting Midges	Crabs (Popular Coenobita perlata Calcinus laevimanus Calcinus elegans Clibanarius virescens Ocypode ceratophtala Eriphia sebana Uca sp. Grapsus tenuicrustatus Other Invertebrates (Population Scorpionidae sp. Salticidae sp. Dermestidae sp. Staphylinidae sp. Elatridae sp. Collembola sp. Ceratopogonidae sp.	Ilation P R R R R R R R R R R R R R R R R R R R	arameters Unknown) Flat Rock Crab Stone Crab Hawaiian Crab Marine Crab Aerolated Xanthid Crab Pilumid Hairy Crab Sponge Crab Sters Unknown – many likely introd Wake Weevil* Soft Ticks Tiger and Lichen Moths Leaf Miners Wake Plant Bug* (no common Tropical House Cricket Fire Ant	Percnon planissimum Leptodius exaratus Leptodius exaratus Leptodius sanguineus Lydia annulipes Pilodius aerolatus Pilumnus longicornis Pseudozius caystrus Dromia personata luced) Rhyncoqonus fallax Arqasidae sp. Arctiidae sp. Gracillariidae sp. Campylomma wakeana Gryllodes sigillatus Solenopsis germinate	R R R R R R R R R R R R R R R R R R R

St. – Status (R-resident; I–introduced resident; V–vagrant; W–winter; A–accidental; X–extinct; ? – possibly extirpated) * Endemic USFWS 2016 - https://www.fws.gov/nwrs/threecolumn.aspx?id=2147587796

Appendix D. Public Comment Received From USEPA OPP on Draft EA

August 12, 2021

U.S. Department of Agriculture Animal and Plant Health Inspection Service Wildlife Services 3375 Koapaka St., Suite H-420 Honolulu, HI 96819

SUBJECT: Wake Atoll Rat Eradication Program Draft Environmental Assessment, July 2021

To Whom it May Concern:

This letter is in response to the U.S. Department of Agriculture (USDA), Animal and Plant Health Inspection Service (APHIS)'s submission of a supplemental label for Brodifacoum-25W Conservation (EPA Reg. No. 56228-36) on July 22, 2021. The submission of the supplemental label application included a copy of the Wake Atoll Rat Eradication Program Draft Environmental Assessment (EA). The Environmental Protection Agency (EPA)'s Office of Pesticide Programs (OPP) appreciates the opportunity to comment on this draft EA. A review of the proposed label amendment application for EPA Reg. No. 56228-36 will be provided separately.

The draft EA describes a proposed action to eradicate the invasive Pacific rat (*Rattus exulans*) from Wake Atoll. Wake Atoll comprises three islands, Wake Island, Peale Island, and Wilkes Island, a total area of 2.73 mi². Wake Atoll is an unorganized, unincorporated territory of the U.S. Minor Outlying Islands and is managed by the U.S. Air Force (USAF) under a Memorandum of Agreement (MOA) with the U.S. Department of Interior since 1972. Wake Atoll has four main areas, including the airport, industrial area, downtown living area for military personnel, and Missile Defense Agency site. The atoll is surrounded by 495,515 acres of submerged lands and waters that are part of the Wake Atoll National Wildlife Refuge managed by the U.S. Fish and Wildlife Service (USFWS).

The Pacific rat was likely introduced by early Micronesian explorers. Previous eradication efforts in 2012 were able to eradicate the Asian house rat (*Rattus tanezumi*) but were unable to eradicate the Pacific rat from the entire atoll, likely due to inadequate baiting methods and bait competition with the Asian house rat. Benefits of a second eradication attempt include reduction in rat predation on sooty tern chicks (*Onychoprion fuscata*) and other sea and land birds, as well as native mammals, reptiles, and invertebrates. Additionally, rat removals will reduce potential disease transmission to military personnel, food contamination, and infrastructure damage.

The project is being coordinated between USDA-APHIS, USAF, and Island Conservation and is proposed for the summer of 2023. Brodifacoum pellets (EPA Reg. No. 56228-36) and blocks (EPA Reg. No. 12455-108) will be applied by hand and aerial baiting, as well as in bait stations

bait trays, burrow baiting, bait bolas or sachets, canopy baiting. Zinc phosphide tracking powder (EPA Reg. No. 12455-16), diphacinone pellets (EPA Reg. No. 12455-147), bromethalin blocks (EPA Reg. No. pending) are proposed for use, as needed, in areas that are harder to access (such as wall voids or abandoned manmade structures) or as alternatives in areas where rats will not consume brodifacoum baits.

EPA OPP has the following comments on the draft EA for consideration:

Overall Considerations:

- O The general negative impacts of invasive commensal are numerous and well documented in Section 1.3.2. EPA OPP supports the eradication of invasive commensal rodents to protect human health and the environment. Additional information in this section on the specific benefits to human health and the environment from the proposed action of Pacific rat eradication at Wake Atoll is recommended to further bolster the purpose and need section for this EA. Some of this information is explained in Section 3.3.6 and could be further referenced in Section 1.3.2.
- EPA OPP agrees with USDA-APHIS' assessment in Section 2.5.2 that fertility control is not an appropriate method for eradication efforts of invasive commensal rodents.
- O EPA OPP supports the use of Second Generation Anticoagulant Rodenticides (SGARs) for island rat eradication efforts. As noted in the draft EA, SGARs have been shown to be the most effective for island eradications compared to other rodenticide types. While SGARs may have greater toxicity concerns compared to other rodenticides types, it is likely that less environmental risks occur from one highly effective SGAR baiting effort than from several semi-effective baiting efforts with other rodenticide types. EPA agrees that the Alternative Considered but Not Analyzed in Detail, Section 2.5.5 Use of Alternative Rodenticides, is appropriately removed from consideration for this project at Wake Atoll.

Human Health Considerations:

- o In Section 2.3.3, EPA OPP would like to ensure that child and dog resistant bait stations are used in any areas accessible to kids or pets.
- o In Table 8, the "Airfield" proposed method should be further clarified. While EPA OPP understands that the airfield is considered a Foreign Object Debris free zone for the safety of USAF operations, sweeping or blowing of bait pellets can present risks to human health and the environment if not properly mitigated. EPA OPP suggests that application of bait to the airfield impermeable surfaces be avoided, if possible. If bait does land on impermeable surfaces, such as runways, taxiways, ramps, and parking areas, personnel must be in enclosed cabs of sweeping/blowing machinery or, if not in an enclosed cab, wear (as already specified on the label) a minimum of a NIOSH-approved particulate filtering facepiece respirator with any R or P filter; <u>OR</u> a NIOSH-approved elastomeric particulate respirator with any R or P filter; <u>OR</u> a NIOSH-approved powered air

purifying respirator with HE filters, when collecting the excess bait. Additionally, excess bait must be collected and properly disposed of in accordance with the Storage and Disposal section on the EPA-approved label for EPA Reg. No. 56228-36. Sweeping bait off the runway or other surfaces may lead to concentrated amounts of bait at the side of runways and other surfaces and is not permissible due to runoff concerns.

- o In Section 3.3.1.3, citrus tree production on the island is mentioned, and that no rodenticide application will occur in or around orchard areas, with citrus trees being covered. Please ensure that all citrus trees are covered and any bait that may inadvertently fall on the ground (not in bait trays or bait stations) in and around citrus trees is picked up before the next rainfall, but no later than 24 hours after accidental placement.
- o In Section 3.3.1.3, the potential for low levels of brodifacoum in fish in the lagoon following rodenticide application is mentioned, and that there is a proposed ban of three months after treatment on fish consumption. Since aquatic mitigation measures are on the label to reduce application and runoff of brodifacoum into waterbodies and the surrounding ocean, the likelihood for human exposure to brodifacoum from consuming fish caught more than three months after bait application is extremely low.
- O As described in Section 3.3.5.1.3, the potential impacts to drinking water are negligible due to the low water solubility of brodifacoum and the extremely low likelihood of diphacinone, zinc phosphide, or bromethalin entering water bodies due to their baiting methods. Additionally, water filtering via reverse osmosis membrane and pre- and post-eradication testing of raw water for rodenticide residues are protective of human health.
- O Aside from the minor comments provided above, EPA OPP feels that the measures in Section 2.3.7.1 are protective of human health. EPA OPP believes that these mitigation measures, plus those requested in the previous bullets, are sufficient and protective of risks to human health.

Environmental Considerations:

In Section 2.3.7.3 and Table 9, EPA OPP suggests that further rationale is provided as to why late May or early June is being selected for the first bait application. According to Table 9, it appears that April and May have no operational constraints, while June has one operational constraint (sooty tern breeding) and the wet season begins in July. Since the sooty tern breeding season approximately begins in June and the wet season begins in July, but neither of these timeframes are guaranteed, it appears that beginning baiting in early May would be advantageous in case breeding or wet seasons occur early. Additionally, if a second bait application is needed, which could occur as late as 28 days after the first bait application, it would be feasible for the second application to be in July or early August under the schedule proposed in the draft EA.

- O EPA OPP supports the efforts of USDA-APHIS, specifically the Commensal Manager, to remove and properly dispose of any rodent carcasses found after bait application to reduce secondary and tertiary poisoning of birds and other wildlife. Further information on carcass recovery and disposal efforts in the EA is recommended.
- Several of the species identified in or around the project area are federally-listed threatened or endangered species. Please ensure Endangered Species Act consultation with USFWS and the National Oceanic and Atmospheric Administration (NOAA) is completed prior to use of any rodenticides on Wake Atoll.
- Aside from the minor comments provided above, EPA OPP feels that the
 measures in Section 2.3.7.2 and Section 2.3.7.3 are protective of aquatic
 organisms and birds. EPA OPP believes that these mitigation measures are
 sufficient and protective of risks to the environment.

EPA OPP supports USDA-APHIS' selection of the proposed action alternative as described in the Wake Atoll Rat Eradication Program Draft Environmental Assessment, July 2021.

If you have any questions, please contact Paul Di Salvo at 703-347-0322 or by email at disalvo.paul@epa.gov.

Sincerely,

Dee Colby, Acting Branch Chief Invertebrate and Vertebrate Branch 3 Registration Division (7505P) Office of Pesticide Programs

Appendix E.MOU between USDA-APHIS WS, USFWS and Island Conservation

APHIS WS MOU #: 16-7100-0377-MU

ADDENDUM JOINING

U.S. DEPARTMENT OF AGRICULTURE, ANIMAL AND PLANT HEALTH INSPECTION SERVICE, WILDLIFE SERVICES

To The

APRIL 16, 2015 MEMORANDUM OF UNDERSTANDING

Between

U.S. FISH AND WILDLIFE SERVICE

And

ISLAND CONSERVATION

This Addendum joins the U.S. Department of Agriculture (USDA), Animal and Plant Health Inspection Service (APHIS), Wildlife Services (WS) to the Memorandum of Understanding (MOU) entered into between the U.S. Fish and Wildlife Service (Service) and Island Conservation (IC), hereinafter (the Parties), for the purpose of furthering wildlife conservation and ecosystem management interests and responsibilities for the islands, atolls, and reefs under the jurisdiction of the United States. Each of the Parties has a common interest in protecting, restoring, and managing native populations of plants and animals and island ecosystems impacted by invasive alien species (IAS), including but not limited to, rodents, ants, cats, and plants. The Parties desire to jointly promote an integrated and coordinated approach to these efforts through project implementation, information exchange, education and training, coordination, inventorying and monitoring, and sharing of resources whenever appropriate. The Parties agree that support for approval of IAS eradication projects can be enhanced by providing national level guidance. The Service, at its own discretion, may agree to add additional parties to this MOU, upon the written agreement of both the Service and such additional party, at which time such additional party shall be considered one of "the Parties" to this agreement.

I. AUTHORITIES:

Authority for the Service to participate in this MOU is provided for in the Fish and Wildlife Act of 1956 (16 USC 742, et seq.), the Refuge Recreation Act (16 USC 460k, et seq.), the Fish and Wildlife Coordination Act (16 USC 661, et seq.), the Endangered Species Act of 1973 as amended (16 USC 1531 et seq.), and the Migratory Bird Treaty Act (16 USC 703, et seq.) and the Letter of Intent in the Subject Matter of Conservation and Restoration of the Insular Ecosystems of the Mexican United States, the United States of America, and Canada (Querétaro, México; Attached).

APHIS/WS has statutory authority under the Act of March 2, 1931 (46 Stat. 1468; 7 U.S.C.426-426b) as amended, and the Act of December 22, 1987 (101 Stat. 1329-331, 7 U.S.C. 426c), for the Secretary of Agriculture to cooperate with States, individuals, public and private agencies, organizations, and institutions in the control of wild mammals and birds that are reservoirs for zoonotic diseases, or are injurious or a nuisance to, among other things, agriculture, horticulture,

forestry, animal husbandry, wildlife, and public health and safety.

II. MISSIONS OF THE PARTIES:

(USDA APHIS, Wildlife Services)

The mission of USDA APHIS Wildlife Services (WS) is to provide Federal leadership and expertise to resolve wildlife conflicts to allow people and wildlife to coexist. WS conducts program delivery, research, and other activities through its Regional and State Offices, the National Wildlife Research Center (NWRC) and its Field Stations, as well as through its National Programs.

United States Fish & Wildlife Service

The Mission of the Service is working with others to conserve, protect and enhance fish, wildlife, and plants and their habitats for the continuing benefit of the American people.

III. THE PARTIES AGREE AS FOLLOWS:

Subject to annual evaluations of funding availability by the Parties, and all applicable laws governing such funds, the Parties do hereby agree to continue to work cooperatively to protect, maintain, restore, and enhance native species and island ecosystems, and promote effective management and conservation research by sharing information and other resources associated with conservation management of natural resources as described herein for the term of this agreement. This agreement involves no exchange of funds between the Parties. The terms of this MOU do not obligate the Parties to expend funds not appropriated and administratively allocated for such purposes. The Parties to the MOU retain the right to decline to offer or accept assistance on any project on a case by case basis for any reason.

A. USDA, APHIS, WILDLIFE SERVICES, AND CURRENT AND ANY FUTURE "PARTIES" AGREE TO:

- Provide professional expertise and services when appropriate, to the Service in relation to IAS management projects on islands to benefit native species, in particular species listed under the ESA and species protected under the MBTA.
- Provide recommendations and support for on-the-ground restoration efforts in cooperation with the Service, including but not limited to, the development and testing of IAS eradication methods, and habitat and/or species restorations, as appropriate.
- Support the Service with technical and biological information for programmatic or project-focused federal compliance, i.e., National Environmental Policy Act (NEPA).
- As appropriate, assist the Service with developing and implementing pre- and postrestoration monitoring on a case-by-case basis in cooperation with local field offices.

- Assist the Service with identification of strategies and key partners for active restoration and conservation translocation of focal recovery species to islands.
- Assist the Service in the development, implementation, and evaluation of biosecurity plans, on a case-by-case basis.
- Promote the partnership and its project activities with coordinated communication and outreach.

B. THE SERVICE AGREES TO:

- Establish a national island restoration planning effort focused on protection and restoration of ESA listed species, migratory birds, at risk species, and other Service Trust resources by removal of IAS.
- Identify at a national scale, islands where removal of IAS is feasible and necessary to
 recover or conserve ESA listed or rare and at risk species, migratory birds and other
 Service Trust resources negatively impacted by these species.
- Regularly update the Service's "Priorities for Restoration of Islands Addressing Invasive Species" fact sheet as new data on eradication feasibility, presence of ESA listed or rare species, migratory birds, and other Service Trust resources, and/or new IAS or their impacts are identified.
- Engage and involve the Parties to the MOU in applicable management, planning, compliance and restoration, research or monitoring of projects on islands, as appropriate.
- 5. Provide national policy level guidance for restoration efforts and projects.
- Lead efforts for national compliance requirements (i.e., NEPA) on applicable projects and programs.
- Assist in the development of Island Restoration education and outreach materials for the general public, the Service, non-governmental organizations, or Congress.
- Engage and involve all Parties to this MOU, in applicable, restoration, research or monitoring projects and/or planning as appropriate with Service oversight.
- 9. Provide logistical support for restoration efforts and projects.
- Establish national level, programmatic guidance for IAS management on islands.
- 11. Where the Service is the land owner, the Service will make final decisions regarding

management actions on Service properties.

12. Promote shared communications strategies to effectively communicate internally and externally the goals, objectives, benefits and risks, and short-term and long-term species population and ecological outcomes of eradications.

C. THE PARTIES AGREE TO:

- 1. Share information openly and regularly.
- Share information based on island distribution data on endangered and threatened species, including ESA listed species and IUCN Red Listed species, to aid in informing conservation management and prioritization of restoration projects through appropriate data sharing agreements.
- 3. Identify public and private funding opportunities to further shared objectives.
- Seek resources to implement shared conservation goals and objectives.
- Identify and institutionalize globally, as appropriate, accepted best practices for IAS removal and island restoration.
- Develop and establish U.S. focused best management practices in conjunction with globally accepted standards for IAS control.
- Promote eradication of IAS on islands, consistent with the best available science and best management conservation practices, as a valuable biodiversity conservation management tool.
- 8. Develop and implement coordinated communications strategies on joint projects.
- Continually strive to identify opportunities to develop and field test new and innovative
 approaches and/or tools to remove IAS while minimizing risks to native species and
 ecosystems during eradications.
- 10. Open this MOU and all the parts here-in to parties interested in joining this partnership in promoting island ecosystem restoration, subject to the approval of the Service.
- Work together to identify and collect information that will improve the Parties ability to prioritize potential IAS eradication projects on islands.
- Jointly develop outreach education strategies and materials that will amplify our common messages about the threat of IAS to Service trust resources and island ecosystems.

- 13. Collaborate on developing training about compliance requirements, best management practices, and monitoring protocol for Service field staff and conservation partners.
- 14. Establish a core multi-party project review team that can provide national level guidance and support to local projects and facilitate project review.

V. GENERAL TERMS:

- A. This MOU is neither a fiscal nor funds obligation document. Any endeavor involving reimbursement or contribution of funds between the Parties to the MOU will be handled in accordance with applicable laws, regulations, and procedures. Such endeavors, if any, will be outlined in a separate agreement that shall be made in writing by the Parties' representatives and shall be independently authorized by appropriate statutory authority.
- B. This MOU will become effective upon date of final signature and will continue in effect for 5 years and may be renewed as mutually agreed upon by the Parties. It may be modified or terminated at any time by mutual agreement of the Parties, in writing, or by one of the Parties with sixty (60) days' notice in writing to the other Parties. Nothing in this MOU prevents WS from suspending transmission of data in the event a security breach is suspected.
- C. Modifications to this MOU may be proposed by any of the Parties and shall become effective upon written concurrence of all the parties.
- D. As stated in the opening paragraph of this MOU, the Service, at its own discretion, may agree to add additional parties to this MOU, upon the written agreement of both the Service and such additional party, at which time such additional party shall be considered one of "the Parties" to this agreement.

For USDA APHIS Wildlife Services
William H. Clay
Deputy Administrator, Wildlife Services
Signature William H. Clay, Deputy Administrator

For U.S. Fish and Wildlife Service
Dan Ashe
Director
Signature Date 5/3/1

Appendix F. Wake Island Biosecurity Plan

WAKE ISLAND BIOSECURITY MANAGEMENT PLAN

Prepared For

The Department of Defense
United States Air Force
Pacific Air Forces Regional Support Center





Revised June 2015 Edition 4.0

Table of Contents

Foreword	3
Executive Summary	4
1.0 - Wake Island Background	5
1.1 - Island Location	5
1.2 - Island History and Previous Management	5
1.3 - Current Island Management	6
2.0 - Natural Resources of Wake Atoll	7
2.1 - Marine Life	8
2.2 - Birds	8
2.3 - Other Wildlife	10
2.4 - Threatened and Endangered Species	10
3.0 - Impetus for Biosecurity	
3.1 - Non-Native Species Laws, Policies and Protocols	. 10
3.2 - Requirements of the 2009 Environmental Assessment for Addressing the Systematic	
Eradication of Non-Native Rodents from Wake Atoll	13
4.0 - Invasion and Re-Invasion Routes	13
4.1 - Air	14
4.2 - Barge	14
4.3 - Stranded Vessels	14
5.0 - Prevention	15
5.1 - Quarantine	15
5.2 - Pre-Screening	15
5.3 - Barge Contract Language	16
6.0 - Interception and Control	18
7.0 - Early Detection and Rapid Response	18
8.0 - Biosecurity Language	19
9.0 - Works Cited	20

Appendices

- A. Department of Defense Foreign Clearance Guide (DoD FCG) 16 March 2015
- B. USPACOM Defense Transportation Regulation _ Wake Island
- C. USAF WI Vessel-Aircraft Rodent Pre-departure Inspection Form

FOREWARD

The 2012 version of the "Wake Island Biosecurity Management Plan" has been updated to reflect changes impacting the structure of the biosecurity program which is actively managed and implemented by a team of 611. Civil Engineer Squadron staff, remotely embedded support contract staff, and key government collaborators. The preceding version was a pre-requisite milestone associated with the 2012 rodent eradication, which took place in May of 2012. Even though the eradication attempt conducted only resulted in the removal of 1 of the 2 species impacting the atoll (*Rattus tanezumi*), the need for continued implementation of the biosecurity guidance contained within this document is warranted, as are intermittent updates of the plan. The revisions contained herein have been guided by a 30 day public review, internal USAF review, and external natural resource agency (NOAA, USFWS, State of Hawaii) review conducted during the spring of 2015. The processes and procedures detailed within this plan update are applicable to not only the USAF users of the atoll (active duty, civilian, and contract staff) but also to other tenants who use the property on a temporary or long term basis.

EXECUTIVE SUMMARY

A simple definition of biosecurity used by scientific professionals is as follows: protecting an island (or secure area) from a target pest (Browne 2005). Protection can be further divided into operational components such as prevention, detection, and incursion response (Russell 2008). Each of the three components previously mentioned consist of onshore and offshore practices, and when implemented appropriately, are highly likely to result in the successful protection of an island's resources.

The bioseucirty tools utilized during the prevention, detection, and incursion response stages are constantly evolving and researchers have experimented with numerous techniques in an effort to create barriers and inspection processes that are 100% impassable to a wide spectrum of organisms. Unfortunately, a valid biosecurity plan cannot be built upon one component or tool, but rather it must address invasion or re-invasion with an array of barriers and inspection processes that have displayed a high value of efficacy in other scenarios. Practitioners benefit from tailoring their biosecurity plans to the species most likely to re-invade, but in some cases predicting every potential invader is not possible (DON 2015). Given Wake's strong connection to other ports and airfields in the Pacific, in particular Guam and Oahu, the tracking of new incursions at these delivering depots becomes vital and in some cases justification for plan updates. Recent incursions to Oahu (e.g. discovery of Coconut Rhinocerus beetle on Oahu) have resulted in altered monitoring regimes at Wake Atoll, inclusive of the initiation of a trial Coconut Rhinocersus beetle monitoring program. Unfortunately, the discovery of a new invasive species on offshore installations or commercial ports in the Pacific does not result in a reduction of effort, but rather it becomes additive, requiring the biosecurity program to grow and address what management actions shall be implemented to address the new risk. By updating the document to address new risks and management apporoaches, the USAF continues to pledge its commitment to thwart future incursions of invasive species to Wake Atoll and any subsequent receiving installation or port.

The following plan will provide base personnel with a brief history of the island and its unique natural resources, the laws and internal USAF instruction governining biosecurity, applicable invasions routes, incursion prevention guidance, methods and guidance pertaining to interception, detection, and rapid response, and finally a list commonly used biosecurity terms and their definitions.

1.0 WAKE ISLAND BACKGROUND

1.1 Island Location

Wake Island (also commonly referred to as Wake Atoll) is a tiny island lying at approximately 19° 17' 1.854" North latitude and 166° 39' 4.566" East longitude (DATUM WGS 84). It is approximately 2,460 mi. (3956 km) west of Honolulu, 1590 mi. (2,545 km) east of Guam, and 690 mi. (1,140 km) north of Kwajalein Atoll.

1.2 Island History and Previous Management

The islands were first discovered in 1568 by Spanish explorers and then were forgotten for more than 200 years. They were rediscovered in 1796 by the British Captain William Wake and explored in 1841 by U.S. Navy Commander Charles Wilkes and naturalist Titian Peale. The islands were claimed by the United States in 1898, with formal possession established in 1899. In 1899 the United States utilized Wake Island as a cable station; today, Wake Island is an unorganized, unincorporated territory of the United States. Executive Order (E.O.) 11048, Part I (September 5, 1962), designated the Secretary of the Interior responsible for the civil administration of the island. The order gave the Secretary all executive, legislative, judicial authority necessary for that administration other than that of the U.S. District Court for the District of Hawaii (DOI 2015). Because of its unique jurisdictional setting, only federal natural resource and wildlife protection laws apply to Wake Atoll. No state, territorial, or commonwealth natural resource or wildlife protection laws apply (DOI 2015).

The U.S. Navy was given jurisdiction over the islands in 1934 by President Franklin Roosevelt. Development of the islands did not commence until the following year when Pan American Airlines (PAA) received permission to establish a seaplane refueling base on Peale Island. PAA subsequently built a single-story hotel, rainwater catchments, and several other support buildings and structures to support its weekly trans-Pacific flight service.

Plans were developed in 1938 for an outlying military base on Wake Island; however, construction on the atoll for a submarine and seaplane base by the U.S. Navy did not begin until January 1941. U.S. Marines arrived on the base in August 1941, along with a small naval contingent. The base was approximately 65 percent complete and supported a population of over 1,700 civilian and military personnel when the Japanese invaded and overran the island in December 1941. The island was occupied by Japanese forces for the remainder of World War II.

The Japanese continued the development of Wake Atoll during their occupation by constructing a runway, support buildings, and a defense system. Allied planes flew approximately 27 bombing missions on the islands during the occupation. Due to frequent bombing by the United States, many of the Japanese structures were constructed underground or embanked. The islands reverted back to American control in September 1945, after the Japanese surrender and the island was then again placed under the jurisdiction of the U.S. Navy.

In 1947, authority over the islands passed from the U.S. Navy to the Civil Aeronautics Administration, which later became the Federal Aviation Administration (FAA). During this time, contractors for the Military Air Transport Services and later the Military Airlift Command (MAC) provided service to transient USAF aircraft while at Wake Atoll. PAA, Trans-Ocean Airlines, British Overseas Airline Corporation, and others reestablished commercial airline services which lasted until 1972. A U.S. Coast Guard Station was established on Peale Island after the war and abandoned in 1971. Long-

Range Aid to Navigation radar facilities were also established by the Coast Guard on Wilkes Island. During the height of post-WW II use of Wake Atoll, the island population was nearly 2,000. An elementary school had been constructed. The school and many of the houses used by the families have since been torn down because of asbestos problems or have fallen into disrepair.

The development of long-range jet aircraft diminished the need for Wake Atoll as a refueling stop for commercial aircraft and, in 1972, the FAA transferred jurisdiction of its facilities on the islands to the USAF. In the agreement effective June 14, 1972, civil administration authority was transferred from the Federal Aviation Administration (FAA) to the U.S. Air Force. The Atoll was operated as Wake Island Airfield by Det 1, 15th Logistics Group, 15th Air Base Wing, Hickam Air Force Base. In 1993, the USAF terminated its operation of Wake Island but retained real property accountability. The U.S. Army operated the airfield from September 30, 1994 until October 1, 2002 when the USAF resumed direct responsibility for island operations.

Presently, the Pacific Air Forces Regional Support Center (PRSC) based out of Anchorage, Alaska supports Wake Atoll. The installation functions in support of contingency deployments, serves as an emergency landing facility, provides fuel storage, and supports the needs of the greater DoD community. The 611th Civil Engineer Squadron (CES) is responsible for the management of natural resources including biosecurity. The civilian contractor responsible for base operations at Wake Island, including biosecurity support, is Chugach Federal Solutions Inc. (CFSI), also referred to as the Base Operating Support (BOS) contractor. CFSI also participates and supports offshore biosecurity actions, in particular the loading of intercepting tools into containers bound for Wake atoll.

1.3 Current Island Management

The main mission of Wake Island is to support CORONET WEST missions. At present, the activities provided under the BOS contract include but are not limited to the following:

- Produce potable water and maintain the reverse osmosis systems.
- Maintain and operate the fuel systems.
- Maintain and operate electrical power generation and distribution.
- Maintain food inventory and consumables provide 2,100 hot meals/wk with a surge capacity of 3,100 meals/wk.
- Provide temporary billeting services for 80 personnel with a surge capacity of 45 personnel.
- Provide fire protection and emergency services.
- Maintain grounds, building, equipment, and vehicles.
- Provide refuse collection operations where collected domestic/recycled waste is transported to the solid waste disposal site in the 1600-area.
- Maintain all heating, cooling, and air conditioning (HVAC) systems.
- · Repair and maintain the electrical grid.
- Maintain channel buoys in the marina.
- Maintain long-range radios and other communications.
- Provide services of a full-time, board-certified medical physician.

The 9,850-ft. runway has recently been repaired and is capable of handling most aircraft. The aircraft ramp is configured with eight fueling hydrants fed from the fuel storage tanks in the 1500-area. Wake Atoll receives an AMC-chartered flight every other Friday from Joint Base Pearl Harbor Hickam carrying temporary contractors and supplies. Weekly chartered flights have been discontinued. Other supplies, large equipment, and JP-5 fuel are transported to Wake Atoll via ocean-going barges; the frequency of vessel arrivals to Wake is contingent on annual need and project composition. On an annual basis,

Wake is visited by at least one re-supply barge and fuel barge. Barges are towed via tug and the barges are loaded primarily with containerized equipment (both 20 and 40 foot sealed containers). Occasionally break bulk items (vehicles, large heavy construction equipment, and oddly shaped cargo)

are shipped in addition to containerized cargo. Two transit routes are utilized by commercial barges to reach Wake. Often the barge will begin its voyage from Oahu and steam directly to Wake, however in some cases due to cost, shipping companies have directed barge traffic to Guam first, prior to final delivery at Wake.

Wake Island Airfield has three distinct areas of activity: the airport, the industrial area, and "downtown" (see Figure 1-1). The airport consists of a 9,850-foot runway, supporting taxiways, tarmacs. terminal, and various navigational aids. The industrial area includes aviation and airfield maintenance shops, fire rescue, aircraft fueling support facilities, Civil Engineering, and supply warehouse buildings. Other industrial facilities in the area include shops, water collection, and distribution centers. downtown area supports housing, cafeteria, a laundromat, medical clinic, chapel, and exercise facilities.

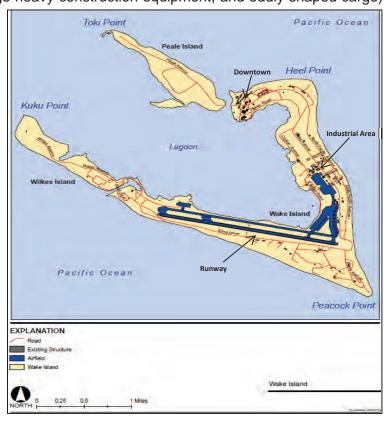


Figure 1-1. Layout of Wake Atoll (Image Provided by MDA)

2.0 NATURAL RESOURCES OF WAKE ATOLL

Wake Atoll is home to not only USAF and MDA missions, but also a rich mixture of marine and terrestrial species. Wilkes Island is the location of the atoll's primary seabird colonies, however nesting has been recorded for a variety of avian species on each island. Historical conservation actions have benefited the island's natural resources, in particular the seabirds. It was not until after the feral cats of Wake Island were eradicated that the seabird species richness and population sizes began to increase. In order to track the status and condition of the seabird populations, the USAF funds annual monitoring efforts. Biological surveys have been conducted by the Endangered Species Recovery Council (Ogden 1999), Rauzon and Gilardi (2007, 2008a, 2008b), Pacific Island Research Consortium (PICRA 2008, 2009, 2010), Pacific Rim Conservation (2010, 2011), USFWS (2012), Island Conservation (Pott et al. 2013) and United States Department of Agriculture (USDA) (2014 unpublished data). Survey efforts in some years have focused on biota other than avian species. Non avian monitoring and research has included the following foci: Sea turtle monitoring, intertidal organism population surveys, insect population surveys, invasive rodent eradication planning and research and plant control research (specifically ironwood control).

2.1 Marine Life

The waters surrounding wake have been inventoried by several agencies. The marine waters are home to more than 100 species of coral and a diverse assemblage of pelagic and near shore fishes. In-water survey efforts conducted in 1998 and 2005 provided results which serve as the primary databases for coral species present around the atoll (Kenyon 2013, USFWS 1999). Research efforts

have also been extended to include fish and intertidal organisms. USDA fish collection efforts in 2015 assisted with slot size definitions for lagoon species, as well as documentation regarding absence or presence of specific compounds within fish tissues. Intertidal surveys conducted in 2009 revealed a diverse array of species and serves as a baseline for future comparisons, should rodents be removed in totality from the atoll (Zabin The results of the 2009 survey displayed a very rich and diverse array of organisms (see Figure 2-1 below). Marine survey efforts are forecasted in the future (specifically continued coral research and fish population surveys) and will tier off previous survey efforts, so as to ensure changes in population age structure, health, geography, and size documented appropriately.



Figure 2-1. A sample of species discovered during 2009 Intertidal Surveys (*Image Provided by C. Zabin*)

2.2 Birds

The surveys performed within the previous 15 years have recorded a variety of avian species utilizing Wake Atoll. The shorelines and wetlands provide habitat for a variety of shorebirds and waterfowl, while interior portions of the islands provide refuge for nesting seabirds. Common birds encountered on the atoll are listed in Table 2-1.

TABLE 2-1 COMMON BIRDS OF WAKE ATOLL

Diomedeidae		
Laysan albatross	Phosbastria immutabilis	
Black-footed albatross	Phoebastria nigripes	
Procellariidae		
Wedge-tailed shearwater	Puffinus pacificus	
Christmas shearwater	Puffinus nativitatus	

TABLE 2-1 COMMON BIRDS OF WAKE ATOLL (CONTINUED)

Fregatidae			
Great frigatebird	Fregeta minor		
Phaethontide			
White-tailed tropicbird	Phaethon lepturus		
Red-tailed tropicbird	Phaethon aethereus		
Sulidae			
Masked booby	Sula dactylatra		
Brown booby	Sula leucogaster		
Red-footed booby	Sula sula		
Laridae			
Black noddy	Anous minutus		
Brown noddy	Anous stolidus		
White tern	Gygis alba		
Sooty tern	Sterna fuscata		
Grey-backed tern	Sterna lunata		
Chara	adiriidae		
Pacific golden plover	Pluvialis fulva		
Scolopacidae			
Ruddy turnstone	Arenaria interpres		
Wandering tattler	Heteroscelus incanus		
Grey-tailed tattler	Heteroscelus brevipes		
Sanderling	Calidris alba		
Dunlin	Calidris alpine		
Sharp-tailed sandpiper	Calidris acuminate		
Bristle-thighed curlew	Numenius tahitiensis		
Anatidae			
Pintail Duck	Anas acuta		

2.3 Other Wildlife

Within the terrestrial ecosystems of the atoll, several small reptiles can be encountered and they include the mourning gecko (*Lepidodactylus lugubris*), house gecko (*Hemidactylus frenatus*), stumptoed gecko (*Gehyra mutilata*), snake-eyed skink (*Cryptoblepharus boutonii*), and azure-tailed skink (*Emoia cyanura*). The snake-eyed skink and stumped toes gecko have not been sighted in recent years, however the remaining aforementioned reptiles are commonly seen.

Aside from two pet cats, the only other mammalian species present on the atoll is limited to the Polynesian Rat (*Rattus exulans*). Rodent eradication efforts in 2012 successfully removed the Asian House Rat (*Rattus tanezumi*) from the atoll, but the Polynesian Rat population survived the eradication effort and has rebounded. As of June 2015, rodents have not been document on Peale Island, suggesting both species have been eradicated from that specific island.

Terrestrial invertebrate populations on Wake Atoll are diverse. In 2009 PICRA completed an arthropod survey resulting in the collection and identification of 148 species (Hebshi et al. 2011). Subsets of the insects discovered in 2009 are considered invasive. For further information pertaining to the wildlife of Wake Atoll, please see "Chapter 5" of the 2015 Integrated Natural Resource Management Plan for Wake Island Airfield, Kokee AFS, and Mt Kaala AFS.

2.4 Threatened and Endangered Species

Federally protected terrestrial biota on Wake Atoll is limited to migratory seabirds and shorebirds. These birds are classified as "migratory" and protected under the Migratory Bird Treaty Act (MBTA) of 1916 (USAF 2012). There is no exclusively terrestrial biota federally listed as threatened or endangered under the Endangered Species Act (ESA), currently or reported from Wake Atoll (USFWS 1998). Sea turtles are present within the waters surrounding wake atoll, and are protected by the ESA, however a confirmed nesting attempt at Wake has never been documented, and thus the island is not considered a prime nesting location for nesting sea turtles.

3.0 IMPETUS FOR BIOSECURITY

The spread of invasive species is now recognized as one of the greatest threats to the ecological and the economic well-being of the planet (IMO 2015). An invasive species is defined by Executive Order (EO) 13112 as a species whose introduction has caused or may cause harm to environmental or human health (NISC 2008). Biosecurity is a concern to the United States government and the world. This plan has been created to help the Air Force carry out their responsibilities for the prevention, rapid response and control of non-native species on Wake Island. As global commerce, trade and travel continue to exist and evolve so will the need and policies of biosecurity management. This section provides a brief introduction to some of the policies and programs that are currently in place that directly or indirectly address non-native species issues on Wake Atoll.

3.1 Non-Native Species Laws, Policies and Protocols

INTERNATIONAL

• The Department of Defense Foreign Clearance Guide (DoD FCG) provides necessary information for aircraft and vessel international mission planning and execution, personnel travel to foreign

countries, as well as general information on foreign locations (including Wake Island). This DoD FCG is directive in nature for all DoD and DoD-sponsored travel abroad; travelers must ensure they comply with this Guide. It is accessible via website: https://www.fcg.pentagon.mil/... It was last updated on 16 March 2015 and is provided within Appendix A for further reading.

- US Pacific Command (USPACOM) Defense Transportation Regulation, (specifically chapter 511), identifies directives and establishes Customs/Border Clearance requirements and procedures and organizational points of contact. This regulation provides the most up to date overseas customs processes (although Wake Island is a US territory it is included within this regulation). A copy of the Wake Island section of the USPACOM Defense Transportation Regulation can be found in Appendix B. It was last updated 15 October 2014 and outlines several key biosecurity requirements shippers must complete prior to arriving to the atoll.
- The International Plant Protection Convention (IPPC) is an international agreement on plant heath with 177 current signatories (signed by the United States in 1951). The IPPC aims to protect cultivated and wild plants by preventing the introduction and spread of pests.
- The International Maritime Organization (IMO) has been at the front of the international effort by taking the lead on addressing the transfer of aquatic invasive species (AIS) through ship. IMO has done this through the adoption of "guidelines adopted in 1997 for the control and management of ships' ballast water to minimize the transfer of harmful aquatic organism and pathogens" (IMO 2011).

NATIONAL

- National Invasive Species Act of 1996 is a reauthorization and amendment to the 1990 Nonindigenous U.S. Aquatic Nuisance Prevention and Control Act of 1990 (P.L. 101-646) which authorized the National Oceanic and Atmospheric Administration and the U.S. Fish and Wildlife Service to address aquatic invaders. Section 1103 of the 1996 act states that the "Secretary of Defense shall implement a ballast water management program for seagoing vessels of the Department of Defense and Coast Guard.
- The Lacey Act combats trafficking in "illegal" wildlife, fish and plants. Amended by the 2008 Farm Bill, the Lacey Act makes it unlawful to import certain plants and plant product without an import declaration (USDA-APHIS 2015).
- The Endangered Species Act of 1973 permits the eradication of non-native species posing a threat
 to endangered species; furthermore, section 7 of the Endangered Species Act requires Federal
 agencies to insure that any action authorized, funded or carried out by them is not likely to
 jeopardize the continued existence of listed species or modify their critical habitat.
- EO 13112 which was established to prevent the introduction of invasive species; provide for their control; and minimize the economic, ecological and human health impacts that invasive species cause. This executive order defines invasive species, requires federal agencies to address invasive species concerns and to not authorize or carry out new actions that would cause or promote the introduction of invasive species, and also established the Invasive Species Council.

AIR FORCE INSTRUCTION (AFI)

- AFI 32-1053, Integrated Pest Management Program. This instruction implements Air Force policy directive (AFPD) 32-10, Installations and Facilities, 27 March 1995, and Department of Defense Instruction (DODI) 4150.7, DOD Pest Management Program, 29 May 2008. The objectives of the AF pest management programs are to meet or exceed DOD pest management Measures of Merit (MoM), and promote and support the following: Military readiness, installation program planning and maintenance, pollution prevention, conservation of natural/cultural resources and environmental compliance and integrated pest management.
- AFI 32-7064, 14.1. Invasive Species Management Policy. Executive Order 13112, Invasive Species, February 3, 1999 requires all federal agencies to prevent the introduction of invasive species, provide for their control and minimize their economic, ecological, and human health impacts. Under Executive Order 13112, installations will, to the extent practicable and permitted by law, not authorize, fund, or carry out management actions that are likely to cause the introduction or spread of invasive species. Furthermore, Title 7 U.S.C. §2814 states that each federal agency shall establish and adequately fund an undesirable plants management program through the agency's budgetary process.
- AFI 32-7064, 14.2. Invasive Species Management Program. Address invasive species management in the installation INRMP. Formulate and implement INRMP goals and objectives to detect, respond to, and control populations of invasive species in a cost-effective and environmentally sound manner whenever and wherever practical. INRMP goals should be consistent with the Federal Invasive Species Management Plan and other guidelines promulgated by the Federal Invasive Species Council. The invasive species management element of the INRMP will provide specific information on species to be controlled, recommended control methods, and appropriate level of control effort in consideration of available resources. Promote native habitats and the restoration of native species in ecosystems that have been invaded.
- AFI 32-7064, 14.3. Invasive Species Detection and Monitoring. The INRMP will include a current
 assessment of the presence and extent of exotic and invasive species on the installation. Conduct
 surveys to detect and map invasive species. Monitor invasive species populations and update
 inventory information as new species are discovered and known populations are controlled or
 eliminated.
- AFI 32-7064, 14.5. Control of Feral Animals. Installations will, to the extent practicable and permitted by law, not authorize, fund, or carry out activities that are likely to cause the introduction or spread of feral dogs, cats, pigs, goats or other non-native domesticated animals on AF-controlled lands. The INRMP will address the specific policies, programs and methods used to control feral animals on AF installations. Feeding or harboring of feral domesticated species is prohibited unless justified in the INRMP as necessary to achieve a specified natural resources management objective. (T-2).
- AFI 32-7064, 14.6. Interagency Cooperation. Title 7 U.S.C. §2814 authorizes cooperative
 agreements with state agencies for the control of undesirable plant species on federal lands.
 Partner with other federal, state, and local agencies and adjacent landowners in joint control
 strategies to collaborate efforts for the control of undesirable species and increase the effectiveness
 of control measures. (T-0). Installations are encouraged to participate in state or regional Exotic

F-12

Pest Plant Councils and Cooperative Invasive Species Management Areas at a level of effort that is commensurate with efforts by the partners and within the legal authority of the AF.

STATE

- Although Wake Atoll is not officially part of the State of Hawaii, it was previously managed by the 15th Air Wing based out of Hickam Air Force Base, Honolulu, Hawaii (as discussed in section 1.2 Island History and Previous Management); currently the Senior Airfield Authority (SAA) for Wake is the 611th Air Operation Center (AOC) with the large majority of access to Wake coming directly from Hawaii. Therefore many of the state laws and regulations that govern and manage invasive species in Hawaii are indirectly applicable to Wake Atoll. The AF currently uses the State of Hawaii list of Invasive and Noxious Weeds as the baseline to determine what is invasive on Wake Island (DPI 2003). The following website depicts a list of species considered to be state listed noxious weeds: http://plants.usda.gov/java/noxious?rptType=State&statefips=15.
- In 2006, Act 85 amended by Act 109, Session Laws of Hawaii (SLH) 2006, became permanent law in Chapter 194-2, Hawaiian Revised Statues (HRS), and Invasive Species. This law establishes the interagency Hawaii Invasive Species Council (HISC), the purpose of this council is to coordinate and promote efforts to prevent, eradicate or control invasive species and maintain an overview of the issues related to invasive species in Hawaii. The Hawaii State Legislature authorized the creation of HISC under Act 85, SLH 2003, and stated "the silent invasion of Hawaii by alien invasive species is the single greatest threat to Hawaii's economy, natural environment, and the health and lifestyle of Hawaii's people and visitors."
- Invasive Species Committees of Hawaiii (ISCs) are island-based partnerships of government agencies, non-government organizations, and private businesses working to protect our Islands from the most threatening invasive pests, a total of 34 active targets (Hawaii Invasive Species Council, 2009).
- 3.2 Requirements of the 2009 Environmental Assessment (EA) for Addressing the Systematic Eradication of Non-Native Rodents From Wake Atoll
- The 2009 EA considered the implementation of a biosecurity plan a pre-requisite action. It further
 defined that should such a plan be implemented to no later than 6 months prior to the application of
 rodenticide.
- This 2009 EA also stated that the United States Fish and Wildlife Service (USFWS) would not
 engage in an operation without the existence of a biosecurity plan and more importantly,
 corresponding action on the ground which includes efficacy testing on a continual basis.
- Other milestones were embedded in the 2009 Operational Plan, which was a component of the EA. These milestones continue to be viewed as pre-requisite actions that shall be monitored for continued implementation. They include but are not limited to the following: the installation of an operational gasifier or incinerator to rid the island of accessible municipal waste which contained edible food items for commensal rodents, proper garden management, and proper waste containment prior to incineration or gasification. These items will remain pre-requisite actions, if a follow on eradication attempt were to be carried out in the future.

4.0 INVASION AND REINVASION ROUTES

The invasion and the reinvasion routes for invasive species accessing Wake Atoll can be described in three pathways: via air, contracted barge or stranded vessel. Cargo containers and break bulk cargo (goods that must be loaded individually, and not in intermodal containers) arriving to Wake via an annual barge departing the Fleet Industrial Supply Center (FISC) at Joint Base Pearl Harbor Hickam (JBPHH) are the biggest concern and threat. Sporadic vessel and air traffic from Guam, specifically Andersen Air Force Base and the Commercial Port of Guam, has resulted in the need to coordinate with USDA – WS to ensure canine teams (trained to detect Invasive Brown Treesnakes) inspect any goods and transportation platforms prior to departure.

4.1 Air

Air transportation guidelines have been created to ensure that all pilots, loadmasters, and flights transiting through Wake are aware of the biosecurity measures applicable to the installation. Guidelines nested within the Defense Transportation Regulations (DTR) and Foreign Clearance Guide (FCG) serve as a primer for crews to read prior to disembarking. Information possessed within the DTR addresses invasive species. The majority of air cargo destined for Wake via air originates at the AMC cargo facility at JBPHH, which is illuminated 24 hours a day for security reasons however this also helps in the detection and, in some cases, as a deterrent of invasive species. The USAF pest control operators issued a high density of traps and bait stations to this area in 2009 (n= 29 stations) in order to heighten the offshore defenses against potential rodent incursions. Pest control shops at JBPHH now fall under Navy control as a result of Joint Basing, thus NAVFAC HI and Navy Region Hawaii manage the financial limits as to what level of control and monitoring can take place on Navy properties.

4.2 Barge

Cargo containers and equipment destined for Wake usually arrive to the FISC in early April of each year and are further shipped to the island using tugs and open aired barges (no engines or quarters are on open aired barges). Rat deflectors, bait stations, traps, and indicators (wax chew blocks, ink cards, and visual inspections) are key elements of offshore prevention that are implemented at the FISC. FISC properties are kept free of weeds and other pest plants, in order to minimize the movement of invasive plants. Further, the FISC wearhouse is cleaned routinely, to ensure harborage for pests is minimized. In 2015, Goodnature traps were purchased in order to trial their efficacy as it pertains to controlling or detecting rodents in the areas.

Threat of invasive species movement via a ship or barge can take place via ballast water and fouled hulls. Ballast water is essential for safe and efficient modern shipping operations, unfortunately it also poses a serious ecological, economical and health threat due to the multitude of marine species being carried in the ballast water. These species may include bacteria, microbes, small invertebrates, eggs, cysts and larvae of various species. If transferred these species may survive to establish a reproductive population in the new host environment, becoming invasive, out-competing native species and multiplying into pest proportions (IMO, Ballast Water Management 2011). Ships and barges arrive at Wake on a more limited basis compared to aircraft, and with a barge comes an associated contract and or written agreement and that is where the AF has its opportunity to mitigate these potential barge threats to the Wake Island ecosystem. Section 5.2 discusses in further detail recommended verbiage for barge contracts.

4.3. Stranded Vessels

Wake also services as an emergency mooring site and harbor for small vessels in distress. Yachts or sailors in distress are required to request access to the installation prior to arrival via radio and rapid response teams will be required to inspect vessels moored to the docks. It is advised that the on-site pest control manager access the vessel, deploy interception tools (traps, bait stations, glue boards, as well as indicators blocks) in the event a rodent lives aboard. Bait stations are staged at the dock on Wake 365 days a year and will be baited appropriately prior to any vessel coming to Wake to target invasive species that may exist in the vicinity. It is advised that rat traps are also placed along travel corridors to increase the diligence of interception probability in the event of a stranded vessel is brought dockside.

5.0 PREVENTION

Prevention of a biosecurity breach is the first line of defense for averting an invasive species threat; other terms commonly used include "offshore biosecurity". For Wake Island prevention efforts of the spread of invasive species can be broken down into two elements or tasks; Quarantine and Prescreening. Please refer to the most current Defense Transportation Regulation (DTR) part V for Wake Island specific prevention measures.

5.1 Quarantine

In the biosecurity world, quarantine consists of areas and or facilities that are utilized as staging areas for cargo that maintain a high level of pest management at all times. This involves deploying and managing a variety of preventative measures and detection devises that ensure an invasive-free environment. For aircraft this would include the terminal area and baggage holding facilities. The FISC would serve as the "quarantine area" for barge activities. To achieve a level of biosecurity necessary to consider these staging areas to be under "quarantine", it is recommended that the following activities be conducted on a regular basis at the two aforementioned locales:

- Staging areas shall be illuminated 24 hours a day
- A high density of snap traps and or glue boards should be deployment in tamper resistant bait stations, these should be placed inside and outside of all buildings, (rats prefer to run along the perimeter of building walls rather than across wide gaps, bait stations should be placed along walls and in corners)
- All snap traps and glue boards inside the tamper resistant bait stations should be armed with a professional rat attractant
- If the staging area has a certified pesticide applicator on staff or contracted out, it is highly recommended that an EPA approved rodenticide (poison) be used to arm the tamper resistance bait stations. 2nd generation anticoagulant are suggested and compounds shall be alternated to reduce the occurrence of genetic resistance. Contrac (bromiadialone) is currently in use on JBPHH and is both a DOD and state certified pesticide if used according to the label
- Quality assurance inspections should occur at each staging facility quarterly
- Do not allow vegetation to grow within the confines of the quarantine area.
- Apply EPA approved insecticides to grounds or via stations to combat invasive insects.
- Utilize detection stations (cameras, tracking cards, glue boards) to detect cryptic insects, reptiles, amphibians, and other targets.

5.2 Pre-Screening

As containers baggage and cargo are being staged and prepared to be sent to Wake Island, a biosecurity prescreening inspection of all containers, baggage and cargo should occur. An example of the PRSC biosecurity prescreening inspection form is provided in Appendix C, this particular inspection form does not have to be used but it is recommended. If this USAF inspection biosecurity prescreening inspection checklist is not used, the proposed inspection checklist needs to be submitted to the PRSC, Natural Resources Program Manager for review and approval. All biosecurity prescreening inspection forms must be submitted for record to the PRSC's Natural Resource Program Manager. It is recommended that at a minimum the following biosecurity prescreening activities occur and are accounted for on an inspection form:

Rat deflector shields or rat guards are
to be deployed to every line used to
secure the vessel to the dock both on
departure and arrival legs (See Figure
5.1). Rat guards shall be placed by
ship's company on all mooring lines
and other connecting lines such as
service lines between the ship, piers,
and seawalls immediately upon
berthing and during the entire time the
vessel lies alongside a pier.



Figure 1-1. Rat Guard (Image Provided by US Navy)

- A high density of snap traps and or glue boards are deployment in tamper resistant bait stations along the dock where ships are tied off, in areas where cargo and containers are being staged, and along the inside and outside of all nearby buildings (rats prefer to run along the perimeter of building walls rather than across wide gaps, bait stations should be placed along walls and in corners)
- All closed containers (minus personal luggage) should be inspected for invasive species
- All closed containers must contain a sticky trap, rodent trap, and Dichlorvos-impregnated insect strips
- Inspection of cargo placed inside of each container for the presence of feces, urine stains, chewing, or other signs of incursion.
- Areas used to store equipment prior to departure will be lit 24 hrs a day and inspection strips will be maintained to deter rodents from traveling along preferred corridors.

5.3 Barge Contract Language

To ensure the above mentioned prevention measures are required and carried out, the following recommended verbiage is suggested for usage by Wake USAF project managers and military leaders when planning logistics.

Stipulation 1: Upon arrival at FISC or other loading dock, contracted tug(s) and barge(s) shall grant vessel access to a Government appointed pest control inspector to verify vessels awarded transport contracts do not show evident sign of invasive species infestation. Inspectors shall be appointed by the

611th Civil Engineer Squadron or Detachment 1 Commander. Inspectors shall be granted access to both the tug and barge any time the vessels are tied up to the dock at FISC or Wake Island in order to complete visual inspections.

Stipulation 2: Prior to entering port, equipment, supplies, cargo and waste on ships shall be inspected to avoid the introduction of invasive pests into Hawaii and or Wake Island. All vessels shall, prior to arrival to Hawaii or Wake, comply with DOD 4500.9-R, Defense Transportation Regulation Part V. Documentation of such inspection shall be provided upon arrival.

Stipulation 3: At Wake Island, contracted vessel inspectors should be on site at all times during the off loading activities. Inspectors shall conduct visual inspections to help ensure that items are free of any alien species, such as snakes, insects, lizards, rodents, etc., prior to being offloaded. No invasive species shall be brought ashore at any time.

Stipulation 4: State of Hawaii Department of Agriculture, USDA, Customs and Border Patrol (CBP), or Guam Port Authority inspectors shall be given the ability, if requested, to board US Flag vessels to assist with inspection of food stores, cargo, plants, animals, and garbage.

Stipulation 5: The intentional importation of invasive species that might cause damage to or be injurious or detrimental to agriculture, horticulture, forest of the State or to federally protected, endangered, or threatened species of Hawaii or Wake Island, shall be prohibited.

Stipulation 6: Discovery of invasive species or pest sign (feces, urine, carcass, hair, insect frass, plant seeds, dried vegetation; or an actual specimen) during inspections shall result in vessel delays and extended port stays. The delay period shall thus be referred to as the "emergency quarantine". If pest sign or an actual specimen (dead or alive) is discovered aboard the barge or tug or external surface of container or cargo, the vessel operator or contractor awarded barge services shall, at their own cost, carry out a vessel wide emergency quarantine action to last at least four days. The Barge operator or awarded party shall incur all costs associated with delays or fees associated with late departure due to vessel operator inability to keep invasive species off their vessel. It is advised that vessels arriving to the FISC carry out invasive species control measures prior to arriving to the FISC so that delays and additional charges are not absorbed by the contracted party.

Stipulation 7: Emergency Quarantine shall consist of the following actions:

- Mandatory usage of bait stations armed with state and federally approved pesticide or trap, depending on the target in question. The Government shall direct barge operator as to which pesticide and trap is suitable for deployment based on the target in question. Barge operators shall submit their emergency quarantine plan to the Government pest control inspector for review and approval and at any time during the quarantine period the inspector shall be granted access to the vessel(s) to ensure the plan is indeed being completed as written. All applications shall abide by EPA approved label directions.
- Fumigants shall be used if the target in question cannot be eliminated via the usage of other tools.
- After completion of Emergency Quarantine actions, all unsealed cargo shall be inspected for fecal matter and incursions by Government appointed pest control inspectors prior to signing off on the success of emergency quarantine actions.
- On the fourth and final day of the quarantine period, Inspectors appointed by the 611th Civil Engineer Squadron or Detachment 1 Commander, shall inspect the vessel and document the efficacy of the treatment.

Stipulation 8: Contractor shall use deterrent devices to ensure vessel equipment does not provide access to the vessel while attached to dock. Vent and scupper openings shall be protected by backing them up with heavy gauge screening to prevent rats from building nests and or accessing vessel.

Stipulation 9: Vessel operators shall grant FISC, Base Operations Support contractor, and US Air Force personnel access to vessels at all times when docked, prior to departure to Wake Island.

Stipulation 10: Every container bound for wake atoll, regardless of original destination, shall possess one rat trap, one glue board, and one pest off strip (containing the active ingredient dichlorvos) prior to being loaded on any barge. Container exteriors shall be clean and free of vegetation or dirt. Power washers shall be utilized for containers which do not possess clean exteriors.

6.0 INTERCEPTION AND CONTROL

By mandating the deployment of container interception tools as described in Stipulation 10 of Section 5.3, interception of rodents, small reptiles, insects, and other invasive species is possible. The aforementioned interception tools are intended to address species which become stowed away in cargo, vessels, or planes. Given the lengthy voyage aboard the barge, interception tools will be enticing to invasive species which are not intercepted or detected at the FISC. USAF civilian and contracted personnel will need to have access to the Navy managed FISC areas, in order to manage interception tools and detection devices or materials.

7.0 EARLY DETECTION AND RAPID RESPONSE (EDRR)

The eradication records from international and domestic islands do indicate that even with a robust quarantine program (including ample deterrent deployment and efficacy monitoring) incursion (a breach; having got past a barrier) is possible and has occurred. The final stage of biosecurity which is used to eliminate an incursion or re-invasion is rapid response. A Rapid Response Team will need to be established and kept up to date to ensure the containment of an alien species once it has been detected. In some cases, the USAF will rely on already developed response programs for providing training and or guidance during response situations.

Often considered the "second line of defense" after prevention, EDRR is a critical component of any the USAF's invasive species management program. When new invasive species incursions are detected, a prompt and coordinated contamination and eradication response can reduce the environmental and economic impacts (USDA-USFS 2015).

EDRR of new or a reinvasion of invasive species will not only make for a successful biosecurity plan, but will result in lower costs and the utilization of less resources. Properly written contracts for barges and quality assurance will also be key factors for ensuring compliance with a good biosecurity plan occurs; resulting in the most cost efficient program.

Monitoring is the most commonly carried out practice to discover whether or not an incursion has taken place, or a historic action was successful at eliminating the target in question. Track cards, traps, and glue boards also function as detectors and interception tools simultaneously. Wax blocks have been deemed successful for investigating the presence of invasive rodents. This tool has been highly successful for verifying the presence of rodents in both commensal and natural environments and paraffin is sold in 160 degree melting point formulations to allow for its usage in hot environments.

Other detection devices, such as CO2 operated Good-Nature traps were trialed in 2014 by USDA and Colorado State University biologists, but the traps were determined, due to hermit crab populations, to be less effective and not well suited for Wake's outdoor environment. New detection devices and survey methods, aimed at the detection of invasive insects, mammals, and reptiles shall be deployed in 2015, in order to detect the occurrence of species both at cargo and receiving locales.

It is the fear of every biologist to receive word that an incursion has occurred on an island "cleaned" of an invasive species. Rapid response teams must not only identify the incursion, but must act quickly to ensure the target does not give birth, move further away from the inception point, or introduce disease or foreign ectoparasites to an island free of such organisms. Studies have shown the effective nature of rapid response, but failed attempts have been documented which is why the establishment of quarantine, interception, and quality deterrent tools is so vital to a sound biosecurity program and plan. Trained canines have been documented to be effective in the discovery of incursions and elimination of target species. Other forms of rapid response include grid trapping, hand baiting (in accordance with EPA labels), and the establishment of secondary eradication actions (bait station grids). It is a cost exercise to cover large areas, but regardless of the action selected it is has become a standard in the eradication world to ensure that a minimum radial distance of 1 km be used to extend trapping or baiting efforts beyond the point of incursion (Russell 2008). This scale of treatment for trapping or baiting shall also be used for other observed targets, beyond just rodents.

Rapid response kits consist of traps, bait stations, snake sticks, aquariums, flagging and palatable toxic baits; these items are staged at wake atoll in a devoted connex box. The connex box is restricted to environmental staff, ensuring that equipment is not used for other needs. Rapid response training (and re-fresher training) for snakes shall continue to be identified as a requirement for biological staff both on island and sitting remotely in Hawaii. Wake continues to receive barge shipments from Guam, thus this element of the rapid response program is of great concern. As of 2015, only two USAF biosecurity team members (1 civilian / 1 contractor) possess the pre-requisite rapid response training for snake response. The USAF is committed to keeping these two individuals certified with refresher training and if funds are available, increasing the number of trained professionals with the certification as a responder. In 2016, the USAF 611th Natural Resource Project Manager will be attending the DoD Pesticide Applicators Course in order to become a DoD certified pesticide applicator, further increasing the capabilities of the biosecurity program and skill sets deployable during rapid response events.

8.0 BIOSECURITY LANGUAGE

The following language is used by the New Zealand Department of Conservation to define the different elements of biosecurity and applicable stages of a sound plan (Browne 2005).

- 1) <u>Interception:</u> occurs where a pest is detected in a secured area either on the mainland or island, e.g., quarantine store, wharf, helicopter pad, boat, aircraft, or on the island while unpacking, etc. *Implies: picked up outside a barrier.*
- 2) <u>Incursion(s):</u> occur where a pest is detected in the wild on an island or steppingstone island. *Implies:* a breach; having got past a barrier.
- 3) <u>Establishment:</u> implies that enough individuals have been detected that breeding is possible, or evidence of breeding or young is detected.
- 4) <u>Spread:</u> spread implies that the pest has already spread over the island at the time of detection.

- 5) <u>Suspicion of invasion:</u> Suspicion of invasion is used where the level of certainty for a possible pest sighting is from:
- a bird-wreck with possible bites or mauls on it having been recovered;
- a bird-wreck which doesn't necessarily have any bites or mauls on it but from where a pest has been reported in the vicinity; or a second-hand report of a pest on the island.
- 6) Strait: body of water between islands or an island and the mainland.
- 7) <u>Pest:</u> An organism which is not wanted on the island or other biologically significant area. Includes both animals and plants.
- 8) Eradication: Completely remove all living examples of the pest from an island (or operational area).
- 9) <u>Control</u>: Reduce the numbers of a pest on an island (or within an operational area) to a level where their impact is minimised or mitigated, when measured against an indicator species.
- 10) Quarantine: Contain the target pest before it reaches the island (or other secure area).
- 11) <u>Contingency Operation:</u> Containing the target pest once it has arrived on the island (or secure area).
- 12) <u>Biosecurity:</u> Protecting an island (or secure area) from a target pest. (It encompasses both quarantine and contingency operations.)
- 13) Surveillance: Active searching for a target pest; it may not involve killing the pest.
- 14) <u>Neophobia:</u> Fear of new things; reference to rats, cats or other pests experiencing new baits, bait stations or traps within their territory.

9.0 WORKS CITED

Browne, B. and Raewyn Hutchings. 2005. Island Biosecurity Standard Operating Procedure. New Zealand Department of Conservation.

Department of Interior (DOI). 2015. Office of Insular Affairs: Wake Island. http://www.doi.gov/oia/islands/wakeatoll.cfm. Accessed 25 February 2015.

International Union for Conservation of Nature (IUCN). 2008. *Rattus tanezumi*. The IUCN Red List of Threatened Species. Version 2014.3.

International Maritime Organization (IMO). 2015. Biofouling. http://www.imo.org/ourwork/environment/biofouling/Pages/default.aspx. Accessed 25 February 2015.

Kenyon, Jean C., Victor Bonito, and Casey B. Wilkinson. 2013. Characterization of Coral Communities at Wake Atoll in the Remote Central Pacific Ocean. Atoll Research Bulletin No. 600. Smithsonian Institution, Washington, D.C.

National Invasive Species Council (NISC). 2008. 2008-2012 National Invasive Species Management Plan. http://www.invasivespeciesinfo.gov/council/actionc.shtml. Accessed 25 February 2015.

Ogden Environmental and Energy Services Co. Inc. May 2009. Biological Resources Report for Wake Atoll (Draft).

Pacific Rim Conservation (PRC). 2010. Wake Island Biological Monitoring: 23 October to 5 November 2010 Trip Report. Honolulu, Hawaii, USA.

Pacific Rim Conservation (PRC). 2011. Wake Island Biological Monitoring: Final Report March 2011. Honolulu, Hawaii, USA.

Pacific Islands Conservation Research Association (PICRA). 2008. Work plan, monitoring protocol, and sampling designs for seabird monitoring, shorebird monitoring, sea turtle monitoring, vegetation sampling, arthropod Sampling, and rodent population monitoring on Wake Island. PICRA, Newport, OR.

Pacific Islands Conservation Research Association (PICRA). 2009. Data Summary for 2009 biological monitoring on Wake Island. PICRA, South Beach, Oregon, USA.

Pacific Islands Conservation Research Association (PICRA). 2010. 2010 Data Summary and report: biological monitoring on Wake Island. PICRA, Columbia, Missouri, USA.

Rauzon, M.J., and J. Gilardi, 2007. Project Update: Natural Resource Assessment of Wake Island After Feral Cat Eradication and Super Typhoon loke. Marine Endeavors, 4701 Edgewood Ave. Oakland. CA.

Rauzon, M.J., D. Boyle, W.T. Everett, and J. Gilardi. 2008a. The status of the birds of Wake Atoll. Atoll Research Bulletin No. 561. Smithsonian Institution, Washington, D.C.

Rauzon, M.J., W.T. Everett, D. Boyle, L. Bell, and J. Gilardi. 2008b. Eradication of cat at Wake Atoll. Atoll Research Bulletin No. 560. Smithsonian Institution, Washington, D.C.

Russell, J.C., Towns, D.R., and M.N. Clout. 2008: Review of rat invasion biology: implications for island biosecurity. Science for Conservation 286. Department of Conservation, Wellington. 53 p. United States Air Force (USAF). 2008. Environmental Assessment Addressing the Systematic Eradication of Rats From Wake Atoll, 15 AW Hickam AFB 2009.

United States Air Force (USAF). 2012. Integrated Natural Resources Management Plan for Wake Atoll. 15th Civil Engineering Squadron, Environmental Planning Element, 75 H Street, Hickam Air Force Base, Hawaii 96853-5233. September 2008.

United States Department of Agriculture, Animal and Plant Health Inspection Service (USDA-APHIS). 2015. Lacey Act. http://www.aphis.usda.gov/plant_health/lacey_act/. Last Update 12 February 2015. Accessed 25 February 2015.

United States Department of Agriculture, Forest Service (USDA-USFS). 2015. Early Detection and Rapid Response. http://www.fs.fed.us/invasivespecies/earlydetection.shtml. Last Modified 11 March 2014. Accessed 15 June 2015.

United States Department of Agriculture, Natural Resources Conservation Service (USDA-NRCS). 2015. Introduced, Invasive, and Noxious Plants.


.http://plants.usda.gov/java/noxious?rptType=State&statefips=15. Accessed 26 February 2015.

United States Department of the Navy (DoN). 2015. Regional Biosecurity Plan for Micronesia and Hawaii, Vol. 1. Eds. University of Guam and the Secretariat of the Pacific Community.

U.S. Fish and Wildlife Service (USFWS). 1999. Baseline Marine Biological Survey, Peacock Point Outfall and Other Point-Source Discharges, Wake Atoll, Pacific Ocean. Honolulu: U.S. Department of Interior Fish and Wildlife Service.

Zabin, Chela J., Aaron Hebshi, Blu Forman. 2009. Final Report: An investigation of the impacts of rats and rat eradication on intertidal benthic communities on Wake Island.

APPENDIX A DEPARTMENT OF DEFENESE FOREIGN CLEARANCE GUIDE



Last Modified: 16-Mar-15

<u>General Entry Requirements</u> | <u>Aircraft Entry Requirements</u> | <u>Personnel Entry Requirements for Official Travel</u> | <u>Personnel Entry Requirements for Leave Travel</u> | <u>Maritime Entry Requirements</u> | <u>Travel</u> Information

SECTION I: GENERAL ENTRY REQUIREMENTS

A. IDENTIFICATION CREDENTIALS FOR OFFICIAL TRAVEL

- 1. Not applicable.
- 2. Consult Section <u>III</u>, below, to ensure compliance with requirements for notification and Theater Clearance.

B. IDENTIFICATION CREDENTIALS FOR LEAVE TRAVEL

- 1. Not applicable.
- 2. Consult Section <u>IV</u>, below, to ensure compliance with any requirements for Country Clearance, Theater Clearance, and Special Area Clearance (if required).

C. IMMUNIZATIONS AND OTHER MEDICAL REQUIREMENTS

1. For DoD immunization requirements and sources of additional information on immunization, see the <u>Foreign Clearance Manual</u>, C3.1.3 and C3.2.3.

D. IMMIGRATION, CUSTOMS, OR QUARANTINE INSPECTIONS

- 1. Pets are not permitted on Wake Island.
- 2. A rodent eradication effort was conducted in May 2012 and a heightened level of biosecurity to inhibit rodent re-invasion has been implemented. As a result, all cargo entering Wake Island, regardless of origin, is subject to inspection by USAF-appointed inspector at point of departure and upon arrival. Direct inquires associated with invasive species and shipment requirements to the Wake Island Installation Commander via Base Operation at BaseOperations2@wakeisland.net.

E. UNIFORM REQUIREMENTS

1. Not applicable.

F. OTHER

1. None reported.

SECTION II: AIRCRAFT ENTRY REQUIREMENTS

A. CLEARANCE REQUIREMENTS

NOTE 1: Until further notice, USAF use of Wake Island is restricted to contingency operations, emergency diverts, and flights in direct support of activities on the island.

- 1. Blanket Clearances: None.
- 2. One-Time Clearances.
 - a. Prior permission required (PPR). PPR request procedures and island limitations are published in DoD FLIP Area Planning (AP-3) Pacific-Australia, Antarctica (Oakland FIR-Wake Island).
 - b. Wake Island is closed to non-US government aircraft.

B. LEAD-TIME AND VALIDITY

- 1. Lead-time: 14 days.
- 2. Clearance valid for: Unstated. For additional information, contact the USDAO.

C. CONTENT OF CLEARANCE REQUEST

1. Not required.

D. ROUTE, FLIGHT, AND OTHER OPERATIONAL INFORMATION

 Wake Island is currently Day Visual Flight Rules (VFR) only (no lights) due to runway construction.

E. AIRPORTS

1. Enter and depart.

Wake Island/Wake Island Airfield (PWAK)

- 2. Additional airport information.
 - a. Unit mission planners and/or aircrews should refer to the Defense Logistics Agency (DLA) Energy <u>AIR Card System website</u> (Agree with the "Usage Alert" statement by clicking "I agree"; then click on the "FBO Locator" menu on the upper right-hand side of the webpage) for available fuel contract merchants who accept the AIR Card for fuel and/or ground services. Every effort will be made to purchase fuel from the designated contract merchants. Any local merchant that accepts the AIR Card may be used for ground-handling services.
 - b. Wake Island airfield is in very limited operations (VLO) status. POL servicing is available (JP-5 only) for emergency recoveries, island resupply flights, and contingency operations. No aircraft maintenance is available.
 - c. The airfield on Wake Island operates Tuesday through Saturday 0730-1730 local time. Funding and approvals of other periods requires advance approval and issue of PPR.

SECTION III: PERSONNEL ENTRY REQUIREMENTS FOR OFFICIAL TRAVEL

NOTE 1: In September 2013, US Pacific Command issued the following <u>liberty policy</u> for Service members traveling on temporary duty orders and liberty in the US Pacific Command AOR outside of the United States and its territories. To ensure widest dissemination, travelers are required to acknowledge that they have read the policy when completing the TT/IATP entry.

NOTE 2: US Air Force (USAF) personnel, to include reserve and Air National Guard, must read and understand the additional Commander, <u>PACAF (COMPACAF) requirements</u> while on TDY and/or liberty (pass/leave) in the USPACOM area of responsibility.

A. CLEARANCE REQUIREMENTS

1. Notification of visit to Wake Island.

- a. Because Wake Island is US territory, Country Clearance is not required. However, DoD and DoD-sponsored travelers must request entry authorization (EA).
 - (1) Submit all clearance requests (classified and unclassified) via the Aircraft and Personnel Automated Clearance System (APACS).
- 2. Theater Clearance.
 - a. Theater Clearance is NOT required.
 - b. TT/IATP is highly recommended so PACOM can provide traveler with emergency information (i.e., earthquake, tsunami, volcano, riot, political unrest, etc.).
 - c. SERE 100 and ISOPREP are NOT required. However, to complete the TT/IATP, travelers will need to insert a valid date Use 1 January of the current year.
- 3. Special Area Clearance.
 - a. Special Area is not required.
- 4. Aircrew do not require Personnel Clearance. However, passengers must request Personnel Clearance.
- 5. The Personnel Clearance requirements in this section apply to official travel only. Refer to Section <u>IV</u>, below, for leave travel. Submit all clearance requests (classified and unclassified) via the Aircraft and Personnel Automated Clearance System (APACS). Note: To avoid delays and EXPEDITE APACS processing, complete Travel Tracker/Individual Anti-Terrorism Plan (TT/IATP) before submitting APACS and enter TT/IATP Entry # in the "Traveler" tab of the APACS request.

B. LEAD-TIME

1. Not applicable.

C. CONTENT OF CLEARANCE REQUEST

- 1. Prepare and submit the clearance request automatically with APACS at https://apacs.dtic.mil or if classified, https://apacs.dtic.smil.mil.
- 2. Theater-specific information for inclusion in the "Theater Specific Information" field under "Country Information" on the "Itinerary" tab in APACS: None.
- 3. Country-specific information for inclusion in the "Country Specific Information" field under "Country Information" on the "Itinerary" tab in APACS: None.
- 4. If the Travel Clearance Request is classified, include paragraph markings and downgrade instructions to ensure timely processing. See the <u>Foreign Clearance Manual</u>, Figure C3.F1_.
- 5. If personal information is required (e.g., Social Security number, birthplace), include the marking "Personal Data Privacy Act of 1974."

SECTION IV: PERSONNEL ENTRY REQUIREMENTS FOR LEAVE TRAVEL

NOTE 1: In September 2013, US Pacific Command issued the following <u>liberty policy</u> for Service members traveling on temporary duty orders and liberty in the US Pacific Command AOR outside of the United States and its territories. To ensure widest dissemination, travelers are required to acknowledge that they have read the policy when completing the TT/IATP entry.

NOTE 2: US Air Force (USAF) personnel, to include reserve and Air National Guard, must read and understand the additional Commander, <u>PACAF (COMPACAF) requirements</u> while on TDY and/or liberty (pass/leave) in the USPACOM area of responsibility.

A. CLEARANCE REQUIREMENTS

- 1. Clearance not required.
- 2. Theater Clearance.
 - a. Theater Clearance is NOT required.
 - b. TT/IATP is highly recommended so PACOM can provide traveler with emergency information (i.e., earthquake, tsunami, volcano, riot, political unrest, etc.).

- c. SERE 100 and ISOPREP are NOT required. However, to complete the TT/IATP, travelers will need to insert a valid date Use 1 January of the current year.
- 3. See IDENTIFICATION CREDENTIALS FOR LEAVE TRAVEL requirements in Section J.B..
- 4. See IMMUNIZATIONS AND OTHER MEDICAL REQUIREMENTS in section <u>I.C.</u>.
- 5. See IMMIGRATION, CUSTOMS, OR QUARANTINE INSPECTION in section .I.D..
- 6. See OTHER general requirements in section J.F..

B. LEAD-TIME

1. Not applicable.

C. CONTENT OF CLEARANCE REQUEST

1. Not applicable.

SECTION V: MARITIME ENTRY REQUIREMENTS

A. CLEARANCE REQUIREMENTS

1. No information provided.

B. LEAD-TIME AND VALIDITY

1. No information provided.

C. ADDRESSES FOR CLEARANCE REQUESTS

1. No information provided.

Action:

Info:

D. CONTENT OF CLEARANCE REQUEST

1. No information provided.

E. NAVIGATION AND OTHER OPERATIONAL INFORMATION

1. No information provided.

F. OTHER

1. No information provided.

SECTION VI: TRAVEL INFORMATION

A. STATE DEPARTMENT TRAVEL ADVISORIES

- 1. Travel Warnings: None.
- 2. Travel Alerts: None.
- 3. The DoS Bureau of Consular Affairs posts Country Specific Information Sheets as well as Travel Warnings and Travel Alerts at http://travel.state.gov.

B. AMERICAN EMBASSY

1. Location:

- a. Wake Island is an unincorporated US territory administered by the Department of the Air Force. Activities on Wake Island are conducted by a BOS Contractor.
- 2. Telecommunications Contact Information:
 - a. Phone:
 - (1) DSN 315-424-2000.
 - (2) COMM 808-424-2000.
- 3. Hours: The offices on Wake Island are staffed 24 hours a day.
- 4. Mailing Address: DET 1, 15AW/CC

APO AP 96518

5. Holidays: Wake Island observes all US holidays except Presidents' Day and Columbus Day. Wake Island also celebrates Wake Island Day (22 March) and the King of Thailand's birthday. In order to sync with US Holidays, all Friday holidays are celebrated on Saturday and all Monday Holidays are celebrated on Tuesday. Weekday holidays such as Thanksgiving are celebrated as they fall.

C. TIME CONVERSION

- 1. Local Standard Time is Z + 12.
- 2. Wake Island does not observe Daylight Savings Time.

D. CUSTOMS REGULATIONS

1. Not applicable.

E. HEALTH PRECAUTIONS

- TRICARE eligible personnel (including eligible family members) requiring overseas emergency
 medical care, should contact the nearest TRICARE International SOS assistance center via the
 following website: http://www.tricare-overseas.com/ContactUs/default.htm. Select the applicable
 country from the drop-down menu for the International SOS assistance center name and 24-hour
 phone number.
- 2. Medical support on the island is severely limited. Emergent care and a limited pharmacy is available, but there is no flight surgeon, dental care, or pediatric healthcare.
- 3. Medical Travel Insurance: All personnel (other than uniform military and civilian expeditionary workforce members) deploying, assigned, attached, or TAD/TDY to Wake Island, to include contract personnel not specifically authorized DoD aeromedical evacuation through their contract, are highly encouraged to have either company provided or private medical travel insurance that specifically covers international healthcare and international medical evacuation services. Non-uniform personnel should complete _DD Form 2569_ and bring both this form and proof of insurance with them when traveling to Wake Island. DoDI 6025.23 and DoDI 4515.13R contain specific details regarding the limitations of aeromedical evacuation on non-DoD healthcare beneficiaries. Failure to obtain the appropriate insurance may result in the member being held financially liable for any DoD provided healthcare or aeromedical evacuation expenses.
- 4. While there are no mosquitoes found on Wake Island, precautions should still be taken to prevent insect bites. Wasps, centipedes, scorpions and rats should be avoided.

F. CURRENCY INFORMATION

1. The national currency is the United States Dollar (USD).

G. CLOTHING RECOMMENDATIONS

1. None reported.

H. TRANSIENT ACCOMMODATIONS

Billeting for RON personnel is available on a limited basis with prior coordination and approval
from Site Manager, Wake Island. Billeting, food services, ground transport, and medical services
are austere and severely limited. No off-base quarters are available. No common service support
is available; all services are rendered on a cash and credit card (VISA) basis. Shortage of billets
often requires doubling-up of RON personnel.

I. TRAVEL PRECAUTIONS AND INFORMATION

1. Force Protection Condition (FPCON) levels can be viewed via the SIPRNET Joint Risk Assessment Management Program (JRAMP) site via http://jramp.smil.mil.



Disclaimer: This site is intended for the use of the U.S. Government only. Do not reproduce or distribute the content of this site to a wider audience without coordination with the information owner and your unit public affairs office. Information from this server resides on a domain restricted computer system funded by the Department of Defense. This system and related equipment are intended for the communication, transmission, processing and storage of U.S. Government information. These systems and equipment are subject to monitoring to ensure proper functioning, to protect against improper or unauthorized use or access, and to verify their presence or performance of applicable security features or procedures, and for other like purposes. Anyone using this government system must be an authorized user and expressly consents to administrative monitoring at all times. Such monitoring may result in the acquisition, recording and analysis of all data being communicated, transmitted, processed or stored in this system by a user. If monitoring reveals evidence of possible criminal activity, such evidence may be provided to appropriate law enforcement officials. Unauthorized attempts to upload information or change information on this service are strictly prohibited and may be punishable under the Computer Fraud and Abuse Act of 1986. If you are not an authorized user or do not consent to monitoring, exit this system now.

APPENDIX B

US PACIFIC COMMAND DEFENSE TRANSPORTATION REGULATIONS_ PART V_ WAKE ISLAND

CHAPTER 511 UNITED STATES PACIFIC COMMAND (USPACOM)

USPACOM Defense Transportation Regulation

CC. WAKE ISLAND

1. Passengers. See the DOD Foreign Clearance Guide available at https://www.fcg.pentagon.mil/. From the left column select Pacific, South Asia, then Wake Island.

2. Cargo.

- a. All cargo entering Wake Island, regardless of origin, is subject to inspection by a US Air Force (USAF)-appointed inspector at point of departure as well as upon arrival. A rodent eradication was accomplished in May 2012 and a heightened level of bio-security to inhibit rodent reinvasion was implemented. The 611th Civil Engineer Squadron (CES) is the lead military POC for issues associated with invasive species and inspection issues. Inquiries associated with invasive species issues particular to Wake Island and shipment requirements to prevent transport of invasive species to the island will be directed towards the Wake Island installation CDR via Base Operations at BaseOperations2@wakeisland.net. All incoming cargo will meet the requirements of the United States Department of Agriculture, Natural Resources Conservation Service-Hawaii Invasive Species List. This list can be located at
 - (http://plants.usda.gov/java/noxious?rptType=State&statefips=15).
- b. Military shippers will ensure that:
 - (1) Cargo descriptions are complete and accurate.
 - (2) Container packing lists will be in or attached to each container. The USAF requires a container packaging list for all containers. USAF inspectors may also conduct a physical inspection of the selected containers which are sealed with a Customs Seal and delivered to the consignee. These containers are not to be opened until they reach their final destination or unless a USAF inspector is present.
 - (3) Advanced copies of the container packing list and the USAF Wake Island Vessel/Aircraft Rodent Pre-departure Inspection Forms are sent to the Wake Island Base Operations at BaseOperations2@wakeisland.net. A copy of the USAF Wake Island Vessel/Aircraft Rodent Pre-departure Inspection Form can be obtained from the Wake Base Operations, the 611th Natural Resources Program Manager, and/or the vessel government contracting officer.
 - (4) All vessels destined for Wake will have rat guards on board for immediate deployment upon docking at Wake.
- c. All cargo staging areas where equipment and supplies destined for Wake are held will show documented proof that the facilities have rodent control operations in place throughout the facility. Facilities will be maintained rodent free by continually deploying a network of the following tools: glue boards, snap traps, and anticoagulant baits in tamper proof stations (baits that fluoresce under UV light are recommended - see URL: http://www.belllabs.com/product_details/united-states-pestcontrol-contrac-with-lumitrack). The spacing of traps and stations will encompass the entire facility. These measures are required at each facility storing equipment that is destined for shipment to Wake Island. Facility pest management contracts will include a quarterly report that will be submitted to the 611th CES, Natural Resources Program Manager, in order to ensure the equipment and supplies came from a facility with an ongoing pest control operation. The reports from pest control contracts will display the type of rodent control in place, the frequency of baiting,

density of traps and trap results. The Wake Island CDR can prohibit the opening of containers or other cargo, if there is no documentation showing that the origin activity has an ongoing pest control program. Contact the 611th CES, Natural Resources Manager, for further information (907-552-0788) or Wake Island Base Operations (808-424-2222).

- d. In the event that cargo destined for Wake is discovered to be contaminated with an invasive species (i.e., rodents, snakes, insects) after departure from point of origin, the pilot or captain will isolate the package or container, and refrain from offloading the item on Wake. The pilot or captain will immediately contact Wake Base Ops (DSN: 315-424-2222 or Commercial: 808-424-2222) and alert them to the presence of an invasive species on the vessel or aircraft. This notification will activate the Wake Island rodent rapid response team.
- e. Vessel operators will ensure that during loading operation at the location of origin all mooring lines are protected with rat guards and baited snap traps are deployed at each line exit and tie off point. For areas of high activity, baited snap traps will be placed inside a protected station called a "bait station" to avoid accidental triggers.
- f. All containers regardless of size will have one baited glue board and one baited snap trap inside of each container prior to sealing. Contract language will include this requirement. Contract language will also include the purchase of these detection devices and supplies (snap traps, glue boards, rat attractant, and/or bait).
- g. Vessels or aircraft originating from Guam destined for Wake will display documented proof of equipment and vessel/aircraft inspection with USDA canine prior to unloading equipment on Wake Island. This inspection is required to ensure BTS are not contained within shipments, aircraft, or vessels. This USDA BTS inspection requires advanced coordination with the Guam USDA, Wildlife Services at 671 366 -3886 or 671 635-4400. The Guam USDA inspector will provide the vessel or aircraft operator with a letter of verification, this letter of verification is to be submitted to the Wake Island Base Operations at BaseOperations2@wakeisland.net prior to the vessel or aircraft arrival at Wake.
- h. During loading operations at origin, any box, cargo, or container showing signs of infestation (feces, chew marks, urine scent, hair) will be pulled out of the shipment and placed in an isolated area and thoroughly inspected prior to being placed back in the shipment.
- 3. <u>Personal Property</u>. See the PPCIG at https://tops.ppcigweb.sddc.army.mil/ppcig/menu/home/warning.do. Select Query CG tab, select County Instructions tab, at the Country drop down box under Custom Selection, select Wake Island, submit. Click on the detail icon on the upper right hand side to review shipping requirements.

Information depicted on http://www.transcom.mil/dtr/part-v/dtr part v 511.pdf > accessed 16 June 2015

APPENDIX C

US AIR FORCE WAKE ISLAND VESSEL AIRCRAFT RODENT PRE-DEPARTURE INSPECTION FORM

USAF Wake Island Vessel/Aircraft Rodent Pre-Departure Inspection Form

Inspectors Name/ Agency:
Email / Contact #:
Vessel/Aircraft:
Origin:
Estimated Date and Time of Arrival to Wake Island:
Date Cargo Inspection Occurred:
Date Vessel/Aircraft Inspection Occurred:
Pre-Departure Checklist (Yes/No/Not Applicable):
1) Visual inspection of all cargo for rodent sign (sign - feces, chew marks, holes in cardboard, food piles, strong urine scent)
2) Rodent Control Devices Deployed to cargo staging areas #Rodenticide Baited Stations within staging area (Type of Chemical Compound & Commercial Name) #Snap traps #Glue Boards
3) Maps depicting the location of traps or control devices affixed to this form
4) Functional Rat Guards aboard vessel and crew notified of immediate usage upon arrival to Wake
5) Pre-departure crew notification of Wake Defense Transportation Regulation and steps to implement Rodent Rapid Response in the event of a rodent sighting
6) Cargo identified as infested prior or during loading Unique Identification of Cargo or Manifest # (ie. palletized, boxed, breakbulk)
7) Was contaminated cargo loaded onto vessel/aircraft
8) Has Wake Island Base Ops and 611 CES Environmental been contacted regarding potential infested cargo identified during loading

<u>The following recommendations are provided for updating the October 2012 Wake Island Biosecurity Management Plan:</u>

- Update Appendix B with the 24 October 2013 Defense Transportation Regulation Part IV – Department of Defense Customs and Border Clearance Policies and Procedures.
- Add the following note following the fifth bullet in Section 3.2 (Requirements of the 2009 Environmental Assessment for Addressing the Systematic Eradication of Non-Native Rodents from Wake Atoll):

Note: The 2012 rat eradication was not successful. The Asian house rat was successfully eradicated, but the Polynesian house rat was not and their population has rebounded. Ongoing efforts to control the rat, including the use of bait stations, are being implemented. Efforts are being made to control the rat population in and around the commensal and marina areas; however these efforts have been very localized with the primary focus on biosecurity as well as health and safety. An approach for a follow-on eradication effort is being developed and evaluated for implementation.

- Throughout the document: Define acronyms when they are first used in the text.
- In Section 4.1 Air: Change the first sentence in the first paragraph to: Air transportation guidelines have been created to ensure that all pilots, loadmasters, and flights transiting through Wake are aware of the ongoing efforts to eradicate rats on the atoll.
- In Section 4.1 Air: In the second to last sentence of the first paragraph insert the following text: A stock of d-Phenothrin aerosol should be available in the Pest Management storage for aircraft disinfection if it is determined to be necessary, as required by the DTR and FCG.
- In section 4.2 in the second sentence of the first paragraph add: No Pest Strips.
- In Section 5.2 Prescreening: Add a bullet after bullet # 4 stating: All closed containers should include two No Pest Strips (20% dichlorvos).
- In Section 5.2 Prescreening: Add a bullet after bullet # 7 (7 after adding the bullet for No Pest Strips) stating:

DEPARTMENT OF THE AIR FORCE



PACIFIC AIR FORCE

JAN 17 2013

MEMORANDUM FOR RECORD

FROM: 611 ASG/CC

SUBJECT: 2012 Wake Island Biosecurity Management Plan

- 1. In accordance with Executive Order (EO) 13112, for the prevention and introduction of invasive species, the 611th Air Support Group is pleased to provide this Wake Island Biosecurity Management Plan.
- 2. The spread of invasive species is now recognized as one of the greatest threats to the ecological and the economic well-being of the planet according to the International Maritime Organization. An invasive species is defined by EO 13112 as a species whose introduction has caused or may cause harm to environmental or human health (National Invasive Species Council, 2008). This biosecurity plan has been created to help the Air Force carry out their responsibilities for the prevention, rapid response and control of non-native species on Wake Island. As global commerce, trade, and travel continue to exist and evolve, so will the need and policies of biosecurity management.
- 3. Please direct any questions regarding this subject matter to our Natural Resources Program Manager, Mr. Matthew T. Moran at (907) 552-0788 or matthew.moran.3@us.af.mil.

ROBYN M. BURK, Colonel, USAF

Commander

4 Attachments:

- 1. Wake Island Biosecurity Management Plan
- 2. Appendix A, DoD Foreign Clearance Guide
- 3. Appendix B, USPACOM Defense Transportation Regulation Part V Wake Island
- 4. Appendix C, USAF WI Vessel-Aircraft Rodent Pre-departure Inspection Form

THE END

12455-16 (05-25-2011

Appendix G. FIFRA Section 3 Labels for Alternative Rodenticides



UNITED STATES ENVIRONMENTAL PROTECTION AGENCY WASHINGTON, D.C. 20460

OFFICE OF CHEMICAL SAFETY AND POLLUTION PREVENTION

John Lublinkhof Bell Laboratories, Inc. 3699 Kinsman Blvd. Madison, WI 53704 NOTIFICATION MAY 2 5 2011

Subject:

Notification remove "Triple Rinse (or equivalent), then" from the Container

Handling Statement per Pesticide Registration Notice 98-10

EPA Registration No. 12455-16 Submission Date: May 9, 2011

Decision: D448899

Dear Mr. Lublinkhof:

The Agency is in receipt of your Application for Pesticide Notification under Pesticide Registration Notice (PRN) 98-10 dated May 9, 2011 for product EPA Reg No. 12455-16. The Registration Division (RD) has conducted a review of this request and finds that the action requested falls within the scope of PRN 98-10. The label submitted with the application has been stamped "Notification" and will be placed in our records. If you have any questions, please contact Jessica Rogala at (703) 347-0263 or via email at rogala.jessica@epa.gov. Thank you for your cooperation in this matter.

Sincerely,

Jéssica Rogala

Environmental Protection Specialist Insecticide-Rodenticide Branch Registration Division (7505P)

Togola

\$EPA	on Agency		Registra Amend Other		OPP Identifier Number	
	Application	on for Pesticide - 5	ection	11		-
1. Company/Product Number 12455-16		EPA Product Manager Rosanna Louie-Juzwiak		3. Proposed Classification ✓ None Restricted		
4. Company/Product (Name ZP Tracking Powder	o)	PM# 7				
Bell Laboratories, Inc. 3699 Kinsman Blvd. Madison, WI 53704	pplicant (Include ZIP Code) is is a new address	The state of the s	uct is si			FIFRA Section 3(c)(3) mposition and labeling
		Section - II	10		_	
	n below. onal page(s) if necessary. (For section		Explain	below.		
	ng change per PR Notice 98-10. e statement has been deleted pe					
following portion of the	statement has been deleted pe	er EPA decision: "Triple				
following portion of the sentence with "Offer	e statement has been deleted pe					
following portion of the sentence with "Offer 1. Material This Product W Child-Resistant Packaging Yes No * Certification must	e statement has been deleted pe	Section - III Water Soluble Packaging Yes No. If "Yes" No.	rinse (d	2. Type of		Begin the new
following portion of the sentence with "Offer 1. Material This Product W Child-Resistant Packaging Yes No * Certification must be submitted 3. Location of Net Contents	statement has been deleted per" What Packaging Yes No If "Yes" Unit Packaging wgt. No. per container	Section - III Water Soluble Packaging Yes No. If "Yes" No.	rinse (d	2. Type of	Container Metal Plastic Glass Paper Other (S	Begin the new
following portion of the sentence with "Offer 1. Material This Product W Child-Resistent Packaging Yes No * Certification must be submitted 3. Location of Net Contents	Statement has been deleted per" Unit Packaging Yes No. per Container Yes Size(s) Ref	Section - III Water Soluble Packaging Yes No If "Yes" No. Package wgt cont tail Container	rinse (d	2. Type of	Container Metal Plastic Glass Paper Other (S	Begin the new
following portion of the sentence with "Offer 1. Material This Product W Child-Resistent Packaging Yes No * Certification must be submitted 3. Location of Net Contents Label	Statement has been deleted per " Till Be Packaged In: Unit Packaging Yes No If "Yes" Unit Packaging wgt. Solve Information A. Size(s) Ref Container S Affixed to Product Uithog Paper	Section - III Water Soluble Packaging Yes No If "Yes" No. Package wgt cont tail Container	per ainer	2. Type of	Container Metal Plastic Glass Paper Other (S	Begin the new
following portion of the sentence with "Offer 1. Material This Product W Child-Resistant Packaging Yes No * Certification must be submitted 3. Location of Net Contents Label Label 6. Manner in Which Label is	Statement has been deleted per " Till Be Packaged In: Unit Packaging Yes No If "Yes" Unit Packaging wgt. Solve Information A. Size(s) Ref Container S Affixed to Product Uithog Paper	Section - III Water Soluble Packaging Yes No If "Yes" No. Package wgt cont tail Container graph glued iled Section - IV	per ainer	2. Type of	Container Metal Plastic Glass Paper Other (S	pecify)

Director of Regulatory Affairs

5. Date

May 6, 2011

both under applicable law.

2. Signature

4. Typed Name

John Lublinkhof

21166

acker!

Continuation of Section II, EPA Form 8570-1

This notification is consistent with the provisions of PR Notice 98-10 and EPA regulations at 40 CFR 152.46, and no other changes have been made to the labeling or the confidential statement of formula of this product. I understand that it is a violation of 18 U.S.C. Sec. 1001 to willfully make any false statement to EPA. I further understand that if this notification is not consistent with the terms of PR Notice 98-10 and 40 CFR 152.46, this product may be in violation of FIFRA and I may be subject to enforcement action and penalties under sections 12 and 14 of FIFRA.

RESTRICTED-USE PESTICIDE

Due to acute oral, acute dermal and primary dermal irritation toxicity.

For retail sale to and use only by Certified Applicators or persons under their direct supervision and only for those uses covered by the Certified Applicator's Certificate.

ZP®

Tracking Powder

For Indoor Use Only

KILLS HOUSE MICE

ACTIVE INGREDIENT:

Zinc Phosphide (CAS #1314-84-7)10%

INERT INGREDIENTS:.....90%

TOTAL 100%

DANGER – POISON PELIGRO



FIRST AID

Have the product container or label with you when calling a poison control center or doctor or going for treatment. You may also contact 1-877-854-2494 for emergency medical treatment information. If you experience signs and symptoms such as nausea, abdominal pain, tightness in chest, or weakness, see a physician immediately. For information on pesticide products (including health concerns, medical emergencies, or pesticide incidents), call the National Pesticide Information Center at 1-800-858-7378.

IF SWALLOWED:

- Call a poison control center or doctor immediately for treatment advice or transport the patient to the nearest hospital.
- · Do not drink water.
- Do not administer anything by mouth or induce vomiting unless told to do so by the poison control
 center or doctor.

IF ON SKIN OR CLOTHING:

- Take off contaminated clothing.
- Rinse skin immediately with plenty of water for 15 20 minutes.
- · Call a poison control center or doctor for treatment advice.

IF INHALED:

- · Move person to fresh air.
- If person is not breathing, call 911 or ambulance, then give artificial respiration, preferably mouth-to-mouth, if possible.
- Call a poison control center or doctor for further treatment advice.

TREATMENT FOR PET POISONING

If animal eats bait, call veterinarian at once.

NOTE TO PHYSICIAN OR VETERINARIAN

Contains the phosphine-producing active, Zinc Phosphide. Probable mucosal damage may contraindicate the use of gastric lavage. For animals ingesting bait and/or showing poisoning signs, induce vomiting by using hydrogen peroxide. Sodium bicarbonate can be given orally to neutralize the stomach acidity. The stomach and intestinal tract can be evacuated, oxygen administered and cardiac and circulatory stimulants given.

NET WEIGHT: 4 oz. - 25 lb.

Manufactured by:

Bell Laboratories, Inc. 3699 Kinsman Blvd. Madison, WI 53704 U.S.A.

EPA Reg. No.: 12455-16 EPA Est. No.: 12455-WI-1

DIRECTIONS FOR USE

It is a violation of Federal law to use this product in a manner inconsistent with its labeling.

READ THIS LABEL: Read this entire label and follow all use directions, restrictions and precautions.

USE RESTRICTIONS:

- Do not apply this product in a way that will contact workers or other persons, either directly or through drift.
- Only protected handlers may be in the area during application.
- Keep all other persons out of the treated area during application.
- Do not apply by any method, to any pest, or to any site not specified on this label.
- This product may only be used for the control of house mice (Mus musculus) inside homes, industrial and agricultural buildings, and similar man-made structures. The only exception is that the product may also be dusted from the outside of the building into structural voids.
- Apply only in locations inaccessible to children, pets, or domestic animals.
- Do not place bait near or inside ventilation duct openings.
- If using this product in agricultural buildings where livestock feeds are stored, or in commercial food service, food manufacturing or food processing establishments, limit treatments to concealed, inaccessible places such as spaces between floors and walls. Do not apply tracking powder along walls, in corners, or in open floor area of rooms in which food or feed is handled or stored. Do not apply ZP TRACKING POWDER in areas where there is a possibility of contaminating water, food, feedstuffs, food or feed handling equipment, or milk or meat handling equipment or surfaces that come in direct contact with food.

APPLICATION DIRECTIONS:

SELECTION OF TREATMENT AREAS: Determine dry, acid-free areas where house mice will most likely pick up ZP TRACKING POWDER on their feet or fur and ingest it during grouming. Generally, these areas are along walls, by gnawed openings, in corners and concealed places, in spaces between floors and walls, or in locations where house mice or their signs have been observed. Remove goods

G-5

piled directly on floor and place on skids. Use boxes or other obstacles to force house mice to travel through constricted areas. When using this product in homes, only treat in concealed, inaccessible places such as spaces between floors and walls.

Evenly sprinkle 3 to 6 grams by lightly agitating spoon (one to two level teaspoonful amounts) of ZP TRACKING POWDER in approximately 3 by 24 inch patches. Using a hand-powered duster, dust into wall voids and spaces between floors. While wearing waterproof gloves, where accessible, collect and dispose of all dead animals. Maintain ZP Tracking Powder in treated areas for seven days or until fresh signs of mouse activity cease to appear. Clean up any powder that is accessible and dispose of in accordance with disposal directions.

PRECAUTIONARY STATEMENTS

HAZARDS TO HUMANS AND DOMESTIC ANIMALS

Fatal if swallowed. Fatal if absorbed through the skin. Causes skin burns. Harmful if inhaled. Do not get in eyes, on skin or on clothing. Avoid breathing dust. Any person who retrieves carcasses or unused bait following of this product must wear waterproof gloves.

Personal Protective Equipment (PPE)

All handlers, including loaders and applicators must wear:

- · Coveralls, long-sleeved shirt and long pants.
- · Chemical resistant shoes plus socks.
- Waterproof gloves
- When mixing and loading, wear a chemical resistant apron.
- When cleaning equipment, wear a chemical resistant apron.

User Safety Requirements

Follow manufacturer's instructions for cleaning/maintaining PPE. If no such instructions for washables, use detergent and hot water. Keep and wash PPE separately from other laundry. Wash the outside of gloves before removing. Remove PPE immediately after handling this product.

User Safety Recommendations

- Wash hands thoroughly with soap and water before eating, drinking, chewing gum, using tobacco or using the toilet.
- Remove clothing/PPE immediately if pesticide gets inside. Then wash thoroughly and put on clean clothing.
- Remove PPE immediately after handling this product. Wash the outside of gloves before removing. As soon as possible, wash thoroughly and change into clean clothing.

ENVIRONMENTAL HAZARDS

This product is extremely toxic to birds, fish and other wildlife. Dogs, cats and other animals might be poisoned if they feed upon animals that have eaten this bait. Do not contaminate water when disposing of equipment wash water or rinsate.

STORAGE AND DISPOSAL

Do not contaminate water, food or feed by storage or disposal.

Pesticide Storage: Store only in original container in a cool, dry place inaccessible to children and pets. Keep containers closed and away from other chemicals.

Pesticide Disposal: Wastes resulting from the use of this product may be placed in trash or delivered to an approved waste disposal facility.

Container Handling: Nonrefillable container. Do not reuse or refill this container. [Plastic]: Offer for recycling or reconditioning; or puncture and dispose of in a sanitary landfill. [Paper]: Dispose of empty container by placing in trash, at an approved waste disposal facility or by incineration.

DISCLAIMER: To the extent consistent with applicable law, seller makes no warranty, expressed or implied, concerning the use of this product other than indicated on the label. To the extent consistent with applicable law, buyer assumes all risk of use and/or handling of this material when such use and/or handling is contrary to label instructions.

050611



UNITED STATES ENVIRONMENTAL PROTECTION AGENCY WASHINGTON, DC 20460

OFFICE OF CHEMICAL SAFETY AND POLLUTION PREVENTION

December 13, 2019

Jennifer Klika Regulatory Affairs Manager Bell Laboratories, Inc. 3699 Kinsman Blvd. Madison, WI 53704

Subject: Label Amendment – Revision of Restricted Use box to remove sale to state

natural resource agencies

Product Name: Ditrac D-50 Pellets EPA Registration Number: 12455-147

Application Date: 11/04/2019 Decision Number: 557964

Dear Ms. Klika:

The amended label referred to above, submitted in connection with registration under the Federal Insecticide, Fungicide and Rodenticide Act, as amended, is acceptable. This approval does not affect any conditions that were previously imposed on this registration. You continue to be subject to existing conditions on your registration and any deadlines connected with them.

A stamped copy of your labeling is enclosed for your records. This labeling supersedes all previously accepted labeling. You must submit one copy of the final printed labeling before you release the product for shipment with the new labeling. In accordance with 40 CFR 152.130(c), you may distribute or sell this product under the previously approved labeling for 18 months from the date of this letter. After 18 months, you may only distribute or sell this product if it bears this new revised labeling or subsequently approved labeling. "To distribute or sell" is defined under FIFRA section 2(gg) and its implementing regulation at 40 CFR 152.3.

Should you wish to add/retain a reference to the company's website on your label, then please be aware that the website becomes labeling under the Federal Insecticide Fungicide and Rodenticide Act and is subject to review by the Agency. If the website is false or misleading, the product would be misbranded and unlawful to sell or distribute under FIFRA section 12(a)(1)(E). 40 CFR 156.10(a)(5) list examples of statements EPA may consider false or misleading. In addition, regardless of whether a website is referenced on your product's label, claims made on the website may not substantially differ from those claims approved through the registration process. Therefore, should the Agency find or if it is brought to our attention that a website contains false or misleading statements or claims substantially differing from the EPA approved registration, the website will be referred to the EPA's Office of Enforcement and Compliance.

Your release for shipment of the product constitutes acceptance of these conditions. If these conditions are not complied with, the registration will be subject to cancellation in accordance

Page 2 of 2 EPA Reg. No. 12455-147 Decision No. 557964

with FIFRA section 6. If you have any questions, please contact Paul Di Salvo by phone at 703-347-0322, or via email at disalvo.paul@epa.gov.

Sincerely,

Gene Benbow, Product Manager 07 Invertebrate and Vertebrate Branch 3

Registration Division (7505P) Office of Pesticide Programs

Paul P. Salso for

Enclosure: Stamped Label

Ditrac® D-50 Pellets Page 1 of 7 December 13, 2019 Master Label

RESTRICTED USE PESTICIDE DUE TO HAZARD TO NON-TARGET SPECIES

For retail sale only to: USDA Animal and Plant Health Inspection Service Wildlife Services, U.S. Fish and Wildlife Service, and the U.S. National Park Service to be used only by certified Applicators or persons under their direct supervision and only for those uses covered by the Certified Applicators certification.

Ditrac® D-50 Pellets

PELLETED RODENTICIDE BAIT FOR CONSERVATION PURPOSES

For control or eradication of Polynesian rats on islands or vessels for conservation purposes.

ACTIVE INGREDIENT
Diphacinone (CAS # 82-66-6) ...
OTHER INGREDIENTS ...
TOTAL ...

EPA EST. NO. 12455-WI-1^k EPA EST. NO. 12455-WI-2^p EPA EST. NO. 12455-WI-3^w [superscript is first letter of lot number]

EPA REG. NO. 12455-147

KEEP OUT OF REACH OF CHILDREN CAUTION

NET CONTENTS: 4-50 pounds (1.81-22.68 kilograms)

NET WEIGHT: 4-50 pounds (1.81-22.68 kilograms)

Manufactured By:



Bell Laboratories, Inc. 3699 Kinsman Blvd. Madison, WI 53704

Batch Code:

0.005%

99.995%

100.00%

ACCEPTED
12/13/2019
Under the Federal Insecticide. Fungicide

Under the Federal Insecticide, Fungicide and Rodenticide Act as amended, for the pesticide registered under EPA Reg. No. 12455-147

See back [bottom] [and] [side] panel[s] for
First Aid, additional Precautionary Statements, and Directions for Use.

Bold, italicized text is information for the reader and is not part of the label. [Bracketed information is optional text.]

FIRST AID				
HAVE LABEL WHEN OBTAINING TREATMENT ADVICE				
	Call a poison control center, doctor, or 1-877-854-2494 immediately for treatment advice.			
If Swallowed:	 Have person sip a glass of water if able to swallow. Do not induce vomiting unless told to do so by the poison control center or doctor. 			
	Do not give anything by mouth to an unconscious person.			
If on Skin or	Take off contaminated clothing.			
Clothing:	• Rinse skin with plenty of cool water for 15-20 minutes.			
	 Call a poison control center or doctor immediately for treatment advice. 			
If Inhaled	Move person to fresh air.			
	• If person is not breathing, call 911 or an ambulance, then give artificial respiration, preferably mouth-to-mouth if possible.			
	 Call a poison control center or doctor immediate for treatment advice. 			
If in Eyes:	Hold eye open and rinse slowly and gently with water for 15-20 minutes.			
	• Remove contact lenses, if present, after the first 5 minutes, then continue rinsing eye.			
	Call a poison control center or doctor immediately for treatment advice.			
	NOTE TO DIIVOICIAN			

NOTE TO PHYSICIAN

If swallowed or absorbed through the skin, this material may reduce the clotting ability of the blood and cause bleeding. If ingested, administer Vitamin K_1 intramuscularly or orally. Repeat as necessary based on monitoring of prothrombin times.

TREATMENT FOR PET POISONING

If an animal eats this bait, call a veterinarian or 1-877-854-2494 at once.

NOTE TO VETERINARIAN

For animals ingesting bait and/or showing poisoning signs (bleeding or elevated prothrombin times), give Vitamin K_1 . If needed, check prothrombin times every 3 days until values return to normal (up to 30 days). In severe cases, blood transfusions may be needed.

PRECAUTIONARY STATEMENTS

Hazards to Humans and Domestic Animals

CAUTION: Harmful if swallowed or absorbed through the skin. Causes moderate eye irritation. Keep away from humans, domestic animals and pets. If swallowed, this material may reduce the clotting ability of the blood and cause bleeding. Wear waterproof gloves when applying or loading bait. With detergent and hot water, wash all implements used for applying bait. Do not use these implements for mixing, holding, or transferring food or feed.

Ditrac® D-50 Pellets Page 3 of 7 December 13, 2019 Master Label

Personal Protective Equipment

Applicators and other handlers must wear long sleeved shirt and long pants, chemical-resistant gloves, and shoes plus socks.

For aerial application, in addition to the above PPE, loaders must wear protective eyewear or a face shield and a minimum of NIOSH approved particulate filtering face piece respirator with any N,R, or P filter (TC84A) or another NIOSH approved particulate respirator with N,R, or P filter or NIOSH approved power air purifying respirator with an HE filter.

User Safety Requirements:

Follow manufacturer's instructions for cleaning/maintaining PPE. If no such instructions for washables, use detergent and hot water. Keep and wash PPE separately from other laundry.

Remove PPE immediately after handling this product. Wash the outside of chemical-resistant gloves before removing. As soon as possible, wash hands thoroughly after applying bait and before eating, drinking, chewing gum, using tobacco or using the toilet, and change into clean clothing.

ENVIRONMENTAL HAZARDS

This product is extremely toxic to birds, mammals and aquatic organisms. Predatory and scavenging mammals and birds might be poisoned if they feed upon animals that have eaten bait.

DIRECTIONS FOR USE

It is a violation of Federal law to use this product in a manner inconsistent with its labeling. A copy of this label must be in the possession of the user at the time that the product is applied.

READ THIS LABEL: Read this entire label and follow all use directions and use precautions. Use only for sites, pests, and application methods described on this label.

IMPORTANT:

Do not expose children, pets, or non-target animals to rodenticides. To help to prevent exposure:

- 1. Keep children out of areas where this product is used or deny them access to bait by use of tamper resistant bait stations.
- 2. Store this product in locations out of reach of children, pets, and other non-target animals.
- 3. Apply bait only according to the Directions for Use
- 4. Dispose of product container and unused, spoiled, or unconsumed bait as specified in the "STORAGE AND DISPOSAL" section.
- 5. Applications are to be made only in areas uninhabited by humans.

USE RESTRICTIONS:

This product may be used to control or eradicate Polynesian rats (*Rattus exulans*), on islands for conservation purposes, or on grounded vessels or vessels in peril of grounding.

This product may be applied using bait stations, burrow baiting, canopy baiting or by aerial and ground broadcast application techniques.

This product is to be used for the protection of State or Federally-listed Threatened or Endangered Species or other species determined to require special protection.

Do not apply this product to food or feed.

Bold, italicized text is information for the reader and is not part of the label.

[Bracketed information is optional text.]

Text separated by / denotes and/or options.

Ditrac® D-50 Pellets Page 4 of 7 December 13, 2019 Master Label

Treated areas must be posted with warning signs appropriate to the current rodent control project.

Bait Stations:

Tamper-resistant bait stations must be used when applying this product to grounded vessels or vessels in peril of grounding. Bait must be applied in locations out of reach of children, non-target wildlife, or domestic animals, or in tamper-resistant bait stations.

Rats:

Apply 4 to 16 ounces [113 to 454 grams] of bait per placement. Space placements at intervals of 16 to 160 ft (about 5 to 50 meters). Placements should be made in a grid over the area for which rodent control is desired.

Maintain an uninterrupted supply of fresh bait for at least 25 days or until signs of rodent activity cease. Where a continuous source of infestation is present, permanent bait stations may be established and bait replenished as needed.

Burrow Baiting:

Place bait in burrows only if this can be done in a way that minimizes potential for ejection of bait and exposure of bait non-target species.

Rats:

Place 3 to 4 ounces [85 to 113 g] of bait inside each burrow entrance. Baits used in burrows may be applied in piles or in cloth or re-sealable plastic bags. The bags should be knotted or otherwise sealed to avoid spillage and holes should be made in plastic bags to allow the bait odor to escape.

Place one such bag or placement in each active burrow opening and push bag into burrow far enough so that its presence can barely be seen. Do not plug burrows. Flag treated burrows and inspect them frequently, daily if possible. Maintain an uninterrupted supply of bait for at least 15 days or until rodent activity ceases. Remove bait from burrows if there is evidence that bags are ejected.

Canopy Baiting (bait placement in the canopy of trees and shrubs):

In areas where sufficient food and cover are available to harbor populations of rodents in canopies of trees and shrubs, canopy baiting should be included in the baiting strategy. Approximately 4 to 7 ounces [113 to 200 grams] of bait should be placed in a cloth or re-sealable plastic bag. The bags should be knotted or otherwise sealed to avoid spillage and holes should be made in plastic bags to allow the bait odor to escape. Using long poles (or other devices) or by hand, bait filled bags should be placed in the canopy of trees or shrubs. Baits should be placed in the canopy at intervals of 160 ft (about 50 meters) or less, depending upon the level of rodent infestation in these habitats. In some vegetation types, bait stations may need to be used to ensure bait will stay in the canopy.

Broadcast Application:

Broadcast applications are prohibited on vessels, and all applications (including broadcast applications) are prohibited in areas of human habitation. Broadcast bait using aircraft, ground-based mechanical equipment, or by gloved hand application. Set the target application rate and number of applications according to the extent of the infestation and apparent population density. Maintain an uninterrupted supply of fresh bait for at least 25 days or until signs of rodent activity ceases. For eradication operations, treat entire land masses.

Bold, italicized text is information for the reader and is not part of the label.

[Bracketed information is optional text.]

Text separated by / denotes and/or options.

Ditrac® D-50 Pellets Page 5 of 7 December 13, 2019 Master Label

Each application should be applied at a rate no greater than 27 lbs. of bait per acre [30 kg bait/hectare]. If necessary to maintain the supply of fresh bait, make additional applications, typically 5 to 7 days after the previous application, depending on local weather conditions, at a rate no higher than 27 lbs. of bait per acre [30 kg bait/hectare]. No more than 3 broadcast applications should be conducted in this manner to maintain the supply of fresh bait. In situations where weather or logistics only allow one bait application, a single application may be made at a rate no higher than 27 lbs. bait per acre [0 kg/ha].

The application rates above specify the amount of bait delivered on the ground or 3-dimensional surface area. For aerial application, the bucket calibration (sowing) rate should be set accordingly to achieve the target application rate on the ground.

At points where flight lines overlap, the amount of bait applied might locally exceed the prescribed application rate. This could occur along adjacent borders of parallel swaths, at the end of swaths where they intercept the swaths created by shoreline baiting, or adjacent to areas missed during the initial baiting operations and subsequently rebaited, as indicated by the GPS flight path data. Minimize areas where the allowable application rate is exceeded as much as possible while ensuring that all areas are baited sufficiently.

If a bait application is interrupted due to poor weather conditions and cannot be completed on that day, "back baiting" of previously baited swaths is permitted.

This ensures that rats migrating into the treated site following the interruption are exposed to sufficient bait. Use the following rules to determine the extent of back baiting.

Application Delay

1 Day

2-3 Days

> 3 Days

Resume Bait Strategy

At drop boundary

2-4 swath widths behind the drop boundary

4-6 swath widths behind the drop boundary

Aerial (helicopter) applications may not be made in winds higher than 35 mph (30 knots). Pilot in command has final authority for determining safe flying conditions.

Assess baited areas for signs of residual rodent activity (typically 7 to 10 days post-treatment). If rodent activity persists, set up and maintain tamper-resistant bait stations or apply bait directly to rodent burrows in areas where rodents remain active. If terrain does not permit use of bait stations or burrow baiting, continue with broadcast baiting, limiting such treatments to areas where active signs of rodents are seen. Maintain treatments for as long as rodent activity is evident in the area and rodents appear to be accepting bait.

For all methods of baiting, monitor the baited area periodically and, using chemical resistant gloves, collect and dispose of any dead animals and spilled bait properly.

Ditrac® D-50 Pellets Page 6 of 7 December 13, 2019 Master Label

STORAGE AND DISPOSAL

Do not contaminate water, food or feed by storage or disposal.

Pesticide Storage: Store only in original closed container in a cool, dry place inaccessible to unauthorized people, children and pets. Store separately from fertilizer and away from products with strong odors, which may contaminate the bait and reduce acceptability. Spillage should be carefully swept up and collected for disposal.

Pesticide Disposal: Wastes resulting from the use of this product may be disposed of at an approved waste disposal facility.

Container Handling: Nonrefillable container. Do not reuse or refill this container. Offer for recycling, if available. Dispose of empty container by placing in trash, at an approved waste disposal facility or by incineration.

WARRANTY: To the extent consistent with applicable law, seller makes no warranty, expressed or implied, concerning the use of this product other than indicated on the label. Buyer assumes all risk of use and/or handling of this material when such use and/or handling is contrary to label instructions.

Ditrac® D-50 Pellets Page 7 of 7 December 13, 2019 Master Label

OPTIONAL GRAPHICS:





Appendix H. Wake Island Monitoring Plan

Wake Atoll Rat Eradication Program

Environmental Monitoring Plan



Prepared by

USDA APHIS Wildlife Services Wake Atoll Rat Eradication Team and Island Conservation

April 13, 2021

INTRODUCTION

On all but the smallest of islands, successful rodent eradication efforts employ the landscapescale application of toxic baits. The rationale for such short-term contaminant inputs is that the environmental and human health risks of toxicant use are offset by the long-term ecological and societal benefits of invasive rodent removal. The maintenance of this rationale requires that we continue to test assumptions about the actual primary and secondary adverse impacts of rodenticide use.

The United States Air Force (USAF) is proposing to undertake a project to eradicate Pacific rats (*Rattus exulans*) from Wake Atoll. Wake Atoll is a small coral island in the Pacific Ocean that lies approximately 2,200 miles (3,540 km) west of the Hawaiian Islands, 1,600 miles east of Guam and 2,000 miles east of Japan. Wake Atoll consists of three islands: Wake, Wilkes, and Peale. These three islands collectively form a V-shaped figure with a shallow lagoon that is open to the Pacific Ocean (Figure 1). Wilkes Island is joined by a causeway to Wake Island. The north end of Wilkes Island is tidally separated from the rest of Wilkes at high tide. The total land area of Wake Atoll is 2.73 square miles (7.1 square kilometers (sq. km)). Approximately 1,747 acres (ac) (707 hectares (ha)) is dry land with 10 miles (16 km) of ocean shoreline and 6 miles of lagoon shoreline (USAF, 2009).



Figure 1. Location of Wake Atoll.

USAF has contracted USDA-APHIS Wildlife Services to prepare the National Environmental Policy Act Environmental Assessment and to lead this eradication effort. Wildlife Services has entered into a Cooperative Agreement with Island Conservation to plan and execute this project.

The eradication effort will be conducted primarily through aerial and hand broadcast application of the rodenticide, Brodifacoum-25W Conservation, to the entire island. The proposed implementation plan calls for up to three broadcast applications of the rodenticide bait containing 0.0025% brodifacoum, a second-generation anticoagulant formulated in a cereal-based bait matrix.

A key component of this project will be to monitor the unintended environmental impacts resulting from broadcast application of this pesticide. This environmental monitoring effort will be conducted by an experienced organization unaffiliated with the rat eradication team. This will ensure the project is monitored by an independent, non-biased entity.

Previous Environmental Sampling on Wake Atoll

A similar rat eradication project was conducted in 2012. That project successfully eradicated the Asian house rat (*Rattus tanezumi*) from Wake Atoll. Post-application environmental monitoring was conducted after that project and the monitoring techniques and results can be found in the following publications (Musashino Keisoku 2012, Siers et al. 2020).

Musashino Keisoku (2012) reported results for analyzing fishes and land crabs to evaluate risk from human exposure. No brodifacoum residues were reported in 2 eel species (species not reported), 11 bonefish (*Albula glossodonta*), 16 milkfish (*Chanos chanos*), 1 goat fish (species not reported) or 6 land crabs (likely *Coenobita*). One out of 8 bluefin trevally (*Caranx melampygus*) and 4 out of 4 blacktail snapper (*Lutjanus fulvus*) collected within the lagoon had low but detectable brodifacoum residues.

Siers et al. (2020) reported analyzing whole body fish samples collected three years after the 2012 eradication project. Of the 69 samples analyzed, two blacktail snapper (*Lutjanus fulvus*) contained detectable, but unquantifiable brodifacoum residues. These fish were collected in an intermittently land locked pond, which is not a truly marine environment. No fishes collected within the lagoon or within near shore waters contained brodifacoum residues.

METHODS and PROCEDURES

Determination of Bait Application Rates

Bait broadcast application rates will be independently assessed by employing a random quadrant survey method. This method entails randomly marking multiple 1-m² circular plots in a variety of habitats prior to aerial bait applications. Following aerial operations, and before dark on the day of application, bait pellets will be counted and weighed within all circular plots. Habitats sampled will include ironwood stands, coastal pemphis strands, and other canopied habitats on Wilkes and Peale Islands, open, canopy-less habitats such as mowed and unmowed grassy fields, beach morning glory and other low-profile coastal vegetation habitats. Lagoon and ocean shorelines will be walked, and a visual assessment will be made of bait in aquatic environments.

Environmental Sampling

Environmental sampling will focus on drinking water, sport fisheries, nearshore marine environments, and terrestrial and marine organisms that provide food for terrestrial foraging fauna (Table 1). Brodifacoum analysis of samples will not be conducted until all samples have

been collected. In the event a carcass of a sea turtle or other species of significant interest is found, tissues and stomach content will be collected for brodifacoum residues and a gross necropsy will be performed to examine for signs of anticoagulation poisoning. The number of samples collected and analyzed will be contingent upon the level of funding to support this effort.

Environmental samples collected as part of the environmental monitoring plan at the US Fish and Wildlife Service Wake Atoll National Wildlife Refuge will be collected under a research and monitoring special use permit approved by the refuge.

Table 1. Summary of environmental sampling and purpose.

	Sampling Purpose				
Environmental Samples (Species TBD)	Baseline Sampling	Non-target Species Risk	Human Health and Safety		
Terrestrial invertebrates	X	X			
Marine invertebrates	X	X			
Hermit Crabs	X	X			
Ghost crabs	X	X			
Reptiles	X	X			
Marine fishes	X	X	X		
Terrestrial and marine non-target carcasses	X	X			
Rat carcasses	X	X			

Sampling Periods

Samples will be collected immediately prior to the aerial bait application, approximately 1 week after the first and last aerial application and then one time approximately 6 months after the last aerial application. Additional sampling may be conducted on an as needed basis and where resources are available.

Sample Collection Techniques

The following techniques are examples of the types of methods that will be employed to collect environmental samples (Table 2).

Table 2. Sampling techniques for environmental sample collection.

	Sampling Technique		
Terrestrial and marine invertebrates	Hand capture, pitfall traps, sticky traps		
Crabs	Hand capture		
Reptiles	Hand capture		
Marine fishes	Rod and reel, netting		
Rat, terrestrial and marine non-target carcasses	Picked up using gloved hand or implement		

Carcass Surveys

Passive surveillance for carcasses will be conducted by all operational personnel when conducting field activities. Beginning one week after aerial baiting operations have commenced, carcasses of recently dead non-target organisms, with birds being the primary taxa, may be collected and preserved for possible rodenticide residue analysis.

The level of survey effort will be balanced with other demands on field personnel time. Effort will be made to identify carcasses found prior to aerial rodenticide applications to document natural mortality and to remove carcasses that could later be confused with mortalities due to rodenticide treatment.

Sample Handling

Fishes and reptiles will be euthanized by manually applied blunt force trauma followed by pithing as described by the American Veterinary Medical Association (AVMA 2013). Efforts will be taken to avoid cross contamination of samples when samples are initially collected, living organisms are euthanized, tissue samples are collected and when samples are placed into storage containers. Crabs and other terrestrial and marine invertebrates will be euthanized by placing them in labeled plastic bags and then chilling and freezing.

Except for large marine fishes, all samples will be stored whole and refrigerated following collection using iced coolers due to the island's remoteness. Samples collected from marine fishes will include muscle and liver tissue. Upon arrival in Honolulu, HI, samples will be shipped in iced coolers to a central location with sub-zero freezers or directly to the laboratory contracted to conduct the brodifacoum analysis.

The AVMA 2013 Guidelines state: "...Because of the variety of situations that may be encountered, it is difficult to strictly classify methods for termination of free-ranging wildlife as acceptable, acceptable with conditions, or unacceptable. Furthermore, classification of a given method as a means of euthanasia or humane killing may vary by circumstances. These acknowledgments are not intended to condone a lower standard for the humane termination of wildlife. The best methods possible under the circumstances must be applied, and new technology and methods demonstrated to be superior to previously used methods must be embraced". Thus, we acknowledge that we may need to be adaptable to changing field conditions and the wildlife we encounter and vary the humane euthanasia methods prescribed above due to unforeseen circumstances or to protect human health and safety.

Chain of Custody

Sample identification, date, location, and collector data will be recorded and maintained with the samples, along with a documented chain of custody between the source location and the laboratory selected to conduct residue analysis.

Sample Analysis Prioritization

Brodifacoum residue analysis will only be conducted if funding is available. Sample analysis will be prioritized for samples related to common human consumption practices and non-target species of conservation concern. Specimens from the sample collected after the last application are likely to have the highest accumulated contaminant levels with the most valuable information for inference on the highest risk of contamination in game fish and will be prioritized for prompt analysis. If any residues are observed in that sample, the final sample (one or two-weeks post-application) will be of the next highest priority, to determine if residues persist in food fish tissues. Chemical analysis of the remaining samples will be prioritized around which samples will provide the most opportunity to assess brodifacoum residues in the environment. It is likely that lab results will take six months or longer to become available, with limited opportunity for expedited results.

Analytical Chemistry

Samples will be analyzed for brodifacoum residues by liquid chromatography and mass spectrometry (LC-MS/MS) at an independent contract laboratory with demonstrated experience analyzing biological tissues for rodenticide residues. If a laboratory cannot be contracted, samples will be analyzed by the USDA-APHIS WS NWRC Chemistry Lab Unit in Fort Collins, CO. Detection and quantitation limits for each sample type would be established during analysis and compared to the limits established during the previous assays that employed high performance liquid chromatography (HPLC) followed by ultraviolet-visible photodiode array absorbance (PDA) detection.

Statistical Analysis

Data will be tabulated and reported with simple summary statistics and binomial confidence intervals for estimated proportions of samples containing brodifacoum residues.

Human Health and Safety Concerns

Collecting organisms within rocky intertidal zones on Pacific Islands exposes workers to unique health and safety risks. Shoreline rocks can be both slippery and jagged and thus reef boots or similar grippy and tough footwear is recommended. Certain fishes have spines and crabs have pincer claws therefore its best to handle them when alive with gloved hands. None of the targeted fish species are poisonous. Birds found dead will be handled with gloved hands and double bagged and tagged. Hand washing will be recommended after handling carcasses.

Literature Cited

AVMA. 2013. AVMA guidelines for the euthanasia of animals: 2013 Edition. American Veterinary Medical Association, Schaumburg, IL. 102p.

Musashino Keisoku. 2012. Measurement of brodifacoum in fish. Quality Control Report. Musashino Keisoku Ltd., Tachikawa, Japan, 9p.

Siers, S.R., A.B. Shiels, S.F. Volker, K. Rex and W.C. Pitt. 2020. Brodifacoum residues in fish three years after an island wide rat eradication attempt in the tropical pacific. Mgt. of Biol. Invasion 11(1):105-121.

Appendix I. Wake Island Quarterly Bird Survey

WAKE ISLAND QUARTERLY BIRD SURVEY 4th Quarter FY2020



In partial fulfillment of PO #15017943 WEWS

Prepared by:

John Gilardi

SUMMARY

This report presents the results of the bird survey conducted by John Gilardi between 30 August-11 September 2020 and summarizes the results of four surveys conducted during FY 2020. The June survey was conducted by Jamie Gilardi, a highly-qualified ecologist with extensive Pacific seabird experience.

Laysan Albatross were observed consistently during the December and March surveys, with a high count of 18 individuals seen in March. Three nests were discovered in the incubation phase during the December survey; all had failed by the March survey. A total of 16 active Wedge-tailed Shearwater burrows were recorded in the Wilkes field and 14 active burrows in the ironwood forest colony near the 1500 area during the June survey. In September, most of the burrows in the Wilkes field had collapsed and a single adult was observed on the ground one evening after sunset. Burrows are typically too deep to determine content.

Three Christmas Shearwaters were observed along the Wilkes road, adjacent to the field, during the March survey and 4 Christmas Shearwaters were counted during the June survey. No Christmas Shearwater nests were found during FY 2020.

A total of 77 Masked Booby nests were counted in the Wilkes field in December, 93 nests in March, 73 nests in June and 33 nests in September.

A total of 24 Brown Booby nests were counted in the Wilkes field in December, 19 nests in March, 180 in June and 46 nests in September.

A total of 354 Red-footed Booby nests were counted on the transect through the colony on Wilkes Island in December, 203 nests in March, 162 nests in June and 67 nests in September.

An estimate of 270 Great Frigatebirds were present on Wilkes Island during the December survey, 120 in March, 400 in June and 250 during the September survey. No Great Frigatebird nests were found during FY 2020.

A total of 22 Red-tailed Tropicbird nests were found during searches in traditional nesting areas during the December survey, 61 nests found during the March survey and two nests found during the September survey. No nests were discovered during the June survey.

Three White-tailed Tropicbird nests were discovered during the December survey, one nest during the March survey. A single White-Tailed Tropicbird nest with a small downy chick was discovered during the September survey.

An estimate of 1500 fully-feathered Sooty Terns remained in the Wilkes field during the September survey. During December, there were an estimate of 2,000 Sooty Tern fledglings in the Wilkes field and 5,600 fully-feathered juveniles on Peale Island. In March, only 50 Sooty Tern fledglings remained on Peale Island. In June, the Sooty Tern colony in the Wilkes field covered 53,300 m2 (13.2 acres) with an estimate of 106,600 nests. The first eggs began hatching on 21 June. An estimate of 8,000 adult Sooty Terns were observed near the eight-inch gun on Peale Island but no eggs were laid on Peale during the survey.

Grey-backed Terns were not observed during the September or December surveys. During the March survey, Grey-backed Terns were consistently observed and hazed on the beach adjacent to the Echo taxiway. High-count was 30 terns. During the June survey survey, Grey-backed Terns were observed at Peacock Point on all visits, with a high-count of 42 adults. Several birds exhibited incubation behavior but no eggs or chicks were found. Eleven terns were observed on Toki Point, Peale Island, including two fledglings.

In the noddy plots, Black Noddy nesting peaked in June, with 65 nests.

In June and August Brown Noddy a high-count of 7 nests were counted in the plots. White-tern nest high-count was 11 in March.

Four Intermediate Egrets were observed during the September survey. This is the first recorded observation of this species at Wake Atoll.

High-counts of 87 Pacific Golden Plovers, 53 Ruddy Turnstones, and 7 Wandering Tattlers were made. A high-count of 8 Bristle-thighed Curlews were observed on Peale Island. One Sanderling and one Sharp-tailed Sandpiper were observed during the December survey.

SPECIES ACCOUNTS

Laysan Albatross, Phoebastria immutabilis.

Methods. Opportunistic observations were made on Wake and Wilkes Islands, with particular attention given to historic nesting sites.

Results: Laysan Albatross were not observed during the September survey, typical for this time of year. Albatrosses were consistently observed during the December survey, with a high-count of 11 individuals. Three nests, all in the incubation phase were found. All three nests failed and had been abandoned by the time of the March survey. A high-count of 18 albatrosses were observed during the March survey. Albatross were not observed during the June survey.

Wedge-tailed Shearwater, Puffinus pacificus.

Methods. Three known colonies were visited during the daytime, at dusk and after dark. Wedge-tailed Shearwaters typically arrive and begin excavating burrows on Wake Atoll in late March. A burrow was considered active if signs of fresh excavation, scent or feathers were visible.

Results. A single adult Wedge-tailed Shearwater was observed in the Wilkes field colony during the September survey. Most burrows had collapsed or were too deep to determine contents. Many burrows showed signs of activity in the ironwood forest/1500 colony but it is difficult to accurately count burrows within the roots of Casuarina; no adults were observed or vocalizations heard during two visits after dark. All burrows were too deep to determine contents. No activity was observed in the runway swale colony. Construction activity here that filled in the culvert appears to have disrupted this colony.

Wedge-tailed Shearwaters were not observed during the December or March surveys. During the June survey, a total of 16 active burrows were counted in the Wilkes field. Adult birds were observed in burrows and on the ground after dusk. A total of 14 burrows showed signs of activity in the ironwood forest adjacent to the 1500 area. A single adult was observed in flight above the colony in the swale near Peacock Point; no active burrows were found.

Christmas Shearwater, Puffinus nativitatus.

Methods. Opportunistic observations were made while conducting bird surveys in the daytime, at dusk and after dark on Wilkes Island.

Results. Christmas Shearwaters were not observed during the September survey, typical

for this time of year.

Christmas Shearwaters were not observed during the December survey. A total of three shearwaters were observed during the March survey and high-count of 4 shearwaters were observed during the June survey. No Christmas Shearwater nests were found during FY 2020.

Masked Booby, Sula dactylatra.

Methods. The total number of nests and adult Masked Boobies were counted in the colony in the field on Wilkes Island. The number of nests was tallied by walking through the entire colony early in the morning. Developmental status of each nest was noted. In order to avoid unnecessary stress, adults were not disturbed from their nests, in which case nest contents were noted as "unknown" (either incubating or brooding a naked or small downy chick). Adults were counted in the evening, when numbers are typically highest, using binoculars and a spotting scope, from numerous sites in the Wilkes field and on the beach at Kuku Point.

Results. A total of 33 active Masked Booby nests, in all stages of development, and 240 adults were counted during the September survey. A total of 149 nests were counted in December, 174 nests in March and 85 nests in June. The results of the censuses since July 2014 are shown in Chart 1 and Appendix I. Figure 1 shows the extent of the Masked Booby colony in the Wilkes field.

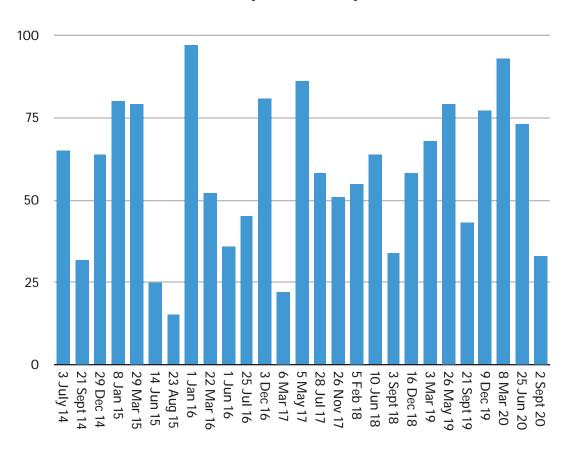




Figure 1. Extent of Masked Booby colony, Wilkes field.

Brown Booby, Sula leucogaster.

Methods. The total number of nests were counted in the colony on Wilkes Island. The number of nests was tallied by walking through the entire colony in the early morning. Developmental status of each nest was noted. In order to avoid unnecessary stress, adults were not disturbed from their nests, in which case nest contents were noted as "unknown" (either incubating or brooding). Adults were counted in the evening, using binoculars and a spotting scope, from numerous sites in the Wilkes field and from Kuku Point. Brown Boobies are synchronous breeders at Wake Atoll, with nesting activity peaking in May and June.

Results. A total of 46 active Brown Booby nests and 290 adults were counted during the September survey. Most nests contained partially-feathered or fully-feathered juveniles, indicating that this is late in the breeding cycle, typical for this time of year. A total of 58 nests were counted December, 106 nests in March and 180 nests during the June survey. The results of the censuses since July 2014 are shown in Chart 2 and Appendix 2. Figure 2 shows the extent of the Brown Booby colony in the Wilkes field.

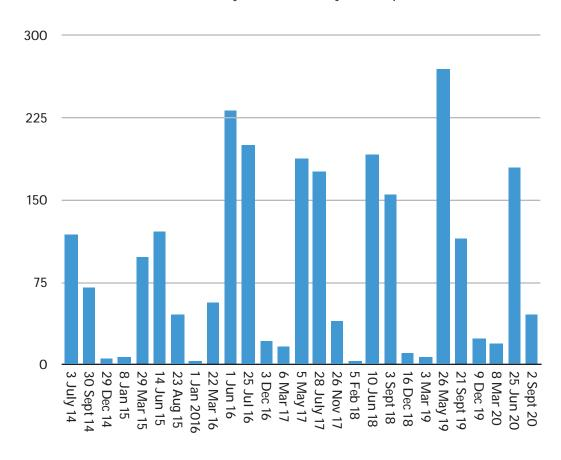


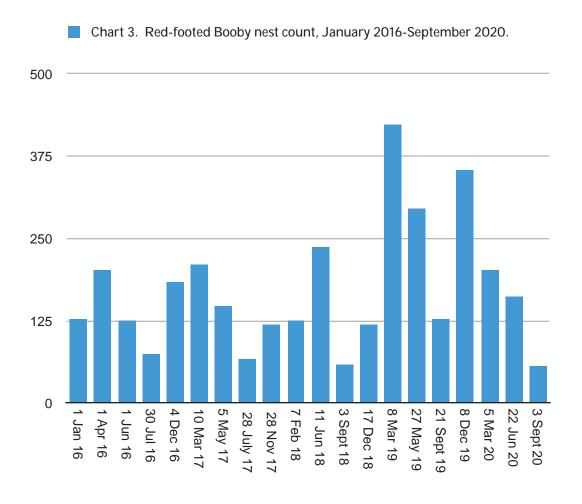


Figure 2. Extent of Brown Booby colony in Wilkes field.

Red-footed Booby, Sula sula.

Methods. Red-footed Boobies nest in *Heliotropium* trees on Wilkes Island. Nests were counted by walking a linear transect that creates minimal disturbance and provides visibility of much of the colony. A nest was considered 'active' only if an adult bird was in an incubating posture, or a chick was visible. Adult numbers are difficult to determine since they roost in numerous dispersed locations in the *Heliotropium* and *Cordia* forests on Wilkes Island.

Results. A total of 57 active nests were counted during the September survey. Most nests contained a fully-feather juvenile, indicating that this is late in the breeding cycle, typical for this time of year. Chart 3 and Appendix III display the results of the Redfooted Booby nest censuses since the first census in January 2016. Figure 3 shows the extent of the Red-footed Booby nesting and roosting areas and the walking transect.



Page 9 4th Qtr 2020



Figure 3. Red-footed Booby nesting and roosting areas, Wilkes Island. Walking transect for nest census is indicated in red.

Great Frigatebird, Fregata minor.

Methods. Great Frigatebirds roost in numerous locations in Heliotropum, Casuarina, and one large Pisonia tree on Wilkes Island. Their roosts are widely dispersed and variable, and because they are sensitive and easily flushed, they are difficult to accurately census. Frigatebirds were counted at their roosts and in flight. Each roost was approached and counted from a distance through binoculars or a spotting scope. Results. An estimate of 300 Great Frigatebirds were present on the atoll during the September survey. In December, there were an estimate of 270 frigatebirds, in March 120 frigatebirds and 400 frigatebirds in June. Although higher numbers of adult male frigate birds were observed during FY 2020, very little courtship display was observed and no nests were found.

Red-tailed Tropicbird, Phaethon rubricauda.

Red-tailed Tropicbirds incubate a single egg and nest on the ground beneath several species of shrubs or trees and inside bunkers on Wake and Wilkes Islands. They also nest under scrap metal and machinery in the marina area on Wake Island. Although small numbers of birds are regularly observed above Peale Island, very few nests have

been found there. Both the ironwood removal project and the BASH program have transformed 75% of the traditional nesting area for Red-tailed Tropicbirds. In the 1800 area, the lower branches of all ironwood trees were cut and stacked, all trees were killed and most needles have fallen. This vastly reduces suitable nesting habitat in the area. In addition, most Red-tailed Tropicbird nesting areas (the 1800 and marina areas, the causeway, Vortac, MDA, the *Pemphis* at the lagoon edge, and the 1500 area and fuel line) were hazed by the BASH program during 2018. Due to disruption in nesting habitat, many nest locations have changed are more difficult to find. Many potential nests (a bird in an incubation posture) are situated deep within *Pemphis* trees which are very difficult to penetrate. Red-tailed Tropicbirds perform aerial courtship displays by flying in large circles, alternating between gliding and short periods of rapid wingbeating while making loud vocalizations.

Results. Red-tailed Tropicbird courtship activity was very low thought the atoll during the September survey. Two fully-feathered juveniles were found during nest searches and a high-count of 6 adults in aerial courtship display were observed above the 1800 area.

A total of 22 nests, most in the incubation phase, were discovered during the December survey and 61 nests during the March survey with high numbers of birds displaying aerial courtship during both surveys. No nests were found during the June survey; aerial courtship activity was very low.

White-tailed Tropicbird, Phaethon lepturus.

Methods. White-tailed Tropicbirds occur in very small numbers on Wake Atoll. They nest in a shaded location on the ground and are opportunistically observed soaring high in the sky. Opportunistic observations were made throughout the atoll, particularly in areas with a history of observations. Six historic nest sites were checked for activity. Results. A single White-tailed Tropicbird nest with a small downy chick was discovered during the September survey. An adult was present at another traditional nest site on several visits, but no egg was laid during the survey. A single adult was observed in flight on two occasions above manager's housing, four adults were observed in flight over the industrial area and a single adult was observed in flight over the channel to

Peale Island.

Three White-tailed Tropicbird nests were discovered during the December survey, one nest during the March survey. No nests were found in June.

Sooty Tern, Onychoprion fuscata.

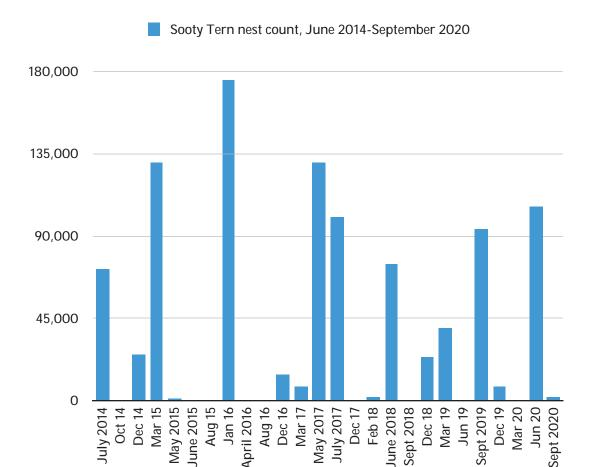
Methods. Sooty Terns are the most abundant seabird on the atoll, historically nesting on Wilkes and Peale Islands. When actively nesting, the area of the Sooty Tern colony is determined by walking the perimeter of the colony with a handheld GPS unit. When incubating, nest density is typically 2 eggs/m². When most eggs have hatched, nest density declines to ~ 1 egg/m² due to mortality.

Results. During the September survey, an estimate of 1,500 fully-feathered juveniles were present in the Wilkes field.

In December, there were 2,000 fully-feathered juveniles in the Wilkes field, 2000 fully-feathered juveniles at Toki Point on Peale Island and 3,600 fully-feathered juveniles at the seaplane parking area on Peale Island. In March, <50 juveniles remained on Peale Island and 250 adult Sooty Terns were counted in flight above the Wilkes field. On 22 June, the Sooty Tern colony in the Wilkes field covered 53,300 m² and an estimate of 106,600 nests were present. Chicks had just begun to hatch in several areas. Figure 4 shows the Sooty Tern colony in the Wilkes field in June. Although 8,000 Sooty Terns were observed on Peale Island during the June survey and courtship display was observed, no eggs were laid. Nest counts since June 2014 are shown in Chart 4.



Figure 4. Extent of Sooty Tern colony, Wilkes field, 22 June 2020. Area = $53,300 \text{ m}^2$.



Grey-backed Tern, Onychoprion lunatus.

Methods. Grey-backed Tern egg-laying typically begins in late March at Wake Atoll. They do not build a nest, but lay a single speckled egg in the sand or coral rubble on windward shorelines. All traditional nesting areas were visited during the survey. Decoys and a sound system playing back Grey-backed Tern vocalizations are still present on the windward side of Peale Island near the eight-inch gun.

Results. Grey-backed Terns were not observed during the August/September survey, typical for this time of year. Grey-backedTerns were not observed during the December survey. During the March survey, Grey-backed Terns were consistently observed on the beach adjacent to the Echo taxiway. In early March, 10 birds were present and by 12 March, as many as 30 birds were observed. Grey-backed Terns were consistently hazed along the beach adjacent to the Echo taxiway during March and April (Pers. comm. Travis Pearson, BASH Manager) and most likely moved to Peacock Point. During the June survey survey, terns were observed at Peacock Point on all visits, with a high-count of 42 adults on 24 June. Several birds exhibited incubation

behavior but no eggs or chicks were found. On 25 June, 11 terns were observed on Toki Point, Peale Island, including two fledglings. Grey-backed Terns were not observed or heard at any of the traditional nesting locations on Wilkes Island during FY 2020.

Noddy Plots

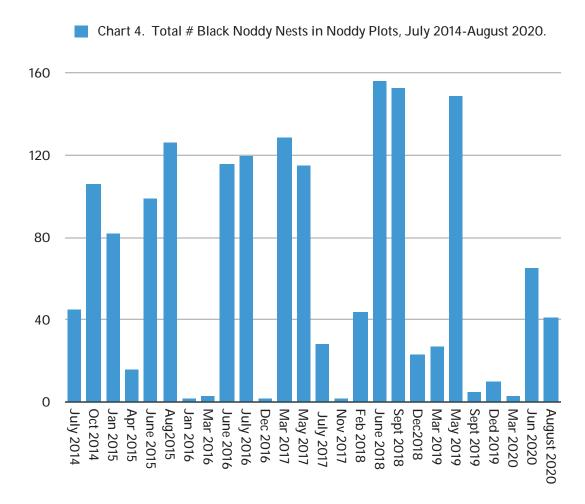
Methods. Nesting chronology and relative abundance of Black Noddies, Brown Noddies and White Terns were monitored in 10 plots on Wake Island. Each plot was 15 x 15 meters in size and contained a variable number of Casuarina trees. Tree structure is different in each plot. Within each plot, the total number of adults were counted and the number of active nests in the following developmental categories: incubating/brooding; small downy chick; large downy chick; and dependent juvenile. Nests were considered to be active if an adult was sitting on the nest in a horizontal posture indicative of incubation. All nests are too high to be able to determine the contents - unless a chick can be observed, active nests were designated "incubating/brooding". Nests with no bird present or with a standing adult were considered inactive.

All of the ironwood trees on Peale Island and many of the ironwood trees in the residential area have been treated with herbicide, are dead and have dropped needles. Noddies continue to nest in the standing dead trees. Three large ironwood trees growing adjacent to the patio at Drifter's Reef were felled in June 2017. Although there were no active nests at the time of felling, it is possible that birds that have traditionally used these trees might nest in one of the Noddy Plots nearby and increase nest and adult count there.

Results. Noddy plot nest totals since July 2014 are shown in charts 4-6 and results from individual plots are displayed in Appendices IV-VII.

Black Noddy, Anous minutus.

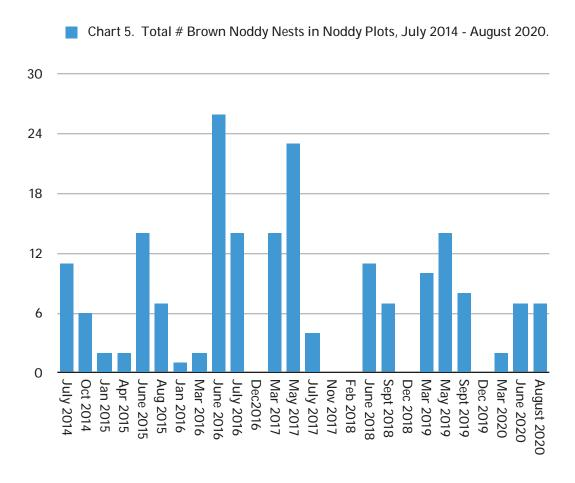
Black Noddies are asynchronous breeders and nest year-round, exclusively in *Casuarina* trees on Wake Atoll. A total of 41 nests and 79 adults were recorded in the noddy plots.



Page 16 4th Qtr 2020

Brown Noddy, Anous stolidus.

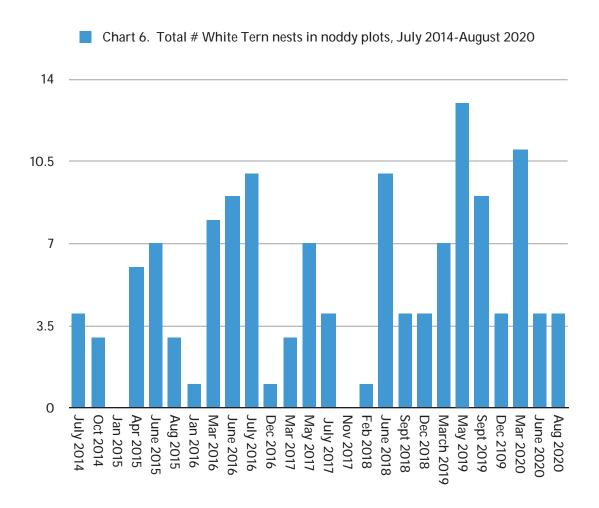
Brown Noddies are synchronous breeders, and nest in Casuarina trees, on the ground, on roots of fallen trees, and on large offshore coral blocks on Wake Atoll. Peak nesting on Wake occurs during March-July. Relatively few Brown Noddies were present on the atoll during this survey. A total of 7 nests and 15 adult Brown Noddies were counted in the noddy plots.



Page 17 4th Qtr 2020

White Tern, Gygis alba.

White terns breed year-round on Wake Atoll with less activity between November-February. They lay a single egg directly on a bare branch or other substrate. Four nests and 23 adults were counted in the plots during this survey.



WETLAND BIRD MONITORING

Methods. Seven wetland monitoring sites were visited regularly and opportunistic observations of shorebirds were made throughout the atoll.

Pacific Golden Plover, Pluvialis fulva.

Pacific Golden Plovers are observed throughout the atoll, in mowed fields, at pond edges and in the intertidal zone, and are consistently the most numerous shorebird observed

at Wake. Plovers breed during the summer in the Arctic tundra in Siberia and western Alaska and migrate as far as 6,000 km to spend winters on Wake, as well as other Pacific islands and Australasia. A small number of young birds stay during the summer each year. During the September survey, high-count of 36 plovers were counted on tidal flats from DJ's beach house.

During the December survey, a high count of 87 plovers was recorded. High count in March was 17, and in June, high-count was 6.

Ruddy Turnstone, Arenaria interprets.

Ruddy Turnstones are observed throughout the atoll, in mowed fields, pond edges and in the intertidal zone. They breed in the Arctic tundra and migrate south for winter. A high-count of 28 turnstones were observed at the detention pond on 9 September. During the December survey, high-count was 48, during March the high-count was 29 and during the June survey, high-count was 53.

Wandering Tattler, Tringa incana.

Wandering Tattlers occur in low numbers on Wake Island and most observations are of a single bird or pair of birds at the ponds and in the intertidal zones. They breed in eastern Russia, Alaska, and northwestern Canada and migrate south for the winter. During this survey, a high-count of 7 Wandering Tattlers tattlers were observed at the detention pond.

During each of the December, March and June surveys, high-count was two tattlers.

Bristle-thighed Curlew, Numenius tahitiensis.

The total world population of Bristle-thighed Curlews is estimated at 7,000 birds. They nest in two areas in Alaska, migrate south to winter on tropical Pacific islands and are considered "vulnerable" by the International Union for the Conservation of Nature (IUCN). Nearly all sightings of curlews occur on many visits to Peale Island, with a high-count of 8 individuals recorded at the channel adjacent to Flipper Point.

During the December survey, two curlews were observed. Five curlews were observed in March and 6 curlews were counted in June.

Intermediate Egret, Egretta intermedia.

The Intermediate Egret ranges from Australia to Africa and is an uncommon winter visitor to western Micronesia. This is the first recorded observation of this species on

Wake Atoll. Intermediate Egrets were observed consistently during the September survey in the residential and industrial areas, and in the Wilkes channel and field. A high-count of 4 birds was recorded (see cover photo, with gecko).

Sanderling, Calidris alba.

The Sanderling is an arctic breeder and uncommon winter visitor to Wake Atoll. A single Sanderling was observed on two visits to the detention pond during the December survey.

Sharp-tailed Sandpiper, *Calidris acuminata*.

The Sharp-tailed Sandpiper breeds in northeast Asia, is an uncommon visitor to Wake Atoll and typically observed at the 1500 and detention ponds. A single Sharp-tailed Sandpiper was observed at the detention pond on 14 December.

Rock Dove, Columba livia.

A single Rock Dove still resides on Wake Atoll and lives at the Thai beach house adjacent to the power plant.

ACKNOWLEDGMENTS

This work was conducted for Chugach Federal Solutions, Inc. under purchase order #15017943. For contractual and logistical assistance, many thanks to Kristine Kincaid, Nicole Tiedeman, Amanda Saenz, Pamela Mealer, Jodi Maunakea and Darko Tasikj of Chugach Federal Solutions. For granting access to Wake Island in order to conduct research, thanks to Master Sergeant Clayton Kitt, U.S. Air Force, Commander, Detachment 1, PRSC, Wake Island Airfield. For assistance, logistical support, advice, and hospitality during my stay on Wake, many thanks to Vito Steele, Lori Pinter, Larry McKean, Travis Pearson, Chris Bouley, John Shannon, Anita Banks and the billeting staff. Much gratitude to Jeff Gehlke and Richard Rucker of MDA, for the use of a mule to conduct surveys.

APPENDICES

Appendix I. Masked Booby Censuses, Wake Atoll, July 2014-September 2020.

Date	nest unk. content	nests with eggs	naked chick	small downy chick	large downy chick	partially feathered juvenile	fully feathered juvenile	Total # nests	# Adults in colony	#Adults on beach & offshore rocks	Total # adults
3 July 14	15	5	0	6	15	15	9	65	68	5	73
21 Sept 14	6	10	1	1	2	5	7	32	108	12	120
29 Dec 14	25	14	3	9	9	1	3	64	65	0	65
8 Jan 15	37	15	3	9	13	2	1	80	156	0	156
29 Mar 15	26	3	3	5	18	8	16	79	131	0	131
14 Jun 15	1	2	0	0	6	3	13	25	55	3	58
23 Aug 15	8	3	0	0	0	0	4	15	234	5	239
1 Jan 16	31	5	3	6	28	19	5	97	190	13	203
22 Mar 16	18	0	0	0	2	9	23	52	74	91	165
1 Jun 16	9	11	1	1	6	0	8	36	148	35	183
25 July 16	9	23	1	4	3	0	5	45	146	35	181
3 Dec 16	14	8	2	12	9	19	17	81	102	76	178
6 Mar 17	8	1	2	1	2	1	7	22	112	44	156
5 May 17	44	22	3	3	2	4	8	86	104	48	152
28 July 17	6	15	0	2	11	14	10	58	178	45	223
26 Nov 17	17	2	1	5	9	7	10	51	170	69	239
5 Feb 18	25	4	0	5	1	3	17	55	158	5	163
10 June 18	11	0	1	8	17	15	12	63	154	41	195
3 Sept 18	4	0	0	0	4	3	23	34	113	37	150
16 Dec 18	46	0	1	3	2	4	2	58	155	47	202
3 Mar 19	36	0	0	5	6	16	5	68	160	98	258
26 May 19	23	0	0	15	10	11	20	79	140	28	168
21 Sept 19	8	0	0	0	1	3	32	44	118	100	218
9 Dec 19	56	0	0	6	3	2	10	77	149	6	155
7 Mar 20	42	0	0	7	16	14	14	93	174	36	210
25 Jun 20	4	4	2	1	8	11	43	73	85	46	131
2 Sept 20	8	2	1	1	3	3	15	33	143	97	240

Appendix II. Brown Booby Censuses, Wake Atoll, July 2014-September 2020.

Date	nest unk content	nest with eggs	naked chick	small downy chick	large downy chick	partially feathered juvenile	fully feathered juvenile	Total # nests	# adults in colony	Adults on offshore rocks	Total # adults
3 July 14	41	3	1	6	27	32	9	119	158	123	281
30 Sept 14	5	29	0	6	17	2	11	70	77	320	399
29 Dec 14	0	4	0	0	0	2	0	6	73	65	138
8 Jan 15	0	5	0	0	0	2	0	7	135	160	295
29 Mar 15	84	14	0	0	0	0	0	98	157	6	163
14 Jun 15	60	6	0	7	28	11	9	121	208	169	377
23 Aug 15	19	9	2	4	5	1	6	46	387	50	437
1 Jan 2016	2	1	0	0	0	0	1	4	127	69	196
22 Mar 16	47	10	0	0	0	0	0	57	224	133	357
1 Jun 16	141	41	12	22	16	0	0	232	227	106	333
25 Jul 16	45	18	3	22	20	79	13	200	201	154	355
3 Dec 16	0	1	0	0	2	5	14	22	47	86	133
6 Mar 17	10	7	0	0	0	0	0	17	89	132	221
5 May 17	134	27	5	17	3	2	0	188	216	40	256
28 July 17	42	11	2	11	20	74	16	176	283	105	388
26 Nov 17	2	1	0	1	4	8	24	40	161	70	231
5 Feb 18	0	2	0	0	0	0	2	4	18	66	84
10 Jun 18	75	0	0	28	23	65	1	192	237	51	288
3 Sept 18	40	0	0	4	14	49	48	155	179	127	306
16 Dec 18	0	0	0	0	0	8	3	11	37	117	154
3 Mar 19	7	0	0	0	0	0	0	7	126	79	205
26 May 19	177	0	0	44	40	9	0	270	297	67	364
21 Sept 19	5	0	2	4	3	40	61	115	NC	128	NC
9 Dec 19	0	0	0	0	0	6	18	24	58	54	112
8 Mar 20	19	0	0	0	0	0	0	19	106	94	200
25 Jun 20	86	6	5	10	61	10	2	180	180	78	258
2 Sept 20	1	0	0	0	1	22	22	46	154	136	290

Appendix III. Red-footed Booby Nest Counts, January 2016-September 2020.

Date	Nest Unk Content	Small Downy Chick	Large Downy Chick	Partially Feathered Juvenile	Fully Feathered Juvenile	Total # nests
1 Jan 16	not recorded	not recorded	not recorded	not recorded	not recorded	128
1 Apr 16	not recorded	not recorded	not recorded	not recorded	not recorded	202
1 Jun 16	50	23	48	5	0	126
30 Jul 16	8	2	4	21	39	74
4 Dec 16	174	0	1	6	2	183
10 Mar 17	107	1	27	75	1	211
5 May 17	111	2	9	20	5	147
28 July 17	37	1	1	17	11	67
28 Nov 17	96	2	10	8	3	119
7 Feb 18	112	9	2	2	1	126
11 Jun 18	14	32	90	94	7	237
3 Sept 18	0	0	0	3	56	59
17 Dec 18	120	0	0	0	0	120
8 Mar 19	360	19	25	19	0	423
27 May 19	97	24	50	59	66	296
21 Sept 19	122	1	0	4	0	127
8 Dec 19	335	1	4	14	0	354
5 Mar 20	153	16	19	15	0	203
22 Jun 20	0	10	81	59	12	162
3 Sept 20	0	0	0	4	53	57

Appendix IV. Noddy Plots results. July 2014-June 2020.

Date	Black Noddy total # adults	Black Noddy total # nests	Brown Noddy total # adults	Brown Noddy total # nests	White Tern total # adults	White Tern total # nests
July 2014	128	45	44	11	17	4
October 2014	133	106	15	6	30	3
January 2015	139	82	20	2	20	0
April 2015	80	16	18	2	20	6
June 2015	138	99	26	14	38	7
August 2015	198	126	57	7	27	3
January 2016	33	2	9	1	20	1
March 2016	23	3	18	2	29	8
June 2016	160	116	42	26	43	9
July 2016	236	120	36	14	5	10
December 2016	67	2	11	0	18	1
March 2017	168	129	31	14	30	3
May 2017	169	115	44	23	40	7
July 2017	73	28	28	4	26	4
November 2017	10	2	7	0	17	0
February 2018	170	44	18	0	15	1
June 2018	451	156	42	11	26	10
September 2018	343	153	35	7	28	4
December 2018	83	23	6	0	31	4
March 2019	52	27	26	10	30	7
June 2019	268	149	34	14	46	13
September 2019	59	5	27	8	56	9
December 2019	47	9	10	0	74	4
March 2020	9	3	4	2	58	11
June 2020	107	65	23	7	65	4
August 2020	79	41	15	7	23	4

APPENDIX V. Black Noddy Plots, 31 August 2020.

Plot #	Total # adults	incubate/ brooding	Small downy chick	Large downy chick	Fully feathered juvenile	Total # nests
1	8	4	0	1	0	5
2	13	5	0	0	2	7
3	0	0	0	0	0	0
4	9	3	0	0	0	3
5	0	0	0	0	0	0
6	1	0	0	0	0	0
7	0	0	0	0	0	0
8	0	0	0	0	0	0
9	23	14	1	1	0	16
10	25	9	2	0	0	11
Total	79	35	3	2	2	41

APPENDIX VI. Brown Noddy Plots, 31 August 2020.

Plot #	Total # adults	incubate/ brooding	Small downy chick	Large downy chick	Fully feathered juvenile	Total # nests
1	0	0	0	0	0	0
2	5	2	0	1	1	4
3	5	0	0	0	0	0
4	3	3	0	0	0	3
5	0	0	0	0	0	0
6	0	0	0	0	0	0
7	0	0	0	0	0	0
8	0	0	0	0	0	0
9	1	0	0	0	0	0
10	1	0	0	0	0	0
Total	15	5	0	1	1	7

APPENDIX VII. White Tern Plots, 31 August 2020.

Plot #	Total # adults	incubate/ brooding	Small downy chick	Large downy chick	Fully feathered juvenile	Total # nests
1	1	0	0	0	0	0
2	3	0	0	0	0	0
3	0	0	0	0	0	0
4	1	0	0	0	0	0
5	0	0	0	0	0	0
6	0	0	0	0	0	0
7	1	0	0	0	0	0
8	0	0	0	0	0	0
9	4	0	0	1	1	2
10	13	0	1	0	1	2
Total	23	0	1	1	2	4



Figure 5. Brown Noddy fledgling.

Cover photo: Intermediate Egret with gecko.

Appendix J. List of Terrestrial Plants at Wake Atoll

Scientific Name	Common Name
Abutilon albescens	Sweet monkeybush
Abutilon asiaticum var. albescens	Indian mallow
Agave americana	American century plant
Agave angustifolia	century plant
Agave sisalana	Sisal
Agave sp.	agave sp.
Aglaonema commutatum	Aglaonema
Allium cepa	Onion
Allium fistulosum	Green onion
Allium sp.	Onion sp.
Allium tuberosum	Chinese chive
Aloe vera	Aloe
Alpinia galanga	Greater galangal
Alpinia purpurata	Pink ginger; Jungle Queen
Amaranthus dubius	Spleen amaranth
Amaranthus graecizans	Tumbleweed
Amaranthus tricolor	Joseph's coat
Amaranthus viridis	Slender amaranth
Ananas comosus	Pineapple
Anethum graveolens	Dill
Annona muricata	Soursop
Annona squamosa	Sweetsop
Apium petroselinum	Garden parsley
Araucaria heterophylla	Norfolk Island pine
Asparagus densiflorus	Sprenger asparagus fern
Asplenium nidus	Bird's-nest fern
Barringtonia asiatica	Fish poison tree
Bauhinia sp.	Camel's foot tree
Bidens alba	white beggar-ticks
Bidens pilosa var. minor	Beggar-ticks
Boerhavia albiflora var. powelliae	
Boerhavia diffusa	Red Spiderling
Boerhavia repens	anena
Boerhavia sp.	Spiderling sp.
Bothriochloa pertusa	Indian blue grass
Bougainvillea spectabilis	bougainvillea
Brassica nigra	Mustard
Brassica oleracea var. italica	Brocolli
Caesalpinia bonduc	Grey nickers
Caladium bicolor	Caladium
Calotropis gigantea	Crown flower
Capsicum frutescens	Cayenne pepper
Capsicum annuum	chili pepper
Carica papaya	Papaya
Casuarina equisetifolia	Casuarina
Ododanna ogalocholia	Guoduliilu

Scientific Name	Common Name
Catharanthus roseus	periwinkle
Cenchrus brownii	Brown's sandbur
Cenchrus echinatus	Sandbur
Chamaesyce hirta	hairy spurge
Chamaesyce hypericifolia	Graceful spurge
Chamaesyce prostrata	Prostrate spurge
Chamaesyce thymifolia	Gulf sandmat
Chloris barbata	swollen fingergrass
Chlorophytum comosum	Spider plant
Chrysophyllum cainito	Star apple
Citrus hystrix	Kaffir lime
Citrus sp.	Citrus
Cleome gynandra	wild spider flower
Coccinia grandis	Ivy gourd
Coccoloba uvifera	Sea grapes
Cocos nucifera	coconut palm
Codiaeum variegatum	Croton
Coleus scutellarioides	Common coleus
Colocasia esculenta	Taro
Conyza bonariensis	Hairy horseweed
Conyza canadensis var. pusilla	Canada horseweed
Cordia subcordata	Cordia
Cordyline fruticosa	Ti
Cordyline terminalis	Coco yam
Coriandrum sativum	Chinese parsley
Corymbia citriodora	Lemon-scented gum
Crassula ovata	Jade plant
Crinum amabile	Sumatran giant-lily
Crinum angustum	Queen Emma-lily
Crinum sp.	Lily sp.
Crinum asiaticum	Giant lily
Cucumis melo	Cantaloupe
Cucumis sativus	Cucumber
Cucurbita pepo	Squash
Cuscuta pentagona	Fiveangled dodder
Cymbopogon citratus	lemon grass
Cynodon dactylon	Bermuda grass
Cyperus pumilus	Low flatsedge
Cyperus rotundus	nutgrass
Cyperus involucratus	Umbrella plant
Dactyloctenium aegyptium	crowfoot grass
Delonix regia	royal poinciana
Desmanthus pernambucanus	slender mimosa
Dieffenbachia seguine	Dumb cane
Digitaria ciliaris	Henry's crabgrass
Digitaria gaudichaudii	
Digitaria insularis	Sourgrass
Digitaria setigera	Itchy crabgrass

Digitaria sp. Crabgrass species Digitaria bicomis Asian crabgrass Dracaena marginata Money tree Eichhornia crassipes Water hyacinth Eleusine indica goosegrass Epipremnum pinnatum Taro vine Eragrostis amabilis Japanese love grass Eragrostis minor little lovegrass Eragrostis scabrillora Fijian lovegrass Eryngium foetidum False Chinese parsley Erythrina variegata var. orientalis Indian coral tree Euphorbia variegata var. orientalis Indian coral tree Euphorbia lactea Mottled candlestick tree Euphorbia milli Crown of thorns Euphorbia milli Crown of thorns Euphorbia milli Pencil tree Eustachys pelraea Pinewoods fingergrass Ficus carica Edible fig Ficus microcarpa Chinese banyan Ficus microcarpa Chinese banyan Ficus sp. fig sp. Fimbristylis cymosa button sedge Fimbristylis cymosa Boutton sedge Fimbri	Scientific Name	Common Name
Digitaria bicornis Asian crabgrass Dracaena marginala Money tree Eichhornia crassipes Water hyacinth Eleusine indica goosegrass Epipremnum pinnatum Taro vine Eragrostis mabilis Japanese love grass Eragrostis minor little lovegrass Eragrostis scabrillora Fijian lovegrass Errynjum foetidum False Chinese parsley Erythrina variegata var. orientalis Indian coral tree Euphorbia cyathophora wild poinsettia Euphorbia lactea Mottled candlestick tree Euphorbia lactea Mottled candlestick tree Euphorbia laucherrima Poinsettia Euphorbia lurucalli Pencil tree Eustachys petraea Pinewoods fingergrass Ficus racinca Edible fig Ficus racocapa Chinese banyan Ficus rubiginosa Port Jackson fig Ficus rubiginosa Port Jackson fig Ficus rubiginosa Port Jackson fig Fimbristylis cymosa button sedge Fimbristylis dicholoma Forked fimbry <t< td=""><td>Digitaria sp.</td><td>crabgrass species</td></t<>	Digitaria sp.	crabgrass species
Eleusine Indica goosegrass Eleusine Indica goosegrass Eragrostis amabilis Japanese love grass Eragrostis samabilis Japanese love grass Eragrostis samabilis Japanese love grass Eragrostis scabrillora Fijian lovegrass Eragrostis scabrillora Fijian lovegrass Eryngium foetidum False Chinese parsley Erythrina variegata var. orientalis Indian coral tree Euphorbia cyathophora wild poinsettia Euphorbia lactea Mottled candlestick tree Euphorbia pulcherrima Poinsettia Euphorbia pulcherrima Poinsettia Euphorbia pulcherrima Pencil tree Eustachys petraea Pinewoods fingergrass Ficus carica Edible fig Ficus microcarpa Chinese banyan Ficus rubiginosa Port Jackson fig Ficus sp Fimbristylis cymosa button sedge Fimbristylis dichotoma Forked fimbry Gardenia taltensis Tahitian gardenia Gossypium hirsutum Upland cotton Hedychium coronarium Heliotropium procumbens var. depressum Heliotropium procumbens var. depressum Hibiscus Sp Hibiscus Sp Hibiscus Sp Hibiscus Sp Hau Hymenocallis litoralis Beach spider lily Bymenoea batatas Ipomoea batatas Sweet potato Beach morning glory		
Eleusine indica goosegrass Epipremnum pinnatum Taro vine Eragrostis amabilis Japanese love grass Eragrostis minor little lovegrass Eragrostis scabriflora Fijian lovegrass Eragrostis scabriflora Fijian lovegrass Eryngium foetidum False Chinese parsley Erythrina variegata var. orientalis Indian coral tree Euphorbia cyathophora wiid poinsettia Euphorbia lactea Mottled candlestick tree Euphorbia hilli Crown of thorns Euphorbia lirucalli Pencil tree Eustachys petraea Pinewoods fingergrass Ficus carica Edible fig Ficus microcarpa Chinese banyan Ficus rubiginosa Port Jackson fig Ficus sp Fimbristylis cymosa button sedge Fimbristylis dichotoma Forked fimbry Gardenia taitensis Tahitian gardenia Gossypium hirsutum Cotton Hedychium coronarium Heliotropium anomalum Heliotropium procumbens var. depressum Heliotropium procumbens var. depressum Husiansus Spider lily Hymenocallis littoralis Beach spotato Ipomoea aquatica Sweet potato Indiana Sweet potato	Dracaena marginata	Money tree
Epipremnum pinnatum Eragrostis amabilis Japanese love grass Eragrostis minor little lovegrass Erigrostis scabrillora Erigrostis scabrillora Erigrostis scabrillora Erigrostis scabrillora Erynqium foelidum False Chinese parsley Erythrina variegata var. orientalis Indian coral tree Euphorbia oyathophora Wild poinsettia Euphorbia latea Mottled candlestick tree Euphorbia milii Crown of thoms Euphorbia pulcherrima Poinsettia Euphorbia lirucalli Pencil tree Eustachys petraea Pinewoods fingergrass Ficus carica Edible fig Ficus microcarpa Chinese banyan Ficus rubiginosa Fort Jackson fig Ficus sp Fimbristylis cymosa Firmbristylis dichotoma Gardenia tailensis Tahitian gardenia Gossypium hirsutum Cotton Gossypium hirsutum Upland cotton Hedychium coronarium Helianthus annuus Heliotropium anoraumatum Heliotropium anoraumatum Heliotropium anoraumatum Heliotropium anoraumatum Heliotropium anoraumatum Heliotropium anoraumatum Heliotropium promea gelalis Hymenocallis litoralis Beach spider lily Hymenocallis litoralis Symeet potato Sweet potato Sweet potato Japanese love grass Ititte lovegrass Filistic Unequatica Sweet potato Beach morning glory	Eichhornia crassipes	Water hyacinth
Epipremnum pinnatum Eragrostis amabilis Japanese love grass Eragrostis minor Ilittle lovegrass Erignostis scabrillora Fijian lovegrass Eryngium foetidum False Chinese parsley Erythrina variegata var. orientalis Indian coral tree Euphorbia cyathophora Wild poinsettia Euphorbia lactea Mottled candlestick tree Euphorbia milii Crown of thorns Euphorbia lirucalli Eustachys petraea Ficus carica Ficus microcarpa Chinese banyan Ficus rubiginosa Ficus sp Fimbristylis cymosa Fimbristylis dichotoma Forked fimbry Gardenia taitensis Gomphrena globosa Gossypium hirsutum Cotton Gossypium hirsutum Helianthus annuus Heliotropium procumbens var. depressum Hibiscus sp Houraparaerae spp. brasiliensis	Eleusine indica	goosegrass
Eragrostis minor little lovegrass Eragrostis scabriflora Fijian lovegrass Erngistis scabriflora Fijian lovegrass Erngistin foelidum False Chinese parsley Erythrina variegata var. orientalis Indian coral tree Euphorbia cyathophora wild poinsettia Euphorbia actea Mottled candlestick tree Euphorbia pulcherrima Poinsettia	Epipremnum pinnatum	
Eragrostis minor little lovegrass Eragrostis scabriflora Fijian lovegrass Eryngium foetidum False Chinese parsley Erythrina variegata var. orientalis Indian coral tree Euphorbia cyathophora wild poinsettia Euphorbia lactea Mottled candlestick tree Euphorbia milii Crown of thorns Euphorbia pulcherrima Poinsettia Euphorbia pulcherrima Pencil tree Eustachys petraea Pinewoods fingergrass Ficus carica Edible fig Ficus microcarpa Chinese banyan Ficus rubiginosa Port Jackson fig Ficus sp fig sp. Fimbristylis cymosa button sedge Fimbristylis dichotoma Forked fimbry Gardenia tailensis Tahitian gardenia Gomphrena globosa Globe amaranth Gossypium hirsulum Upland cotton Hedychium coronarium White ginger Helianthus annuus Common sunflower Heliotropium procumbens var. depressum flour-spike heliotrope Hibiscus sp hibiscus sp.		Japanese love grass
Eragrostis scabriflora Eryngium foetidum False Chinese parsley Erythrina variegata var. orientalis Euphorbia cyathophora Euphorbia lactea Euphorbia lactea Euphorbia pulcherrima Euphorbia pulcherrima Euphorbia pulcherrima Euphorbia pulcherrima Euphorbia pulcherrima Euphorbia firucalii Pencil tree Eustachys petraea Pinewoods fingergrass Ficus carica Edible fig Ficus microcarpa Chinese banyan Ficus rubiginosa Port Jackson fig Ficus sp fig sp. Firmbristylis cymosa Firmbristylis dichotoma Farked fimbry Gardenia tallensis Gomphrena globosa Globe amaranth Gossypium hirsutum Gossypium hirsutum Hediotropium anomalum Helianthus annuus Heliotropium procumbens var. depressum Hibiscus sp Hibiscus sp hibiscus sp. Hibiscus sp hibiscus sp. Hau Hymenocallis littoralis Beach spider lily Hymenocallis pedalis Synea barsiliensis Synea parsiliensis Synea parsiliensis Synea parsiliensis Fijan lovegrassy Indian coral tree Euphorbia decide and losticate Heliotropium procumbens var. depressum House spider lily Hymenocallis littoralis Hymenocallis pedalis Spider lily Ipomoea pas-caprae spp. brasiliensis		
Eryngium foetidum Erythrina variegata var. orientalis Indian coral tree Euphorbia cyalhophora Wild poinsettia Euphorbia lactea Euphorbia pulcherrima Euphorbia pulcherrima Poinsettia Euphorbia tirucalli Eustachys petraea Pinewoods fingergrass Ficus carica Edible fig Ficus microcarpa Ficus microcarpa Ficus rubiginosa Port Jackson fig Ficus sp Fimbristylis cymosa Firius sichotoma Forked fimbry Gardenia taitensis Gomphrena globosa Goibe amaranth Gossypium hirsutum Heliotropium anomalum Heliotropium procumbens var. depressum Hymenocallis littoralis Pencil tree Eustachys petraea Pinewoods fingergrass Ficus carica Edible fig Ficus rubiginosa Port Jackson fig Ficus sp Finbristylis cymosa Forked fimbry Gardenia taitensis Gomphrena globosa Globe amaranth Cotton Gossypium hirsutum Upland cotton Hedychium coronarium Heliotropium procumbens var. depressum Heliotropium procumbens var. depressum Heliotropium procumbens var. depressum Hymenocallis littoralis Beach spider lily Hymenocallis pedalis Spider lily Swamp morning-glory Ipomoea patatas Sweet potato beach morning glory	Eragrostis scabriflora	
Erythrina variegata var. orientalis Euphorbia cyathophora Euphorbia lactea Euphorbia lactea Euphorbia milii Crown of thorns Euphorbia pulcherrima Euphorbia tirucalli Eustachys petraea Ficus carica Ficus microcarpa Ficus rubiginosa Firus rubiginosa Findristylis cymosa Fimbristylis dichotoma Gardenia taitensis Gomphrena globosa Gossypium hirsutum Cotton Gossypium hirsutum Heliantropium anomalum Heliotropium procumbens var. depressum Hymenocallis pedalis Ipomoea aquatica Ipomoea pas-caprae spp. brasiliensis Indian coral tree wild poinsettia Wild poinsettia Mottled candlestick tree Mottled candlestick tree Wild poinsettia Mottled candlestick tree Euphorbia divoralestick tree Porown of thorns Euphorbia divoralestick tree Cown of thorns Euphorbia divoralestick Pencil tree Pinewoods fingergrass Finestida Pont Jackson fig Forked fingy Forked fimbry Gardenia taitensis Tahitian gardenia Golobe amaranth Cotton Gossypium hirsutum Cotton Gossypium hirsutum Upland cotton Hedychium coronarium Helianthus annuus Hinahina Heliotropium procumbens var. depressum four-spike heliotrope Hibiscus sp Hibiscus sp Hibiscus sp. Hibiscus hibiscus sp. Hibiscus sp. Holiotropium procumbens var. depressum four-spike heliotrope Hibiscus sp. Hibiscus sp. Hibiscus sp. Hibiscus sp. Holiotropium procumbens var. depressum four-spike heliotrope Hibiscus sp. Hibiscus sp. Hibiscus sp. Hibiscus sp. Hippomoea aqualica Sweet potato beach morning glory	Eryngium foetidum	
Euphorbia cyathophora wild poinsettia Euphorbia lactea Mottled candlestick tree Euphorbia milii Crown of thorns Euphorbia pulcherrima Poinsettia Euphorbia tirucalli Pencil tree Eustachys petraea Pinewoods fingergrass Ficus carica Edible fig Ficus rabiginosa Port Jackson fig Ficus rubiginosa Port Jackson fig Ficus sp fig sp. Fimbristylis cymosa Forked fimbry Gardenia taliensis Tahitian gardenia Gomphrena globosa Globe amaranth Gossyplum hirsutum Cotton Gossyplum hirsutum Upland cotton Hedychium coronarium White ginger Helialthus annuus Common sunflower Helialtropium anomalum Hinahina Heliotropium procumbens var. depressum four-spike heliotrope Hibiscus sp hibiscus sp. Hibiscus tiliaceus Hau Hymenocallis littoralis Beach spider lily Hymenocallis pedalis Spider lily Ipomoea aquatica Swamp morning-glory Ipomoea batalas <	Erythrina variegata var. orientalis	
Euphorbia lactea Mottled candlestick tree Euphorbia milli Crown of thorns Euphorbia pulcherrima Poinsettia Euphorbia lirucalli Pencil tree Eustachys petraea Pinewoods fingergrass Ficus carica Edible fig Ficus microcarpa Chinese banyan Ficus rubiginosa Port Jackson fig Ficus sp Figs p. Fimbristylis cymosa button sedge Finbristylis dichotoma Forked fimbry Gardenia taitensis Tahitlan gardenia Gonsyplum hirsutum Cotton Gossyplum hirsutum upland cotton Hedychium coronarium White ginger Helianthus annuus Common sunflower Heliotropium anomalum Hinahina Heliotropium procumbens var. depressum four-spike heliotrope Hibiscus sp Hibiscus sp Hau Hymenocallis littoralis Spider lily Ipomoea aquatica Sweet potato Jeonoca trailing trailing si		wild poinsettia
Euphorbia milli Crown of thorns Euphorbia pulcherrima Poinsettia Euphorbia tirucalli Pencil tree Eustachys petraea Pinewoods fingergrass Ficus carica Edible fig Ficus microcarpa Chinese banyan Ficus rubiginosa Port Jackson fig Ficus sp fig sp. Fimbristylis cymosa button sedge Fimbristylis dichotoma Forked fimbry Gardenia taitensis Tahittan gardenia Gonsypium hirsutum Cotton Gossypium hirsutum Upland cotton Hedychium coronarium White ginger Helianthus annuus Common sunflower Heliotropium anomalum Hinahina Heliotropium procumbens var. depressum four-spike heliotrope Hibiscus siliaceus Hau Hymenocallis littoralis Beach spider lily Hymenocallis pedalis Spider lily Ipomoea aqualica Swamp morning-glory Ipomoea batatas beach morning glory Edibicus viliaceus Beach morning glory		Mottled candlestick tree
Euphorbia pulcherrima Poinsettia Euphorbia tirucalli Pencil tree Eustachys petraea Pinewoods fingergrass Ficus carica Edible fig Ficus microcarpa Chinese banyan Ficus rubiginosa Port Jackson fig Ficus sp fig sp. Fimbristylis cymosa button sedge Fimbristylis dichotoma Forked fimbry Gardenia taitensis Tahitian gardenia Gomphrena globosa Globe amaranth Gossypium hirsutum Cotton Gossypium hirsutum Upland cotton Hedychium coronarium White ginger Helianthus annuus Common sunflower Heliotropium anomalum Hinahina Heliotropium procumbens var. depressum four-spike heliotrope Hibiscus sp hibiscus sp. Hibiscus tiliaceus Hau Hymenocallis littoralis Beach spider lily Hymenocallis pedalis Spider lily Ipomoea aqualica Swamp morning-glory Ipomoea batatas beach morning glory		Crown of thorns
Euphorbia tirucalliPencil treeEustachys petraeaPinewoods fingergrassFicus caricaEdible figFicus microcarpaChinese banyanFicus rubiginosaPort Jackson figFicus spfig sp.Fimbristylis cymosabutton sedgeFimbristylis dichotomaForked fimbryGardenia taitensisTahitian gardeniaGomphrena globosaGlobe amaranthGossypium hirsutumCottonGossypium hirsutumupland cottonHedychium coronariumWhite gingerHelianthus annuusCommon sunflowerHeliotropium anomalumHinahinaHeliotropium procumbens var. depressumfour-spike heliotropeHibiscus sphibiscus sp.Hibiscus tiliaceusHauHymenocallis littoralisBeach spider lilyHymenocallis pedalisSpider lilyIpomoea aquaticaSwamp morning-gloryIpomoea batatasSweet potatoIpomoea pes-caprae spp. brasiliensisbeach morning glory	Euphorbia pulcherrima	Poinsettia
Eustachys petraea Pinewoods fingergrass Ficus carica Edible fig Ficus microcarpa Chinese banyan Ficus rubiginosa Port Jackson fig Ficus sp fig sp. Fimbristylis cymosa button sedge Fimbristylis dichotoma Forked fimbry Gardenia taitensis Tahitian gardenia Gomphrena globosa Globe amaranth Gossypium hirsutum Cotton Gossypium hirsutum upland cotton Hedychium coronarium White ginger Helianthus annuus Common sunflower Heliotropium anomalum Hinahina Heliotropium procumbens var. depressum Hibiscus sp hibiscus sp. Hibiscus sp Hau Hymenocallis littoralis Beach spider lily Ipomoea aquatica Swamp morning-glory Ipomoea batatas Ipomoea pes-caprae spp. brasiliensis beach morning glory	Euphorbia tirucalli	Pencil tree
Ficus caricaEdible figFicus microcarpaChinese banyanFicus rubiginosaPort Jackson figFicus spfig sp.Fimbristylis cymosabutton sedgeFimbristylis dichotomaForked fimbryGardenia taitensisTahitian gardeniaGomphrena globosaGlobe amaranthGossypium hirsutumCottonGossypium hirsutumupland cottonHedychium coronariumWhite gingerHelianthus annuusCommon sunflowerHeliotropium anomalumHinahinaHeliotropium procumbens var. depressumfour-spike heliotropeHibiscus sphibiscus sp.Hibiscus tiliaceusHauHymenocallis littoralisBeach spider lilyHymenocallis pedalisSpider lilyIpomoea aquaticaSwamp morning-gloryIpomoea batatasSweet potatoIpomoea pes-caprae spp. brasiliensisbeach morning glory		Pinewoods fingergrass
Ficus rubiginosaPort Jackson figFicus spfig sp.Fimbristylis cymosabutton sedgeFimbristylis dichotomaForked fimbryGardenia taitensisTahitian gardeniaGomphrena globosaGlobe amaranthGossypium hirsutumCottonGossypium hirsutumupland cottonHedychium coronariumWhite gingerHelianthus annuusCommon sunflowerHeliotropium anomalumHinahinaHeliotropium procumbens var. depressumfour-spike heliotropeHibiscus sphibiscus spHibiscus tiliaceusHauHymenocallis littoralisBeach spider lilyHymenocallis pedalisSpider lilyIpomoea aquaticaSwamp morning-gloryIpomoea batatasSweet potatoIpomoea pes-caprae spp. brasiliensisbeach morning glory		
Ficus rubiginosaPort Jackson figFicus spfig sp.Fimbristylis cymosabutton sedgeFimbristylis dichotomaForked fimbryGardenia taitensisTahitian gardeniaGomphrena globosaGlobe amaranthGossypium hirsutumCottonGossypium hirsutumupland cottonHedychium coronariumWhite gingerHelianthus annuusCommon sunflowerHeliotropium anomalumHinahinaHeliotropium procumbens var. depressumfour-spike heliotropeHibiscus sphibiscus spHibiscus tiliaceusHauHymenocallis littoralisBeach spider lilyHymenocallis pedalisSpider lilyIpomoea aquaticaSwamp morning-gloryIpomoea batatasSweet potatoIpomoea pes-caprae spp. brasiliensisbeach morning glory	Ficus microcarpa	Chinese banyan
Ficus sp fig sp. Fimbristylis cymosa button sedge Fimbristylis dichotoma Forked fimbry Gardenia taitensis Tahitian gardenia Gomphrena globosa Globe amaranth Gossypium hirsutum Cotton Gossypium hirsutum upland cotton Hedychium coronarium White ginger Helianthus annuus Common sunflower Heliotropium anomalum Hinahina Heliotropium procumbens var. depressum four-spike heliotrope Hibiscus sp hibiscus sp. Hibiscus tiliaceus Hau Hymenocallis littoralis Beach spider lily Hymenocallis pedalis Ipomoea aquatica Swamp morning-glory Ipomoea pes-caprae spp. brasiliensis beach morning glory	Ficus rubiginosa	
Fimbristylis cymosa Fimbristylis dichotoma Forked fimbry Gardenia taitensis Gomphrena globosa Globe amaranth Gossypium hirsutum Cotton Gossypium hirsutum Upland cotton Hedychium coronarium Helianthus annuus Heliotropium anomalum Heliotropium procumbens var. depressum Hibiscus sp Hibiscus sp Hibiscus tiliaceus Hau Hymenocallis littoralis Beach spider lily Hymenocallis pedalis Ipomoea aquatica Swamp morning-glory Ipomoea pes-caprae spp. brasiliensis button sedge Forked fimbry Tahitian sedge Forked fimbry Tahitian gardenia Eokademaranth Cotton White ginger Common sunflower Hinahina Four-spike heliotrope Hibiscus sp. Hau Hymenocallis littoralis Beach spider lily Spider lily Spider lily Ipomoea pes-caprae spp. brasiliensis		fig sp.
Fimbristylis dichotoma Gardenia taitensis Tahitian gardenia Gomphrena globosa Globe amaranth Cotton Gossypium hirsutum Cotton Hedychium coronarium Helianthus annuus Heliotropium anomalum Heliotropium procumbens var. depressum Hibiscus sp Hibiscus sp Hibiscus tiliaceus Hau Hymenocallis littoralis Hymenocallis pedalis Ipomoea aquatica Ipomoea pes-caprae spp. brasiliensis Forked fimbry Tahitian gardenia Forked fimbry Tahitian gardenia Forked fimbry Tahitian gardenia Forked fimbry Tahitian gardenia Edobe amaranth Cotton White ginger Common sunflower Hinahina four-spike heliotrope Hibiscus sp. Hau Hymenocallis littoralis Beach spider lily Syider lily Swamp morning-glory Ipomoea pes-caprae spp. brasiliensis		
Gardenia taitensisTahitian gardeniaGomphrena globosaGlobe amaranthGossypium hirsutumCottonGossypium hirsutumupland cottonHedychium coronariumWhite gingerHelianthus annuusCommon sunflowerHeliotropium anomalumHinahinaHeliotropium procumbens var. depressumfour-spike heliotropeHibiscus sphibiscus spHibiscus tiliaceusHauHymenocallis littoralisBeach spider lilyHymenocallis pedalisSpider lilyIpomoea aquaticaSwamp morning-gloryIpomoea batatasSweet potatoIpomoea pes-caprae spp. brasiliensisbeach morning glory		
Gomphrena globosa Gossypium hirsutum Cotton Gossypium hirsutum Upland cotton Hedychium coronarium Helianthus annuus Common sunflower Heliotropium anomalum Heliotropium procumbens var. depressum Hinahina Heliotropium procumbens var. depressum Hibiscus sp Hibiscus sp Hibiscus tiliaceus Hau Hymenocallis littoralis Beach spider lily Hymenocallis pedalis Ipomoea aquatica Swamp morning-glory Ipomoea pes-caprae spp. brasiliensis Beach morning glory	,	
Gossypium hirsutumCottonGossypium hirsutumupland cottonHedychium coronariumWhite gingerHelianthus annuusCommon sunflowerHeliotropium anomalumHinahinaHeliotropium procumbens var. depressumfour-spike heliotropeHibiscus sphibiscus spHibiscus tiliaceusHauHymenocallis littoralisBeach spider lilyHymenocallis pedalisSpider lilyIpomoea aquaticaSwamp morning-gloryIpomoea batatasSweet potatoIpomoea pes-caprae spp. brasiliensisbeach morning glory	Gomphrena globosa	
Gossypium hirsutumupland cottonHedychium coronariumWhite gingerHelianthus annuusCommon sunflowerHeliotropium anomalumHinahinaHeliotropium procumbens var. depressumfour-spike heliotropeHibiscus sphibiscus spHibiscus tiliaceusHauHymenocallis littoralisBeach spider lilyHymenocallis pedalisSpider lilyIpomoea aquaticaSwamp morning-gloryIpomoea batatasSweet potatoIpomoea pes-caprae spp. brasiliensisbeach morning glory		Cotton
Hedychium coronariumWhite gingerHelianthus annuusCommon sunflowerHeliotropium anomalumHinahinaHeliotropium procumbens var. depressumfour-spike heliotropeHibiscus sphibiscus spHibiscus tiliaceusHauHymenocallis littoralisBeach spider lilyHymenocallis pedalisSpider lilyIpomoea aquaticaSwamp morning-gloryIpomoea batatasSweet potatoIpomoea pes-caprae spp. brasiliensisbeach morning glory		upland cotton
Helianthus annuusCommon sunflowerHeliotropium anomalumHinahinaHeliotropium procumbens var. depressumfour-spike heliotropeHibiscus sphibiscus spHibiscus tiliaceusHauHymenocallis littoralisBeach spider lilyHymenocallis pedalisSpider lilyIpomoea aquaticaSwamp morning-gloryIpomoea batatasSweet potatoIpomoea pes-caprae spp. brasiliensisbeach morning glory		
Heliotropium procumbens var. depressumfour-spike heliotropeHibiscus sphibiscus spHibiscus tiliaceusHauHymenocallis littoralisBeach spider lilyHymenocallis pedalisSpider lilyIpomoea aquaticaSwamp morning-gloryIpomoea batalasSweet potatoIpomoea pes-caprae spp. brasiliensisbeach morning glory		
Hibiscus sphibiscus spHibiscus tiliaceusHauHymenocallis littoralisBeach spider lilyHymenocallis pedalisSpider lilyIpomoea aquaticaSwamp morning-gloryIpomoea batatasSweet potatoIpomoea pes-caprae spp. brasiliensisbeach morning glory	Heliotropium anomalum	Hinahina
Hibiscus sphibiscus spHibiscus tiliaceusHauHymenocallis littoralisBeach spider lilyHymenocallis pedalisSpider lilyIpomoea aquaticaSwamp morning-gloryIpomoea batatasSweet potatoIpomoea pes-caprae spp. brasiliensisbeach morning glory	Heliotropium procumbens var. depressum	four-spike heliotrope
Hibiscus tiliaceusHauHymenocallis littoralisBeach spider lilyHymenocallis pedalisSpider lilyIpomoea aquaticaSwamp morning-gloryIpomoea batatasSweet potatoIpomoea pes-caprae spp. brasiliensisbeach morning glory		
Hymenocallis littoralisBeach spider lilyHymenocallis pedalisSpider lilyIpomoea aquaticaSwamp morning-gloryIpomoea batatasSweet potatoIpomoea pes-caprae spp. brasiliensisbeach morning glory		Hau
Hymenocallis pedalisSpider lilyIpomoea aquaticaSwamp morning-gloryIpomoea batatasSweet potatoIpomoea pes-caprae spp. brasiliensisbeach morning glory		Beach spider lily
Ipomoea batatasSweet potatoIpomoea pes-caprae spp. brasiliensisbeach morning glory	Hymenocallis pedalis	. ,
Ipomoea batatasSweet potatoIpomoea pes-caprae spp. brasiliensisbeach morning glory	Ipomoea aquatica	Swamp morning-glory
	Ipomoea pes-caprae spp. brasiliensis	beach morning glory
Ipomoea violacea beach moonflower	Ipomoea violacea	beach moonflower
lxora sp. lxora		
Jasminum sambac Arabian jasmine		
Jatropha integerrima Rose-flowered Jatropha		,
Kalanchoe pinnata Cathedral bells		
Kalanchoe daigremontiana Kalanchoe		
Kalanchoe delagoensis Chandelier plant		
Kalanchoe pinnata Air plant		
Lactuca sativa Lettuce		

Scientific Name	Common Name
Lepidium bidentatum	Kunana pepperwort
Lepturus gasparricensis	
Lepturus repens	Pacific Island thintail
Leucaena leucocephala	Tangantangan
Lobularia maritima	Sweet alyssum
Mangifera indica	Mango
Manilkara zapota	Chicle
Momordica charantia	bitter melon
Morella faya	Fire tree
Morinda citrifolia	Indian mulberry
Moringa oleifera	Horseradish tree
Musa acuminata	Banana
Nerium oleander	Oleander
Nicotiana tabacum	Tobacco
Nidularium sp.	Nest bromeliad
Noronhia emarginata	Madagascar olive
Nymphaea sp.	Waterlily
Ocimum basilicum	sweet basil
Ocimum tenuiflorum	holy basil
Opuntia littoralis	coastal pricklypear
Opuntia cochenillifera	Cochineal nopal cactus
Pandanus tectorius	Screwpine
Pandanus tectorius - variegated form	Variegated screwpine
Paspalum setaceum	thin pasplum
Paspalum vaginatum	seashore pasplum
Paspalum scrobiculatum	Knotgrass
Passiflora foetida var. hispida	Passion fruit
Passiflora sp.	Passion fruit
Pedilanthus bracteatus	Candelilla Slipper
Pedilanthus tithymaloides	Redbird flower
Pemphis acidula	Pemphis
Pennisetum polystachion	Feathery pennisetum
Petroselinum crispum	Parsley
Phaseolus coccineus	Scarlet runner bean
Phaseolus lunatus	Lima bean
Phaseolus vulgaris	String bean
Philodendron undulatum	Philodendron
Philodendron hederaceum var. oxycardium	Philodendron
Phoenix sp.	Date palm
Phyllanthus acidus	Otaheite gooseberry
Phyllanthus amarus	carry me seed
Phymatosorus scolopendria	Laua'e fern
Pilea microphylla	Artillery plant
Piper lolot	Lolot
Pisonia grandis	Pisonia
Pithecellobium dulce	Manila tamarind
Pluchea carolinensis	Sour bush
Pluchea odorata	Sweetscent

Scientific Name	Common Name
Plumeria obtusa	Singapore Plumeria
Plumeria rubra	Red Plumeria
Plumeria sp.	plumeria sp.
Polyscias fruticosa	Ming aralia, Elegans
Polyscias guilfoylei	Wild coffee
Polyscias scutellaria	Balfour aralia, Balfourniana
Portulaca australis	Purslane
Portulaca cv.	Wildfire
Portulaca lutea	yellow purslane
Portulaca oleracea	Common purslane
Portulaca pilosa	Akulikuli
Portulaca samoensis	
Portulaca sp	purslane sp.
Pseuderanthemum carruthersii var. atropurpure	Purple false eranthemum
Pseuderanthemum carruthersii var. carruthersii	Eldorado
Psidium guajava	Guava
Psophocarpus tetragonolobus	Wing bean
Raphanus sativus	Daikon
Raphanus sativus	Radish
Ricinus communis	Castor bean
Rosa hybrid	Rose
Sansevieria trifasciata	Bowstring hemp
Sansevieria roxburghiana	
Scaevola sericea var. taccada	scaevola
Schefflera actinophylla	Octopus tree
Sedum sp.	stonecrop sp.
Sempervivum tectorum	Common houseleek
Sesbania grandiflora	Sesban
Sesuvium portulacastrum	seaside purslane
Setaria verticillata	Bristly foxtail
Sida fallax	ilima
Solanum lycopersicum	Tomato
Solanum torvum	Wild tomato
Solanum melongena	eggplant
Solenostemon scutellarioides	Coleus
Sonchus oleraceus	thistle Aztec
Sorghum bicolor	Sweet sorghum
Spondias pinnata	Amra
Stachytarpheta cayennensis	Nettle-leaved vervain
Stachytarpheta jamaicensis	Jamaican vervain
Strelitzia reginae	Bird-of-paradise
Syngonium auritum	Syngonium
Tagetes erecta	marigold
Tagetes patula	French marigold
Tamarindus indica	Tamarind
Terminalia catappa	Indian almond
Thespesia populnea	Milo
Tournefortia argentea	tournefortia

Scientific Name	Common Name	
Tradescantia pallida	Purple Tradescantia	
Tradescantia spathacea	Oyster plant	
Tribulus cistoides	Puncture vine	
Tribulus terrestris	Puncture vine	
Tridax procumbens	coatbuttons	
Vigna unguiculata ssp. sesquipedalis	Yard-long bean	
Vitex trifolia	Blue vitex	
Waltheria indica	uhaloa	
Zea mays	Corn	
Zinnia violacea	Zinnia	
Ziziphus mauritiana	Indian jujube	
Zoysia matrella	Manila grass	

Source: Vegetation of Wake.pdf (fws.gov).

Appendix K. List of Fish Species Reported at Wake Atoll

··-	ndix K. List of Fish Species
Name	DON'T DATA (MILL CL. 1)
	DONTIDAE (Whale Shark)
Rhincod	on typus RHINIDAE (Requiem Sharks)
	hinus amblyrhynchos
	hinus melanopterus
	commersoni
	don obesus
	ATIDAE (Eagle Rays)
	us narinari
	DAE (Manta Rays)
Albula g	lossodonta
MORING	GUIDAE (Spaghetti Eels)
Moringu	a abbreviata
CHLOPS	IDAE (False Morays)
Kaupich	thys sp.
MURAEI	NIDAE (Moray Eels)
Anarchio	as sp.
	as cantonensis
	as seychellensis
	leucotaenia
,	nuraena zebra
-,	horax buroensis
,	horax enigmaticus
,	horax fiavimarginatus
,	ntis flavomarginata horax javanicus
,	horax juvunicus horax meleagris
,	horax meleagris
,	horax ruppelliae
	horax undulatus
,	tis undulata
,	ygius macrocephalus
Uroptery	ygius xanthopterus
	THIDAE (Snake Eels)
Myrichtl	nys colubrinus
Myrichtl	nys maculosus
Scolecen	chelys gymnota
	DAE (Conger and Garden Eels)
Conger	cinereus
	onger hassi
	AE (Milkfish)
Chanos (
	PHIDAE (Lanternfishes)
	num spinosum
	pelus spinosus
	DAE (Livebearing Brotulas)
	cichthys ilucoeteoides
	OAE (Mullets)
	gil crenilabis
Liza vaig Neomyv	
	us leuciscus
Spratello	OAE (Herrings)
•	
	TIDAE (Flyingfishes) rus poecilopterus
	us poecnopterus us volitans
	rus rondelitii
	MPHIDAE (Halfbeaks)
	imphus acutus acutus
,,,,,,,,,,,,,,,,,,,,,,,,,,,,,,,,,,,,,,,	p

Oxyporhampus micropterus

HOLOCENTRIDAE (Soldierfishes and Squirrelfishes)

Name	
Myripristis adusta	
Myripristis amaena	
Myripristis berndti	
Myripristis kuntee	
Myripristis murdjan	
Myripristis violacea	
Holocentrus opercularis	
Holocentrus samara	
Sargocentron melanospilos	
Holocentrus microstomus	
Holocentrus laeteoguttatus	
Neoniphon opercularis	
Sargocentrum spiniferum	
Holocentrus spinifer	
Sargocentron tiere	
SYGNATHIDAE (Pipefishes and Seahorses)	
Corythoichthys conspicillatus	
Doryrhampus excisus	
AULOSTOMIDAE (Trumpetfishes)	
Aulostomus chinensis	
FISTULARIIDAE (Cornetfishes)	
Fistularia commersonii	
SCORPAENIDAE (Scorpionfishes)	
Pterois antennata	
Scorpaenodes guamensis	
Sebastapistes ballieui	
Sebastapistes coniorta	
Sebastapistes fowleri	
Sebastapistes mauritiana	
Sebastapistes tinkhami	
CARACANTHIDAE (Orbiculate Velvetfishes)	
Caracanthus maculatus	
Caracanthus unipinna	
Family SERRANIDAE (Groupers and Sea Basses)	
Aporops bilinearis	
Canhalanhalis araus	

Aporops bilinearis
Cephalopholis argus
Cephalopholis spiloparaea
Cephalopholis urodeta
Epinephelus fasciatus
Epinephelus hexagonatus
Epinephelus lanceolatus

Family SERRANIDAE (Groupers and Sea Basses)

Epinephelus merra
Epinephelus polyphekadion
Epinephelus microdon
Epinephelus tauvina
Pseudanthias pascalus
Epinephelus spilotoceps
Epinephelus tauvina
Liopropoma tonstrinum
Plectranthias longimanus
Pleetranthias nanus

Plectranthias winniensis Pseudanthias pascalus

Pseudanthias ventralis Pseudogramma polyacantha

/ariola louti

Variola louti

CIRRHITIDAE (Hawkfishes)

Amblycirrhitus bimacula Cirrhitus maculatus Neocirrhites armatus Paracirrhites arcatus Name

Paracirrhites forsteri

Paracirrhites hemistictus

PSEUDOCHROMIDAE (Dottybacks)

Pseudochromis sp.

Pseudoplesiops sp.

PRIACANTHIDAE (Bigeyes, Glasseyes)

Heteropriacanthus cruentatus

APOGONIDAE (Cardinalfishes)

Apogon eoeeineus

Apogon cyanosoma

Apogon doryssa

Apogon exostigma

Apogon fuscus

Apogon kallopterus

Apogon savayensis

Apogon susanae

Apogon taeniophorus

Cheilodipterus macrodon

Cheilodipterus quinquelineata

Powleria isostigma

MALACANTHIDAE (Sand Tilefishes)

Malaeanthus brevirostris

ECHENEIDAE (Remoras)

Remora remora

Remora osteoehi

CORYPHAENIDAE (Dolphinfishes)

Coryphaena hippurus

CARANGIDAE (Jacks)

Seomberoides lysan

Seriola rivoliana

Traehinotus baillonii

LUTJANIDAE (Snappers)

Aphareus furea

Aprion vireseens

Lutjanus fulvus

Lutjanus monostigma

Macolor niger

LETHRINIDAE (Emperors)

Lethrinus obsoletus

Lethrinus rubriopereulatus

Monotaxis grandoculis

Lethrinus kallopterus

Lethrinus ramak

MULLIDAE (Goatfishes)

Mulloidichthys flavolineatus Mulloidichthys vanicolensis

Parupeneus barberinus

Parupeneus cyclostomus

Parupeneus insularis

Parupeneus multifasciatus

Parupeneus pleurostigma

Upeneus arge

Mulloides vanicolensis

Parupeneus bifasciatus

PEMPHERIDAE (Sweepers)

Pempheris oualensis

CHAETODONTIDAE (Butterflyfishes)

Chaetodon auriga

Chaetodon ephippium

Chaetodon lineolatus

Chaetodon lunula

Name

Chaetodon ornatissimus

Chaetodon punctatofasciatus

Chaetodon quadrimaculatus

Chaetodon reticulatus

Chaetodon semeion

Chaetodon ulietensis

Chaetodon unimaculatus

Forcipiger flavissimus

Forcipiger longirostris

Hemitaurichthys thompsoni

Heniochus acuminatus

Chaetodon oxycephalus

POMACANTHIDAE (Angelfishes)

Centropyge flavissima

Centropyge Ioricula

Centropyge multicolor

KYPHOSIDAE (Rudderfishes, Sea Chubs)

Kyphosus bigibbus

Kyphosus cinerascens

KUHLIIDAE (Flagtails)

Kuhlia sandvicensis

OPLEGNATHIDAE (Knifejaws)

Oplegnathus punctatus

CARANGIDAE (Jacks)

Carangoides ferdau

Carangoides orthogrammus

Caranx ignobilis

Caranx lugubris

Caranx melampygus

Caranx sexfaseiatus

Deeapturus maearellus Elaaatis bipinnulatas

Gnathanodon speeiosus

Decapterus macarellus

Carangoides orthogrammus

Caranx lugubris

Caranx melampygus

Caranx sexfaciatus

POMACENTRIDAE (Damselfishes)

Abudefduf septemfasciatus

Abudefduf sordidus

Abudefduf vaigiensis

Abudefduf saxatilis

Chromis acares

Chromis agilis

Chromis vanderbilti

Chromis viridis

Chrysiptera biocellata

Chrysiptera brownriggii

Chrysiptera glauca

Dascyllus aruanus

Plectroglyphidodon dickii

Plectroglyphidodon imparipennis

 ${\it Plectroglyphidodon\ johnstonianus}$

 ${\it Plectroglyphidodon\ lacrymatus}$

Plectroglyphidodon phoenixensis

Stegastes albifasciatus

Stegastes fasciolatus

Stegastes nigricans

LABRIDAE (Wrasses)

Ammolabrus diems

Anampses caeruleopunctatus

Name

Bodianus anthioides

Cheilinus chlorourus

Cheilinus fasciatus

Cheilinus trilobatus

Cheilinus undulatus

Coris aygula

Epibulis insidiator

Gomphosus varius

Halichoeres biocellatus

Halichoeres margaritaceus

Halichoeres ornatissimus

Halichoeres trimaculatus

Hemigymnus fasciatus

Iniistius sp.

Labroides bicolor

Labroides dimidiatus

Labroides pectoralis

Labroides rubrolabiatus

Novaculichthys taeniouris

Oxycheilinus diagrammus

Oxycheilinus orientalis

GOBIIDAE (Gobies)

Amblygobius phalaena

Asterropteryx semipunctatus

Bathygobius fuscus

Cabillus tongarevae

Coryphopterus duospilus

Coryphopterus neophytus

Coryphopterus sp.

Ctenogobiops aurocingulus

Ctenogobiops feroculus

Ctenogobiops pomastietus

Eviota alfelei

Eviota epiphanes

Eviota saipanensis

Favonigobius sp.

Gnatholepis cauerensis

Gobiodon rivulatus

Paragobiodon lacunicolus

Priolepis kappa

Priolepis semidoliatus

Trimma sp.

MICRODESMIDAE (Dartfishes and Wormfishes)

Ptereleotris evides

Ptereleotris microlepis

SIGANIDAE (Rabbitfishes)

Siganus argenteus

ZANCLIDAE (Moorish Idol)

Zanclus cornutus

ACANTHURIDAE (Surgeonfishes)

Acanthurus achilles

Acanthurus blochii

Acanthurus guttatus

Acanthurus leucopareius

Acanthurus nigricans

Acanthurus nigricauda

Acanthurus nigrofuscus

Acanthurus nigroris

Acanthurus nubilus

Name

Acanthurus olivaceus

Acanthurus thompsoni

Acanthurus triostegus

Ctenochaetus cyanocheilus

Ctenochaetus hawaiiensis

Ctenochaetus striatus

Naso brevirostris

Naso hexacanthus

Naso lituratus

Naso unicornis

Naso vlamingii

Zebrasoma flavescens

Zebrasoma veliferum

SPHYRAENIDAE (Barracudas)

Sphyraena barracuda

SCOMBRIDAE (Tunas and Mackerels)

Acanthocybium solanderi

Euthynnus affinis

Katsuwonus pelamis

Thunnus alalunga

Thunnus albacares

Thunnus obesus

ISTIOPHORIDAE (Billfishes)

Istiophorus platypterus

Makaira indica

Makaira mazara

Tetrapturus angustirostris

Tetrapturus audax

NOMEIDAE (Driftfishes)

Cubiceps pauciradiatus

BOTHIDAE (Lefteve Flounders)

Bothus mancus

Bothus pantherinus

BALISTIDAE (Triggerfishes) Balistoides viridescens

Melichthys niger

Melichthys vidua

Rhinecanthus aculeatus

Rhinecanthus rectangulus

Sufflamen bursa

Xanthichthys mento

MONACANTHIDAE (Filefishes)

Aluterus scriptus

Cantherhines dumerilii

OSTRACIIDAE(Trunkfishes, Boxfishes)

Ostracion cubicus

Ostracion meleagris

TETRAODONTIDAE (Puffers)

Arothron hispidus

Arothron meleagris

Arothron stellatus

Canthigaster amboinensis

Canthigaster janthinoptera

Canthigaster solandri

DIODONTIDAE (Porcupinefishes)

Diodon hystrix

ALBULIDAE (Bonefish)

Albula vulpes

Source: USFWS, and NMFS. 1999. Table E-8. Fish Species Found on Wake Atoll. Retrieved February 18, 2021 from https://www.fws.gov/uploadedFiles/Region 1/NWRS/Zone 1/Pacific Reefs Complex/Wake Atoll/Documents/Fish%20of% 20Wake%20Atoll.pdf.

Appendix L. List of Coral Species Reported at Wake Atoll

Scleractinian Corals, Octocorals, Hydrozoans Corals and Other Anthozoa Reported at Wake Atoll from 1979 to 2005 Surveys.

Coral Name		Habitat Observed		
Scleractinian Corals	Fore Reef	Fore Reef Reef flat Lagoon		
Acanthastrea echinata	Х	Х	Х	
A. hillae	Χ			
Acropora abrotanoides	X			
A. aculeus (RL)	Х			
A. acuminate (RL)		Х	Χ	
A. cf. cerealis	Х			
A. formosa		Х	Χ	
A. humilis	X			
A. hyacinthus	X			
A. lutkeni	X			
A. cf. microclados	X			
A. nasuta	X	X	Χ	
A. ocellata sensu Randall	Х			
A. palmerae (RL)	X			
A. cf. striata			X	
A. surculosa	Х			
A. valida	X	X	X	
Acropora sp. (I)	X	X	X	
Acropora sp. (2)	X	^`		
Acropora sp. (3)	X		X	
Acropora sp. (4)	X			
Astreopora myriophthalma	X	Х		
A. randalli	X			
Cyphastrea chalcidicum	X	Х	Х	
C. microphthalma	X	^`		
C. serailia	X	X	X	
Echinopora lamellosa	X	7.		
Favia favus	X			
F. helianthoides	X			
F. matthai	X	X	X	
F. pallida	X	X	^	
F. speciosa	^	X		
F.stelligera	X	X		
Favia sp.	X	^		
Favites abdita	X	X	X	
F. complanata	X	^	^	
F.flexuosa	X	X		
F.halicora	X	X		
Fungia scutaria	X			
Goniastrea edwardsi	X		X	
G. favulus	X		^	
G. pectinata	X	X		
о. рышаа	^	^		

G. retiformis	Х	Х	
Hydnophora exesa	X		
Leptastrea aequalis		Х	
L. purpurea	X	X	
L. transversa	X	^	
Leptoria phrygia	X		
	X		
Leptoseris mycetoseroides	X		
Lobophyllia hemprichi	X		
Merulina ampliata	X		
Montastrea curta	X	X	
M. valenciennesi	X	Х	Х
Montipora danae	X		
M. foveolata	X		
M. grisea	X	X	Х
M hoffmeisteri	X	X	Χ
M. incrassata	X		
M. informis	X	Χ	
M. lobulata (RL)	X	Χ	Χ
M. marshallensis		Χ	
M. monasteriata	X		
M. tuberculosa	X		Χ
M. verrucosa	Χ		
Montipora sp. (2) sensu			
Randall	Χ		
Montipora sp. (5)	Χ		Χ
Montipora sp. (6)	Χ		
Montipora sp. (7)	X		
Montipora sp. (8)	X		Χ
Pavona duerdeni	X		
P. maldivensis	X		
P. varians	X	Х	Χ
Pavona sp. (1) sensu Randall	X	Λ.	Λ.
Platygyra daedalea	X	Х	
P. lamellina	X	, , , , , , , , , , , , , , , , , , ,	
P. sinensis	X		
Pocillopora damicornis	Λ	X	Х
		^	^
P. elegans (RL)	X		
P. eydouxi			
P. meandrina	X		
P. setchelli	X		
P. verrucosa	X		
Porites lichen			
P. lobata	X	X	X
P. lutea	X	X	Х
P. rus	X		
P. solida	X		

Psammocora profundacella	X		
Psammocora sp.	X	Χ	
Scapophyllia cylindrica	X		
Seriatopora hystrix		Х	
Stylophora mordax	X		
Symphyllia radians	X		
S. recta	X		
Tubastrea sp.	X		
Octocorallia Corals			
Lobophytum sp.	X		
Sarcophyton sp.	X	Χ	
Similaria sp.	X		
Stereonephthya sp.	X		
Hydrozoan Corals			
Millepora exaesa	X		
M. platyphylla	X		
Zoanthids			
Palvthoa sp.	X		
(1) accomitant automina, tubular inciniant auto	Lagrallitas are someres (1) this	سومر مالجارين اموما ومروسول	forms rodial

⁽¹⁾ caespitose colonies; tubular incipient axial corallites are common; (2) thick-branched, with nariform radial corallites; (3) corymbose colonies with nariform radial corallites; (4) caespitose colonies with tubular radial corallites; (5) encrusting colonies with coenosteal papillae; (6) encrusting colonies with prominent thecal papillae; (7) encrusting colonies with coenosteal papillae, often forming short ridges; (8) encrusting colonies with coenosteal papillae mostly forming short ridges.

Species denoted "*sensu* Randall" identified according to characteristics described in Randall and Myers (1983). RL =IUCN Red List of Threatened Species.

Source: Kenyon, J., Bonito, V., and Wilkinson, C. B. 2014. Characterization of Coral Communities at Wake Atoll in the Remote Central Pacific Ocean. Atoll Research Bulletin, 601:1-21.

Appendix M. NMFS Correspondence Regarding ESA Section 7 Concurrence and Impacts to Essential Fish Habitat

U.S. DEPARTMENT OF COMMERCE
National Oceanic and Atmospheric Administration
NATIONAL MARINE FISHERIES SERVICE

Pacific Islands Regional Office 1845 Wasp Blvd., Bldg 176 Honolulu, Hawaii 96818

(808) 725-5000 • Fax: (808) 725-5215

September 14, 2021

Dr. Jim Warren
Environmental Protection Specialist/Environmental Toxicologist
USDA-APHIS
PPD – Environmental and Risk Analyst Services
1200 Cherry Brook Drive, Suite 100
Little Rock, AR 72211

RE: Request for Informal ESA Consultation for the Wake Atoll Rat Eradication (Consultation Number, PIRO-2021-01852; I-PI-21-1949-AG)

Dear Dr. Warren:

On June 21, 2021, NOAA's National Marine Fisheries Service (NMFS) received your written request for concurrence for the U.S. Department of Agriculture Animal and Plant Health Inspection Services (USDA-APHIS) proposed action to eradicate rats at Wake Atoll using the anticoagulant rodenticide Brodifacoum-25W (B-25W). Based on the information provided to initiate consultation, you concluded that the proposed project is not likely to adversely affect (NLAA) the following endangered or threatened species under our jurisdiction: endangered Central South Pacific green turtles; endangered hawksbill turtles; threatened South Pacific Ocean loggerhead turtles; threatened olive Ridley turtles; endangered leatherback turtles; threatened Eastern Pacific scalloped hammerhead sharks; threatened giant manta rays; and the coral species *Acropora globiceps*, *Acropora jacquelineae*, *Acropora speciosa*. On July 13, 2021, we determined we had adequate information to complete our effects analysis and, per your request, acknowledged initiation of informal consultation.

This response to your request was prepared by us pursuant to Section 7 of the Endangered Species Act of 1973 (ESA), as amended (16 U.S.C. §1531 *et seq.*), updated regulations at 50 CFR 402 (84 FR 44976, 10/28/2019), and agency guidance for the preparation of letters of concurrence.

This letter underwent pre-dissemination review using standards for utility, integrity, and objectivity in compliance with applicable guidelines issued under the Data Quality Act (section 515 of the Treasury and General Government Appropriations Act for Fiscal Year 2001, Public Law 106-554. A complete record of this consultation is on file at the Pacific Island Regional Office, Honolulu, Hawaii.

Proposed Action

The eradication project at Wake Atoll consists of a primary eradication effort, followed by posteradication activities intended to increase the likelihood of a successful project outcome.

The primary eradication effort consists of two aerial applications of B-25W pellets across the entire land area of Wake Atoll at up to 45 pounds per acre, with an interval of approximately 21 days between applications. USDA-APHIS may apply a third supplemental aerial broadcast (at 45 pounds per acre) in areas with high bait disappearance.

Aerial broadcast of B-25W pellets will consists of using either a helicopter or an Unmanned Aerial Vehicle (UAV). Which method used will depend on site-specific conditions (weather conditions, habitat type, and pilot safety) at the time of the application. To make the rodenticide widely available, applications will cover the entire land area of the atoll. The baiting regime will follow the common practice of flying parallel, overlapping swaths across the island. On the coastal perimeter, deflectors are attached to either hopper and will prevent bait from entering into the marine environment.

The bait hopper is suspended approximately 10 m below the helicopter, and consist of a bait storage compartment, and remotely triggered, adjustable outflow gate that regulates bait flow. While the payload of the helicopter will be variable, it will range from 270 to 317 kg. The helicopter will fly at an altitude of approximately 50 m and at speeds of 50 to 100 km per hour. The UAV, on the other hand, is a gas-powered GPS-guided quad-rotor system that flies a preprogrammed route. The UAV has a much smaller payload (50 kg), so will have to land more frequently for bait pellets.

Any gaps in treatment coverage identified during aerial applications will typically be addressed on the same day to ensure bait availability for a minimum of four consecutive nights. Methods employed for gaps will include trapping and hand baiting applications of B-25W pellets or brodifacoum all-weather blocks using some combination of – bait bolas/sachets, floating or elevated bait stations, bait trays, bait stations, burrow baiting, and/or canopy baiting. In addition to brodifacoum, alternative rodenticides may be used in the gap treatments. A variety of ground application methods will be required due to the varied habitats and man-made structures present on Wake Atoll.

Post-eradication efforts consist of hand baiting or ground broadcast applications of pellets (up to 45 pounds per acre) in areas with continuing evidence of rat activity for a period up to eight months. The same gap application methods described above will be utilized in any posteradication efforts in areas with continued rat activity and other high-risk areas.

Brodifacoum (pellet or block products) will be the primary rodenticide active ingredient used and it will continue to be used during post-eradication activities. However, alternative anticoagulant rodenticides targeting localized sites such as commensal areas may be required to ensure the removal of any rats that may not be susceptible to the brodifacoum baits or find them unpalatable. The proposed alternative rodenticides include:

- DITRAC D-50 pellets Active ingredient, the anticoagulant rodenticide Diphacinone (0.005%). Distributed by hand, as well as used in bait stations, burrow baiting, and canopy baiting.
- ZP Tracking Powder Active ingredient, zinc phosphide (10%). Used in cases where rats will not consume baits and will be hand applied outside of man-made structures or into

- structural voids. When ingested by a rat, their stomach acid converts the zinc phosphide into the highly toxic phosphine, which is lethal.
- Bromethalin-100 Active ingredient, Bromethalin (0.01%). Used in bait stations, burrow, or subterranean baiting, or used in canopy baiting or floating bait station applications. Bromethalin inhibits adenosine triphosphate production in the brain of rats, and can be used to control warfarin-resistant rodents.

These alternative products, in addition to or instead of brodifacoum products, will be used by trained project staff to remove remaining Pacific rats (if any) for up to eight months after the primary broadcast applications.

USDA-APHIS-proposed Best Management Practices (BMPs)

To mitigate the risk of an adverse effect on listed species from the eradication activities described above, the USDA-APHIS has proposed to implement the following BMPs:

- No broadcast bait applications over uncovered, inland waterbodies, or over the lagoon,
- No rodenticide applications below the mean high tide water line except for floating and elevated bait stations, which can be placed between the mean low tide and mean high tide water lines in areas with no predictable wave action,
- Use of a B-25W formulation that is designed for use in wet and humid environments,
- Aerial and most ground broadcast applications will be made during the dry season to reduce the probability of runoff into aquatic habitats,
- No broadcast within 3.3 feet (1 m) of the water's edge for uncovered, inland, freshwater bodies,
- Use of a deflector shield (helicopter), directional spreader (UAV), or narrow swath bucket (helicopter or UAV) for aerial broadcast adjacent to waterbodies or along the shoreline,
- Use of hand broadcast or narrow baiting by helicopter or UAV for aerial broadcast adjacent to waterbodies, where feasible,
- Restrict aerial broadcast to when wind speeds are below 35 mph, reducing the likelihood of off-site deposition of pellets,
- Wells and water tanks will be covered during aerial broadcast. Alternately, hand broadcast, bait stations, bait trays, and bait sachets will be used around those specific areas.

Action Area

The action area is defined by regulation as all areas to be affected directly or indirectly by the Federal action and not merely the immediate area involved in the action (50 CFR §402.02). The action area for this proposed project extends to all areas subject to noise and/or chemical contaminants (rodenticides). We will focus on the extent of noise from the helicopter, because it includes the areas exposed to contaminants. The effects of noise will occur over all land masses of Wake Atoll and extend in the air approximately 100 meters in all directions. The action area includes all waters inside the lagoon at Wake Atoll, and the shallow waters around the outside of the island.

While the equipment and supplies for this project will be transported by a military cargo vessel, they will only be a small portion of the total cargo that the vessel will be transporting to Wake Atoll. An effect is caused by the proposed action if it will not occur but for the proposed action. Because the vessel will deliver supplies regardless of the eradication action, the vessel transit is

not a consequence of the proposed action. Therefore, the waters transited by the supply vessel (and the species potentially effected) are not considered in this analysis.

<u>Listed Species in the Action Area</u>

The ESA-listed threatened and endangered species under NMFS' jurisdiction listed in Table 1 are known to occur, or could reasonably be expected to occur, in the action area, and may be affected by the proposed activities. Detailed information about the biology, habitat, and conservation status of the animals listed in Table 1 can be found in their status reviews, recovery plans, federal register notices, and other sources at http://www.nmfs.noaa.gov/pr/species/esa/.

Table 1. Common name, scientific name, ESA status, effective listing date, and Federal Register reference

for ESA-listed species considered in this consultation..

Species	Scientific Name	ESA Status	Effective Listing Date	Federal Register Reference
Green Sea Turtle Central South Pacific	Chelonia mydas	Endangered	05/06/2016	81 FR 20057
Hawksbill Sea Turtle	Eretmochelys imbricate	Endangered	06/03/1970	35 FR 8491
Loggerhead Sea Turtle South Pacific	Caretta caretta	Endangered	10/24/2011	76 FR 58868
Olive Ridley Sea Turtle	Lepidochelys olivacea	Threatened	08/27/1978	43 FR 32800
Leatherback Sea Turtle	Dermochelys coriacea	Endangered	06/03/1970	35 FR 8491
Scalloped Hammerhead Shark Indo West Pacific	Sphyrna lewini	Threatened	09/02/2014	79 FR 38213
Giant Manta Ray	Manta birostris	Threatened	02/21/2018	83 FR 2916
Corals	Acropora globiceps	Threatened	10/10/2014	79 FR 53852
	Acropora retusa	Threatened	10/10/2014	79 FR 53852
	Acropora speciosa	Threatened	10/10/2014	79 FR 53852

Since the aquatic portion of action area is limited to inside the lagoon and the shallow-waters around Wake Atoll, Hawaiian monk seals (*Neomonachus schauinslandi*) are not considered in the analysis. While unconfirmed sightings of pinnipeds have been reported at Wake Atoll (Westlake and Gilmartin 1990, Ragen and Lavigne 1999), there have been no confirmed reports of monk seals occurring at Wake Atoll (Johanos 2014).

There is no designated critical habitat in the action area.

Analysis of Effects

Under the ESA, "effects of the action" are all consequences to listed species or critical habitat caused by the proposed action, including the consequences of other activities caused by the proposed action. A consequence is caused by the proposed action if it would not occur but for the

proposed action and it is reasonably certain to occur. Effects of the action may occur later in time and may include consequences occurring outside the immediate area involved in the action (50 CFR 402.02).

In order to determine that a proposed action is not likely to adversely affect ESA-listed species, our agency must find that the effects of the proposed action are expected to be insignificant, discountable, or completely beneficial. As defined in the joint USFWS-NMFS Endangered Species Consultation Handbook, beneficial effects are contemporaneous positive effects without any adverse effects to the species. Insignificant effects relate to the size of the impact and should never reach the scale where take occurs.

Take" is defined by the ESA as harass, harm, pursue, hunt, shoot, wound, kill, trap, capture, or collect any threatened or endangered species, or attempt to engage in such activities. NMFS defines "harass" as to "create the likelihood of injury to wildlife by annoying it to such an extent as to significantly disrupt normal behavioral patterns which include, but are not limited to, breeding, feeding, or sheltering" (Wieting 2016). NMFS defines "harm" as "an act which actually kills or injures fish or wildlife." Such an act may include significant habitat modification or degradation where it actually kills or injures fish or wildlife by significantly impairing essential behavioral patterns, including breeding, spawning, rearing, migrating, feeding or sheltering. Take of species listed as endangered is prohibited at the time of listing, while take of threatened species may not be specifically prohibited unless NMFS has issued regulations prohibiting take under section 4(d) of the ESA.

Discountable effects are those extremely unlikely to occur. When the terms "discountable" or "discountable effects" appear in this document, they refer to potential effects that are found to support a "not likely to adversely affect" conclusion because they are extremely unlikely to occur. The use of these terms should not be interpreted as having any meaning inconsistent with our regulatory definition of "effects of the action.

Based on best judgment, a person would not: 1) be able to meaningfully measure, detect, or evaluate insignificant effects; or 2) expect discountable effects to occur (USFWS & NMFS 1998). This standard, as well as consideration of the probable duration, frequency, and severity of potential interactions, was applied during the analysis of effects of the proposed action on ESA-listed marine species, as is described in the consultation request.

The USDA-APHIS identified the following stressors that listed species are at risk of exposure to in the action area:

- Temporary disturbance from human activities
- Exposure to chemical contaminants (rodenticides)

Temporary disturbance from human activities

There will be an increase in human presence and activities associated with the eradication project, so the potential exists for disturbing the vertebrate species found in Table 1 should they happen to be in proximity to the planned activities. If any listed species were to be in proximity to the staff that will be spreading pellets by hand or to the equipment used in aerial distribution of the pellets at Wake Atoll there is the possibility that the interaction could result in a suite of reactions ranging from no reaction, to a startled reaction, which could result in a rapid fleeing of the area. Hand dispersal will be limited to those areas along the coastline that will be missed by the helicopter or UAV, and to areas around living

quarters and other buildings, which will minimize the possibility of an interaction with listed species.

The helicopter and UAV will land and load on the runway at Wake (well away from beach areas), and operate at heights greater than 50 m. These BMPs minimize the possibility of disturbing listed species found at Wake Atoll due to the rapidly decreasing energy levels of sound in air and because of the poor transfer of noise energy from air into water. Some individuals are likely to hear the helicopter underwater. The worst case scenario is for some to hear sound levels above the low range of behavior response for short periods (minutes) as the helicopter passes over.

Based on compliance with the BMPs listed above, which are intended to avoid interactions with listed species, the limited scope of the proposed actions, and the widely scattered nature of protected species in the action area; we have determined that the chances of an interaction with humans involved in the action are unlikely, while the potential for an interaction with noise from the aerial distribution are low. Any potential responses will be low energy ones, the worst of which will be fleeing. If an interaction were to occur, the effects on the listed species from Table 1 will not reach the scale where harassment or harm will occur. Thus, we are reasonably certain the effects from disturbance from human presence and noise on these species, if they were to occur, will be insignificant.

Exposure to chemical contaminants (rodenticides)

While there are several alternative rodenticides (Diphacinone, zinc phosphate, and Bromethalin) USDA-APHIS may use in this project, they will use them in very limited quantities, and at very specific locations (mostly around buildings). Thus, we are reasonably certain those rodenticides will not reach the marine environment. The only rodenticides which will be used widely over the terrestrial areas of Wake Atoll, and presents a risk of exposure is brodifacoum.

The species from Table 1 that are most likely to be exposed to the rodenticide are those found in the lagoon at Wake Atoll, since the water in the lagoon turns over at a much slower rate that those waters outside of the lagoon. Those species are green and hawksbill sea turtles; although there is the potential that the coral species *Acropora globiceps*, *Acropora jacquelineae*, and *Acropora speciosa*, may be found in the lagoon as well. The other listed species from Table 1 are pelagic species, and are unlikely to be exposed to any measurable concentration of rodenticide because currents and waves will quickly dilute and disperse any contaminants. For that reason, this part of the analysis will only consider the risk of potential exposure to those species in the lagoon.

In general, the impacts from contaminants (i.e., toxicants) in the marine environment is dependent on how long the chemical components persist and their penchant to bio-accumulate in the food web (van Dam et al. 2011). Some pollutants are environmentally persistent and can take years or even decades to biodegrade (Minton 2017).

The brodifacoum bait pellets to be used in this project have been shown to degrade within minutes to less than five hours in previous eradication efforts (Empson and Miskelly, 1999; Howald et al., 2009; Samaniego-Herrera et al., 2014). Pellets that are discharged into the ocean side of the islands will degrade even more rapidly through the mechanical forces of wave action and be significantly diluted in the ocean. Brodifacoum has low water solubility, 0.24 milligrams/liter at a pH of 7.4, and environmental fate properties that suggest that residues in

water will bind to suspended solids and sediment, reducing the probability of any impacts to federally listed species. Its low solubility and high binding affinity for soil also reduces the likelihood of leaching into any groundwater resources on Wake Atoll (D'Alessio et al., 2018).

There will be several measures put in place to minimize bait pellets from entering the marine environment, including the use of a deflector shield (helicopter), directional spreader (UAV), or narrow swath bucket (helicopter or UAV). The narrow swath bucket is particularly useful around sensitive habitats, as it produces a swath width of 1-2 m, allowing for more precise application. While incidental deposition of brodifacoum into water resources may occur through drift or runoff from broadcast applications; the expected levels in waterbodies and the surrounding ocean have proven to be negligible in other eradication efforts (Fisher et al., 2010).

There are limited data of the effects of brodifacoum on turtles. Mauldin et al. (2020) administered either low doses (160 μ g/ml) or high doses (1605 μ g/ml) of brodifacoum to painted wood turtles twice over a seven-day period, and monitored the animals for 14 days. None of the test animals died or showed any signs of distress. In another study, painted wood turtles were fed high doses (1.6 mg/kg) of brodifacoum with no mortalities or signs of ill effects after seven days, before being euthanized (USFWS 2011). The turtle with the highest liver residue level (2.02 ppm) weighed 319 g, which means it received about 0.5 mg (500 ppm) of brodifacoum (USFWS 2011). Since a single pellet contains 25 ppm of brodifacoum, the turtles in the USFWS study essentially received the equivalent of 20 pellets (USFWS 2011). By comparison, an adult green sea turtle, which weighs on average 147 kg (NMFS 2011), would have to consume approximately 9,200 pellets or 18.4 kg of pellets to receive a comparable exposure to the wood turtles. Smaller (63 kg) hawksbill sea turtles would have to consume 7.7 kg to achieve the same concentration.

Based on the implementation of the BMPs mentioned that will minimize the introduction of rodenticide into the marine environment, either as pellets or in runoff, we are reasonably certain green or hawksbill sea turtles may come in contact with some pellets or dissolved brodifacoum, but the amounts and concentrations will be much too low to harm them. Thus, we are reasonably certain the effects from chemical contaminants on these species is insignificant.

Corals exposed to pollutants may exhibit a variety of effects, including altered growth rates, decreased productive rates, decreased resistance to disease, and mortality. Recent studies have shown that exposure to dissolved rodenticide pellets have not resulted in mortality, but exposed corals have exhibited metabolic and physiological responses, and may suffer reduced fertilization success when exposed to concentrations of 100 parts/billion (2 pellets/liter) (Dr. Robert Richmond, personal communication).

According to the Status Review Report of 82 Candidate Coral Species Petitioned Under the US Endangered Species Act, there are no confirmed records of the coral species Acropora globiceps, Acropora jacquelineae, and Acropora speciosa occurring at Wake Atoll, but preliminary surveys by the USFWS have indicated that one or more of those species may be present. Of these species, only Acropora globiceps occurs in shallow water (0 - 8 m), but is most commonly found on upper reef slopes and reef flats (Veron 2000) where currents and waves will quickly dilute and disperse any contaminants.

Brodifacoum's low solubility and high binding affinity for soil also reduces the risks to benthic marine invertebrates due to the reduced bioavailability that may occur as brodifacoum binds tightly to soil and sediment (EPA, 2020). Siers et al. (2020) reported no brodifacoum residues in

fish samples collected within the lagoon at Wake Atoll, or within near-shore waters outside the lagoon, three years after a previous 2012 rat eradication attempt.

Based on the implementation of the BMPs mentioned that will minimize the introduction of rodenticide into the marine environment; the rodenticide's low solubility and high binding affinity for soil, the rapid degradation of the pellets in the marine environment, and the expectation that (if they occur) listed corals are more commonly found on reef flats or slopes; we have determined that the likelihood of a colony of the coral species *Acropora globiceps*, *Acropora jacquelineae*, and *Acropora speciosa* being exposed to dissolved brodifacoum are extremely unlikely and therefore discountable, and if any exposure were to occur, we are reasonably certain it will not be at a concentration that will harm corals due the currents and waves around the island that will quickly dilute and disperse the rodenticide. Thus, the effects from chemical contaminants on these species, if they were to occur, will be insignificant.

Conclusion

Considering the information and assessments presented in the consultation request and available reports and information, and in the best scientific information available about the biology and expected behaviors of the ESA-listed marine species considered in this consultation; we find all effects either insignificant or discountable. NMFS therefore concurs with the USDA-APHIS determination that the proposed action is not likely to adversely affect the following ESA-listed species: endangered Central South Pacific green turtles; endangered hawksbill turtles; threatened South Pacific Ocean loggerhead turtles; threatened olive Ridley turtles; endangered leatherback turtles; threatened Eastern Pacific scalloped hammerhead sharks; threatened giant manta rays; the coral species *Acropora globiceps*, *Acropora jacquelineae*, and *Acropora speciosa*.

This concludes our informal consultation under Section 7 of the ESA for species under NMFS's jurisdiction. If necessary, consultation pursuant to Essential Fish Habitat would be completed by NMFS' Habitat Conservation Division in a separate communication.

Reinitiation Notice

ESA Consultation must be reinitiated if: 1) Take occurs to an endangered species, or to a threatened species for which NMFS has issued regulations prohibiting take under section 4(d) of the ESA; 2) new information reveals effects of the action that may affect ESA-listed species or designated critical habitat in a manner or to an extent not previously considered; 3) the identified action is subsequently modified in a manner causing effects to ESA-listed species or designated critical habitat not previously considered; or 4) a new species is listed or critical habitat designated that may be affected by the action.

If you have further questions, please contact Richard Hall at (808) 725-5018 or at richard.hall@noaa.gov. Thank you for working with NMFS to protect our nation's living marine resources.

Sincerely,

Ann M. Garrett Assistant Regional Administrator Protected Resources Division

NMFS File No.: PIR-2021-01852

PIRO Reference No.: I-PI-21-1949-AG

References

- Bleckman, H. and M. H. Hoffman. 1999. Special senses; pp. 300–328 *in* W. C. Hamlett (ed.), Sharks, Skates and Rays; The Biology of Elasmobranch Fishes. Johns Hopkins, Baltimore. <u>Google Scholar</u>
- Brainard, R., C. Birkeland, C. Eakin, P. McElhany, M. Miller, M. Patterson, and G. Piniak. 2011. Status review report of 82 candidate coral species petitioned under the U.S. Endangered Species Act. U.S. Dep. Commer., NOAA Tech. Memo., NOAA-TM-NMFS-PIFSC-27, 530 p. +1 Appendix.
- Corwin, J. 1981. Peripheral auditory physiology in the lemon shark: Evidence of parallel otolithic and non-otolithic sound detection. *J. Comp. Physiol.* **142**, 379–390. https://doi.org/10.1007/BF00605450.
- D'Alessio, M., Wang, T., Swift, C. E., Shanmungam, M. S., and Ray, C. 2018. A Tier-I leaching risk assessment of three anticoagulant compounds in the forested areas of Hawai'i. Sci Total Environ, 630:889-902.
- Deakos, M. 2010. Ecology and social behaviour of a resident manta ray (*Manta alfredi*) population off Maui, Hawaii. PhD Thesis. University of Hawaii at Manoa.
- Empson, R. A., and Miskelly, C. 1999. The risks, costs and benefits of using brodifacoum to eradicate rats from Kapiti Island, New Zealand. New Zealand Journal of Ecology, 23:241-254.
- Fisher, P., Griffiths, R., Speedy, C., and Broome, K. 2010. Environmental Monitoring for Brodifacoum Residues after Aerial Application of Baits for Rodent Eradication. Proceedings of the Vertebrate Pest Conference, 24.
- Hazel, J., I. Lawler, H. Marsh, and S Robson. 2007. Vessel speed increases collision risk for the green turtle *Chelonia mydas*. Endangered Species Research 3: 105 113.
- Howald, G., Donlan, C. J., Faulkner, K. R., Ortega, S., Gellerman, H., Croll, D. A., and Tershy, B. R. 2009. Eradication of black rats *Rattus rattus* from Anacapa Island. Oryx, 44:30-40.
- Johanos, T. 2014. Range-wide movement patterns of Hawaiian monk seals. Marine Mammal Science 30(3): p. 1165-1174..
- Kaijura, S. 2001. Head morphology and electrosensory pore distribution of carcharhinid and sphyrind sharks. Env. Biol. Fishes. 61, 125-133.
- Kelly, I. K. 2020. A review of vessel collision threat to sea turtles in Hawai`i. Review paper, NOAA Pacific Islands Regional Office Internal Report.
- Lammers, M, A. Pack and L.Davis 2003. Historical evidence of whale/vessle collisions in Hawaiian waters (1975 2003). OSI Technical Report 2003-01. Prepared for NOAA's Hawaiian Islands Humpback Whale National Marine Sanctuary. 25 p.
- Mauldin, R., G. Witmer, S. Shriner, R. Moulton, and K. Horak. 2020. Effects of brodifacoum and diphacinone exposure on four species of reptiles: tissue residue levels and survivorship. Pest Manag Sci, 76:1958-1966. Accessed March 2, 2021 from https://www.ncbi.nlm.nih.gov/pubmed/31858711.

- NMFS. 2008. Biological Opinion on effects of Implementation of Bottomfish Fishing Regulations within Federal Waters of the Main Hawaiian Islands on ESA-listed marine species. Pacific Islands Region. 35 p.
- NMFS. 2011. Green Turtle (*Chelonia mydas*). Office of Protected Fisheries: Silver Spring, MD.
- PIFSC. 2017. Email response from John Henderson to Joel Moribe on vessel strikes on Hawaiian monk seals.
- Ragen, T. J., and D. M. Lavigne. 1999. The Hawaiian monk seal: Biology of an endangered species. Pages 224–215 in J. R. Twiss, Jr. and R. R. Reeves, eds. Conservation and management of marine mammals. Smithsonian Institution Press, Washington, DC.
- Samaniego-Herrera, A., Russell, J. C., Choquenot, D., Aguirre-Muñoz, A., and Clout, M. N. 2014. Invasive Rodents on Tropical Islands: Eradication Recommendations from Mexico. Proceedings of the Vertebrate Pest Conference, 26:43-50.
- Siers, S. R., Shiels, A., Volker, S., and Rex, K. 2020. Brodifacoum residues in fish three years after an island-wide rat eradication attempt in the tropical Pacific. Management of Biological Invasions, 11:105-121.
- USEPA. 2020d. Seven Anticoagulant Rodenticides: Draft Ecological Risk Assessment for Registration Review. United States Environmental Protection Agency, Office of Chemical Safety and Pollution Prevention.
- U.S. Fish and Wildlife Service and National Marine Fisheries Service. 1998. Endangered Species Consultation Handbook. Procedures for Conducting Consultation and Conference Activities under Section 7 of the Endangered Species Act.

 http://www.nmfs.noaa.gov/pr/pdfs/laws/esa_section7_handbook.pdf
- USFWS. 2011. Palmyra Atoll National Wildlife Refuge Rat Eradication Project Final Environmental Impact Statement. U.S. Department of the Interior, U.S. Fish and Wildlife Service. Accessed January 8, 2021.
- van Dam J, A. Negr, S. Uthicke, J. Mueller. 2011. Chemical pollution on coral reefs. Ecological impacts of toxic chemicals. p. 187-211.
- Vanderlaan, A., C. Taggart. 2007. Vessel collisions with whales: the probability of lethal injury based on vessel speed. *Marine Mammal Science* 23: 144 156.
- Veron, J. 2000. Corals of the World. Australian Institute of Marine Science. Townsville, Australia 3 volumes.
- Westlake, R. L., and W. G. Gilmartin. 1990. Hawaiian monk seal pupping locations in the Northwestern Hawaiian Islands. Pacific Science 44:366–383.
- Wieting, D. S. 2016. Interim Guidance on the Endangered Species Act Term "Harass". U.S. Dept. of Commerce, NOAA, NMFS, Office of Protected Resources, Silver Spring, MD, October 21, 2016. Memorandum from the Director of the NMFS Office of Protected Resources to NMFS Regional Administrators.



U.S. DEPARTMENT OF COMMERCE

National Oceanic and Atmospheric Administration

NATIONAL MARINE FISHERIES SERVICE Pacific Islands Regional Office 1845 Wasp Blvd., Bldg 176 Honolulu, Hawaii 96818

(808) 725-5000 · Fax: (808) 725-5215

Dr. Jim Warren
Environmental Protection Specialist/Environmental Toxicologist
USDA-APHIS
PPD – Environmental and Risk Analyst Services
1200 Cherry Brook Drive, Suite 100
Little Rock, AR 72211

July 22, 2021

Dear Dr. Warren:

The National Oceanic and Atmospheric Administration's National Marine Fisheries Service (NMFS) received the U.S. Department of Agriculture Animal and Plant Health Inspection Services (USDA-APHIS) request to initiate consultation for the proposed effort to eradicate the Pacific rat (*Rattus rattus*) from Wake Atoll on June 21, 2021. To initiate the consultation, USDA-APHIS submitted a biological assessment (BA) to satisfy the essential fish habitat (EFH) provisions of the Magnuson-Stevens Fisheries Management and Conservation Act (Magnuson-Stevens Act) (50 C.F.R. § 600.905 – 930). In the BA, USDA-APHIS has determined that it would be unlikely that the proposed action would directly or indirectly impact EFH, but if any impacts were to occur, they would likely be minor, localized, and temporary.

NMFS has determined that BA adequately provides the required information to support an EFH consultation; and NMFS appreciates this opportunity to provide the following comments to ensure that potential adverse effects to EFH are sufficiently avoided, minimized, offset for, or otherwise mitigated.

Project Description

The eradication program at Wake Atoll will consist of a primary eradication effort followed by posteradication activities that are intended to increase the likelihood of a successful project outcome.

The primary eradication effort will consist of:

- Two aerial applications (supplemented with ground applications as needed) of Brodifacoum-25W (B-25W) pellets across the entire land area of Wake Atoll at up to 45 pounds per acre, with an interval of approximately 21 days between applications, and a possible third supplemental aerial broadcast (at 45 pounds per acre) in areas with high bait disappearance.
- Trapping and hand baiting applications of B-25W pellets or brodifacoum all-weather blocks using some combination of bait bolas/sachets, floating or elevated bait stations, bait trays, bait stations, burrow baiting, and/or canopy baiting.



• Implementation of mitigation measures to protect human health and environmentally sensitive areas.

The post-eradication effort will consist of: hand baiting or ground broadcast applications of B-25W pellets up to 45 pounds per acre in areas with continuing evidence of rat activity for a period up to eight months, hand baiting applications of B-25W pellets or brodifacoum all-weather blocks using some combination of – bait bolas/sachets, floating or elevated bait stations, bait trays, bait stations, burrow baiting, and/or canopy baiting, and trapping and alternative rodenticide product use in localized areas with continued rat activity and other high-risk areas.

Brodifacoum (pellet or block products) will be the primary rodenticide active ingredient used during the eradication and will continue to be used during post-eradication activities to remove any surviving rats. However, alternative rodenticides targeting localized sites such as commensal areas may be needed to ensure the removal of any rats that may not be susceptible to the brodifacoum baits or find them unpalatable. The proposed alternative rodenticides include:

- DITRAC D-50 pellets Active ingredient, Diphacinone (0.005%). Could be locally applied by hand as allowed on the label including hand broadcast, as well as use in bait stations, burrow baiting, and canopy baiting.
- ZP Tracking Powder Active ingredient, zinc phosphide (10%). Could be used in cases where rats will not consume baits and would be hand applied outside of man-made structures or into structural voids.
- Bromethalin-100 Active ingredient, Bromethalin (0.01%). Could be used in bait stations, burrow, or subterranean baiting, or used in canopy baiting or floating bait station applications.

Essential Fish Habitat

The marine water column from the surface to a depth of 1,000 meters (m) from the shoreline to the outer boundary of the Exclusive Economic Zone (230 miles), and the seafloor from the shoreline out to a depth of 100 m around Wake Island, have been designated as EFH. As such, the water column and submerged bottom habitats of Wake Atoll are designated as EFH and support various life stages for the management unit species (MUS) identified under the Western Pacific Fishery Management Council's Pelagic and Pacific Remote Island Areas Fishery Ecosystem Plans (FEPs). The MUS and life stages found in these waters include: eggs, larvae, juveniles, and adults of Coral Reef Ecosystem MUS (CRE-MUS); eggs, larvae, juveniles, and adults of Bottomfish MUS (BMUS); eggs, larvae, juveniles, and adults of Crustacean MUS (CMUS); and juveniles and adults of Pelagic MUS (PMUS). Specific types of habitat considered as EFH include coral reef, patch reefs, hard substrate, seagrass beds, soft substrate, mangrove, lagoon, estuarine, surge zone, deep-slope terraces and pelagic/open ocean. In addition, the marine portions of the Wake Atoll National Wildlife Refuge, which is overlaid by the Pacific Remote Islands Marine National Monument, is designated as a Habitat Area of Particular Concern for CRE-MUS, based on the rarity and ecological function of the habitat (and existing protected status).

Baseline Condition

Wake Island is the northernmost atoll of the Marshall Islands, lying approximately 2,100 miles west of Hawai'i. The atoll has a total land area of 6.5 kilometers (km) and comprises three islets: Wake, Peale, and Wilkes. Approximately 1,747 acres is dry land with 16 km of ocean shoreline and 9 km of lagoon shoreline (USAF, 2009). The potential coral reef area within the 10-fathom curve around the atoll is estimated at 22.9 square km (Rohman et al. 2005). One hundred and twenty-four species of reef fish have been recorded at Wake (WCPC 2009).

Adverse Effects

The proposed rodent eradication activities are primarily land-based, since the targets are terrestrial. However, due to the need to apply rodenticide evenly throughout terrestrial acreage, it is possible that some bait, primarily comprised of Brodifacoum-25W, will enter the marine environment.

<u>Chemicals (pollution stressor):</u> In general, the impacts from contaminants (i.e., toxicants) in the marine environment is dependent on how long the chemical components persist and their penchant to bio-accumulate in the food web (van Dam et al. 2011). Some pollutants are environmentally persistent and can take years or even decades to biodegrade (Minton 2017). Corals exposed to pollutants may exhibit a variety of effects, including altered growth rates, decreased productive rates, decreased resistance to disease, and mortality.

In the proposed project, some Brodifacoum-25W may enter the marine environment through rodent bait pellets. Bait pellets can be ingested by various fish species, disrupt the blood coagulation mechanism of the immune system, ultimately leading to mortality. The rodenticide is not expected to affect invertebrates in a similar manner, but may have other adverse effects that are not well researched. Recent research has shown that exposure to dissolved rodenticide pellets have resulted in corals exhibiting metabolic and physiological responses, and may impact fertilization success (Dr. Robert Richmond, personal communication). Adverse effects may also include impacts to the prey base of MUS, which have the potential to magnify adverse effects to cryptic and small organisms through trophic relationships.

Although baited pellets are expected to dissolve rapidly, Brodifacoum-25W may bind to sediment particles. Brodifacoum-25W is expected to remain active for six months, which presents the risk of secondary exposure by sessile benthic organisms, mobile benthic invertebrates, and particularly bottom feeding organisms. In addition, since baited pellets dissolve rapidly, there is potential that Brodifacoum-25W could enter the groundwater and indirectly discharge into the marine environment long-term.

Best Management Practices (BMPs)

All rodenticide applications will be made in a manner that will reduce the likelihood of pesticide deposition into aquatic areas such as wetlands, the lagoon, and the outer coastline at Wake Atoll. The following BMPs will be implemented during the proposed eradication effort to reduce the potential for brodifacoum deposition in aquatic systems:

- Broadcast bait applications will not occur over uncovered, inland waterbodies, or over the lagoon.
- Rodenticide applications will not occur below the mean high tide water line except for
 floating and elevated bait stations, which can be placed between the mean low tide and mean
 high tide water lines in areas with no predictable wave action.
- A B-25W formulation that is designed for use in wet and humid environments will be used.
- Aerial and most ground broadcast applications will be made during the dry season to reduce the probability of runoff into aquatic habitats.
- No broadcast applications will be made within 3.3 feet (1 m) of the water's edge for uncovered, inland, freshwater bodies.
- A deflector shield (from a helicopter), directional spreader (from a UAV), or narrow swath bucket (helicopter or UAV) will be used for aerial broadcast applications adjacent to waterbodies or along the shoreline.
- Hand broadcasting or narrow baiting by helicopter or UAVs for aerial broadcast for applications adjacent to waterbodies, where feasible.

- Restricting aerial broadcast applications to when wind speeds are below 35 mph, reducing the likelihood of off-site deposition of pellets.
- Covering wells and water tanks during aerial broadcast applications. Alternately, hand broadcast applications, bait stations, bait trays, and bait sachets can be used around wells and water tanks. Conducting environmental monitoring including the collection of water samples and biota to determine the potential for brodifacoum residues. No sampling efforts are proposed related to the alternative rodenticides due to their minor and localized use in the program, and negligible potential for entering aquatic environments.

EFH Determination and Conservation Recommendations

NMFS agrees with the determination that the proposed action may have some adverse effects on essential fish habitat, but due to the BMPs listed above those effects would be minor and temporary, as long as they are effectively implemented NMFS continues to have concerns related to unintended adverse effects from the use of rodenticides on EFH, and as such, offers the following conservation recommendation to USDA-APHIS pursuant to 50 CFR 600.920, to ensure a proper response to any identified adverse effects from the proposed project activities.

Conservation Recommendation 1: USDA-APHIS should conduct surveys around the atoll after the applications to look for incidental kills in the marine environment that may have been caused by exposure to rodenticide. Any incidental kills should be tested for the presence of brodifacoum. If there are incidental kills, USDA-APHIS should work with NMFS to identify any necessary activity modifications to avoid future adverse effects.

Conservation Recommendation 2: NMFS is particularly concerned about the possible mortality or compromised health of corals exposed to rodenticide. NMFS suggests that surveys be conducted, as feasible, to document the state of corals prior to and following the treatments, that water samples be collected from the nearshore environment and that samples should be coordinated with NMFS and that pictures be taken of any discoloration (from dye in the bait) be taken when seen.

Conservation Recommendation 3: If the application of rodenticide fails to eradicate rats at Wake Atoll and additional applications are needed, NMFS requests to be notified of the treatment.

Conservation Recommendation 4: There is currently ongoing experimental research with the University of Hawai'i to investigate the effects of rodenticide on corals that is being supported by the U.S. Fish and Wildlife Service. NMFS recommends that this work continue to be supported and results shared with relevant partners.

Conservation Recommendation 5: Based on the early results from the coral exposure experiments mentioned above which indicate effects on fertilization rates, NMFS recommends that the timing of the project activities should be discussed with NMFS in an attempt to mitigate potential impacts on the coral spawning season.

Conclusion

We have provided the above EFH conservation recommendations to ensure proper tracking and coordination of any adverse effects from the eradication effort.

Please be aware that USDA-APHIS is required to provide a written response to the conservation recommendation provided by NMFS within 30 days, and at least 10 days before final action on the project if the response is inconsistent with the conservation recommendations (50 CFR 900.620(k)(1)).

We are available to provide subject matter technical expertise as requested in the conservation recommendation in order to achieve the project goals and sufficiently comply with the EFH provisions of the Magnuson-Stevens Act. Please do not hesitate to contact Richard Hall at 808-725-5018 and/or richard.hall@noaa.gov with any comments, questions or to request technical assistance.

Sincerely,

Gerry Davis

Derry Dans

Assistant Regional Administrator Habitat Conservation Division

References

Minton D. 2017. Non-fishing effects that may adversely affect essential fish habitat in the Pacific Islands Regional. Prepared for the National Oceanic and Atmospheric Administration, National Marine Fisheries Service, pacific islands regional office. Contract ab-133f-15-cq-0014.

Rohman, S.O., J.J. Hayes, R.C. Newhall, M.E. Monaco and R.W. Grigg. 2005. The area of potential shallow water tropical and subtropical coral ecosystems in the United States. In Coral Reefs (2005) 24: 370-383.

USAF. 2009. Final Environmental Assessment Addressing the Systematic Eradication of Rodents from Wake Atoll. U.S. Air Force, Air Force Center for Engineering and the Environment, Headquarters Pacific Air Forces, Hickam Air Force Base, 15th Airlift Wing. Accessed December 16, 2020.

van Dam JW, Negri AP, Uthicke S, Mueller JF. 2011. Chemical pollution on coral reefs. Ecological impacts of toxic chemicals. p. 187-211.

WCPC. 2009. Fishery Ecosystem Plan for the Pacific Remote Island Areas. Western Pacific Regional Fishery Management Council. 211 p.

Appendix N. Correspondence with the AK SHPO Regarding Section 106 of the NHPA

From: Hellmich, Amy S (DNR)

To: Warren, Jim E - APHIS

Subject: RE: Request for review - Section 106 compliance for proposed Wake Atoll rat eradication program

Date: Thursday, August 12, 2021 1:01:52 PM

3130-1R FSA / 2021-00914

Dear Mr. Warren,

The Alaska State Historic Preservation Office (AK SHPO) received your correspondence (dated August 2, 2021) concerning the eradication of the Pacific rat from Wake Atoll on August 2, 2021. Following our review of the documentation provided, we believe a finding of *No Historic Properties Adversely Affected* would be appropriate for the undertaking as the project has been designed to incorporate the Secretary of the Interior's Standards for the Treatment of Historic Properties in order to avoid adverse effects. Please note that our office may need to re-evaluate our concurrence if changes are made to the project's scope or design, or comments are received from other consulting.

This email serves as our office's official correspondence for the purposes of Section 106. As stipulated in 36 CFR 800.3, other consulting parties such as the local government and Tribes are required to be notified of the undertaking. Our response does not end the 30-day review period provided to other consulting parties.

Thank you for the opportunity to comment. Please contact me if you have any questions or if we can be of further assistance.

Best regards, Amy

Amy Hellmich

Review and Compliance - Historian II Alaska State Historic Preservation Office Office of History and Archaeology

550 West 7th Avenue, Suite 1310 Anchorage, AK 99501-3561 Direct: 907-269-8724 amy.hellmich@alaska.gov http://dnr.alaska.gov/parks/oha

Teleworking - Email is the best method of communication.

From: DNR, Parks OHA Review Compliance (DNR sponsored) <oha.revcomp@alaska.gov>

Sent: Tuesday, August 3, 2021 3:34 PM

To: jim.e.warren@usda.gov

Cc: Hellmich, Amy S (DNR) <amy.hellmich@alaska.gov>

Subject: FW: Request for review - Section 106 compliance for proposed Wake Atoll rat eradication

program

Good afternoon,

The Office of History and Archaeology/Alaska State Historic Preservation Office received your documentation and its review has been assigned to Amy Hellmich as ID No: 2021-00914. We may contact you if we require additional information. Our office ordinarily has 30 calendar days after receipt to complete our review, but our office has entered tolling in response to complications from COVID-19 and our review may be delayed as a result. Please contact the project reviewer or myself by email if you have any questions or concerns.

Best, Liz Ortiz

Archaeologist II - Review and Compliance Alaska State Historic Preservation Office Office of History and Archaeology Department of Natural Resources 550 W. 7th Ave, Suite 1310 Anchorage AK, 99501 (907) 269-8722 liz.ortiz@alaska.gov

We are currently teleworking; email communication is best. Be well!

From: Warren, Jim E - APHIS < <u>iim.e.warren@usda.gov</u>>

Sent: Monday, August 2, 2021 6:29 AM

To: Bittner, Judith E (DNR) < <u>judy.bittner@alaska.gov</u>>; DNR, Parks OHA Review Compliance (DNR sponsored) < <u>oha.revcomp@alaska.gov</u>>

Cc: Meitl, Sarah J (DNR) < <u>sarah.meitl@alaska.gov</u>>; Eisemann, John D - APHIS

<<u>john.d.eisemann@usda.gov</u>>; Stanford,James <<u>J.Stanford@colostate.edu</u>>; 'LEEPER, KARLENE B GS-

12 USAF PACAF 611 CES/CEIEC' < karlene.leeper@us.af.mil>; APHIS-WS WAREP

<<u>WS.WAREP@usda.gov</u>>; Sosa, Evelia - APHIS <<u>evelia.sosa@usda.gov</u>>; Ruell, Emily W - APHIS <<u>emily.w.ruell@usda.gov</u>>

Subject: Request for review - Section 106 compliance for proposed Wake Atoll rat eradication program

Hi Ms. Bittner,

Please find attached for your review a cover letter, the information required for a Section 106 review by the AK SHPO, and a draft EA for the proposed Wake Atoll rat eradication program. USDA-APHIS is requesting concurrence from your office that the proposed rat eradication program is not anticipated to have any adverse effects to historic properties on Wake Atoll.

USDA-APHIS appreciates your review of the enclosed materials. If you have any questions or

Jim
Sincerely,
comments please feel free to contact me at your convenience.

Jim E. Warren PhD
Environmental Protection Specialist/Environmental Toxicologist
USDA - APHIS
PPD - Environmental and Risk Analysis Services
1200 Cherry Brook Drive, Suite 100
Little Rock, AR 72211

Work Phone: 202 316 3216

This electronic message contains information generated by the USDA solely for the intended recipients. Any unauthorized interception of this message or the use or disclosure of the information it contains may violate the law and subject the violator to civil or criminal penalties. If you believe you have received this message in error, please notify the sender and delete the email immediately.

