Hawai'i Flash Flood Response Tool

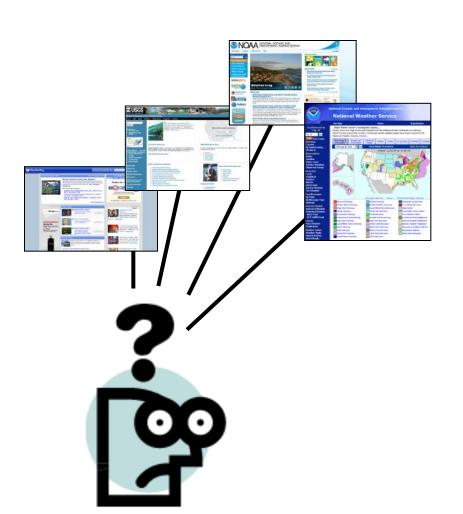
A Web-based geographic information system (GIS) to assist emergency managers in decision making during severe weather





Background


Flood Response Challenges



- Data exist in various file formats and resolutions
- Real time data and information are in multiple locations and not integrated with local infrastructure data
- Transferring institutional knowledge takes time and staff support
- Users are constantly checking for data updates



Background Project Solutions



- Integrated approach
- Standardized data
- Simple and easy to use
- Updates automatically
- Applicable statewide



Data and Web Services

Real-time stream flow

U.S. Geological Survey (USGS)
 National Water Information
 System (NWIS)

Real-time precipitation

- NOAA Hydrometeorological Automated Data System (HADS)
- NOAA HydroNet

Real-time warnings

- Threshold alerts
- National Weather Service (NWS) warnings

Real-time radar

- One-hour
- Total storm
- Composite reflectivity
- Base reflectivity

Real-time weather satellite imagery

- Visible
- Infrared

Static data

Map notes





Data and Web Services

Real-time stream flow

U.S. Geological Survey (USGS)
 National Water Information
 System (NWIS)

Real-time precipitation

- NOAA Hydrometeorological Automated Data System (HADS)
- NOAA HydroNet

Real-time warnings

- Threshold alerts
- National Weather Service (NWS) warnings

Real-time radar

- One-hour
- Total storm
- Composite reflectivity
- Base reflectivity

Real-time weather satellite imagery

- Visible
- Infrared

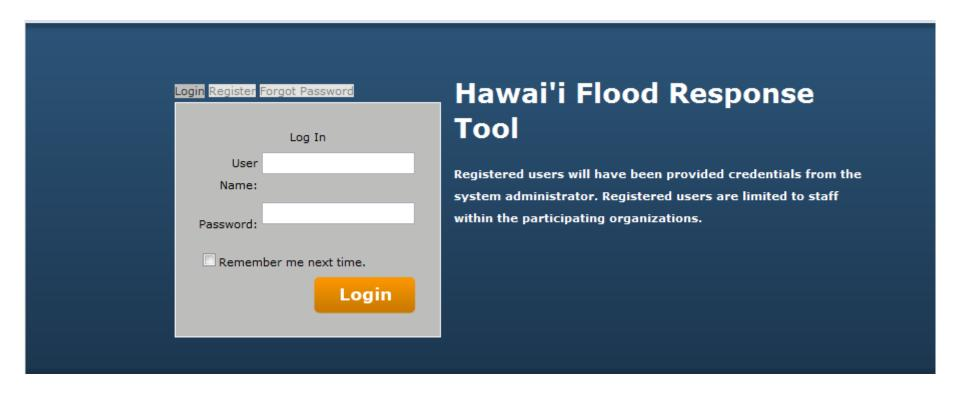
Static data

Map notes





HFFRT Overview

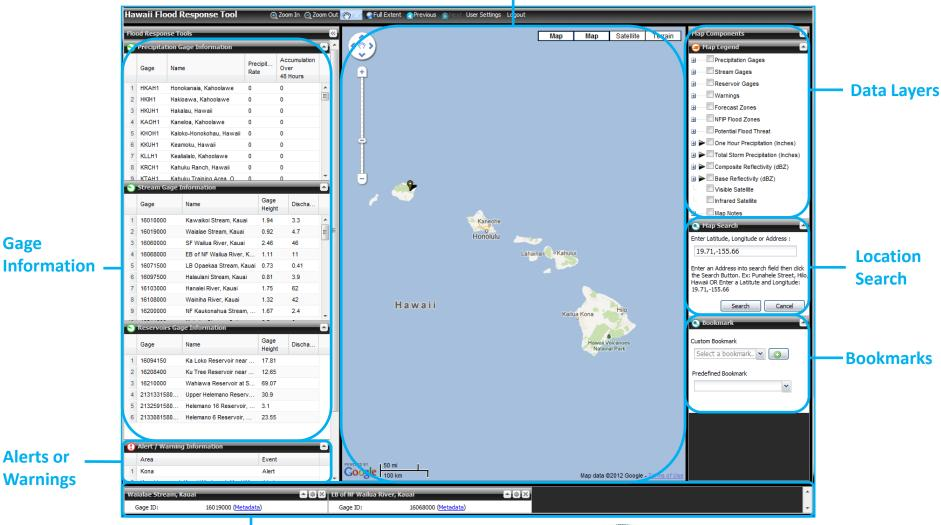






Basic Components

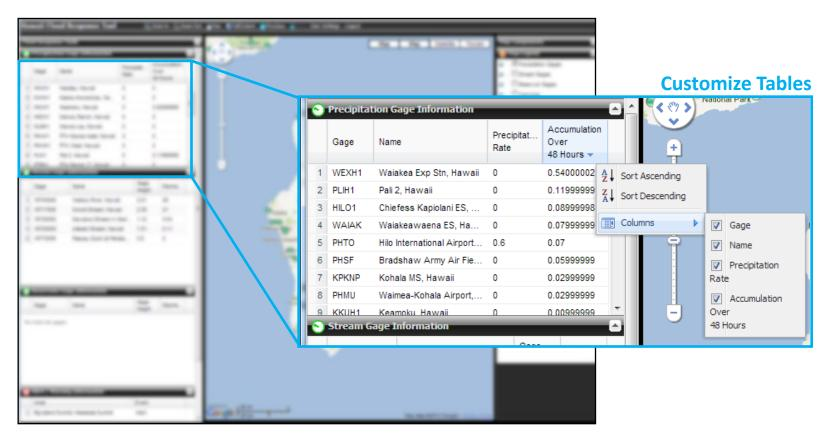




Docking Station



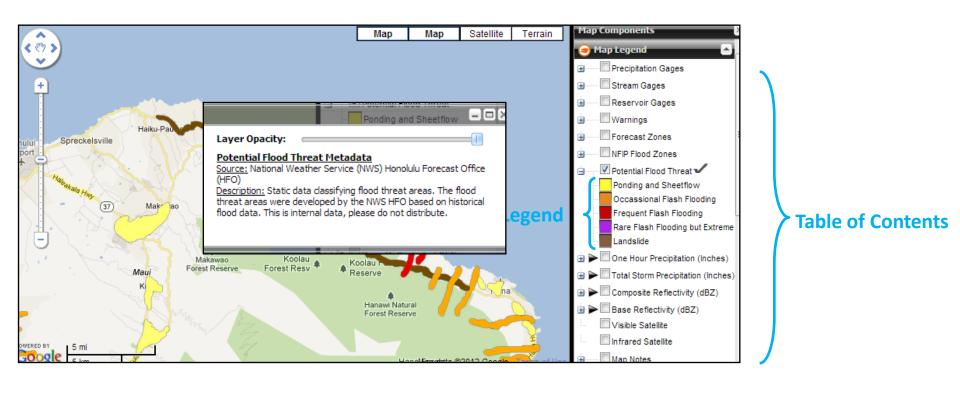
Functionality







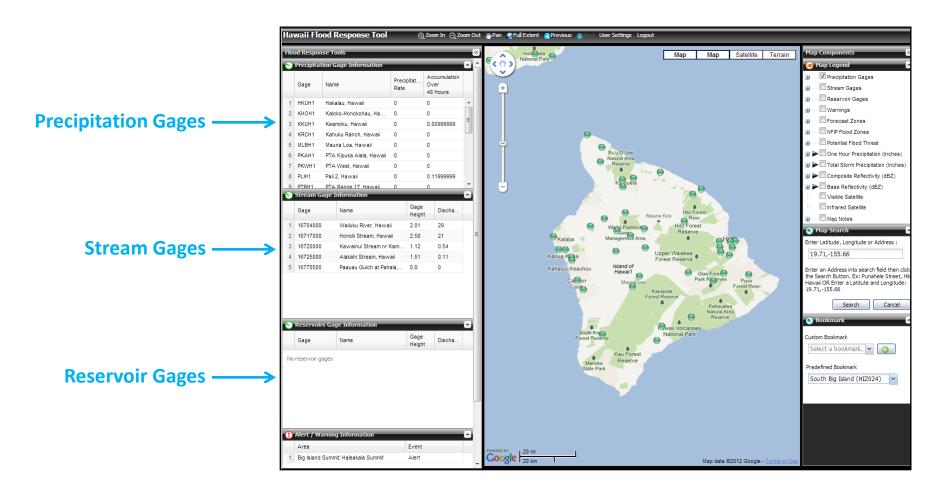
Map Elements







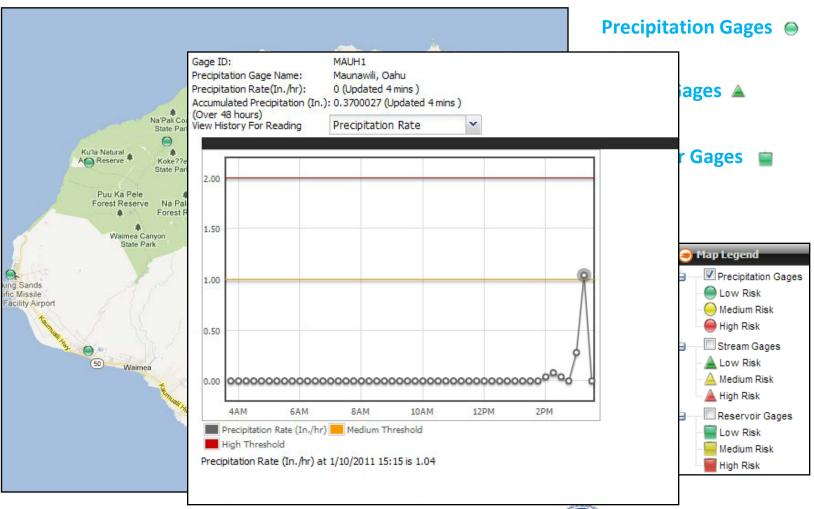
Gage Information







Gage Information







Hawai`i Flood Response Tool Partners

- National Weather Service (NWS) Office of Hydrologic Development
- NWS Honolulu Forecast Office
- NWS Pacific Region Headquarters
- National Environmental Satellite, Data, and Information Service (NESDIS) Satellite Services Division
- NESDIS Infusing Satellite Data into Environmental Applications (IDEA) Center
- U.S. Geological Survey Pacific Islands Water Science Center
- Pacific Disaster Center
- Pacific Islands Ocean Observing System











Hawai'i Flash Flood Response Tool

For more information: Ben.Reder@noaa.gov

Melissa Iwamoto mmiwamot@hawaii.edu

