State House District 13

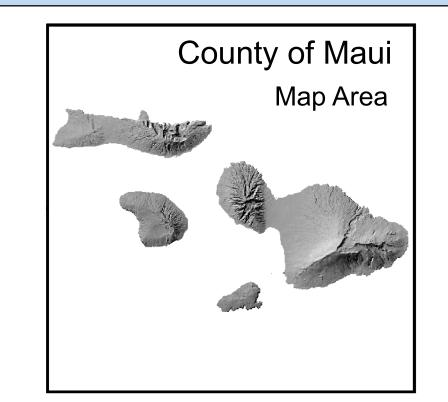
Haiku, Hana, Kaupo, Kipahulu, Nahiku, Paia, Kahoolawe, Lanai, Moloka'i, Molokini

State House District: 13 (Haiku, Hana, Kaupo, Kipahulu, Nahiku, Paia, Kahoolawe, Lanai, Moloka'i, Molokini) Resident population: 25,626 Sex: Male: 50.4% Female: 49.6% Age: Persons less than 5 yrs: 7.4% Persons 18 yrs and over: 74.9% Persons 65 yrs and over: 12.5% Median age: 38.6 Race (alone or in combination): White: 59.0% Asian: 34.9% Native Hawaiian and Other Pacific Islander: 37.6% Average household size: 2.82 Number of families: 6,119 Median household income: \$54,677 Poverty: Persons below the poverty level: 13.9% Families below the poverty level: 10.6% Educational attainment (persons 25 yrs and over): High school degree or higher: 90.9% Bachelor's degree or higher: 26.6% Foreign-born population: 9.6% Population speaking language other than English: 14.7% Median value of owner-occupied housing unit: \$505,500 Median rent: \$1,159




Kualapuu

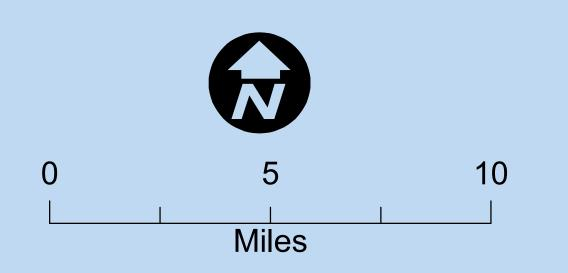
Maunaloa











Sources: Esri, DeLorme, NAVTEQ, USGS, Intermap, iPC, NRCAN, Esri Japan, METI, Esri China (Hong Kong), Esri (Thailand), TomTom, 2013