
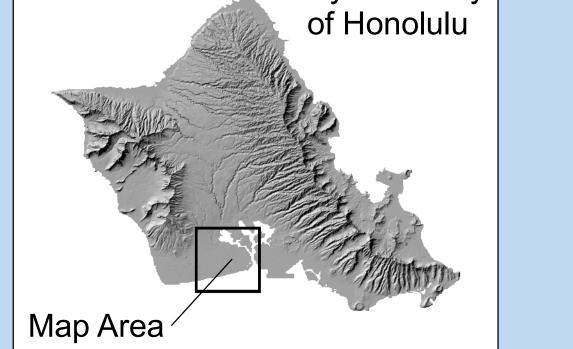


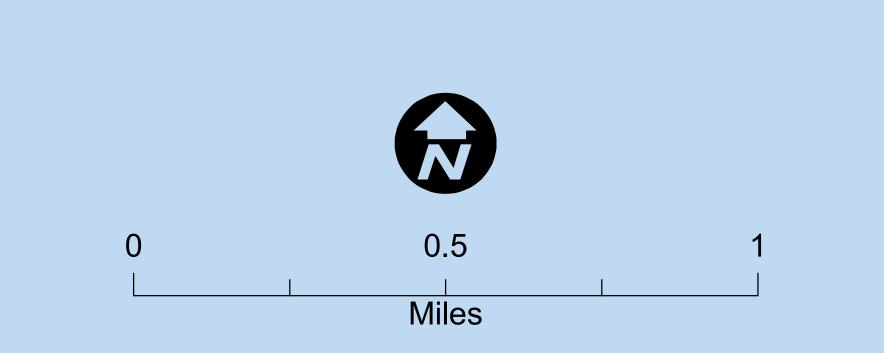
San Jacinto Long Island St State Senate District: 19 ('Ewa Beach, Ocean Pointe, 'Ewa by Gentry, Iroquois Point, portion of 'Ewa Villages) Resident population: 54,645 Sex: Male: 50.2% Female: 49.8% Age: Persons less than 5 yrs: 9.9% Persons 18 yrs and over: 71.8% Persons 65 yrs and over: 8.6% Median age: 31.5 Race (alone or in combination): White: 38.4% Asian: 61.7% Native Hawaiian and Other Pacific Islander: 27.9% Average household size: 3.65 Mamala Bay Number of families: 12,212 Median household income: \$80,891 City & County of Honolulu **Poverty:** Persons below the poverty level: 7.6% This map was produced by the Office of Planning (OP) for planning purposes. It should not be used for boundary inter-pretations or other spatial analysis beyond the limitations of the data. Information regarding compilation dates and accuracy of the data presented can be obtained from OP. Map No.: 20140303-18-DK Families below the poverty level: 5.9% Educational attainment (persons 25 yrs and over): -High school degree or higher: 90.2% Bachelor's degree or higher: 23.3% HAWAII Foreign-born population: 19.8% **STATEWIDE** Map Date: 03/03/14 GIS Sources: Population speaking language other than English: 30.9% 0.5 0 2012 American Community Survey 5-yr Estimates: U.S. Census Bureau, DBEDT READ. 2012 State Senate Districts: Hawaii Office of Median value of owner-occupied housing unit: \$421,000 PROGRAM HAWAII STATE OFFICE OF PLANNING Median rent: \$1,835 Miles Elections, 2012.





Barbers Point Golf

Bismarck S



Sources: Esri, DeLorme, NAVTEQ, USGS, Intermap, iPC, NRCAN, Esri Japan, METI, Esri China (Hong Kong), Esri (Thailand), TomTom, 201